CITY OF MEMPHIS COUNCIL AGENDA CHECK OFF SHEET

COUNCIL AGENDA CHECK OFF SHEET ONE ORIGINAL | Planning & Development ONLY STAPLED | **DIVISION** |TO DOCUMENTS| **Planning & Zoning COMMITTEE:** 11/07/2023 DATE **PUBLIC SESSION:** 11/07/2023 **DATE** ITEM (CHECK ONE) X RESOLUTION REQUEST FOR PUBLIC HEARING ORDINANCE ITEM DESCRIPTION: Resolution pursuant to Chapter 9.6 of the Memphis and Shelby County Unified Development Code approving a planned development at the subject property located at 7057 Shelby Drive, known as case number PD 23-020. PD 2023-020 **CASE NUMBER: DEVELOPMENT:** The Villages of Bennington Planned Development, 1st Amendment 7057 Shelby Drive LOCATION: **COUNCIL DISTRICTS:** District 3 and Super District 9 – Positions 1, 2, and 3 **OWNER/APPLICANT:** Focal Point Investment, LLC REPRESENTATIVE: Dedrick Brittenum, Brittenum Law **REQUEST:** Amendment to The Villages of Bennington PD to allow self-service storage +/- 6.386 acres AREA: **RECOMMENDATION:** The Division of Planning and Development recommended Approval with conditions The Land Use Control Board recommended Approval with conditions RECOMMENDED COUNCIL ACTION: Public Hearing Not Required Public hearing – November 7, 2023 **PRIOR ACTION ON ITEM:** APPROVAL - (1) APPROVED (2) DENIED 10/12/2023 **DATE** (1) Land Use Control Board ORGANIZATION - (1) BOARD / COMMISSION (2) GOV'T. ENTITY (3) COUNCIL COMMITTEE **FUNDING:** REQUIRES CITY EXPENDITURE - (1) YES (2) NO AMOUNT OF EXPENDITURE REVENUE TO BE RECEIVED SOURCE AND AMOUNT OF FUNDS **OPERATING BUDGET** CIP PROJECT # FEDERAL/STATE/OTHER ADMINISTRATIVE APPROVAL: **DATE POSITION** PRINCIPAL PLANNER **DEPUTY ADMINISTRATOR ADMINISTRATOR DIRECTOR (JOINT APPROVAL) COMPTROLLER** FINANCE DIRECTOR

CITY ATTORNEY

CHIEF ADMINISTRATIVE OFFICER

COMMITTEE CHAIRMAN



Memphis City Council Summary Sheet

PD 23-020

RESOLUTION PURSUANT TO CHAPTER 9.6 OF THE MEMPHIS AND SHELBY COUNTY UNIFIED DEVELOPMENT CODE APPROVING A PLANNED DEVELOPMENT AMENDMENT AT THE SUBJECT PROPERTY LOCATED AT 7057 SHELBY DRIVE, KNOWN AS CASE NUMBER PD 23-20

- This item is a resolution with conditions to allow an amendment to The Villages of Bennington PD to allow self-service storage; and
- This resolution, if approved with conditions, will supersede the existing zoning for this property; and
- The item may require future public improvement contracts.

LAND USE CONTROL BOARD RECOMMENDATION

At its regular meeting on *Thursday, October 12, 2023*, the Memphis and Shelby County Land Use Control Board held a public hearing on the following application:

CASE NUMBER: PD 23-20 Corr. 84-385

DEVELOPMENT: The Villages of Bennington Planned Development

LOCATION: 7057 Shelby Drive

COUNCIL DISTRICT(S): District 3 and Super District 9 – Positions 1, 2, and 3

OWNER/APPLICANT: Focal Point Investment, LLC

REPRESENTATIVE: Dedrick Brittenum, Brittenum Law

REQUEST: Amendment to The Villages of Bennington PD to allow self-service

storage

EXISTING ZONING: Commercial Mixed – Use (CMU-1)

AREA: +/-6.386 acres

The following spoke in support of the application: None

The following spoke in opposition the application: None

The Land Use Control Board reviewed the application and the staff report. A motion was made and seconded to recommend approval with conditions.

The motion passed by a unanimous vote of 8-0 heard on the regular agenda.

Respectfully,

Alexis Longstreet

Planner I

Land Use and Development Services
Division of Planning and Development

Cc: Committee Members

File

PD 23-20 CONDITIONS

Outline Plan Conditions

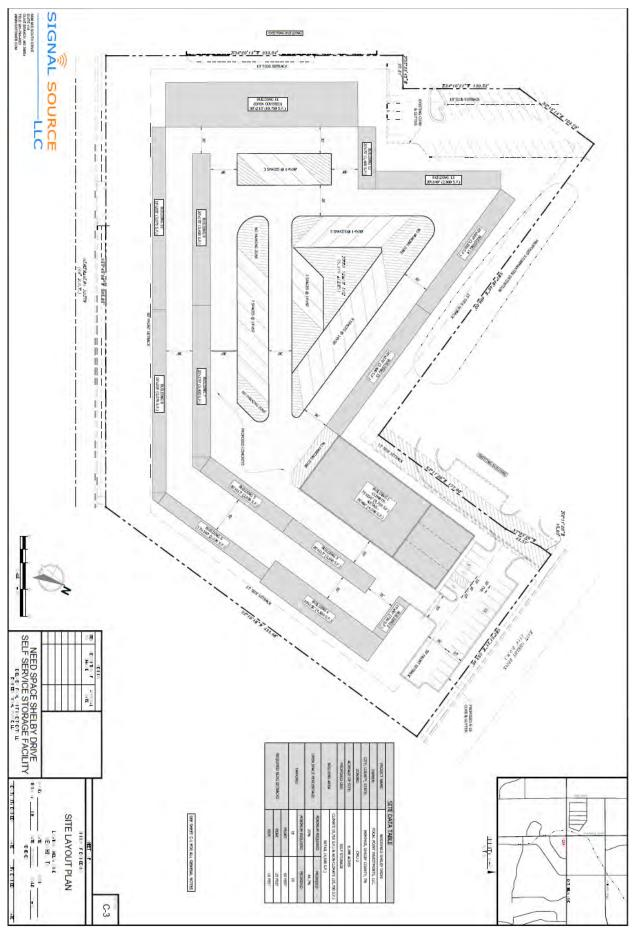
Outline Plan Conditions

- I. Uses Permitted:
- a. Any use permitted by right or by administrative site plan review in the Commercial Mixed Use (CMU-3) District.
- i. Permitted Accessory Activities for the self-storage includes the sale of items by the self-storage operator that are accessory to the self-storage use (cardboard boxes, packing materials, tape are typical examples) shall be permitted.
- ii. Prohibited Activities include but are not limited to the following:
- 1. No activities other than the rental of storage units and pick-up and deposit of dead storage shall be allowed on the premises.
- 2. Auctions except as required by state law.
- 3. The servicing, repair, or fabrication of motor vehicles, boats, trailers, lawn mowers, appliances, or other similar equipment.
- 4. The operation by a lessee of power tools, spray painting equipment, table saws, laths, compressors, welding equipment, kilns, or other similar equipment.
- 5. The establishment of a transfer and storage business.
- 6. Any use that is noxious or offensive because of odors, dust, noise, fumes, or vibrations.
- 7. The storage of hazardous chemicals or materials including filled gasoline and propane storage tanks.
- 8. No electrical power supply shall be accessible to the renter/lessee of the storage unit with the exception of lighting fixtures and climate controls.
- II. Bulk Regulations
- a. The bulk regulations of the CMU-3 District shall apply.
- III. Landscaping, Screening, and Building Design:
- a. A detailed landscaping and screening plan shall be submitted for the review and approval of the Office of Planning and Development with the Final Plat.
- b. A Class III Type C buffer shall be along the east property line that abuts residential zoning.
- c. A Type S-10 Streetscape shall be along East Shelby Drive and Gleneagles Road.
- IV. Signs:
- a. Signs shall be regulated in accordance with the requirements of the CMU-1 District.
- i. One detached ground mounted monument sign.
- b. All signs shall be set back a minimum of 15 feet from right of way.
- V. Drainage
- a. Drainage improvements including possible on-site detention to be provided under contract in accordance with the Subdivision Regulations and the City of Memphis Drainage Manual.
- b. The following note shall be placed on the final plat of any development requiring on-site storm water detention facilities: The areas denoted by "Reserved for Storm Water Detention" shall not be used as a building site or filled without first obtaining written permission from the City or County Engineer, as applicable. The storm water detention systems located in these areas, except for those parts located in a public drainage easement, shall be owned and maintained by the property owner and/or property owners' association. Such maintenance shall be performed so as to ensure that the system operates in accordance with the approved plan on file in the City/County Engineer's Office. Such maintenance shall include, but not be limited to: removal of sedimentation, fallen objects, debris and trash; mowing; outlet cleaning; and repair of drainage structures
- VI. A Final Plan shall be filed within five years of the approval of the Outline Plan.
- VII. Site Plan Review by the Land Use Control Board:
- a. A site plan shall be submitted for the review, comment and recommendation of the Office of Planning and Development (OPD) and appropriate City and County agencies and the approval of the Land Use Control Board prior to

approval of any final plan.

- b. The site plan shall be submitted at least 35 days prior to a Land Use Control Board meeting and shall include the following information:
- i. The location, dimensions, floor area and height of all buildings, structures, signs and parking areas.
- ii. The proposed exterior appearance of buildings and signs.
- iii. Proposed means of access and circulation of automobile and pedestrian traffic.

CONCEPT PLAN



RESOLUTION PURSUANT TO CHAPTER 9.6 OF THE MEMPHIS AND SHELBY COUNTY UNIFIED DEVELOPMENT CODE APPROVING A PLANNED DEVELOPMENT AT THE SUBJECT PROPERTY LOCATED AT 7057 SHELBY DRIVE, KNOWN AS CASE NUMBER PD 23-020, CORRESPONDING TO PD 84-385

WHEREAS, Chapter 9.6 of the Memphis and Shelby County Unified Development Code, being a section of the Joint Ordinance Resolution No. 5367, dated August 10, 2010, authorizes the Council of the City of Memphis to grant a planned development for certain stated purposes in the various zoning districts; and

WHEREAS, Focal Point Investment, LLC filed an application with the Memphis and Shelby County Division of Planning and Development to allow an amendment to The Villages of Bennington PD to allow self-service storage; and

WHEREAS, the Division of Planning and Development has received and reviewed the application in accordance with procedures, objectives and standards for planned developments as set forth in Chapter 9.6 with regard to the proposed development's impacts upon surrounding properties, availability of public facilities, both external and internal circulation, land use compatibility, and that the design and amenities are consistent with the public interest; and has submitted its findings and recommendation subject to outline plan conditions concerning the above considerations to the Memphis and Shelby County Land Use Control Board; and

WHEREAS, a public hearing in relation thereto was held before the Memphis and Shelby County Land Use Control Board on October 12, 2023, and said Board has submitted its findings and recommendation subject to outline plan conditions concerning the above considerations to the Council of the City of Memphis; and

WHEREAS, the Council of the City of Memphis has reviewed the aforementioned application pursuant to Tennessee Code Annotated Section 13-4-202(B)(2)(B)(iii) and has determined that said development is consistent with the Memphis 3.0 General Plan; and

WHEREAS, the Council of the City of Memphis has reviewed the recommendation of the Land Use Control Board and the report and recommendation of the Division of Planning and Development and has determined that said development meets the objectives, standards and criteria for a special use permit, and said development is consistent with the public interests.

NOW, THEREFORE, BE IT RESOLVED, BY THE COUNCIL OF THE CITY OF MEMPHIS, that, pursuant to Chapter 9.6 of the Memphis and Shelby County Unified Development Code, a planned development is hereby granted in accordance with the attached outline plan conditions.

BE IT FURTHER RESOLVED, that the requirements of said aforementioned clause of the Unified Development Code shall be deemed to have been complied with; that the outline plan shall bind the applicant, owner, mortgagee, if any, and the legislative body with respect to the contents of said plan; and the applicant and/or owner may file a final plan in accordance with said outline plan and the provisions of Section 9.6.11 of the Unified Development Code.

ATTEST:

Division of Planning and Development

– Land Use and Development Services

– Office of Construction Enforcement CC:

OUTLINE PLAN CONDITIONS

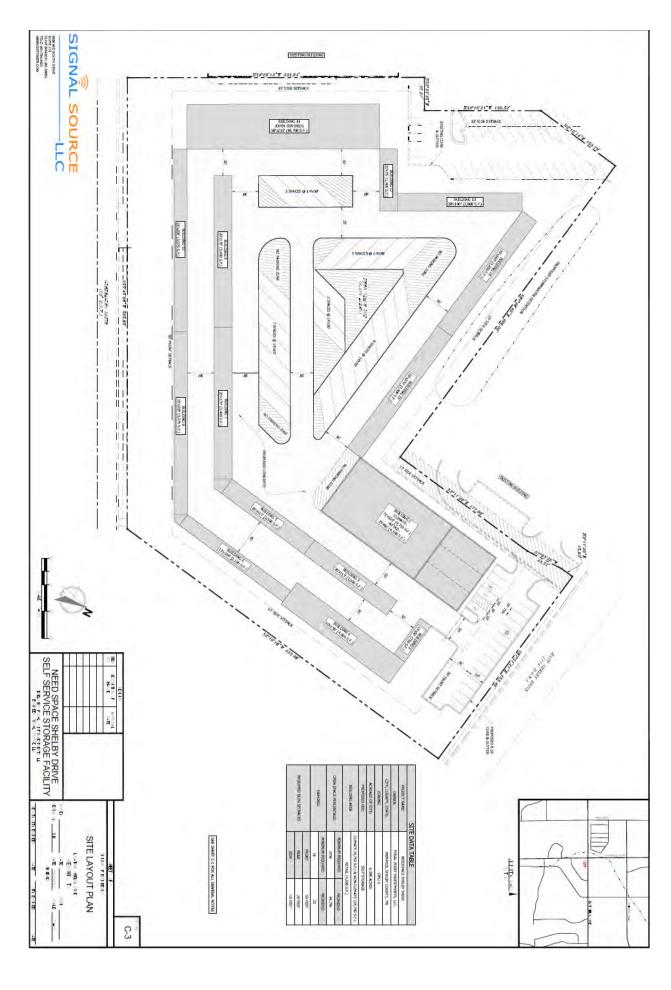
Outline Plan Conditions

Outline Plan Conditions

- I. Uses Permitted:
- a. Any use permitted by right or by administrative site plan review in the Commercial Mixed Use (CMU-3) District.
- i. Permitted Accessory Activities for the self-storage includes the sale of items by the self-storage operator that are accessory to the self-storage use (cardboard boxes, packing materials, tape are typical examples) shall be permitted.
- ii. Prohibited Activities include but are not limited to the following:
- 1. No activities other than the rental of storage units and pick-up and deposit of dead storage shall be allowed on the premises.
- 2. Auctions except as required by state law.
- 3. The servicing, repair, or fabrication of motor vehicles, boats, trailers, lawn mowers, appliances, or other similar equipment.
- 4. The operation by a lessee of power tools, spray painting equipment, table saws, laths, compressors, welding equipment, kilns, or other similar equipment.
- 5. The establishment of a transfer and storage business.
- 6. Any use that is noxious or offensive because of odors, dust, noise, fumes, or vibrations.
- 7. The storage of hazardous chemicals or materials including filled gasoline and propane storage tanks.
- 8. No electrical power supply shall be accessible to the renter/lessee of the storage unit with the exception of lighting fixtures and climate controls.
- **II. Bulk Regulations**
- a. The bulk regulations of the CMU-3 District shall apply.
- III. Landscaping, Screening, and Building Design:
- a. A detailed landscaping and screening plan shall be submitted for the review and approval of the Office of Planning and Development with the Final Plat.
- b. A Class III Type C buffer shall be along the east property line that abuts residential zoning.
- c. A Type S-10 Streetscape shall be along East Shelby Drive and Gleneagles Road.
- IV. Signs:
- a. Signs shall be regulated in accordance with the requirements of the CMU-1 District.
- i. One detached ground mounted monument sign.
- b. All signs shall be set back a minimum of 15 feet from right of way.
- V. Drainage
- a. Drainage improvements including possible on-site detention to be provided under contract in accordance with the Subdivision Regulations and the City of Memphis Drainage Manual.
- b. The following note shall be placed on the final plat of any development requiring on-site storm water detention facilities: The areas denoted by "Reserved for Storm Water Detention" shall not be used as a building site or filled without first obtaining written permission from the City or County Engineer, as applicable. The storm water detention systems located in these areas, except for those parts located in a public drainage easement, shall be owned and maintained by the property owner and/or property owners' association. Such maintenance shall be performed so as to ensure that the system operates in accordance with the approved plan on file in the City/County Engineer's Office. Such maintenance shall include, but not be limited to: removal of sedimentation, fallen objects, debris and trash; mowing; outlet cleaning; and repair of drainage structures
- VI. A Final Plan shall be filed within five years of the approval of the Outline Plan.
- VII. Site Plan Review by the Land Use Control Board:
- a. A site plan shall be submitted for the review, comment and recommendation of the Office of Planning and Development (OPD) and appropriate City and County agencies and the approval of the Land Use Control Board prior to
- approval of any final plan.

- b. The site plan shall be submitted at least 35 days prior to a Land Use Control Board meeting and shall include the following information:
- i. The location, dimensions, floor area and height of all buildings, structures, signs and parking areas.
- ii. The proposed exterior appearance of buildings and signs.
- iii. Proposed means of access and circulation of automobile and pedestrian traffic.

CONCEPT PLAN



dpd STAFF REPORT

AGENDA ITEM: 8

CASE NUMBER: PD 2023-020 (Corres. PD 84 – 385) **L.U.C.B. MEETING:** October 12, 2023

DEVELOPMENT: The Villages of Bennington

LOCATION: 7057 Shelby Drive

COUNCIL DISTRICT: District 3 and Super District 9 – Positions 1, 2, and 3

OWNER/APPLICANT: Focal Point Investment, LLC

REPRESENTATIVE: Dedrick Brittenum, Brittenum Law

REQUEST: Amendment to The Villages of Bennington PD to allow self-service storage

AREA: +/- 6.386 acres

EXISTING ZONING: Commercial Mixed – Use (CMU-1)

CONCLUSIONS

- 1. The applicant is requesting an amendment to the existing PD to allow self-service storage.
- 2. This amendment is consistent with Memphis 3.0 and the Mid-South Regional Resilience Master Plan.
- 3. This application is subject to a final plan review.
- 4. There was a previous request in 2019 to allow a car wash on a portion of the site that was rejected. The proposed use was inconsistent with Memphis 3.0.

CONSISTENCY WITH MEMPHIS 3.0

This proposal is consistent with the Memphis 3.0 General Plan per the land use decision criteria. See further analysis on pages 20 - 22 of this report.

RECOMMENDATION

Approval with conditions

Staff Writer: Alexis Longstreet E-mail: Alexis.Longstreet@memphistn.gov

Staff Report October 12, 2023 PD 2023-020 Page 2

GENERAL INFORMATION

Street Frontage: East Shelby Drive +/-245.8 linear feet

Gleneagles Drive +/-503.9 linear feet

Zoning Atlas Page: 44

Parcel ID: 093700 00566

Existing Zoning: Commercial Mixed – Use (CMU-1)

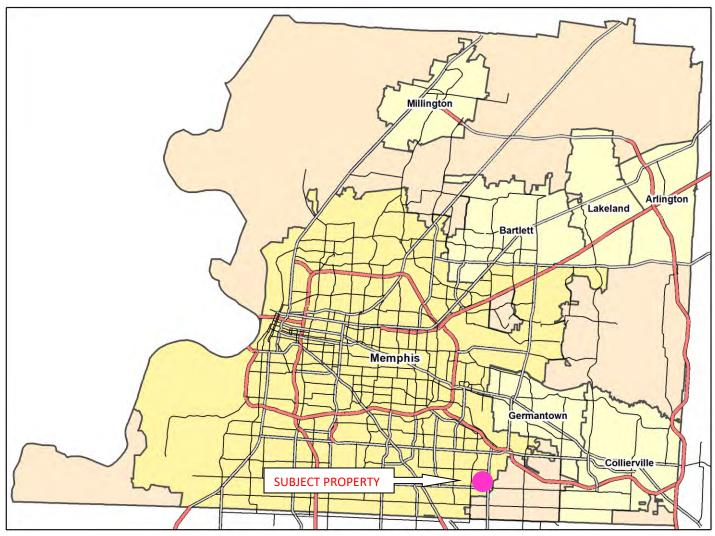
NEIGHBORHOOD MEETING

The meeting was held at 6:00 PM on Wednesday, September 27, 2023, at Hickory Hill Community Center, 3910 Ridegway Road.

PUBLIC NOTICE

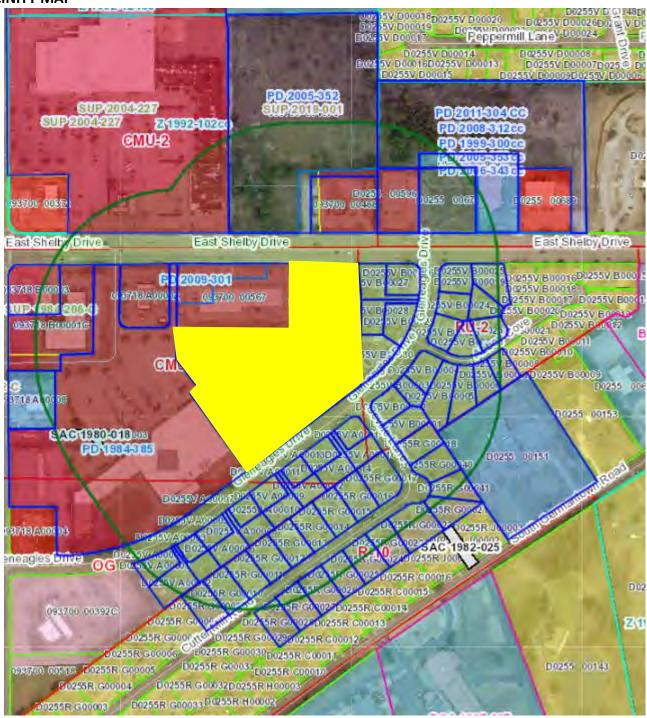
In accordance with Sub-Section 9.3.4A of the Unified Development Code, a notice of public hearing is required to be mailed and signs posted. A total of 71 notices were mailed on September 27, 2023, and a total of 1 sign posted at the subject property. The sign affidavit has been added to this report.

LOCATION MAP



Subject property located within the pink circle, Burlington neighborhood

VICINITY MAP



Subject property highlighted in yellow

AERIAL



Subject property outlined in yellow

ZONING MAP



Subject property highlighted in yellow

Existing Zoning: Commercial Mixed – Use (CMU-1)

Surrounding Zoning

North: CMU-2

East: RU-2

South: OG

West: CMU-1

LAND USE MAP




Subject property outlined in electric blue indicated by a pink star

SITE PHOTOS

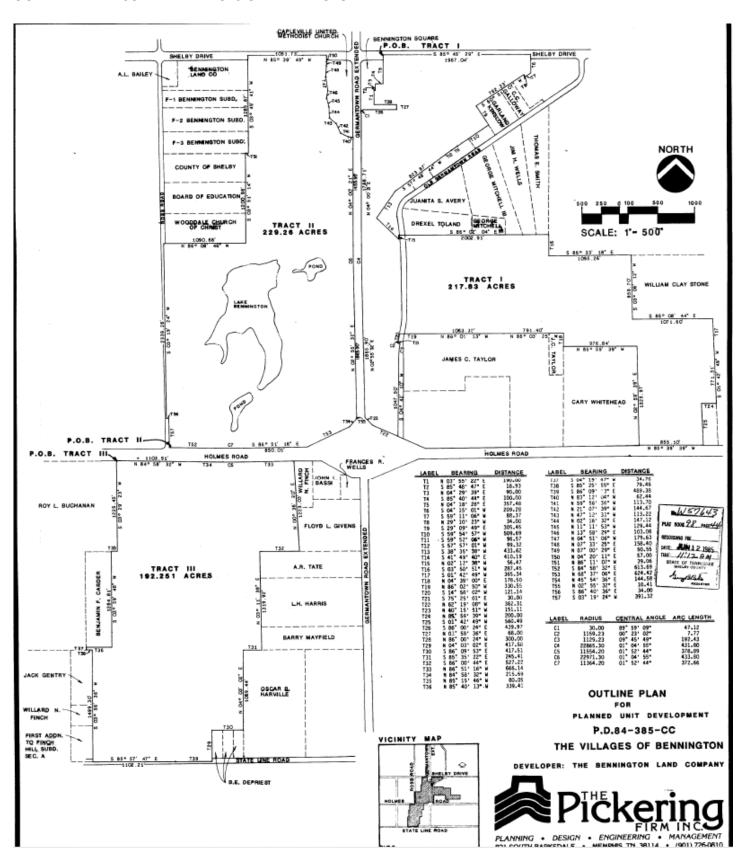


View of the subject property from East Shelby Drive

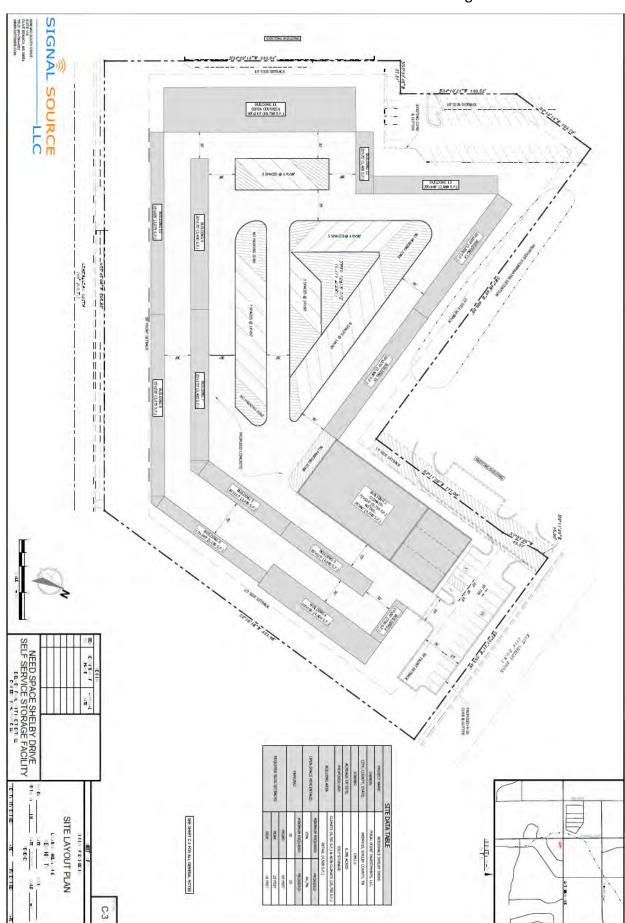


View of the subject property from Gleneagles Drive

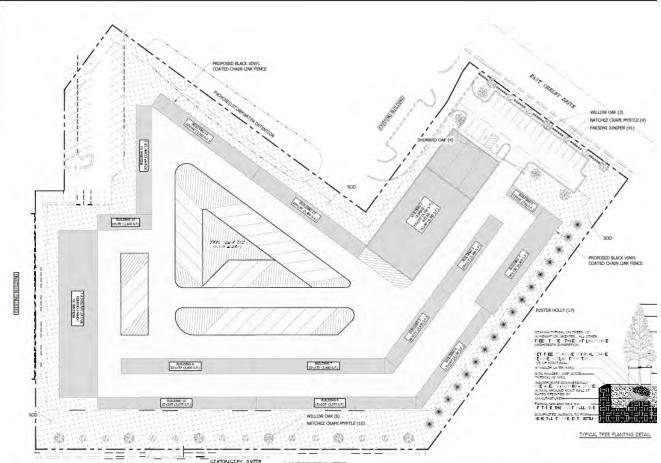
OUTLINE PLAN 1984 THE VILLAGES OF BENNINGTON



SITE PLAN 2023



LANDSCAPE PLAN



PLANT SCHEDULE

TREES	QTY	SIZE	SPACING
NATCHEZ CRAPE MYRTLE (LAGERSTROEMIA INDICA X FAURIEL 'NATCHEZ')	14	8° HT.	AS SHOWN
WILLOW OAK (QUERCUS PHELLOS)	9	3.5° CAL.	AS SHOWN
SHUMARD OAK (QUERCUS SHUMARDII)	4	3.5" CAL.	AS SHOWN
FOSTER HOLLY (LLEX OPACA "FOSTERI #2)	17	3.5" CAL.	25' O.C.
SHRUBS	QTY	SIZE	SPACENG
PARSONI JUNIPER (JUNIPERSUS CHINENSIS 'PARSONII')	41	3 GAL.	36" O.C.

LANDSCAPE NOTES:

- THE QUANTIES OF PLANT MATERIAL SHOWN ON PLAN ARE TO SUPERCEED THOSE LISTED IN THE PLANT MATERIAL SCHEDULE. THE LANDSCAPE CONTRACTOR SHALL CONFIRM QUANTIES OF PLANT MATERIAL AS SHOWN PER PLAN.
- PLANTS, DESIGNATED "BBB" IN THE PLANT LIST, SHALL BE BALLED AND BURLAPPED THEY SHALL BE DUG WITH FIRM, NATURAL BALLS OF EARTH OF SUFFICIENT DIAMETER AND DEPTH TO BROWNESS THE FIRROUS AND FEEDING ROOT SYSTEM NECESSARY FOR FULL RECOVERY OF THE PLANT. BALLS SHALL BE FIRMLY WRAPPED WITH BURLAP OR SIMILAR MATERIAL AND BOUND WITH TWINE OR CORD.
- ONLY "HEMP" BURLAP AND TWINE SHALL BE USED. NO TREATED OR PRESERVED BURLAP OR TWINE IS ALLOWED. ALL HEMP TWINE ATTACHED TO THE TREE TRUNK IS TO BE REMOVED AFTER PLANTING. THE TOP ONE-THIRD OF THE ROOT BALL IS TO HAVE ALL BURLAP AND TWINE REMOVED.
- THE BALLS OF "BBB" PLANTS, WHICH CANNOT BE PLANTED IMMEDIATELY UPON DELIVERY, SHALL BE COVERED WITH MOIST SOIL, MULCH OR OTHER PROTECTION FROM DRYING WINDS AND SUN. ALL PLANTS SHALL BE WATERED BY THE LANDSCAPE CONTRACTOR AS NECESSARY UNTIL PLANTING.
- NO PLANT SHALL BE BOUND WITH WIRE OR ROPE AT ANY TIME SO AS TO DAMAGE THE BARK OR DISFIGURE THE BRANCHES.
- TREE BALLS SHALL HAVE A DIAMETER IN FEET EQUAL TO 10" PER CALIPER INCH OF THE TREE TO BE TRANSPLANTED.
- ALL PLANTS SHALL BE HANDLED SO THAT ROOTS ARE ADEQUATELY PROTECTED AT ALL TIMES. DURING SHIPMENT, THE ENTIRE PLANT SHALL BE PROTECTED BY TARPAULINS OR
 OTHER SUITABLE COVERING. PLANT MATERIAL SUFFERING FROM WIND BURN OR OTHER DAMAGE IS NOT ACCEPTABLE.
- NO MATERIAL, REQUIRED TO BE BALLED AND BURLAPPED, SHALL BE ACCEPTED IF THE BALL IS CRACKED OR BROKEN EITHER BEFORE OR DURING THE PROCESS OF PLANTING, OR WHEN BURLAP, STAVES, ROPES, OR PLATFORM HAVE BEEN REMOVED.
- PRIOR TO THE EXCAVATION OF PLANT PITS AND DRIVING OR PLACING OF STAKES OR DEADMEN, THE LANDSCAPE CONTRACTOR SHALL ASCERTAIN THE LOCATION OF ALL ELECTRIC CABLES, CONDUITS, UTILITY LINES, ETC., AND SHALL TAKE PROPER PRECAUTIONS TO PREVENT DAMAGE TO SUCH SUBSURFACE IMPROVEMENTS. IN THE EVENT THEY ARE UNICOVERED, THE LANDSCAPE CONTRACTOR SHALL PROMPTLY NOTIFY THE PROJECT WANAGER.
- ANY SERIES OF TREES OR SHRUBS TO BE PLACED IN A PARTICULAR ARRANGEMENT WILL BE FIELD CHECKED BY LANDSCAPE ARCHITECT FOR ACCURACY. ANY PLANTS INCORRECTLY ARRANGED SHALL BE RELOCATED WITH THE LANDSCAPE ARCHITECTS APPROVAL.
- PREMERGENT HERBICIDE (TREFLAN OR APPROVED EQUAL) SHALL BE APPLIED (IN ACCORDANCE WITH THE MANUFACTURERS INSTRUCTIONS) TO ALL PLANT BEDS PRIOR TO PLANTING FOR NOXIOUS WEED CONTROL.
- ALL PLANTING BEDS SHALL BE EXCAVATED TO RECEIVE A MINIMUM 4" DEEP LAYER OF MULCH EXCEPT FOR BOXWOOD WHICH SHALL HAVE A 1" LAYER OF MULCH.
- ALL PLANT MATERIAL IS TO BE GUARANTEED AND MAINTAINED FOR ONE (1) YEAR, GUARANTEE PERIOD SHALL START FROM DATE OF PROVISIONAL ACCEPTANCE BY OWNER.
- LANDSCAPE CONTRACTOR SHALL BE RESPONSIBLE FOR THE WATERING AND MAINTENANCE OF ALL INSTALLED PLANT MATERIAL FOR THE ONE YEAR PERIOD.
- THE CONTRACTOR SHALL BE RESPONSIBLE FOR ROTOTILLING ALL PLANTING BEDS TO A MINIMUM DEPTH OF 12*. AMEND EXISTING SOIL WITH A COMPOSTED ORGANIC MATTER TO BRING THE ORGANIC CONTENT OF THE SOIL TO A 5% DRY WEIGHT.
- TREE PLANTING PTTS: AMEND EXISTING SOIL WITH A COMPOSTED ORGANIC MATTER TO. BRING THE ORGANIC CONTENT OF THE BACKFILL TO A 5% DRY WEIGHT.
- PLANTING AREAS ARE TO HAVE SOIL TESTS PERFORMED UPON THEM TO DETERMINE IF THE PROPER SOIL ph IS PRESENT. RESULTS OF THESE TESTS ARE TO BE SENT TO THE
 LANDSCAPE AROUTECT. IF THE RESULTS OF THESE TESTS INDICATE AN IMPROPER ph, THE LANDSCAPE CONTRACTOR IS TO ADD LIME OR SULPUR, AS REQUIRED, TO BRING THE
 SOIL TO THE PROPER PILEVEL.
- DIMENSIONS FOR HEIGHT, SPREAD AND TRUNK, AS SPECIFIED ON THE MATERIAL SCHEDULE IS A GENERAL GUIDE FOR THE MINIMUM DESIRED SIZE OF EACH PLANT.

STAFF ANALYSIS

Request

The application, planned development general provisions, and letter of intent have been added to this report.

The request Is to amend the original Planned Development 1984-385 to allow low-impact self-service storage within CMU-1 zoning district.

Applicability

Staff agrees the applicability standards and criteria as set out in Section 4.10.2 of the Unified Development Code are or will be met.

4.10.2 Applicability

The governing bodies may, upon proper application, grant a special use permit for a planned development (see Chapter 9.6) for a tract of any size within the City or for tracts of at least three acres in unincorporated Shelby County to facilitate the use of flexible techniques of land development and site design, by providing relief from district requirements designed for conventional developments, and may establish standards and procedures for planned developments in order to obtain one or more of the following objectives:

- A. Environmental design in the development of land that is of a higher quality than is possible under the regulations otherwise applicable to the property.
- B. Diversification in the uses permitted and variation in the relationship of uses, structures, open space and height of structures in developments intended as cohesive, unified projects.
- C. Functional and beneficial uses of open space areas.
- D. Preservation of natural features of a development site.
- E. Creation of a safe and desirable living environment for residential areas characterized by a unified building and site development program.
- F. Rational and economic development in relation to public services.
- G. Efficient and effective traffic circulation, both within and adjacent to the development site, that supports or enhances the approved transportation network.
- H. Creation of a variety of housing compatible with surrounding neighborhoods to provide a greater choice of types of environment and living units.
- I. Revitalization of established commercial centers of integrated design to order to encourage the rehabilitation of such centers in order to meet current market preferences.
- J. Provision in attractive and appropriate locations for business and manufacturing uses in well-designed buildings and provision of opportunities for employment closer to residence with a reduction in travel time from home to work.
- K. Consistency with the Memphis 3.0 General Plan.

General Provisions

Staff agrees the general provisions standards and criteria as set out in Section 4.10.3 of the Unified Development Code are or will be met.

4.10.3 General Provisions

The governing bodies may grant a special use permit for a planned development which modifies the applicable district regulations and other regulations of this development code upon written findings and recommendations of the Land Use Control Board and the Planning Director which shall be forwarded pursuant to provisions

October 12, 2023 Page 13

contained in this Chapter.

A. The proposed development will not unduly injure or damage the use, value and enjoyment of surrounding property nor unduly hinder or prevent the development of surrounding property in accordance with the current development policies and plans of the City and County.

- B. An approved water supply, community waste water treatment and disposal, and storm water drainage facilities that are adequate to serve the proposed development have been or will be provided concurrent with the development.
- C. The location and arrangement of the structures, parking areas, walks, lighting and other service facilities shall be compatible with the surrounding land uses, and any part of the proposed development not used for structures, parking and loading areas or access way shall be landscaped or otherwise improved except where natural features are such as to justify preservation.
- D. Any modification of the district standards that would otherwise be applicable to the site are warranted by the design of the outline plan and the amenities incorporated therein, and are not inconsistent with the public interest.
- E. Homeowners' associations or some other responsible party shall be required to maintain any and all common open space and/or common elements.
- F. Lots of record are created with the recording of a planned development final plan.

Commercial or Industrial Criteria

Staff agrees the additional planned commercial or industrial development criteria as set out in Section 4.10.5 of the Unified Development Code are or will be met.

4.10.5 Planned Commercial or Industrial Developments

Approval of a planned commercial or industrial development may be issued by the governing bodies for buildings or premises to be used for the retail sale of merchandise and services, parking areas, office buildings, hotels and motels and similar facilities ordinarily accepted as commercial center uses and those industrial uses which can be reasonably be expected to function in a compatible manner with the other permitted uses in the area. In addition to the applicable standards and criteria set forth in Section 4.10.3, planned commercial or industrial developments shall comply with the following standards:

A. Screening

When commercial or industrial structures or uses in a planned commercial or industrial development abut a residential district or permitted residential buildings in the same development, screening may be required by the governing bodies.

B. Display of Merchandise

All business, manufacturing and processing shall be conducted, and all merchandise and materials shall be displayed and stored, within a completely enclosed building or within an open area which is completely screened from the view of adjacent properties and public rights-of-way, provided, however, that when an automobile service station or gasoline sales are permitted in a planned commercial development, gasoline may be sold from pumps outside of a structure.

C. Accessibility

The site shall be accessible from the proposed street network in the vicinity which will be adequate to carry the anticipated traffic of the proposed development. The streets and driveways on the site of the proposed development shall be adequate to serve the enterprises located in the proposed development.

D. Landscaping

Landscaping shall be required to provide screening of objectionable views of uses and the reduction

of noise. High-rise buildings shall be located within the development in such a way as to minimize any adverse impact on adjoining low-rise buildings.

Approval Criteria

Staff agrees the approval criteria as set out in Section 9.6.9 of the Unified Development Code are being met.

9.6.9 Approval Criteria

No special use permit or planned development shall be approved unless the following findings are made concerning the application:

- A. The project will not have a substantial or undue adverse effect upon adjacent property, the character of the neighborhood, traffic conditions, parking, utility facilities and other matters affecting the public health, safety, and general welfare.
- B. The project will be constructed, arranged and operated so as to be compatible with the immediate vicinity and not interfere with the development and use of adjacent property in accordance with the applicable district regulations.
- C. The project will be served adequately by essential public facilities and services such as streets, parking, drainage, refuse disposal, fire protection and emergency services, water and sewers; or that the applicant will provide adequately for such services.
- D. The project will not result in the destruction, loss or damage of any feature determined by the governing bodies to be of significant natural, scenic or historic importance.
- E. The project complies with all additional standards imposed on it by any particular provisions authorizing such use.
- F. The request will not adversely affect any plans to be considered (see Chapter 1.9), or violate the character of existing standards for development of the adjacent properties.
- G. The governing bodies may impose conditions to minimize adverse effects on the neighborhood or on public facilities, and to insure compatibility of the proposed development with surrounding properties, uses, and the purpose and intent of this development code.
- H. Any decision to deny a special use permit request to place, construct, or modify personal wireless service facilities shall be in writing and supported by substantial evidence contained in a written record, per the Telecommunications Act of 1996, 47 USC 332(c)(7)(B)(iii). The review body may not take into account any environmental or health concerns.

Site Description

The subject property is +/-6.386 acres located on East Shelby Drive. The site is a part of PD 84-385 with the referenced underlying zoning of CMU-1 and it is vacant land. There is an existing curb cut around the center of the site's frontage along Gleneagles Drive that will be closed. The parcel was included in Tract I of PD 84-385 and in area outlined as Gleneagles Center.

Site Plan Review

A detailed site plan review will be completed during the final plan review process.

Conclusions

- 1. The applicant is requesting an amendment to the existing PD to allow self-service storage.
- 2. This amendment is consistent with Memphis 3.0 and the Mid-South Regional Resilience Master Plan.
- 3. This application is subject to a final plan review.
- 4. There was a previous request in 2019 to allow a car wash on a portion of the site that was rejected. The proposed use was inconsistent with Memphis 3.0.

RECOMMENDATION

Staff recommends approval with site plan conditions:

- 1. The site plan submitted for final review should note the access point along East Shelby Drive.
- 2. The site plan submitted for final review should show the closure of the access point shown on Gleneagles Drive.

Site Conditions

Outline Plan Conditions

Outline Plan Conditions

- I. Uses Permitted:
- a. Any use permitted by right or by administrative site plan review in the Commercial Mixed Use (CMU-3) District.
- i. Permitted Accessory Activities for the self-storage includes the sale of items by the self-storage operator that are accessory to the self-storage use (cardboard boxes, packing materials, tape are typical examples) shall be permitted.
- ii. Prohibited Activities include but are not limited to the following:
- 1. No activities other than the rental of storage units and pick-up and deposit of dead storage shall be allowed on the premises.
- 2. Auctions except as required by state law.
- 3. The servicing, repair, or fabrication of motor vehicles, boats, trailers, lawn mowers, appliances, or other similar equipment.
- 4. The operation by a lessee of power tools, spray painting equipment, table saws, laths, compressors, welding equipment, kilns, or other similar equipment.
- 5. The establishment of a transfer and storage business.
- 6. Any use that is noxious or offensive because of odors, dust, noise, fumes, or vibrations.
- 7. The storage of hazardous chemicals or materials including filled gasoline and propane storage tanks.
- 8. No electrical power supply shall be accessible to the renter/lessee of the storage unit with the exception of lighting fixtures and climate controls.
- **II. Bulk Regulations**
- a. The bulk regulations of the CMU-3 District shall apply.
- III. Landscaping, Screening, and Building Design:
- a. A detailed landscaping and screening plan shall be submitted for the review and approval of the Office of Planning and Development with the Final Plat.
- b. A Class III Type C buffer shall be along the east property line that abuts residential zoning.
- c. A Type S-10 Streetscape shall be along East Shelby Drive and Gleneagles Road.
- IV. Signs:
- a. Signs shall be regulated in accordance with the requirements of the CMU-1 District.

Staff Report PD 2023-020 October 12, 2023 Page 16

- i. One detached ground mounted monument sign.
- b. All signs shall be set back a minimum of 15 feet from right of way.
- V. Drainage
- a. Drainage improvements including possible on-site detention to be provided under contract in accordance with the Subdivision Regulations and the City of Memphis Drainage Manual.
- b. The following note shall be placed on the final plat of any development requiring on-site storm water detention facilities: The areas denoted by "Reserved for Storm Water Detention" shall not be used as a building site or filled without first obtaining written permission from the City or County Engineer, as applicable. The storm water detention systems located in these areas, except for those parts located in a public drainage easement, shall be owned and maintained by the property owner and/or property owners' association. Such maintenance shall be performed so as to ensure that the system operates in accordance with the approved plan on file in the City/County Engineer's Office. Such maintenance shall include, but not be limited to: removal of sedimentation, fallen objects, debris and trash; mowing; outlet cleaning; and repair of drainage structures
- VI. A Final Plan shall be filed within five years of the approval of the Outline Plan.
- VII. Site Plan Review by the Land Use Control Board:
- a. A site plan shall be submitted for the review, comment and recommendation of the Office of Planning and Development (OPD) and appropriate City and County agencies and the approval of the Land Use Control Board prior to approval of any final plan.
- b. The site plan shall be submitted at least 35 days prior to a Land Use Control Board meeting and shall include the following information:
- i. The location, dimensions, floor area and height of all buildings, structures, signs and parking areas.
- ii. The proposed exterior appearance of buildings and signs.
- iii. Proposed means of access and circulation of automobile and pedestrian traffic.

DEPARTMENTAL COMMENTS

The following comments were provided by agencies to which this application was referred:

City/County Engineer:

1. Standard Public Improvement Contract or Right-Of-Way Permit as required in Section 5.5.5 of the Unified Development Code.

Sewers:

2. The availability of City sanitary sewer is unknown at this time. Once the developer has submitted proposed sewer discharge rates to the City's Sewer Design Dept, a determination can be made as to available sewer capacity.

Roads:

- 3. The Developer shall be responsible for the repair and/or replacement of all existing curb and gutter along the frontage of this site as necessary.
- 4. All existing sidewalks and curb openings along the frontage of this site shall be inspected for ADA compliance. The developer shall be responsible for any reconstruction or repair necessary to meet City standards.

Traffic Control Provisions:

- 5. The developer shall provide a traffic control plan to the city engineer that shows the phasing for each street frontage during demolition and construction of curb gutter and sidewalk. Upon completion of sidewalk and curb and gutter improvements, a minimum 5-foot-wide pedestrian pathway shall be provided throughout the remainder of the project. In the event that the existing right of way width does not allow for a 5-foot clear pedestrian path, an exception may be considered.
- 6. Any closure of the right of way shall be time limited to the active demolition and construction of sidewalks and curb and gutter. Continuous unwarranted closure of the right of way shall not be allowed for the duration

October 12, 2023 Page 17

of the project. The developer shall provide on the traffic control plan, the time needed per phase to complete that portion of the work. Time limits will begin on the day of closure and will be monitored by the Engineering construction inspectors on the job.

7. The developer's engineer shall submit a Trip Generation Report that documents the proposed land use, scope and anticipated traffic demand associated with the proposed development. A detailed Traffic Impact Study will be required when the accepted Trip Generation Report indicates that the number for projected trips meets or exceeds the criteria listed in Section 210-Traffic Impact Policy for Land Development of the City of Memphis Division of Engineering Design and Policy Review Manual. Any required Traffic Impact Study will need to be formally approved by the City of Memphis, Traffic Engineering Department.

Curb Cuts/Access:

- 8. The City Engineer shall approve the design, number, and location of curb cuts.
- 9. Any existing nonconforming curb cuts shall be modified to meet current City Standards or closed with curb, gutter, and sidewalk.
- 10. Will require engineering ASPR.

Drainage:

- 11. A grading and drainage plan for the site shall be submitted to the City Engineer for review and approval prior to recording of the final plat.
- 12. Drainage improvements, including possible on-site detention, shall be provided under a Standard Subdivision contract in accordance with Unified Development Code and the City of Memphis/Shelby County Storm Water Management Manual.
- 13. Drainage data for assessment of on-site detention requirements shall be submitted to the City Engineer.
- 14. The following note shall be placed on the final plat of any development requiring on-site storm water detention facilities: The areas denoted by "Reserved for Storm Water Detention" shall not be used as a building site or filled without first obtaining written permission from the City and/or County Engineer. The storm water detention systems located in these areas, except for those parts located in a public drainage easement, shall be owned and maintained by the property owner and/or property owners' association. Such maintenance shall be performed so as to ensure that the system operates in accordance with the approved plan on file in the City and/or County Engineer's Office. Such maintenance shall include, but not be limited to removal of sedimentation, fallen objects, debris and trash, mowing, outlet cleaning, and repair of drainage structures.
- 15. The developer should be aware of his obligation under 40 CFR 122.26(b)(14) and TCA 69-3-101 et. seq. to submit a Notice of Intent (NOI) to the Tennessee Division of Water Pollution Control to address the discharge of storm water associated with the clearing and grading activity on this site.

General Notes:

- 16. The width of all existing off-street sewer easements shall be widened to meet current city standards.
- 17. Development is greater than 1 acre and will require detention.
- 18. No other utilities or services may occupy sanitary sewer easements in private drives and yards except for crossings.
- 19. All connections to the sewer shall be at manholes only.
- 20. All commons, open areas, lakes, drainage detention facilities, private streets, private sewers and private drainage systems shall be owned and maintained by a Property Owner's Association. A statement to this effect shall appear on the final plat.
- 21. Required landscaping shall not be placed on sewer or drainage easements.

October 12, 2023 Page 18

City/County Fire Division:

- · All design and construction shall comply with the 2021 edition of the International Fire Code (as locally amended) and referenced standards.
- Fire apparatus access shall comply with section 503.
- · Where security gates are installed that affect required fire apparatus access roads, they shall comply with section 503.6 (as amended).
- · Fire protection water supplies (including fire hydrants) shall comply with section 507.
- Where fire apparatus access roads or a water supply for fire protection are required to be installed, such protection shall be installed and made serviceable prior to and during the time of construction except when approved alternate methods of protection are provided.
- IFC 510 In-building two-way emergency responder communication coverage shall be provided in all new and existing buildings. Buildings and structures that cannot support the required level of coverage shall be equipped with systems and components to enhance signals and achieve the required level of communication coverage.
- · A detailed plans review will be conducted by the Memphis Fire Prevention Bureau upon receipt of complete construction documents. Plans shall be submitted to the Shelby County Office of Code Enforcement.

City Real Estate: No comments received.

City/County Health Department: No comments received.

Shelby County Schools: No comments received.

Construction Code Enforcement: No comments received.

Memphis Light, Gas and Water: No comments received.

Office of Sustainability and Resilience:

Located in Zone 1 of the Resilience Zone Framework:

Zone 1 areas have the lowest level of development risk and conflict. These areas avoid high risk disaster zones, such as floodplains, and they also do not conflict with sensitive ecological areas. These areas are the most straightforward for development, and development would have the lowest impact on regional resilience. Consider incorporating the protection of ecological assets while balancing the promotion of low-impact site design and compact development typologies in appropriate areas.

Staff Report PD 2023-020

October 12, 2023 Page 19

According to aerial photography, the site currently has a moderate amount of tree cover. The submitted site plan shows that there will be some replanting as part of the final site design, particularly along the eastern and southern property lines.

The site is currently cleared and vacant, so any development on the site would increase the amount of impervious surfaces on the site.

The applicant has included plans for an area reserved for stormwater detention.

Consistent with the Mid-South Regional Resilience Master Plan best practices: Yes

This application is generally consistent with the Mid-South Regional Resilience Master Plan. The site is located in Zone 1, where development is encouraged, which is consistent with Section 4.1 – Resilient Sites. However, the plan as proposed increases the amount of impervious surfaces, which would be in conflict with the recommendations of Section 2.3 – Low-Impact Development.

Consistent with the Memphis Area Climate Action Plan best practices: N/A

Recommendations: Staff recommends the incorporation of Low-Impact Development (LID) techniques in the design of the site, particularly in the central parking areas surrounded by the storage buildings.

Office of Comprehensive Planning: See page 20 – 22

Comprehensive Planning Review of Memphis 3.0 Consistency

This summary is being produced in response to the following application to support the Land Use and Development Services department in their recommendation: PD 23-20: Burlington

Site Address/Location: 7057 Shelby Dr

Overlay District/Historic District/Flood Zone: Not in an Overlay District, Historic District, or Flood Zone

Future Land Use Designation: Low Intensity Commercial and Services (CSL)

Street Type: Parkway

The applicant is requesting a Planned Development Amendment to allow a low-impact, self-storage facility to serve the surrounding area.

The following information about the land use designation can be found on pages 76 - 122:



Red polygon indicates the application site on the Future Land Use Map.

2. Land Use Description/Intent

Low Intensity Commercial and Service (CSL) areas are typically not associated with anchors. These areas may include neighborhood supporting commercial uses such as retail sales and services, offices, restaurants, funeral services, small-scale recreation, social service institutions, and occasional upper-story residential. Graphic portrayal of CSL is to the right.



"CSL" Form & Location Characteristics

Commercial and services uses, 1-4 stories height.

"CSL" Zoning Notes

Generally compatible with the following zone districts: CMU-1 without frontage requirements, OG, SDBP in accordance with Form and characteristics listed above.

Existing, Adjacent Land Use and Zoning

Existing Land Use and Zoning: Vacant, CMU-1

Adjacent Land Use and Zoning: Single-family, Commercial and Vacant Land; CMU-1, RU-2, RU-2 and R-10

Overall Compatibility: This requested use is compatible with the land use description/intent, form & location characteristics, zoning notes, and existing, adjacent land use and zoning.



Red polygon denotes the proposed site on the Degree of Change Map. There is no Degree of Change.

- 4. Degree of Change Description: N/A
- 5. Objectives/Actions Consistent with Goal 1, Complete, Cohesive, Communities: N/A
- 6. Pertinent Sections of Memphis 3.0 that Address Land Use Recommendations: N/A

Consistency Analysis Summary

The applicant is requesting a Planned Development Amendment to allow a low-impact, self-storage facility to serve the surrounding area.

This requested use is compatible with the land use description/intent, form & location characteristics, zoning notes, and existing, adjacent land use and zoning.

Based on the information provided, the proposal is $\underline{\sf CONSISTENT}$ with the Memphis 3.0 Comprehensive Plan.

Summary Compiled by: Romana Haque Suravi, Comprehensive Planning.

APPLICATION



Record Summary for Planned Development

Record Detail Information

Record Type: Planned Development Record Status: Pending

Opened Date: September 8, 2023

Record Number: PD 2023-020 Expiration Date:

Record Name: The Villages of Bennington PD Amendment

Description of Work: A proposed Planned Development Amendment to allow a low-impact, self-storage facility to serve the surrounding area. We are requesting approval to add self-storage to the list of

approved uses within the Gleneagles Center/Village of Red Maples section of the PD.

Parent Record Number:

Address:

7057 SHELBY DR, MEMPHIS 38125

Owner Information

Primary Owner Name
Y LWA LLC

Owner Address Owner Phone

7886 WINCHESTER RD, MEMPHIS, TN 38125

Parcel Information

093700 00566

Data Fields

PREAPPLICATION MEETING

Name of DPD Planner Date of Meeting

Pre-application Meeting Type

Norman Saliba 07/29/2023 In Person

Page 1 of 4 PD 2023-020

GENERAL PROJECT INFORMATION

Planned Development Type Amendment to Existing PD

Previous Docket / Case Number 84-383-CC
Medical Overlay / Uptown No

If this development is located in unincorporated Shelby County, is the tract at least three acres? (Note a tract of less than three acres is not eligible for a planned development in unincorporated Shelby County)

Is this application in response to a citation, stop

work order, or zoning letter

If yes, please provide a copy of the citation, stop work order, and/or zoning letter along with any other relevant information

other relevant information APPROVAL CRITERIA

UDC Sub-Section 9.6.9A THE PROJECT WILL SERVE THE

SURROUNDING AREA IN A BENIFICIAL WAY AND WILL NOT ADVERSELY AFFECT THE ALL OF THE ABOVE MENTIONED CRITERIA IN A

NEGATIVE WAY.

UDC Sub-Section 9.6.9B THE PROJECT WILL BE CONSTRUCTED AND

N/A

No

ARRANGED SO AS TO NO INTERFERE WITH THE DEVELOPMENT AND/OR USE OF

ADJACENT PROPERTIES.

UDC Sub-Section 9.6.9C THE PROJECT IS ADEQUATELY SERVED BY

AVAILABLE INFRASTRUCTURE.

UDC Sub-Section 9.6.9D THERE ARE NO KNOWN FEATURES THAT

EXIST ON SITE.

UDC Sub-Section 9.6.9E THE PROJECT COMPLIES WITH ALL KNOWN

PROVISIONS.

UDC Sub-Section 9.6.9F THE PROJECT WILL NOT VIOLATE THE

CHARACTER OF THE EXISTING STANDARDS

FOR DEVELOPMENT OF ADJACENT

PROPERTIES.

GENERAL PROVISIONS

UDC Sub-Section 4.10.3A THE PROJECT WILL SERVE THE

SURROUNDING AREA IN A BENIFICIAL WAY AND WILL NOT ADVERSELY AFFECT THE ALL OF THE ABOVE MENTIONED CRITERIA IN A

NEGATIVE WAY.

REFER TO RESPONSE ABOVE (UDC 9.6.9.C)

B) An approved water supply, community waste water treatment and disposal, and storm water drainage facilities that are adequate to serve the proposed development have been or will be provided concurrent with the development C) The location and arrangement of the structures, parking and loading areas, walks, lighting and other service facilities shall be

UNDERSTOOD

Page 2 of 4 PD 2023-020

GENERAL PROVISIONS

compatible with the surrounding land uses, and any part of the proposed development not used for such facilities shall be landscaped or otherwise improved except where natural features are such as to justify preservation D) Any modification of the district standards that would otherwise be applicable to the site are warranted by the design of the outline plan and the amenities incorporated therein, and are not inconsistent with the public interest

THE PROJECT IS IN THE BEST INTEREST OF THE PUBLIC.

E) Homeowners' associations or some other responsible party shall be required to maintain any and all common open space and/or common elements UNDERSTOOD

F) Lots of record are created with the recording of a planned development final plan GIS INFORMATION

UNDERSTOOD

No Central Business Improvement District Case Laver Class Downtown Fire District No Historic District Land Use Municipality Overlay/Special Purpose District Zoning State Route Lot Subdivision Planned Development District Wellhead Protection Overlay District No

Contact Information

lame Contact Type
OCAL POINT INVESTMENTS, LLC. APPLICANT

ddress

hone

age 3 of 4 PD 2023-020

LETTER OF INTENT



Law plle

ATTORNEY AT LAW
Airways Professional Center – Aerotropolis
3385 Airways Boulevard, Suite 229
Memphis, Temessee 38146 USA
Telephone 901 347 3978
Facsimile 901 800, 1927
0020 brittenumlaw com

8 September 2023

Mr. Brett Ragsdale Via Hand Delivery
Administrator, Zoning / Urban Design
Memphis & Shelby County Office of Planning and Development
City Hall
125 North Main Street, Suite 476
Memphis, TN 38103

RE: Planned Development Amendment Application
The Villages of Bennington Planned Development P.D. 84-385-CC
Memphis, Tennessee

Dear Administrator Ragsdale:

I represent Focal Point Investments, Inc. of Olive Branch, Mississippi for a Planned Development Amendment application to develop a portion of the above tract for self-storage use. The request is to add self-storage to the list of approved uses within the Gleaneagles Center/Village of Red Maples section of the PD. The subject site is 6.386 acres and was approved in the mid-1980's with C-L uses, now CMU-1. The property is vacant and a self-storage use requires CMU-3 zoning. It is in a vicinity that currently has residential zoning to the east with high density commercial to the west. The site sits on the south side of Shelby Drive east of Germantown Road Extended.

The application seeks approval for a low impact, self-storage facility to serve the surrounding area. The Memphis 3.0 Comprehensive Plan, Future Land Use Planning Map recommends low intensity commercial and services as a land use category for the area. The facility site is located within an existing designated commercial center and will have value-added improvements. Please find enclosed the Land Use Control Board Planned Development Application with supporting documents. Your favorable recommendations is requested for this case.

Thank you for your attention and should you have questions or comments, please advise. I remain.

Dedrick Brittenum, Jr. enclosure

SIGN AFFIDAVIT

AFFIDAVIT

	depose and say that at 11:24 am/pm
on the 15TH day of SEPTEMBER 2023	, I posted 1 Public Notice Sign(s)
pertaining to Case No. PD 23-020 at 7057 I	
providing notice of a Public Hearing before the (check one):
Land Use Control Board	
Board of Adjustment	
Memphis City Council	
Shelby County Board of Commissioners	
Shelby County Board of Commissioners	nn, a photograph of said sign(s) being
Shelby County Board of Commissioners for consideration of a proposed land use action attached hereon and a copy of the sign purch	시간 그리고 말이 되었다고 하는 사람이 나가 그래요 그리고 나는 바라그리고 하다고 있다고 하는데 하다.
Shelby County Board of Commissioners for consideration of a proposed land use action attached hereon and a copy of the sign purch	시간 그리고 같아 하네요요요~ 그렇게 다 이번 그래? 그리고 그리네트 모바다그림 때 시요요요 한다.
Shelby County Board of Commissioners for consideration of a proposed land use action attached hereon and a copy of the sign purch	시간 그 그 그림이 되었다고 그 사람이 나가 그래요 그는 그리네는 중 프리스트를 하고 있습니다. "^
Shelby County Board of Commissioners for consideration of a proposed land use action attached hereon and a copy of the sign purch hereto. KYLE HAM	ase receipt or rental contract attached
Shelby County Board of Commissioners for consideration of a proposed land use action attached hereon and a copy of the sign purch hereto. KYLE HAM Owner, Applicant or Representative	ase receipt or rental contract attached 09/15/2023 Date
Shelby County Board of Commissioners for consideration of a proposed land use action attached hereon and a copy of the sign purch hereto. KYLE HAM Owner, Applicant or Representative Subscribed and swom to before me this	ase receipt or rental contract attached 09/15/2023 Date
Shelby County Board of Commissioners for consideration of a proposed land use action attached hereon and a copy of the sign purch hereto.	ase receipt or rental contract attached 09/15/2023 Date



Staff Report PD 2023-020 October 12, 2023 Page 28

LETTERS RECEIVED

No letters received at the time of completion of this report.



Record Summary for Planned Development

Record Detail Information

Record Type: Planned Development Record Status: Pending

Opened Date: September 8, 2023

Record Number: PD 2023-020 Expiration Date:

Record Name: The Villages of Bennington PD Amendment

Description of Work: A proposed Planned Development Amendment to allow a low-impact, self-storage facility to serve the surrounding area. We are requesting approval to add self-storage to the list of

approved uses within the Gleneagles Center/Village of Red Maples section of the PD.

Parent Record Number:

Address:

7057 SHELBY DR, MEMPHIS 38125

Owner Information

Primary Owner Name
Y LWA LLC

Owner Address
Owner Phone

7886 WINCHESTER RD, MEMPHIS, TN 38125

Parcel Information

093700 00566

Data Fields

PREAPPLICATION MEETING

Name of DPD Planner
Date of Meeting
Pre-application Meeting Type

Norman Saliba 07/29/2023 In Person

Page 1 of 4 PD 2023-020

GENERAL PROJECT INFORMATION

Planned Development Type

Previous Docket / Case Number

Medical Overlay / Uptown

If this development is located in unincorporated Shelby County, is the tract at least three acres? (Note a tract of less than three acres is not eligible for a planned development in unincorporated Shelby County)

Is this application in response to a citation, stop

work order, or zoning letter

If yes, please provide a copy of the citation, stop work order, and/or zoning letter along with any

other relevant information

APPROVAL CRITERIA

UDC Sub-Section 9.6.9A

UDC Sub-Section 9.6.9B

UDC Sub-Section 9.6.9C

UDC Sub-Section 9.6.9D

UDC Sub-Section 9.6.9E

UDC Sub-Section 9.6.9F

GENERAL PROVISIONS

UDC Sub-Section 4.10.3A

B) An approved water supply, community waste water treatment and disposal, and storm water drainage facilities that are adequate to serve the proposed development have been or will be provided concurrent with the development C) The location and arrangement of the structures, parking and loading areas, walks, lighting and other service facilities shall be

Amendment to Existing PD

84-383-CC

No

N/A

No

-

THE PROJECT WILL SERVE THE

SURROUNDING AREA IN A BENIFICIAL WAY AND WILL NOT ADVERSELY AFFECT THE ALL OF THE ABOVE MENTIONED CRITERIA IN A

NEGATIVE WAY.

THE PROJECT WILL BE CONSTRUCTED AND

ARRANGED SO AS TO NO INTERFERE WITH

THE DEVELOPMENT AND/OR USE OF

ADJACENT PROPERTIES.

THE PROJECT IS ADEQUATELY SERVED BY

AVAILABLE INFRASTRUCTURE.

THERE ARE NO KNOWN FEATURES THAT

EXIST ON SITE.

THE PROJECT COMPLIES WITH ALL KNOWN

PROVISIONS.

THE PROJECT WILL NOT VIOLATE THE

CHARACTER OF THE EXISTING STANDARDS

FOR DEVELOPMENT OF ADJACENT

PROPERTIES.

THE PROJECT WILL SERVE THE

SURROUNDING AREA IN A BENIFICIAL WAY AND WILL NOT ADVERSELY AFFECT THE ALL OF THE ABOVE MENTIONED CRITERIA IN A

NEGATIVE WAY.

REFER TO RESPONSE ABOVE (UDC 9.6.9.C)

UNDERSTOOD

Page 2 of 4 PD 2023-020

GENERAL PROVISIONS

elements

any part of the proposed development not used for such facilities shall be landscaped or otherwise improved except where natural features are such as to justify preservation D) Any modification of the district standards that would otherwise be applicable to the site are warranted by the design of the outline plan and the amenities incorporated therein, and are not incorporated with the public interest.

compatible with the surrounding land uses, and

inconsistent with the public interest

E) Homeowners' associations or some other responsible party shall be required to maintain any and all common open space and/or common

F) Lots of record are created with the recording of a planned development final plan GIS INFORMATION

Central Business Improvement District
Case Layer
Class
Downtown Fire District
Historic District
Land Use
Municipality
Overlay/Special Purpose District
Zoning

State Route
Lot
Subdivision
Planned Development District
Wellhead Protection Overlay District

THE PROJECT IS IN THE BEST INTEREST OF THE PUBLIC.

UNDERSTOOD

UNDERSTOOD

Contact Information

Name Contact Type
FOCAL POINT INVESTMENTS, LLC. APPLICANT

Address

Phone

-

Page 3 of 4 PD 2023-020

Fee Information								
Invoice #	Fee Item	Quantity	Fees	Status	Balance	Date Assessed		
1500597	Credit Card Use Fee (.026 x fee)	1	39.00	INVOICED	0.00	09/08/2023		
1500597	Planned Development - 5 acres or less	1	1,500.00	INVOICED	0.00	09/08/2023		

Total Fee Invoiced: \$1,539.00 Total Balance: \$0.00

Payment Information

Payment Amount Method of Payment \$1,539.00 Credit Card

Page 4 of 4 PD 2023-020

City Hall - 125 N. Main Street, Suite 468 - Memphis, Tennessee 38103 - (901) 636-6619

Property Owner's Affidavit

Memphis and Shelby County Unified Development Code Section 12.3.1

Brittenum

Law pllc

ATTORNEY AT LAW
Airways Professional Center – Aerotropolis
3385 Airways Boulevard, Suite 229
Memphis, Tennessee 38116 USA
Telephone 901.347.3978
Facsimile 901.800.1927
db@brittenumlaw.com

8 September 2023

Mr. Brett Ragsdale Via Hand Delivery
Administrator, Zoning / Urban Design
Memphis & Shelby County Office of Planning and Development
City Hall
125 North Main Street, Suite 476
Memphis, TN 38103

RE: Planned Development Amendment Application

The Villages of Bennington Planned Development P.D. 84-385-CC

Memphis, Tennessee

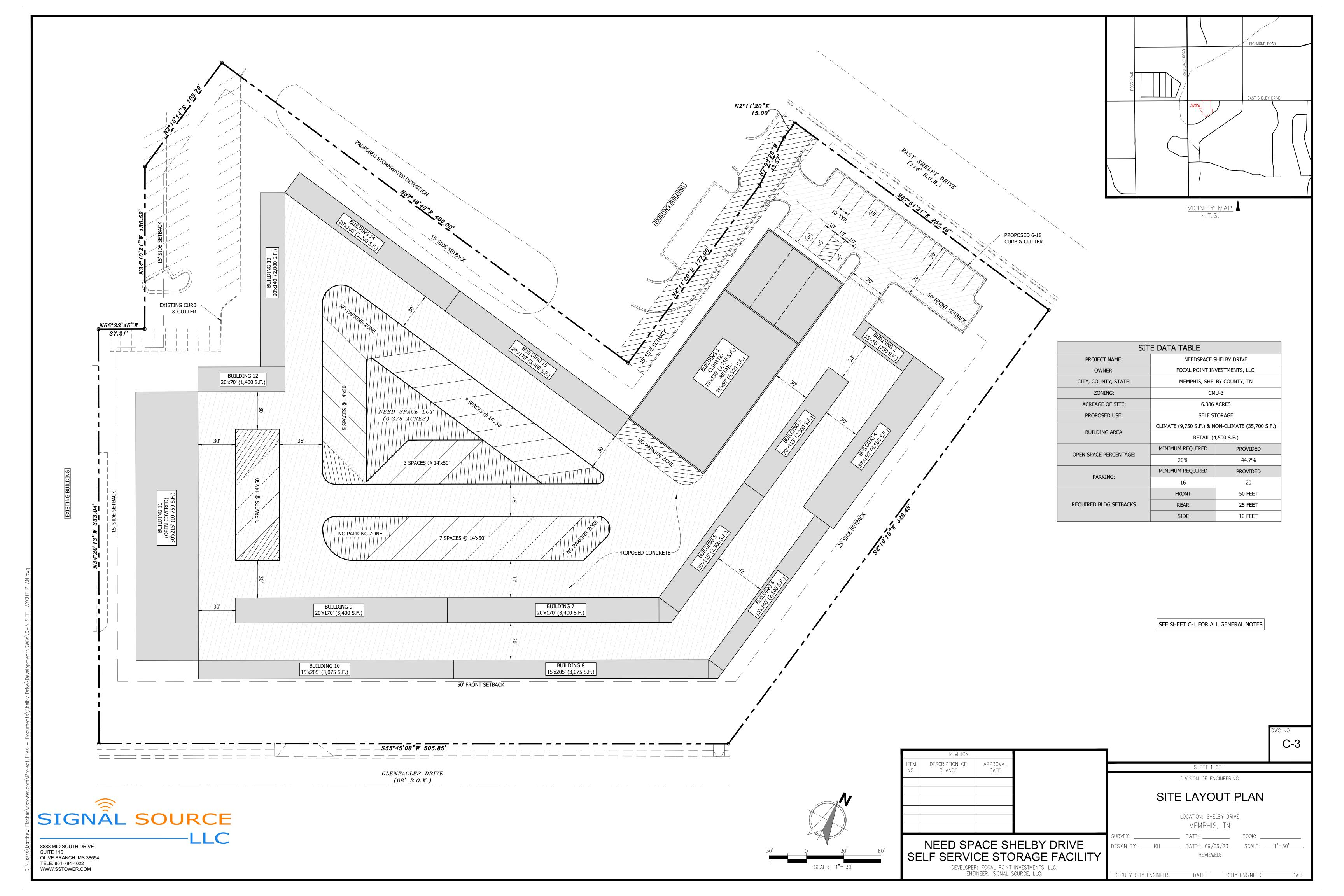
Dear Administrator Ragsdale:


I represent Focal Point Investments, Inc. of Olive Branch, Mississippi for a Planned Development Amendment application to develop a portion of the above tract for self-storage use. The request is to add self-storage to the list of approved uses within the Gleaneagles Center/Village of Red Maples section of the PD. The subject site is 6.386 acres and was approved in the mid-1980's with C-L uses, now CMU-1. The property is vacant and a self-storage use requires CMU-3 zoning. It is in a vicinity that currently has residential zoning to the east with high density commercial to the west. The site sits on the south side of Shelby Drive east of Germantown Road Extended.

The application seeks approval for a low impact, self-storage facility to serve the surrounding area. The Memphis 3.0 Comprehensive Plan, Future Land Use Planning Map recommends low intensity commercial and services as a land use category for the area. The facility site is located within an existing designated commercial center and will have value-added improvements. Please find enclosed the Land Use Control Board Planned Development Application with supporting documents. Your favorable recommendations is requested for this case.

Thank you for your attention and should you have questions or comments, please advise. I remain,

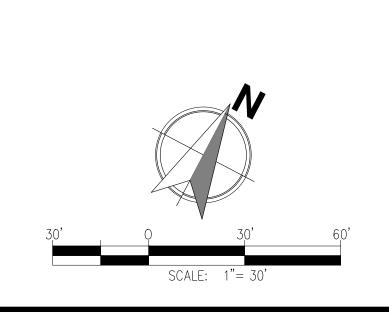
Dedrick Brittenum, Jr. enclosure

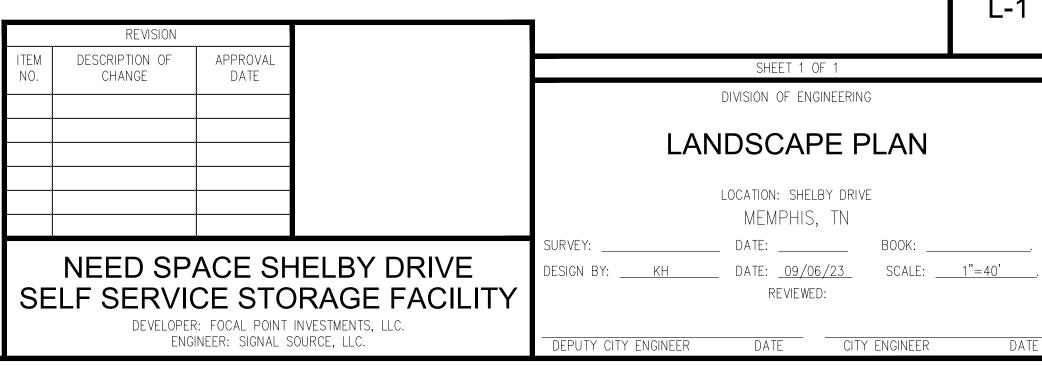






WWW.SSTOWER.COM





Outline Plan Conditions

I. Uses Permitted:

- a. Any use permitted by right or by administrative site plan review in the Commercial Mixed Use (CMU-3) District.
 - Permitted Accessory Activities for the self-storage includes the sale of items by the self-storage operator that are accessory to the self-storage use (cardboard boxes, packing materials, tape are typical examples) shall be permitted.
 - ii. Prohibited Activities include but are not limited to the following:
 - 1. No activities other than the rental of storage units and pick-up and deposit of dead storage shall be allowed on the premises.
 - 2. Auctions except as required by state law.
 - 3. The servicing, repair, or fabrication of motor vehicles, boats, trailers, lawn mowers, appliances, or other similar equipment.
 - 4. The operation by a lessee of power tools, spray painting equipment, table saws, laths, compressors, welding equipment, kilns, or other similar equipment.
 - 5. The establishment of a transfer and storage business.
 - 6. Any use that is noxious or offensive because of odors, dust, noise, fumes, or vibrations.
 - 7. The storage of hazardous chemicals or materials including filled gasoline and propane storage tanks.
 - 8. No electrical power supply shall be accessible to the renter/lessee of the storage unit with the exception of lighting fixtures and climate controls.

II. Bulk Regulations

- a. The bulk regulations of the CMU-3 District shall apply.
- III. Landscaping, Screening, and Building Design:
 - a. A detailed landscaping and screening plan shall be submitted for the review and approval of the Office of Planning and Development with the Final Plat.

- b. A Class III Type C buffer shall be along the east property line that abuts residential zoning.
- c. A Type S-10 Streetscape shall be along East Shelby Drive and Gleneagles Road.

IV. Signs:

- Signs shall be regulated in accordance with the requirements of the CMU-1 District.
 - i. One detached ground mounted monument sign.
- b. All signs shall be set back a minimum of 15 feet from right of way.

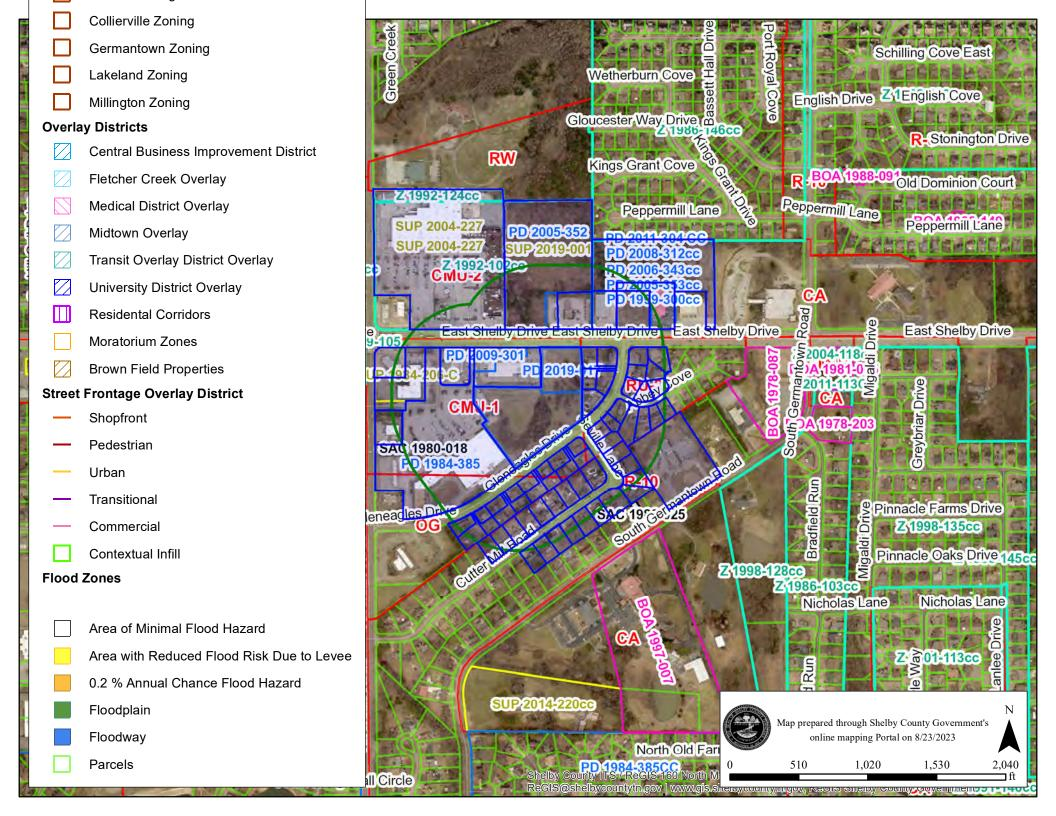
V. Drainage

- a. Drainage improvements including possible on-site detention to be provided under contract in accordance with the Subdivision Regulations and the City of Memphis Drainage Manual.
- b. The following note shall be placed on the final plat of any development requiring on-site storm water detention facilities: The areas denoted by "Reserved for Storm Water Detention" shall not be used as a building site or filled without first obtaining written permission from the City or County Engineer, as applicable. The storm water detention systems located in these areas, except for those parts located in a public drainage easement, shall be owned and maintained by the property owner and/or property owners' association. Such maintenance shall be performed so as to ensure that the system operates in accordance with the approved plan on file in the City/County Engineer's Office. Such maintenance shall include, but not be limited to: removal of sedimentation, fallen objects, debris and trash; mowing; outlet cleaning; and repair of drainage structures
- VI. A Final Plan shall be filed within five years of the approval of the Outline Plan.

VII. Site Plan Review by the Land Use Control Board:

- a. A site plan shall be submitted for the review, comment and recommendation of the Office of Planning and Development (OPD) and appropriate City and County agencies and the approval of the Land Use Control Board prior to approval of any final plan.
- b. The site plan shall be submitted at least 35 days prior to a Land Use Control Board meeting and shall include the following information:
 - i. The location, dimensions, floor area and height of all buildings, structures, signs and parking areas.

- ii. The proposed exterior appearance of buildings and signs.
- iii. Proposed means of access and circulation of automobile and pedestrian traffic.



ABUBEKER MUNA AND NESROU HOUSSEIN (RS) DUNBAR FRANK T AND WENDY L JOHNSON COOK OUT-MEMPHIS INC 4695 MAPLE FOREST DR # 5248 W GLADYS AVE # 15 LAURA LN #300 LAKELAND TN 38002 CHICAGO IL 60644 THOMASVILLE NC 27360 FULLWILEY DIANE LUVENE JAMES MCDONALDS REAL ESTATE COMPANY 7127 GLENEAGLES DR # 602 ISAAC HAYES DR # 110 N CARPENTER ST # MEMPHIS TN 38141 DYERSBURG TN 38024 CHICAGO IL 60607 MARTINEZ JUAN & MARIA A COLEY DEBORAH A SIMON WILLIAM & DELORES 4709 VALENE CIR # 7021 GLENEAGLES DR # 7124 GLENEAGLES DR # MEMPHIS TN 38141 MEMPHIS TN 38141 MEMPHIS TN 38141 SIMON WILLIAM & DELORES R COVINGTON JASON D BENNETT GERALD & FRAZEL D WHITE ATLANTIS N 7123 GLENEAGLES DR # 7079 CUTTER MILL RD # MEMPHIS TN 38141 7126 GLENEAGLES DR # MEMPHIS TN 38141 MEMPHIS TN 38141 BYNUM KATHY K WILKINSON EDWARD T JR & DONNA D JARRETT HOPE D 7116 GLENEAGLES DR # MEMPHIS TN 38141 7063 CUTTER MILL RD # 4705 VALENE CIR # MEMPHIS TN 38141 MEMPHIS TN 38141 SOUTHWEST DEVELOPMENT GROUP LLC HAWKINS KELSEA KELLY DEMETRIUS 7126 ABBEY CV # 1311 BRIGHTWATER AVE #17F 7117 GLENEAGLES DR # MEMPHIS TN 38141 BROOKLYN NY 11235 MEMPHIS TN 38141 HAYES SEAN L GEBREMICHAEL ASSEFA HOWELL TIMOTHY D & ANN W 6553 COTTINGHAM PL # 7137 ABBEY CV # 14811 CINDYWOOD DR # MEMPHIS TN 38141 MEMPHIS TN 38120 HOUSTON TX 77079 GANT-MITCHELL YVONNERESSE HENRY SHEILA R MOSS AMOS & MELISSA HENRY SHEILA R 7064 CUTTER MILL RD # 7107 GLENEAGLES DR # 7111 GLENEAGLES DR # MEMPHIS TN 38141 MEMPHIS TN 38141 MEMPHIS TN 38141 JONES CARL & RACHAEL F 7108 GLENEAGLES DR # UNITED KOREAN PRESBY CH INTELVESTMENT LLC 3099 RALEIGH MILLINGTON RD # 5821 JONES AVE # MEMPHIS TN 38141 WESTMINSTER CA 92683 MEMPHIS TN 38128

GATOR SHELBY PARTNERS LTD

7850 NW 146TH ST #4TH

MIAMI LAKES FL 33016

COVINGTON JAMES & TONYA

7121 ABBEY CV #

MEMPHIS TN 38141

CHEN HE PING & BI FANG LIN

4772 SEVILLE LN #

MEMPHIS TN 38141

CARMICHAEL ROBERT D WASHINGTON LATICIA BAXTER TERRY R & DEBOR 7133 ABBEY CV # 7067 GLENEAGLES DR # 7069 CUTTER MILL RD # MEMPHIS TN 38141 MEMPHIS TN 38141 BAXTER TERRY R & DEBORAH L BROWN SHERRY AND ERICA BROWN N'DAW MACODOU FRUMDANORF LLC 9108 COPENHAVER DR # 7125 ABBEY CV # 4849 HICKORY HILL RD POTOMAC MD 20854 MEMPHIS TN 38141 MEMPHIS TN 38141 BOOKER THOMAS R & JANICE E JONES TRINTA G DOLGENCORP INC 100 MISSION RD # 7057 GLENEAGLES # 7099 GLENEAGLES DR # MEMPHIS TN 38141 MEMPHIS TN 38141 GOODLETTSVILLE TN 37072 TORRES VICTOR
4754 SEVILLE LN # NELSON TOMOKO **BLOCKER-COLEMAN CECILY** 3626 LOWER HONOAPIILANI RD #A209 7065 GLENEAGLES DR # LAHAINA HI 96761 MEMPHIS TN 38141 BROWN RICHARD & LOLITA

7089 GLENEAGLES DR #

7086 CUTTER MILL RD #

MEMPHIS TN 38141 MCCAMPBELL CRAIG G & VALERIE L NEALY DORIS A 1680 S PARKWAY E# MEMPHIS TN 38106 ORTIZ INVESTMENTS LLC 21740 SW 109TH TER # WALKER VIVIAN D ABUKTEISH EMAD M & TERESA 6114 ABIGAIL BLUFFS DR # 7041 GLENEAGLES DR # BARTLETT TN 38135 MEMPHIS TN 38141 TUALATIN OR 97062 BRYSON LAMAR WARNER SUSAN M EASON RODNEY D 7081 GLENEAGLES DR # MEMPHIS TN 38141 7037 GLENEAGLES DR # MEMPHIS TN 38141 7070 CUTTER MILL RD # MEMPHIS TN 38141 MCDANIEL TILTON T SR 7095 CUTTER MILL RD # GIGGER ARCENE POWELL JERITA J 7075 GLENEAGLES DR # 7023 GLENEAGLES DR # MEMPHIS TN 38141 MEMPHIS TN 38141 MEMPHIS TN 38141 HUDSON VANESSA L 7100 CUTTER MILL RD # JOHNSON ANTHONY D & KASTANCEYI COLEY ELIZABETH

HUMPHREY MARCUS AND DEBRA T HUMPHREY BANKS TRACCI 7073 GLENEAGLES DR # 7056 CUTTER MILL RD # MEMPHIS TN 38141 MEMPHIS TN 38141

MEMPHIS TN 38141

MEMPHIS TN 38141

7087 CUTTER MILL RD # MEMPHIS TN 38141

MORRIS DARLENE 7048 CUTTER MILL RD # MEMPHIS TN 38141

7015 GLENEAGLES DR #

MEMPHIS TN 38141

PETTIS CARTIOUS L & GLORIA ELAM ASIA L 7042 CUTTER MILL RD # 6406 MORIAH LN #208 MEMPHIS TN 38141

MEMPHIS TN 38115

HERNANDEZ ATERA & GENORA 7120 GLENEAGLES DR # MEMPHIS TN 38141

LULHAB LLC 6553 COTTINGHAM PL # MEMPHIS TN 38120

ACACIA OUTREACH MINISTRIES PO BOX 18317 # MEMPHIS TN 38181

LWA LLC 7886 WINCHESTER RD #201 MEMPHIS TN 38125

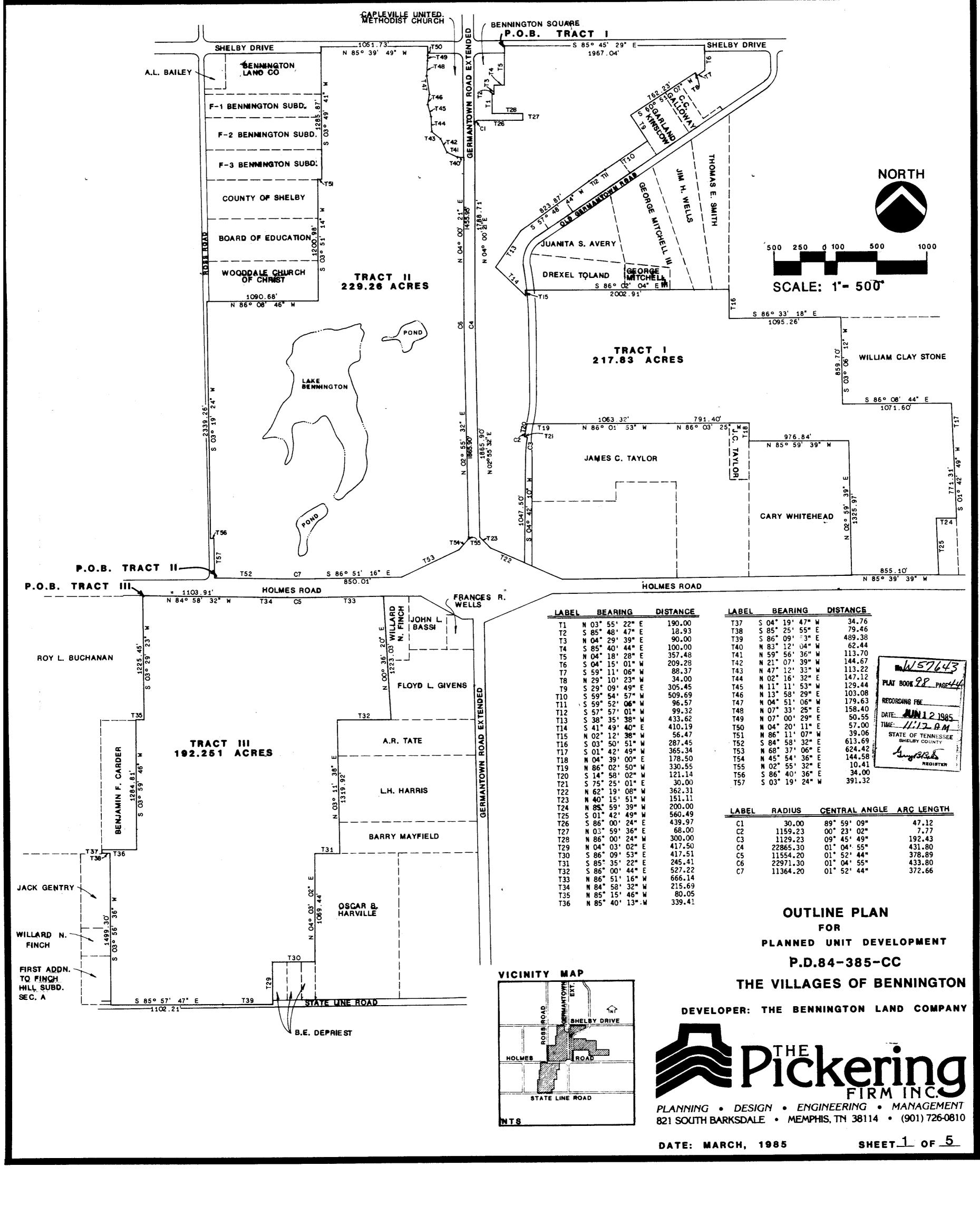
LWA LLC 7886 WINCHESTER RD #201 MEMPHIS TN 38125

GLENEAGLES SHOPS LLC 27950 ORCHARD LAKE RD #117 FARMINGTON MI 48334

GLENEAGLES SHOPS LLC 27950 ORCHARD LAKE RD #117 FARMINGTON MI 48334

GLOBAL PROPERTY TRUST 803 MOUNT MORIAH RD #201 MEMPHIS TN 38117

ARC RENTAL MSR I LLC 150 GREENWICH ST #51 NEW YORK NY 10007



TRACT 1

Beginning at a point in the centerline of Shelby Drive 291.23 feet from the intersection of the centerline of Germantown Road Extended; thence S 85° 45' 29" E along the centerline of Shelby Drive a distance of 1967.04 feet; thence S 04° 15' 01" W - 209.28 feet; thence S 59° 11' 06" W - 88.37 feet; thence N 29° 10' 23" W - 34.00 feet; thence S 60° 51' 07" W - 762.23 feet; thence S 29° 09' 49" E - 305.45 feet; thence along the southern line of the Villages of Germantown Acres the following calls S 59° 54' 57" W - 509.69 feet; thence S 59° 52' 06" W - 96.57 feet; thence S 57° 57' 01" W - 99.32 feet; thence S 57° 48' 44" W -823.87 feet; thence S 38° 35' 38" W - 433.62 feet; thence along the northern line of Section C the Village of Wildwoode S 41° 49' 40" E -410.19 feet to a point in the west right-of-way line of Germantown Road 60 feet wide; thence along the west right-of-way line of Germantown Road N 02° 12' 38" W - 56.47 feet; thence leaving the west right-of-way line of Germantown Road along the south lines of the Drexel Toland property, the George Mitchell, III property, Jim H. Wills property, and the Thomas E. Smith property S 86° 02' 04" E a distance of 2002.91 feet; thence along the west line of the Eugene H. Adams property S 03° 50' 51" W - 287.45 feet; thence along the south lines of the Eugene H. Adams property and the William H. Jackson property S 86° 33' 18" E -1095.26 feet; thence along the west line of the William Clay Stone, et al property S 03° 06' 12" W - 859.70 feet; thence along the south line of the William Clay Stone, et al property, S 86° 08' 44" E - 1071.60 feet; thence along the west line of Raymond Viscounti property S 01° 42' 49" W - 365.34 feet; thence continuing along the said west line S 01" 42' 49" W - 771.31 feet; thence along the north line of Jack A. Adams, Jr. property N 85° 59' 39" W - 200.00 feet; thence along the west line of Jack A. Adams, Jr. property S 01° 42' 49" W - 560.49 feet to a point in the north right-of-way line of Holmes Road 190 feet wide; the ce along the north right-of-way line of Holmes Road N 85° 39' 39" W - 855.10 feet; thence leaving the north right-of-way line of Holmes Road N 02° 59' 39" E - 1325.97 feet; thence N 85° 59' 39" W - 976.84 feet; thence along, the east line of the J. C. Taylor property N 04° 39' 00" E - 178.50 feet; thence along the north line of the James C. Taylor property N 86° 03' 25" W - 791.40 feet; thence N 86° 01' 53" W -1063.32 feet; thence N 86° 02' 50" W - 330.55 feet to a point in the west right-of-way line of 3010 Germantown Road 60 feet wide; thence along the west right-of-way line of Old Germantown Road S 14° 58' 02" W - 121.14 feet to a point of curvature; thence along a curve to the left having a radius of 1159.23 feet an arc length of 7.77 feet; thence S 75° 25' 01" E a distance of 30.00 feet to the centerline of Old Germantown Road; thence along the centerline of Old Germantown Road and along a curve to the left having a radius of 1129.23 feet an arc length of 192.43 feet to the point of tangency; thence continuing along the centerline of Old Germantown Road S 04" 42' 10" W a distance of 1047.5 feet to a point in the north line of Holmes Road; thence along the north right-of-way line of Holmes Road N 62° 19' 08" W - 362.31 feet; thence N 40° 15' 51" W - 151.11 feet to a point in the east right-of-way line of Germantown Road Extended 106 feet wide; thence along the east right-of-way line of Germantown Road Extended N 02° 55' 32" E - 1865.90 feet to a point of curvature; thence along a curve to the right having a radius of 22,865.30 feet an arc length of 431.80 feet to the point of tangency; thence continuing along the east line of Germantown Road Extended N 04° 00' 21" E a distance of 1788.71 feet to a point of curvature; thence along a curve to the right having a radius of 30.00 feet an arc length of 47.12 feet to a point in the south right-of-way line of Bennington Way 68 feet wide; thence along the south right-of-way line of Bennington Way S 86° 00' 24" E - 439.97 feet; thence leaving the south line of Bennington Way N 03° 59' 36" E - 68.00 feet to a point in the north right-of-way line of Bennington Way; thence along the north right-of-way line of Bennington Way N 86° 00' 24" W - 300.00 feet; thence leaving the north line of Bennington Way N 03° 55' 22" E -190.00 feet; thence S 85° 48' 47" E - 18.93 feet; thence N 04° 29' 39" E - 90.00 feet; thence S 85° 40' 44" E - 100.00 feet; thence N 04° 18' 28" E - 357.48 feet to a point in the centerline of Shelby Drive and the point of beginning.

Tract I contains 217.83 acres, more or less.

In addition to easements as recorded subdivision plat Tract I is subject to the following additional easements as recorded in the Register's Office of Shelby County, Tennessee.

Instruments M8-3558 and J3-8360, Book 4515, Page 506.

TRACT II

Beginning at a point in the north line of Holmes Road 190 feet wide at its intersection with the east line of Ross Road 68 feet wide; thence along the north line of Holmes Road S 84° 58' 32" E - 613.69 feet to a point of curvature; thence along a curve to the left having a radius of 11.364.20 feet a distance of 372.66 feet to the point of tangency: thence continuing along the north line of Holmes Road S 86° 51' 16" E a distance of 850.01 feet; thence N 68° 37' 06" E a distance of 624.42 feet; thence N 45° 54' 36" E a distance of 144.58 feet to a point in the west line of Germantown Road Extended 106 feet wide; thence along the west line of Germantown Road Extended N 02° 55' 32" E - 10.41 feet to a point; thence N 02° 55' 32" E - 1865.90 feet to a point of curvature; thence along a curve to the right having a radius of 22,971.30 feet a distance of 433.80 feet to the point of tangency; thence continuing along the west line of Germantown Road Extended N 04° 00' 21" E a distance of 1455.95 feet; thence along the south and west line of Capeville United Methodist Church the following courses: N 83° 12' 04" W - 62.44 feet; N 59° 56' 36" W - 113.70 feet; N 21° 07' 39" W - 144.67 feet; N 47° 12' 33" W - 113.22 feet; N 02° 16' 32" E - 147.12 feet; N 11° 11' 53" W - 129.44 feet; N 13° 58' 29" E - 103.08 feet; N 04° 51' 06" W - 179.63 feet; N 07° 33' 25" E - 158.40 feet; N 07° 00' 29" E -50.55 feet to a point in the south right-of-way line of Shelby Drive 114 feet wide; thence N 04° 20' 11" E - 57.00 to the centerline of Shelby Drive; thence along the centerline of Shelby Drive N 85° 39' 49" W a distance of 1051.73 feet; S 03° 49' 41" W along the east line of Section F-1, F-2, and F-3, Bennington Subdivision 1,285.87 feet; thence along the south line of Section F-3, Bennington Subdivision N 86° 11' 07" W - 39.06 feet; thence along the east line of Shelby County Board of Education property and the Wooddale Church to Christ property S 03° 51' 14" W - 1200.98 feet; thence along the south line of the Wooddale Church of Christ property N 86° 08' 46" W - a distance of 1,090.68 feet to a point in the centerline of Ross Road 68 feet wide; thence along the centerline of Ross Road S 03° 19' 24" W a distance of 2,339.26 feet; thence S 86° 40' 36" E a distance of 34.00 feet to the east right-of-way of Ross Road; thence S 03° 19' 24" W a distance of 391.32 feet to the morth right-of-way line of Holmes Road and the point of

Tract II contains 229.26 acres, more or less.

In addition to easements on recorded subdivision plats Tract II is subject to the following additional easements as recorded in the Register's Office of Shelby County, Tennessee.

Instrument M3-7447, M7-1088, J3-8360, T1-7744, S8-1629; Book 3633, Page 502; Book 4530, Page 582; Book 4345, Page 187; Book 4345, Page 189.


TRACT III

Beginning at a point in the south right-of-way of Holmes Road 677.54 feet west from the intersection of the south line of Holmes Road 190 feet wide with the centerline of Ross Road 68 feet wide; thence S 03° 29° 23" W along the east line of the Roy L. Buchanan tract a distance of 1225.45 feet to a point; thence N 85° 15' 46" W along the south line of the Roy L. Buchanan tract a distance of 80.05 feet; thence S 03° 59' 46" W along the east line of the Benjamin F. Carder tract a distance of 1284.81 feet; thence N 85° 40' 13" W along the south line of the Benjamin F. Carder tract a distance of 339.41 feet; thence S 04° 19' 47" W a distance of 34.76 feet; thence S 85° 25' 55" E along the north line of the Jack Gentry tract a distance of 79.46 feet; thence S 03° 56' 36" W along the east line of the Jack Gentry tract, Willard N. Finch tract and Lot 2 of the First Addition to Finch Hill Subdivision, Section A, a distance of 1499.30 feet to the centerline of State Line Road; thence along the centerline of State Line Road S 85° 57' 47" E 1102.21 feet to a point; thence S 86° 09° 53" E a distance of 489.38 feet; thence N 04° 03' 02" £ along the west line of the B. E. Depriest tract a distance of 417.50 feet; thence S 86" 09' 53" E along the north line of B. E. Depriest and B. M. Depriest property a distance of 417.51 feet to the west line of the Oscar B. Harville tract; thence N 04° 03' 02" E along the west line of the Oscar B. Harville tract a distance of 1069.44 feet; thence S 85° 35' 22" E along the north line of the Oscar B. Harville tract a distance of 245.41 feet; thence N 03° 11' 38" E along the west line of the Barry Mayfield, L. H. Harris, and the A. R. Tate tracts a distance of 1319.92 feet; thence S 86° 00' 44" E along the north line of the A. R. Tate tract a distance of 527.22 feet to a point; thence N 00° 36' 20" E along the west line of the Floyd L. Givens tract and the Willard N. Finch tract a distance of 1223.03 feet to a point in the south right-of-way line of Holmes Road 190 feet wide; thence along the south right-of-way line of Holmes Road N 86° 51' 16" W a distance of 666.14 feet to a point of curvature; thence along a curve to the right having a radius of 11,554.20 feet a distance of 378.89 feet to a point of tangency; thence continuing along the south line of Holmes Road N 84° 58' 32" W a distance of 215.69 feet; thence N 84° 58' 32" W a distance of 1103.91 feet to the point of beginning.

Tract III contains 192.251 acres more or less.

In addition to the easements on recorded subdivision plats Tract III is subject to the following additional easements as recorded in the Register's Office of Shelby County, Tennessee.

Book 1556, Page 63, Chattel Book 334, Page 506.



OUTLINE PLAN

FOR

PLANNED UNIT DEVELOPMENT

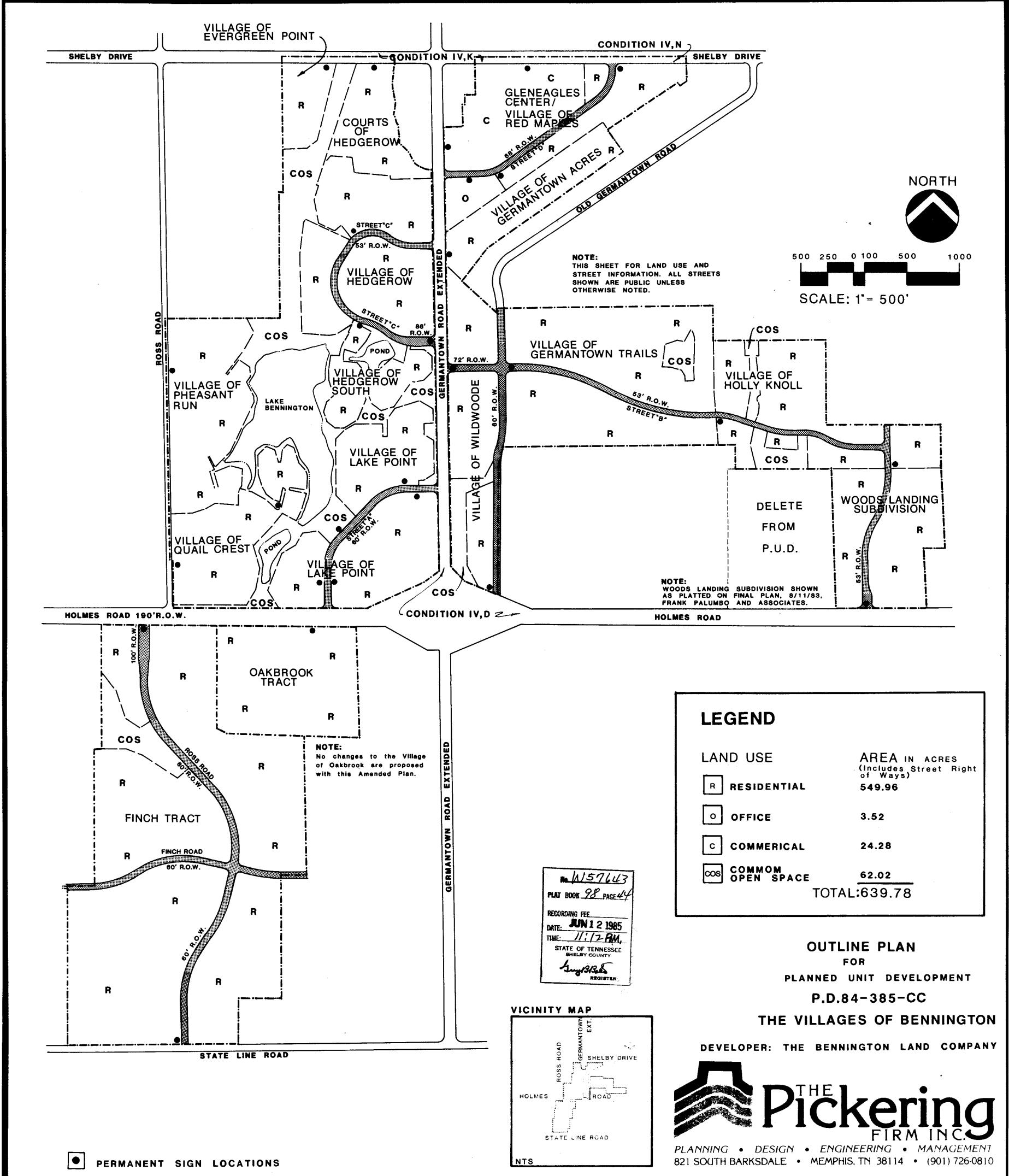
P.D.84-385-CC

THE VILLAGES OF BENNINGTON

DEVELOPER: THE BENNINGTON LAND COMPANY



PLANNING • DESIGN • ENGINEERING • MANAGEMENT 821 SOUTH BARKSDALE • MEMPHIS, TN 38114 • (901) 726-0810



SEE SHEET ONE FOR BOUNDRY INFORMATION

DATE: MARCH, 1985 SHEET 3 OF 5

OUTLINE PLAN CONDITIONS

- Village Uses and Maximum Number of Units on Floor Areas:
 - A. Gleneagles Center:
 - 1. Any use permitted by right in the Local Commercial (C-L) District and department stores.
 - 2. A maximum of 175,000 square feet of commercial floor area.
 - 3. A maximum of 40,000 square feet of office floor area.

B. Red Maples: A maximum of 73 single family detached or attached dwellings.

A maximum of SO single family detached on C. Wildwoode: attached dwellings.

D. Germantown Trails: A maximum of 169 single family detached

dwellings.

E. Holly Knoll: A maximum of 96 single family detached or attached dwellings.

A maximum of 12 single family detached F. Woods Landing: dwe`∃inas.

G. Evengreen Point: A maximum of 85 single family detached, attached or townnouse dwellings.

H. Courts of Hedgerow: A maximum of 117 multiple family, townhouse, single family astached or single family

detached dwellings.

I. Hedgerow South: A maximum of 54 single family detached or attached dwellings.

J. Pheasant Run: A maximum of 110 single family detached or

attached dwellings.

K. Quail Crest: A maximum of 83 single family attached or detached dwellings.

L. Lake Point: A maximum of 397 multi-family, townhouse.

single family attached or artached dwellings.

M. Oakbrook Tract: A maximum of 105 single family attached or

detached dwellings.

A maximum of 471 single detached or attached dwellings.

O. Germantown Acres: A maximum of 48 single family detached

dweilings.

A maximum of 135 single family detached or attached dwellings.

II. Other Uses:

N. Finch Tract:

P. Hedgerow:

- A. Churches are permitted on any property with major road frontage subject to the approval of a site plan by the Land Use Control Board. The site plan shall depict the location of buildings, structures, activity areas, parking, access drives, landscaping, and puildings on adjacent parcels.
- B. Common open space (COS) shall be provided as shown on the outline plan and shall include a swimming pool and two tennis courts.
- C. A private club, whose membership may include property owners outside the planned development, shall be permitted in the COS area.

III. Bulk Regulations:

- Commercial and office buildings shall be set back a minimum of 25 feet from any street right-of-way, residential use area, or residential dwelling.
- 3. Residential Areast
 - 1. Minimum lot size for areas designated on the site plans as:
 - a. Single family detached (SFO) areas: 10,000 square feet.
 - b. Single family attached (SFA) and single family zero lot line (SF-ZL) areas: 3.000 square feet.
 - c. Townhouse and multi-family areas shall comply with the minimum lot requirements of the RHIH and RHML Districts. respectively.
 - 2. Minimum Building Setback:
 - a. Single family detached dwellings:
 - i. Front yari: 30 feet.
 - ii. Rear yard: 25 feet.
 - iii. Side yaru: A minimum building separation of 10 feet.
 - b. Single family attached dwellings:
 - i. Front yard: 15 feet.
 - ii. Rear yard: 15 feet.
 - iii. Side yard: 10 feet separation between buildings.
 - iv. Single family attached dwellings that abut existing single family detached dwellings shall comply with the satoack requirements of single family detached awellings.
 - c. Townhouse and multi-family dwellings:
 - i. Front yard: 30 feet.
 - ii. Rear yard: 25 feet.
 - iii. Side yard: 5 feet.
 - 3. Any lot that abuts a lot within the planner development for which a final plan was approved prior to March 7, 1985 shall equal or exceed the area of the approved lot, except for that portion of Holly Knoll which abuts Woods Landing.
 - 4. Front on rear yards of dwellings in the area west of Germantown Roai, north of Holmes Road, east of Germantown Parkway, and south of Street B shall not abut Germantown Road.
 - 5. The front or rear yards of dwelling units across a street from a commencial (CC) area small not face the commencial area.

- 6. Single family detached buildings may be constructed within the minimum setbacks described above to preserve existing mature trees, adapt to unusual topographic conditions, or provide a varied building setback along a street subject to the approval of the Land Use Control Board after notification of abutting property owners. However, no setback shall be less than:
 - a. Front yard: 15 feet.
 - b. Rear yard: 15 feet.
 - c. Side yard: 10 feet separation between buildings.
- C. Buildings in the COS area shall be set back a minimum of 60 feet from Street A and 50 feet from adjacent residential uses.
- D. A maximum of 600 square feet of floor area shall be permitted in the sales/information pavilion building. The building shall be set back a minimum of 30 feet from all property lines.
- IV. Circulation and Access:
 - A. The design and location of curb cuts shall be approved by the County Engineer.
 - B. All private drives shall be constructed to meet or exceed County Standards and provide a minimum pavement width of 22 feet excluding curb and gutter.
 - C. Street A shall be dedicated 30 feet from the centerline.
 - D. The right of access along Germantown Road Extended and Holmas Road shall be conveyed to Shelby County, except for one curb cut without a median opening to the cemetery off Germantown Road Extended.
 - E. All internal streets shall be dedicated and improved as required by the Subdivision Regulations for the number and density of dwellings served.
 - F. Any median modifications on Germantown Road Extended needed to accommodate Streets A and D shall be at the developer's expense.
 - G. Germantown Road shall be dedicated and improved to 30 feet from the centerline.
 - H. Woods Landing Drive shall be improved to a pavement width of 36 feet between curbs.
 - I. Holmes Road shall be dedicated and improved to 80 feet from the centerline.
 - J. Street D shall be dedicated as a major collector street with a minimum centerline radii subject to the approval of the County Public Works Division.
 - K. Shelby Drive shall be dedicated and improved to 57 feet from the centerline.
 - L. The street stub on the east side of Germantown Road approximately 450 feet north of Street D may be closed and the median in Germantown Road Extended shall be modified as required.
 - M. The Gleneagles office and commercial center (CC and O areas) shall be permitted the following maximum curb cuts:
 - 1. Commercial Area:
 - a. Three curb cuts on Shelby Drive.
 - b. One curb cut on Germantown Road Extended, without a redian openina.
 - c. Four curb cuts to Street 0.
 - 2. Office Area:
 - a. One curb cut to Germantown Road Extended, without a median opening.
 - b. Two curb cuts to Street D.
 - N. The control of access along the Shelby Drive frontage of the residential area of Red Maples snall be conveyed to Shelby County.
 - O. Germantown Trails shall be dedicated with a 53 foot right-of-way, 40 feet of pavement between curbs, and a five foot wide utility easament along each right + of + way line.
 - P. Finch Road shall be extended and tedicated as an east-west collector street in accordance with the Subdivision Regulations.
 - O. At least one point of pedestrian access shall be provided from Street S to Ross Elementary.
 - R. Alternative pelestrian systems may be provided in place of public sidewalks on one or both sides of a street, subject to the approval of the Office of Planning and Development.
 - S. Poss Road south of Holmes Road shall be offset from Rose Road north of Holmes Road in conformance with the Subdivision Regulations.
- V. Drainage:
 - A. All drainage plans and improvements shall be subject to the approval of the County Engineer.
 - B. All lakes shall be privately owned and maintained.
 - C. A breach hydrograph shall be submitted to the City and County Engineers for review of development downstream from the lake in Holly Knoll.
- VI. Sanitary Sewers:


A master sewer plan for the development shall be submitted to the City and County Engineers for review.

- VII. Signs:
 - A. The CC area shall be permitted a maximum of two detached signs The signs shall have a maximum surface area of 100 square feet each and shall be set back at least 15 feet.
 - B. The O area along the east side of Germantown Road Extended shall be permitted one detached sign with a maximum area. of 50 squire feet and a minimum setback of 15 feet.
 - C. Billboards shall not be permitted.

D. One detached sign is permitted in each location indicated on the outline plan. Each sign shall identify the entire development and separate phases or segments of the development, or the sales information pavilion. Signs shall be a maximum of 7 feet high. Signs along Holmes Road, Ross Road, Germantown Road, Shelby Drive, and Germantown Road Extended are permitted up to 32 square feet and other locations are permitted up to 20 square feet per face.

VIII. Landscaping:

- A. The road frontage of the commercial (CC) and office (0) areas shall be landscaped with Plate F.
- B. A 15 foot wide landscape screen, as described on the Outline Plan of the Villages of Bennington (R-C-I-95-CC), shall be planted between all residential and nonresidential areas. Existing vegetation shall be incorporated wherever feasible.
- C. The rear property line of any reverse frontage lot shall be landscaped with a minimum 10 foot wide landscape area of low growing shrubbery planted three feet on center.
- D. Equivalent landscaping may be substituted for that required above subject to the approval of the Office of Planning and Development.
- E. Light standards shall be a maximum of 20 feet high. Lighting of non-residential uses shall be directed away from adjacent residential uses or areas.
- Final Plan Review Process: IX.
 - A. A final plan that substantially conforms to the submitted "Site Plan" and the Subdivision Regulations shall be processed in accordance with Section 14.J of the Zoning Ordinance Regulations.
 - B. If a final plan does not substantially conform to the submitted "Site Plan", then a revised "Site Plan" shall be submitted to the Office of Planning and Development for a recommendation and shall be presented to the Land Use Control Board for approval. The Land Use Control Board may only approve site plan modifications consistent with Condition X.
 - C. The Bennington Property Owners Conservancy shall be sent a copy of any final p'an when it is recorded.
- The Land Use Control Board may modify the minimum lot size, building orientation, type of dwelling permitted, collector street and minor street pattern, bulk requirements, recreation facilities, open space plan, signage, landscaping, access and curb cut and drainage requirements, after notification of the Property Owners' Association and abutting landowners, if equivalent alternatives are presented. The Land Use Control Board may not increase the density or intensity of development in each village.
- XI. Any final plan shall include the following:
 - A. Reference to the outline plan conditions.
 - B. A standard subdivision contract as defined by the Subdivision Regulations.
 - C. The exact location and dimensions, including height, of all buildings, buildable areas (whichever is appropriate), parking are:, streets, drives, required landscaping, signs, open space.
 - D. The number of parking spaces.
 - E. The location and ownership, whether public or private of ar / Pasement.
 - F. A statement conveying all common facilities and areas to a Homeowners' and/or Procerty Owners' Association, or other entity, for ownership and maintenance purposes.
 - G. The number of lots and minimum lot size.
 - H. The size of each lct.
 - I. The floor area of each office, commercial, or multi-family



OUTLINE PLAN

FOR PLANNED UNIT DEVELOPMENT

P.D.84-385-CC THE VILLAGES OF BENNINGTON

DEVELOPER: THE BENNINGTON LAND COMPANY



PLANNING • DESIGN • ENGINEERING • MANAGEMENT 821 SOUTH BARKSDALE • MEMPHIS, TN 38114 • (901) 726-0810

DATE: MARCH, 1985

SHEET 4 OF 5

Owner's Certificate


We, The Villages of Bennington Property Owners Conservancy, hereby adopt this plat as our plan of development.

We certify that we are the owners of the said property in fee simple, duly authorized to act, and that said property is not encumbered by any taxes (or mortgages) which have become due and payable.

Villages of Bennington Property Owners Conservancy Michael Krieder April 16, 1885

NOTARY'S CERTIFICATE

STATE OF TENNESSEE
COUNTY OF SHELBY



Owner s certificate

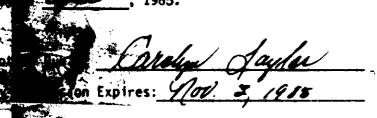
We, Bennington Land Company, the undersigned owners of the property, hereby adopt this plat as our plan of development. and dedicate the streets, rights of ways, and grant the easements as shown and/or described to public use forever. We certify that we are the owners of the said property in fee simple, duly authorized to act, and that said property is not encumbered by any taxes (or mortgages) which have become due and payable.

Val P. Hawkins Executive Vice-President Bennington Land Company 1/9/85 Date

NOTARY'S CERTIFICATE

STATE OF TENNESSEE
COUNTY OF SHELBY

County at Memphis, duly commissioned and qualified, personally appeared with whom I am personally acquainted, and who upon his/her oath acknowledged himself/herself to be the (vice-president, owner, etc.) the within named bargainer, and that he executed the foregoing instrument for the purpose therein contained. In witness whereof, I have hereunto set y hand and affixed my notarial seal at my office in Av this 1000




Surveyor's Certificate

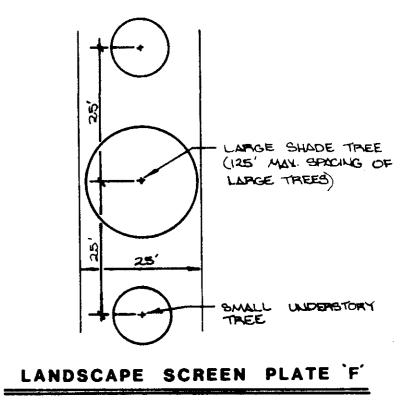
It is hereby certified that this plat is true and correct, is in conformance with the survey requirements of the Subdivision Regulations, and was prepared from an actual survey of the property under my supervision.

Tennessee Certificate No.

OFFICE OF PLANNING AND DEVELOPMENT CERTIFICATE

This plat was acted on by the Shelpy County Land (Jse Control Board on
March 7, 1985	and by the Memphis
City Council on June 4,1985	and by the
Shelby County Board of Commissioners on May 13	1985
7/1/26	
By	June 11,1985
Director, Office of Planning and Development	Date
OK	





OUTLINE PLAN

FOR

PLANNED UNIT DEVELOPMENT

P.D.84-385-CC

THE VILLAGES OF BENNINGTON

DEVELOPER: THE BENNINGTON LAND COMPANY





PLANNING • DESIGN • ENGINEERING • MANAGEMENT 821 SOUTH BARKSDALE • MEMPHIS, TN 38114 • (901) 726-0810

DATE: MARCH, 1985

SHEET 5 OF 5

CITY OF MEMPHIS COUNCIL AGENDA CHECK OFF SHEET

Planning & Development ONE ORIGINAL DIVISION ONLY STAPLED Planning & Zoning COMMITTEE: 11/7/2023 TO DOCUMENTS DATE PUBLIC SESSION: 11/7/2023 DATE ITEM (CHECK ONE) REQUEST FOR PUBLIC HEARING X RESOLUTION ORDINANCE Resolution pursuant to Chapter 9.6 of the Memphis and Shelby County Unified Development Code approving ITEM DESCRIPTION: a planned development at the subject property located at 5111 Sanderlin Avenue, known as case number PD 2023-021 PD 2023-021 CASE NUMBER: Mid-City Memphis Planned Development **DEVELOPMENT:** 5111 Sanderlin Avenue LOCATION: District 5 and Super District 9 - Positions 1, 2, and 3 COUNCIL DISTRICTS: OWNER/APPLICANT: RCM DEVCO LLC/ David Lewis Josh Whitehead - Burch, Porter & Johnson, PLLC REPRESENTATIVE: REQUEST: New mixed-use planned development +/-12.529 acres AREA: The Division of Planning and Development recommended Approval with conditions RECOMMENDATION: The Land Use Control Board recommended Approval with conditions as amended RECOMMENDED COUNCIL ACTION: Public Hearing Not Required Hearing – November 7, 2023 PRIOR ACTION ON ITEM: APPROVAL - (1) APPROVED (2) DENIED (1) 10/12/2023 DATE ORGANIZATION - (1) BOARD / COMMISSION (1) Land Use Control Board (2) GOV'T. ENTITY (3) COUNCIL COMMITTEE FUNDING: REOUIRES CITY EXPENDITURE - (1) YES (2) NO AMOUNT OF EXPENDITURE REVENUE TO BE RECEIVED SOURCE AND AMOUNT OF FUNDS OPERATING BUDGET CIP PROJECT # FEDERAL/STATE/OTHER **POSITION** DMINISTRATIVE APPROVAL: PRINCIPAL PLANNER DEPUTY ADMINISTRATOR **ADMINISTRATOR** DIRECTOR (JOINT APPROVAL) COMPTROLLER FINANCE DIRECTOR CITY ATTORNEY

CHIEF ADMINISTRATIVE OFFICER

COMMITTEE CHAIRMAN



Memphis City Council Summary Sheet

PD 2023-021

RESOLUTION PURSUANT TO CHAPTER 9.6 OF THE MEMPHIS AND SHELBY COUNTY UNIFIED DEVELOPMENT CODE APPROVING A PLANNED DEVELOPMENT AT THE SUBJECT PROPERTY LOCATED AT 5111 SANDERLIN AVENUE, KNOWN AS CASE NUMBER PD 2023-021

- This item is a resolution with conditions to allow a new mixed-use planned development; and
- This resolution, if approved with conditions, will supersede the existing zoning for this property; and
- The item may require future public improvement contracts.

LAND USE CONTROL BOARD RECOMMENDATION

At its regular meeting on *Thursday, October 12, 2023*, the Memphis and Shelby County Land Use Control Board held a public hearing on the following application:

CASE NUMBER: PD 2023-021

DEVELOPMENT: Mid-City Memphis Planned Development

LOCATION: 5111 Sanderlin Avenue

COUNCIL DISTRICT(S): District 5 and Super District 9 – Positions 1, 2, and 3

OWNER/APPLICANT: RCM DEVCO LLC/ David Lewis

REPRESENTATIVE: Josh Whitehead - Burch, Porter & Johnson, PLLC

REQUEST: New mixed-use planned development

EXISTING ZONING: Residential Single-Family – 10 (R-10), Commercial Mixed Use – 1

(CMU-1) and Commercial Mixed Use – 3 (CMU-3)

AREA: +/-12.529 acres

The following spoke in support of the application: Chance Carlisle and Josh Whitehead

The following spoke in opposition the application: Rick and Leslie O'Leary, Robert Dinkelspiel, and William Hagerman

The Land Use Control Board reviewed the application and the staff report. A motion was made and seconded to recommend approval with conditions as amended.

The motion passed by a vote of 8-0 on the regular agenda.

Respectfully,

Kendra Cobbs

Kendra Cobbs, AICP
Planner III
Land Use and Development Services
Division of Planning and Development

Cc: Committee Members

File

PD 2023-021 CONDITIONS

I. PERMITTED USES

A. Area 1

- 1. Uses permitted by right in the Commercial Mixed Use 3 district, including the additional following uses which shall be allowed without a Special Use Permit and approved as a part of this Planned Development:
 - a. Hotel
 - b. Multi-family residential
 - c. Retail Sales-Oriented uses, excluding the following principal and accessory uses:
 - i. Pawnshop
 - ii. Payday loans, title loan establishments
 - iii. Vehicle parts and accessories
 - iv. Wholesale Club
 - v. Convenience store, with or without gas pumps
 - vi. Automatic one bay car wash facility
 - vii. Drive-thru facility
 - d. Retail Service-Oriented uses, excluding the following principal and accessory uses:
 - i. Animal hospital, animal shelter, kennel
 - ii. Laundromat, coin operated pickup station
 - iii. Taxidermist
 - iv. Truck stop, tractor-trailers (fueling of)
- e. Retail Repair-Oriented uses, excluding the following principal and accessory uses:
 - i. Appliance
 - f. Parking structured or on grade
- 2. The following additional uses are excluded:
 - a. Vehicle sales, service and repair
 - b. Self-service storage

B. Area 2

- 1. Uses in Area 2 are limited by a restrictive covenant, per Instrument No. 05136735 recorded with the Shelby County Register of Deeds, which permits the following uses:
 - a. Surface parking lot
 - b. Single-family detached
 - c. Single-family attached
 - d. Office
 - e. Tennis courts with lights

II. BULK REGULATIONS

A. Area 1

- 1. The bulk regulations shall be in conformance with the Commercial Mixed Use -3 (CMU-3) district regulations, with the following exceptions:
 - a. There shall be no maximum density requirements.
 - b. Building setbacks shall be 25' feet along public street frontages except where encroachments are permitted.
 - c. The maximum building height shall be 240'.

B. Area 2

- 1. For single-family uses, the bulk regulations shall be in conformance with the Residential Urban 3 (RU-3) district regulations, with the following exceptions:
 - a. Building setbacks shall be 25' along public street frontages and 5' along private street frontages.
 - b. The maximum building height shall be 40' and two (2) stories.
- 2. For parking and office uses, the bulk regulations shall be in conformance with the Office General (OG) district regulations, with the following exceptions:
 - a. Building setbacks shall be 25' along public street frontages and 5' along private street frontages.
 - b. The minimum lot width shall be 50.'
 - c. The maximum building height shall be 40' and two (2) stories (for office uses only).

III. CIRCULATION, ACCESS AND PARKING

- A. Permit four (4) points of full movement vehicular access along Sanderlin Avenue in the general location illustrated on the Outline Plan / Final Plan.
- B. Provide internal circulation between adjacent Areas, phases, lots, and sections. Common ingress/egress easements shall be shown on the final plans.
- C. All internal drives shall be private, owned and maintained by a property owner or a property owners association.
- D. Streets shall conform to the City of Memphis standards as modified herein.
- E. Shared Parking shall be permitted for all uses as part of this PD without necessitating the approval of an Alternative Parking Plan pursuant to UDC Sec. 4.5.4.
- F. Parking garages with facades along a public street shall not be required to have ground floor office, retail, commercial, or public amenity space. However, in these instances, parking garages shall have architectural character cohesive with the overall development.

IV. LANDSCAPING

- A. A landscape plan shall be submitted as part of each final plan.
- B. All required landscaping shall be irrigated.
- C. All common open areas outside of public rights-of-way including plazas, private/shared streets, and promenades shall be maintained by the Developer or a Private Property Owners Association.
- D. A Property Owners Association shall be established at the time of recording of any final plan. Any buffer areas, retention basins, landscape areas open areas, street medians, entrance signs, and any other common elements proposed to be dedicated to the Property Owners Association in that phase shall be deeded over to the Property Owners Association with the recording of the final plan of that respective phase. A copy of the finalized incorporation papers and any deeds transferring common elements to the Property Owners Association shall be submitted to the City of Memphis for inclusion in the file.
- E. The minimum proposed Street Tree size shall be 2.5" caliper, measured at 4.5' above finished grade.
- F. All required landscaping shall be located on the property such that it shall not interfere with any utility easement.
- G. All construction improvements within the development shall be compliant with erosion and sediment control guidelines and ordinances of the City of Memphis and the State of Tennessee.
- H. All Service Areas shall be properly screened from view with materials that complement the architectural character of the development.

- I. Brick columns, as prescribed by Unified Development Code (UDC) Item 4.6.5J(3)(b) shall not be required along fencing within buffer areas.
- J. A UDC Sec. 4.6.5D Class III buffer of a minimum width of 7 feet containing a masonry wall of a minimum height of 6 feet shall be installed along the east property line adjacent to the Lexington Condominium property.

V. DRAINAGE

- A. The stormwater drainage system shall be designed and constructed to the drainage design standards of the City of Memphis stormwater management program.
- B. A Storm Water Pollution Prevention Plan (SWPPP) will be filed with the state authorities prior to commencement of construction.
- C. Grading, drainage, and engineering construction plans shall be approved by the City Engineer.
- D. Drainage data for assessment of on-site detention requirements shall be submitted to the City Engineer.

VI. SANITY SEWER

- A. A Master Sanitary Sewer Concept Plan shall be submitted t at the time a Phase One final plan is submitted for review and approval. The City of Memphis will provide sanitary sewer service.
- B. Sizes of sanitary sewer lines internal to the subject property shall be determined at the time a final plan is submitted to the City Engineer.
- C. Sanitary Sewer Plans shall be submitted to the Tennessee Department of Environmental Conservation (TDEC) for written approval.

VII. WATER SERVICE / UTILITIES

- A. A Master Water Service Concept Plan shall be submitted at the time Phase One Preliminary Plan is submitted for review and approval. The City of Memphis will provide public potable water service.
- B. Public water improvements shall be provided by the Developer under contract in accordance with the subdivision regulations and specifications of the city of Memphis and the State of Tennessee.
- C. Water service lines shall be installed with tracing wire at the top.
- D. All utilities and services are to be installed underground, with the exception of three-phase electric.

VIII. SIGNS

- A. Signage shall be in conformance with regulations established for Mixed Use Districts as defined in UDC Section 4.9.7D.
- B. Location and design of signs shall be shown on the final plan(s).

IX. DEVELOPMENT PHASING

- A. An Overall Anticipated Phasing Plan for Mid-City Memphis Outline Plan shall be submitted to the City of Memphis at the time a final plan is submitted.
- B. Temporary parking lots may be constructed and utilized during the phased construction of Mid-City Memphis.

X. ARCHITECTURAL GUIDELINES

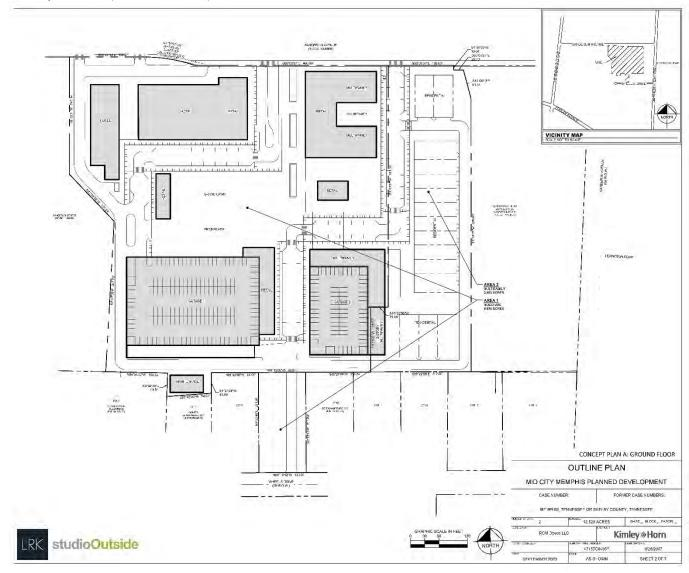
- A. All buildings, regardless of the architectural style, will adhere to the basic principles of proper scale, street transparency, massing, and proportion. Individual architectural elements and facades will be varied in their design with a range of architectural styles and materials appropriate to an urban mixed-use district. High quality and durable exterior materials will be used such as brick, stone, stucco, metal, fiber cement panels, glass, cast stone, wood accents, and precast depending on the individual building style and character.
- B. Architectural elevations and materials will be subject to administrative review and approval by the Division of Planning and Development (DPD).
- C. EIFS may be used as an exterior finish up to an average of twenty-five percent (25%) per building.

XI. SITE PLAN REVIEW PROCESS

- A. A Final Plan shall be filed within five (5) years of the approval of the general plan. The Land Use Control Board may grant extensions at the request of the applicant.
- B. Any Final Plan is subject to the administrative approval of DPD and shall include the following:
 - 1. The Outline Plan Conditions
 - 2. The location and dimensions, including height of all buildings or buildable areas, pedestrian and utility easements, service drives, parking areas, trash receptacles, loading facilities, and required landscaping and screening areas.
 - 3. The location and ownership, whether public or private, of any easement.
 - 4. A landscape plan.
 - 5. Building elevations with exterior finishes, including signage.
- C. Minor Deviations from this Outline Plan may be administratively approved by the Planning Director pursuant to UDC Para. 9.6.11D(3).

CONCEPT PLAN

Concept Plan A (Ground Floors)



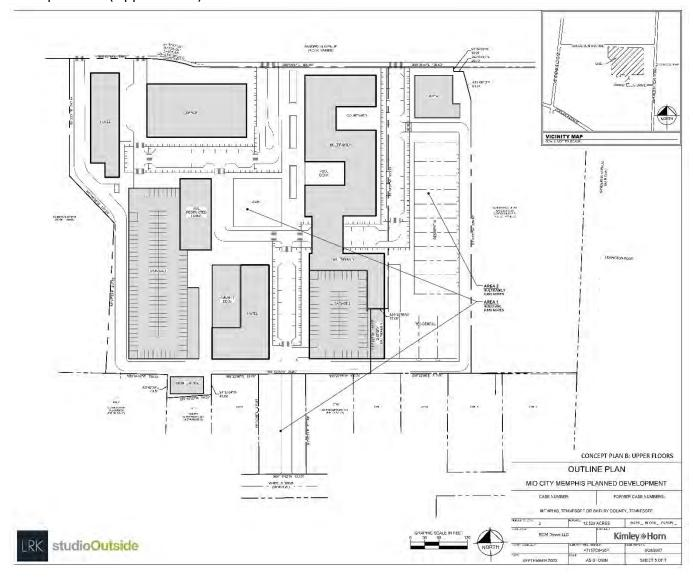
Concept Plan A (Upper Floors)



Concept Plan B (Ground Floors)



Concept Plan B (Upper Floors)



RESOLUTION PURSUANT TO CHAPTER 9.6 OF THE MEMPHIS AND SHELBY COUNTY UNIFIED DEVELOPMENT CODE APPROVING A PLANNED DEVELOPMENT AT THE SUBJECT PROPERTY LOCATED AT 5111 SANDERLIN AVENUE, KNOWN AS CASE NUMBER PD 2023-021

WHEREAS, Chapter 9.6 of the Memphis and Shelby County Unified Development Code, being a section of the Joint Ordinance Resolution No. 5367, dated August 10, 2010, authorizes the Council of the City of Memphis to grant a planned development for certain stated purposes in the various zoning districts; and

WHEREAS, the David Lewis filed an application with the Memphis and Shelby County Division of Planning and Development to allow a new mixed-use planned development; and

WHEREAS, the Division of Planning and Development has received and reviewed the application in accordance with procedures, objectives and standards for planned developments as set forth in Chapter 9.6 with regard to the proposed development's impacts upon surrounding properties, availability of public facilities, both external and internal circulation, land use compatibility, and that the design and amenities are consistent with the public interest; and has submitted its findings and recommendation subject to outline plan conditions concerning the above considerations to the Memphis and Shelby County Land Use Control Board; and

WHEREAS, a public hearing in relation thereto was held before the Memphis and Shelby County Land Use Control Board on October 12, 2023, and said Board has submitted its findings and recommendation subject to outline plan conditions concerning the above considerations to the Council of the City of Memphis; and

WHEREAS, the Council of the City of Memphis has reviewed the aforementioned application pursuant to Tennessee Code Annotated Section 13-4-202(B)(2)(B)(iii) and has determined that said development is consistent with the Memphis 3.0 General Plan; and

WHEREAS, the Council of the City of Memphis has reviewed the recommendation of the Land Use Control Board and the report and recommendation of the Division of Planning and Development and has determined that said development meets the objectives, standards and criteria for a special use permit, and said development is consistent with the public interests.

NOW, THEREFORE, BE IT RESOLVED, BY THE COUNCIL OF THE CITY OF MEMPHIS, that, pursuant to Chapter 9.6 of the Memphis and Shelby County Unified Development Code, a planned development is hereby granted in accordance with the attached outline plan conditions.

BE IT FURTHER RESOLVED, that the requirements of said aforementioned clause of the Unified Development Code shall be deemed to have been complied with; that the outline plan shall bind the applicant, owner, mortgagee, if any, and the legislative body with respect to the contents of said plan; and the applicant and/or owner may file a final plan in accordance with said outline plan and the provisions of Section 9.6.11 of the Unified Development Code.

ATTEST:

Division of Planning and Development

– Land Use and Development Services

– Office of Construction Enforcement CC:

OUTLINE PLAN CONDITIONS

I. PERMITTED USES

A. Area 1

- 1. Uses permitted by right in the Commercial Mixed Use 3 district, including the additional following uses which shall be allowed without a Special Use Permit and approved as a part of this Planned Development:
 - a. Hotel
 - b. Multi-family residential
 - c. Retail Sales-Oriented uses, excluding the following principal and accessory uses:
 - i. Pawnshop
 - ii. Payday loans, title loan establishments
 - iii. Vehicle parts and accessories
 - iv. Wholesale Club
 - v. Convenience store, with or without gas pumps
 - vi. Automatic one bay car wash facility
 - vii. Drive-thru facility
 - d. Retail Service-Oriented uses, excluding the following principal and accessory uses:
 - i. Animal hospital, animal shelter, kennel
 - ii. Laundromat, coin operated pickup station
 - iii. Taxidermist
 - iv. Truck stop, tractor-trailers (fueling of)
- e. Retail Repair-Oriented uses, excluding the following principal and accessory uses:
 - i. Appliance
 - f. Parking structured or on grade
- 2. The following additional uses are excluded:
 - a. Vehicle sales, service and repair
 - b. Self-service storage

B. Area 2

- 1. Uses in Area 2 are limited by a restrictive covenant, per Instrument No. 05136735 recorded with the Shelby County Register of Deeds, which permits the following uses:
 - a. Surface parking lot
 - b. Single-family detached
 - c. Single-family attached
 - d. Office
 - e. Tennis courts with lights

II. BULK REGULATIONS

A. Area 1

- 1. The bulk regulations shall be in conformance with the Commercial Mixed Use -3 (CMU-3) district regulations, with the following exceptions:
 - a. There shall be no maximum density requirements.
 - b. Building setbacks shall be 25' feet along public street frontages except where encroachments are permitted.
 - c. The maximum building height shall be 240'.

B. Area 2

- 1. For single-family uses, the bulk regulations shall be in conformance with the Residential Urban 3 (RU-3) district regulations, with the following exceptions:
 - a. Building setbacks shall be 25' along public street frontages and 5' along private street frontages.
 - b. The maximum building height shall be 40' and two (2) stories.
- 2. For parking and office uses, the bulk regulations shall be in conformance with the Office General (OG) district regulations, with the following exceptions:
 - a. Building setbacks shall be 25' along public street frontages and 5' along private street frontages.
 - b. The minimum lot width shall be 50.'
 - c. The maximum building height shall be 40' and two (2) stories (for office uses only).

III. CIRCULATION, ACCESS AND PARKING

- A. Permit four (4) points of full movement vehicular access along Sanderlin Avenue in the general location illustrated on the Outline Plan / Final Plan.
- B. Provide internal circulation between adjacent Areas, phases, lots, and sections. Common ingress/egress easements shall be shown on the final plans.
- C. All internal drives shall be private, owned and maintained by a property owner or a property owners association.
- D. Streets shall conform to the City of Memphis standards as modified herein.
- E. Shared Parking shall be permitted for all uses as part of this PD without necessitating the approval of an Alternative Parking Plan pursuant to UDC Sec. 4.5.4.
- F. Parking garages with facades along a public street shall not be required to have ground floor office, retail, commercial, or public amenity space. However, in these instances, parking garages shall have architectural character cohesive with the overall development.

IV. LANDSCAPING

- A. A landscape plan shall be submitted as part of each final plan.
- B. All required landscaping shall be irrigated.
- C. All common open areas outside of public rights-of-way including plazas, private/shared streets, and promenades shall be maintained by the Developer or a Private Property Owners Association.
- D. A Property Owners Association shall be established at the time of recording of any final plan. Any buffer areas, retention basins, landscape areas open areas, street medians, entrance signs, and any other common elements proposed to be dedicated to the Property Owners Association in that phase shall be deeded over to the Property Owners Association with the recording of the final plan of that respective phase. A copy of the finalized incorporation papers and any deeds transferring common elements to the Property Owners Association shall be submitted to the City of Memphis for inclusion in the file.
- E. The minimum proposed Street Tree size shall be 2.5" caliper, measured at 4.5' above finished grade.
- F. All required landscaping shall be located on the property such that it shall not interfere with any utility easement.
- G. All construction improvements within the development shall be compliant with erosion and sediment control guidelines and ordinances of the City of Memphis and the State of Tennessee.
- H. All Service Areas shall be properly screened from view with materials that complement the architectural character of the development.
- I. Brick columns, as prescribed by Unified Development Code (UDC) Item 4.6.5J(3)(b) shall not be required along fencing within buffer areas.

J. A UDC Sec. 4.6.5D Class III buffer of a minimum width of 7 feet containing a masonry wall of a minimum height of 6 feet shall be installed along the east property line adjacent to the Lexington Condominium property.

V. DRAINAGE

- A. The stormwater drainage system shall be designed and constructed to the drainage design standards of the City of Memphis stormwater management program.
- B. A Storm Water Pollution Prevention Plan (SWPPP) will be filed with the state authorities prior to commencement of construction.
- C. Grading, drainage, and engineering construction plans shall be approved by the City Engineer.
- D. Drainage data for assessment of on-site detention requirements shall be submitted to the City Engineer.

VI. SANITY SEWER

- A. A Master Sanitary Sewer Concept Plan shall be submitted t at the time a Phase One final plan is submitted for review and approval. The City of Memphis will provide sanitary sewer service.
- B. Sizes of sanitary sewer lines internal to the subject property shall be determined at the time a final plan is submitted to the City Engineer.
- C. Sanitary Sewer Plans shall be submitted to the Tennessee Department of Environmental Conservation (TDEC) for written approval.

VII. WATER SERVICE / UTILITIES

- A. A Master Water Service Concept Plan shall be submitted at the time Phase One Preliminary Plan is submitted for review and approval. The City of Memphis will provide public potable water service.
- B. Public water improvements shall be provided by the Developer under contract in accordance with the subdivision regulations and specifications of the city of Memphis and the State of Tennessee.
- C. Water service lines shall be installed with tracing wire at the top.
- D. All utilities and services are to be installed underground, with the exception of three-phase electric.

VIII. SIGNS

- A. Signage shall be in conformance with regulations established for Mixed Use Districts as defined in UDC Section 4.9.7D.
- B. Location and design of signs shall be shown on the final plan(s).

IX. DEVELOPMENT PHASING

- A. An Overall Anticipated Phasing Plan for Mid-City Memphis Outline Plan shall be submitted to the City of Memphis at the time a final plan is submitted.
- B. Temporary parking lots may be constructed and utilized during the phased construction of Mid-City Memphis.

X. ARCHITECTURAL GUIDELINES

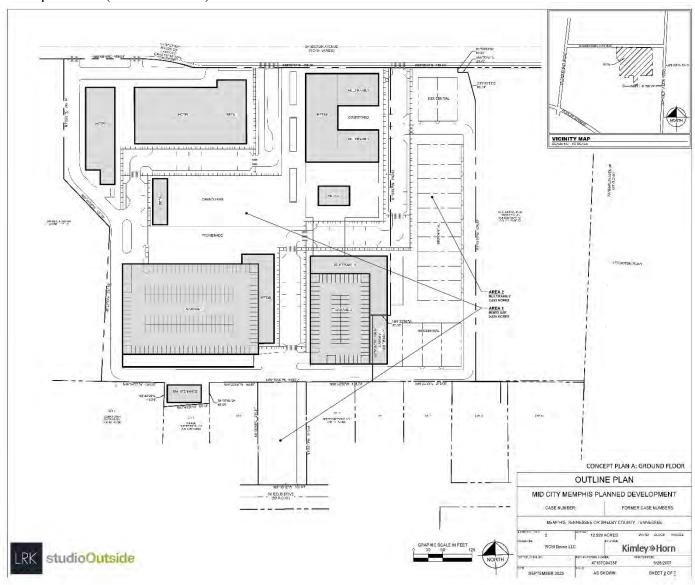
- A. All buildings, regardless of the architectural style, will adhere to the basic principles of proper scale, street transparency, massing, and proportion. Individual architectural elements and facades will be varied in their design with a range of architectural styles and materials appropriate to an urban mixed-use district. High quality and durable exterior materials will be used such as brick, stone, stucco, metal, fiber cement panels, glass, cast stone, wood accents, and precast depending on the individual building style and character.
- B. Architectural elevations and materials will be subject to administrative review and approval by the Division of Planning and Development (DPD).
- C. EIFS may be used as an exterior finish up to an average of twenty-five percent (25%) per building.

XI. SITE PLAN REVIEW PROCESS

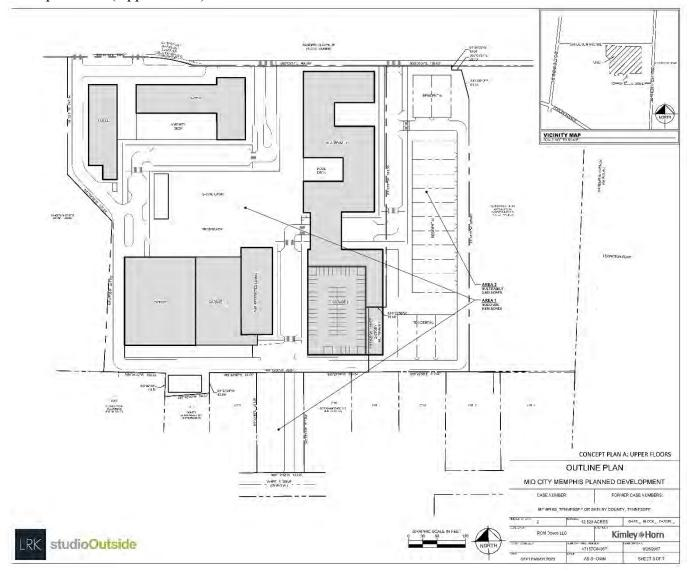
- A. A Final Plan shall be filed within five (5) years of the approval of the general plan. The Land Use Control Board may grant extensions at the request of the applicant.
- B. Any Final Plan is subject to the administrative approval of DPD and shall include the following:
 - 1. The Outline Plan Conditions
 - 2. The location and dimensions, including height of all buildings or buildable areas, pedestrian and utility easements, service drives, parking areas, trash receptacles, loading facilities, and required landscaping and screening areas.
 - 3. The location and ownership, whether public or private, of any easement.
 - 4. A landscape plan.
 - 5. Building elevations with exterior finishes, including signage.
- C. Minor Deviations from this Outline Plan may be administratively approved by the Planning Director pursuant to UDC Para. 9.6.11D(3).

CONCEPT PLAN

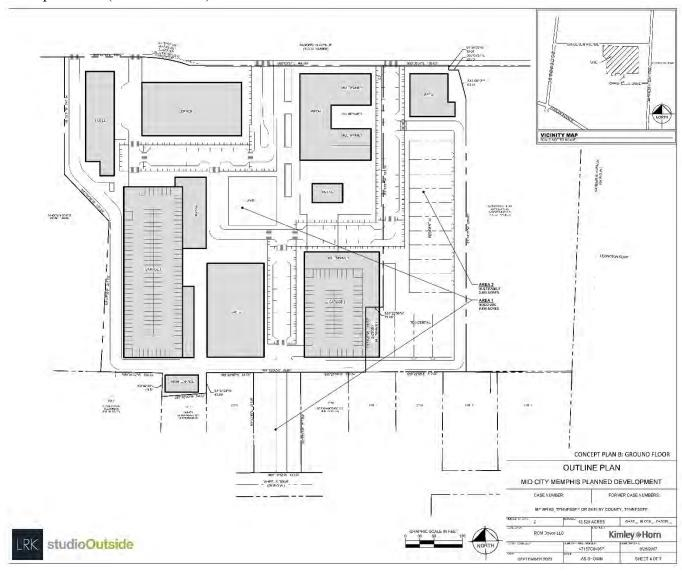
Concept Plan A (Ground Floors)



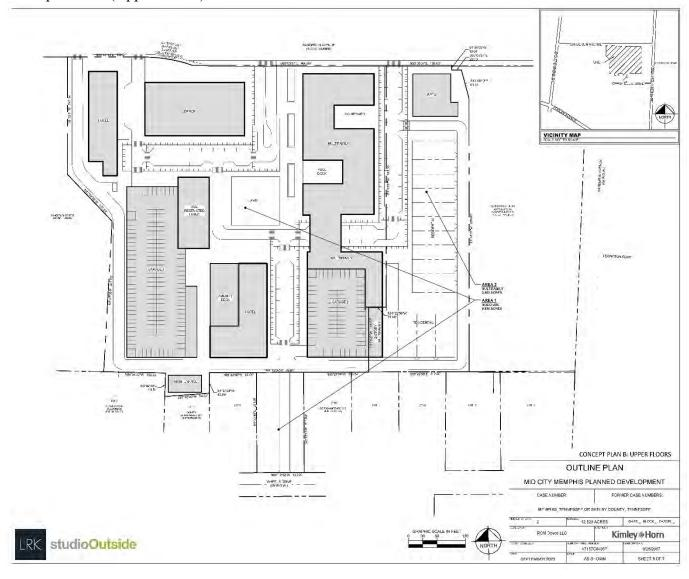
Concept Plan A (Upper Floors)



Concept Plan B (Ground Floors)



Concept Plan B (Upper Floors)



dpd STAFF REPORT

AGENDA ITEM: 11

CASE NUMBER: PD 2023-021 L.U.C.B. MEETING: October 12, 2023

DEVELOPMENT: Mid-City Memphis Planned Development

LOCATION: 5111 Sanderlin Avenue

COUNCIL DISTRICT: District 5 and Super District 9

OWNER/APPLICANT: RCM DEVCO LLC/ David Lewis

REPRESENTATIVE: Josh Whitehead - Burch, Porter & Johnson, PLLC

REQUEST: New mixed-use planned development

AREA: +/-12.529 acres

EXISTING ZONING: Residential Single-Family – 10 (R-10), Commercial Mixed Use – 1 (CMU-1) and

Commercial Mixed Use – 3 (CMU-3)

CONCLUSIONS

- 1. The applicant is requesting approval for a mixed-use planned development consisting of multifamily, office, retail, hotel and structured parking uses located at the previous Racquet Club of Memphis site.
- 2. A Concept Plan A and Plan B were submitted with slight variations of the aforementioned uses. Also, Area 2 near the eastern property line of both plans is restricted by covenants that limit uses to single-family attached or detached, surface parking, office or lighted tennis courts.
- 3. The proposed concept is in conformance with Memphis 3.0, as this location is designated as an urban center future land use type with a degree of change noted as accelerate.
- 4. The proposed concept would further complement the range of development in the area and help revitalize a vacant eyesore.
- 5. Concerns about congestion stemming from the proposed concept plan, in an already developed area, are eased by the required Trip Generation Report to Engineering.

CONSISTENCY WITH MEMPHIS 3.0

This proposal is consistent with the Memphis 3.0 General Plan per the land use decision criteria. See further analysis on page 33 of this report.

RECOMMENDATION

Approval with conditions

Staff Writer: Kendra Cobbs E-mail: Kendra.Cobbs@memphistn.gov

Staff Report October 12, 2023 PD 2023-021 Page 2

GENERAL INFORMATION

Street Frontage: Sanderlin Avenue +/-705.93 linear feet

Wheelis Drive +/-100 linear feet

Zoning Atlas Page: 2145

Parcel ID: 056033 00241, 056033 00242, 056033 00239, 056033 00075

Existing Zoning: Residential Single-Family - 10 (R-10), Commercial Mixed Use - 1 (CMU-1) and

Commercial Mixed Use – 3 (CMU-3)

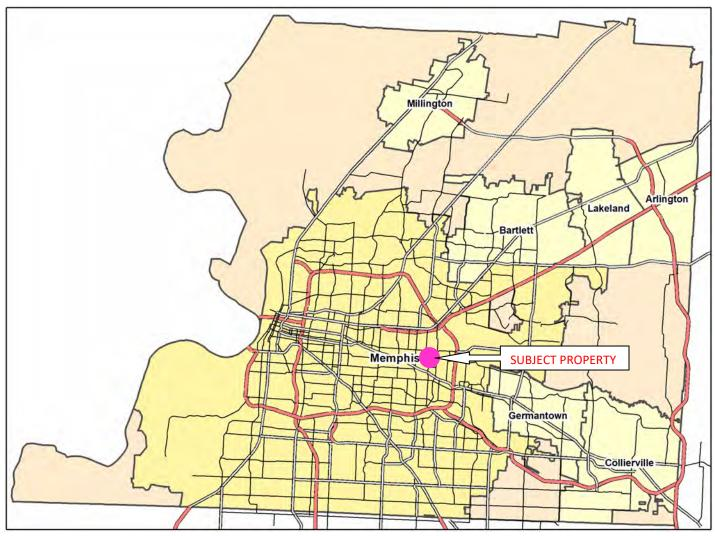
NEIGHBORHOOD MEETING

The meeting was held at 5:00 PM on Thursday, September 28, 2023 at Officer Geoffrey Redd Library, 5094 Poplar Ave.

PUBLIC NOTICE

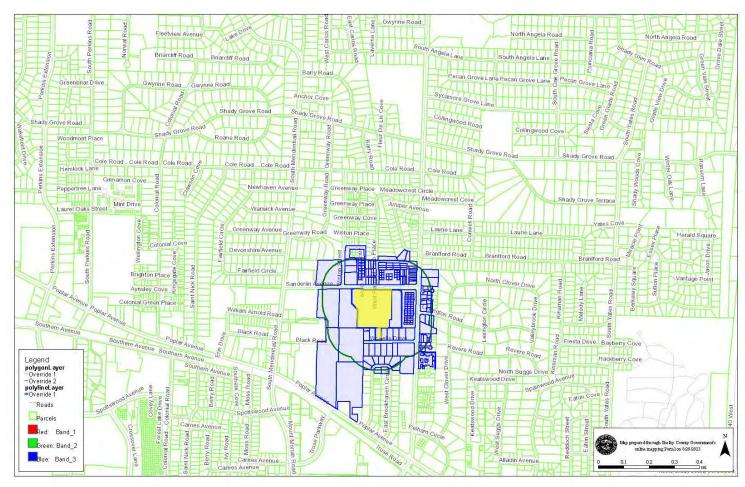
In accordance with Sub-Section 9.3.4A of the Unified Development Code, a notice of public hearing is required to be mailed and signs posted. A total of 183 notices were mailed on September 28, 2023, and a total of 3 signs posted at the subject property. The sign affidavit has been added to this report.

LOCATION MAP



Subject property located within the pink circle, White Station

VICINITY MAP



Subject property highlighted in yellow

AERIAL



Subject property outlined in yellow

ZONING MAP



Subject property highlighted in yellow

Existing Zoning: Commercial Mixed Use – 1 (CMU-1), Commercial Mixed Use – 3 (CMU-3) and Residential

Single-Family - 10 (R-10)

Surrounding Zoning

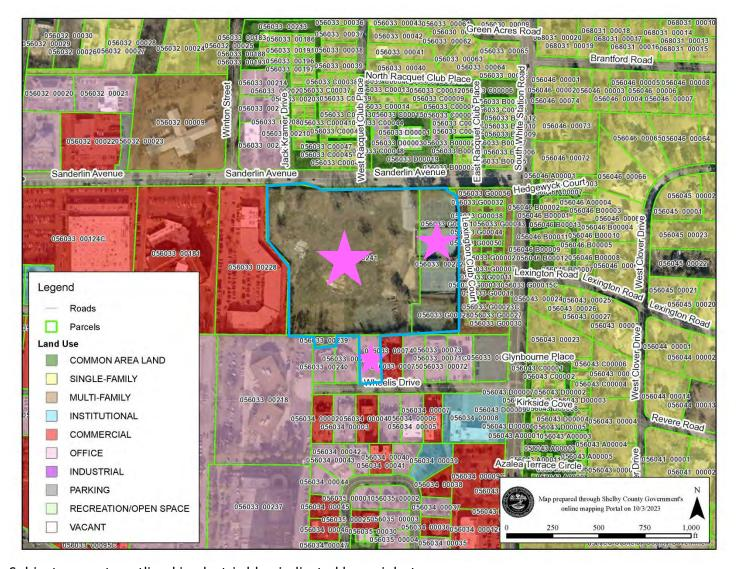
North: R-10

East: R-10

South: CMU-1

West: CMU-3

LAND USE MAP



Subject property outlined in electric blue indicated by a pink star

SITE PHOTOS



View of subject property from Sanderlin Avenue looking south



View of subject property from Sanderlin Avenue looking southeast



View of subject property from Sanderlin Avenue looking southwest



View of the subject property

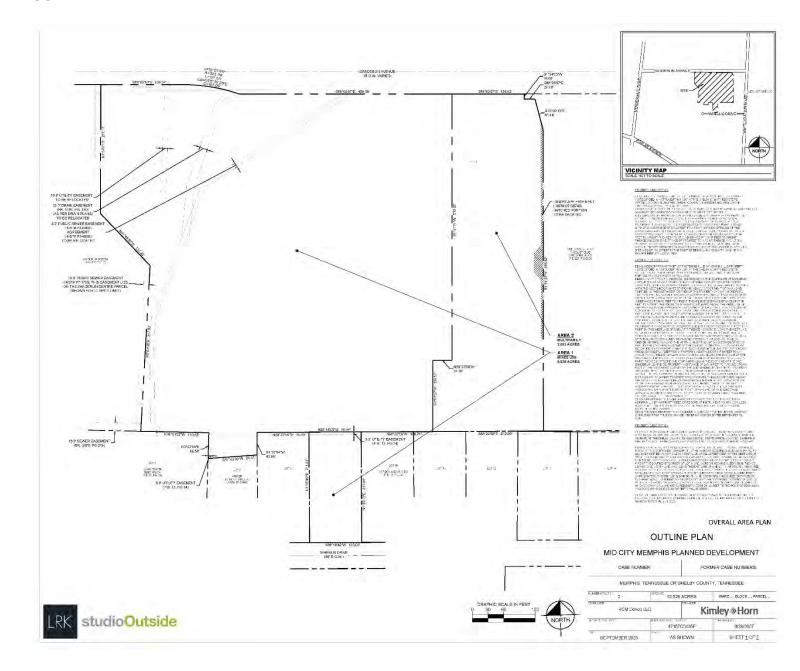


View of subject property from Sanderlin Avenue looking southwest

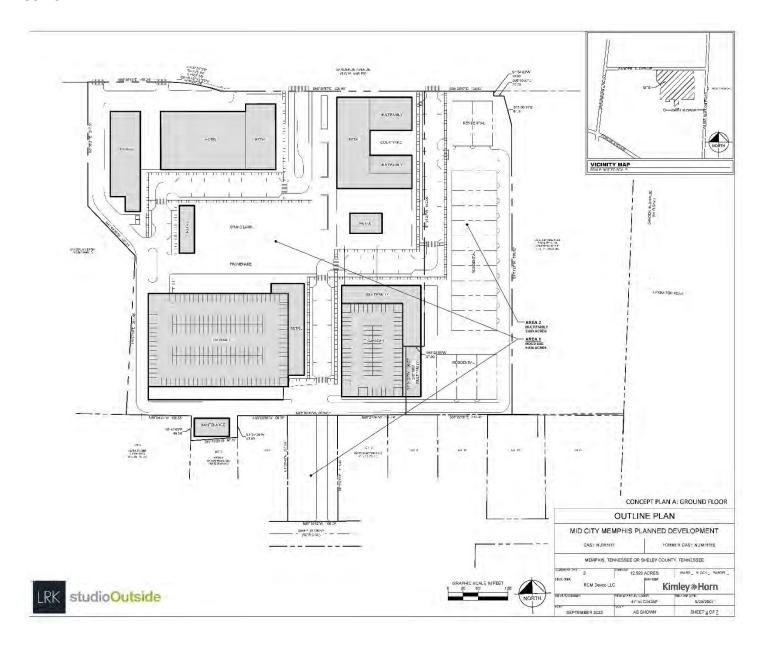


View of subject property from Wheelis Drive looking north

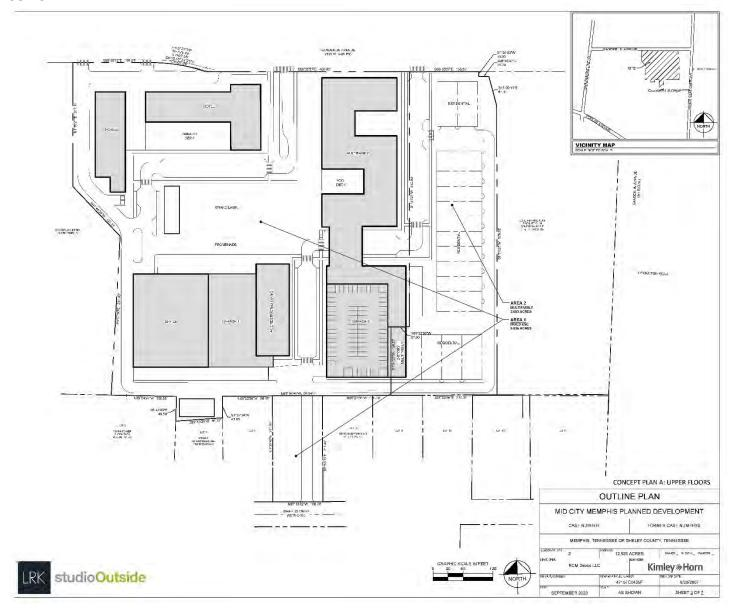
OUTLINE PLAN



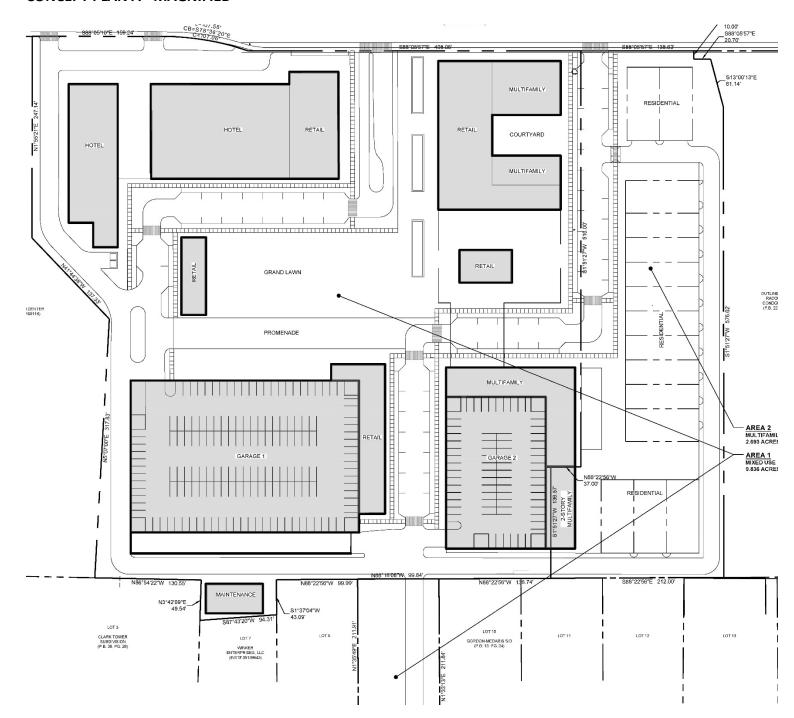
CONCEPT PLAN A



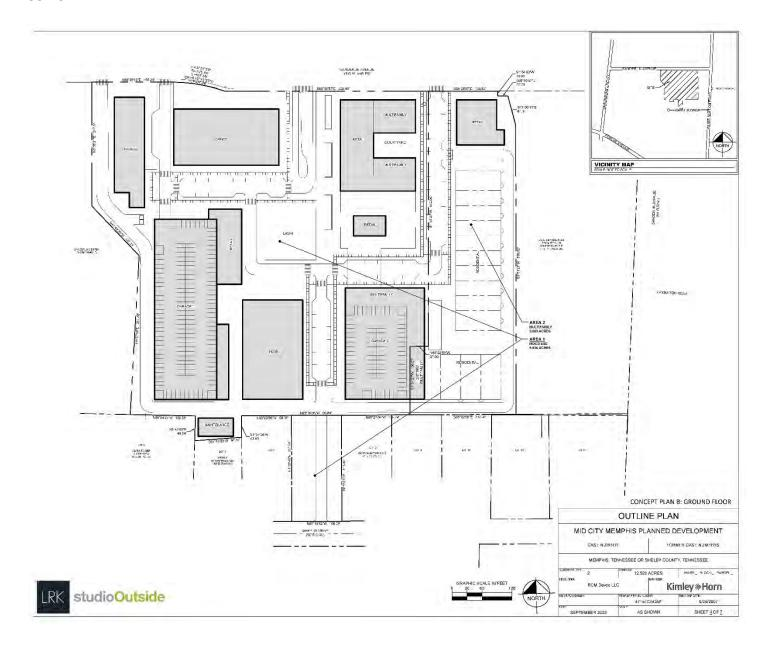
CONCEPT PLAN A



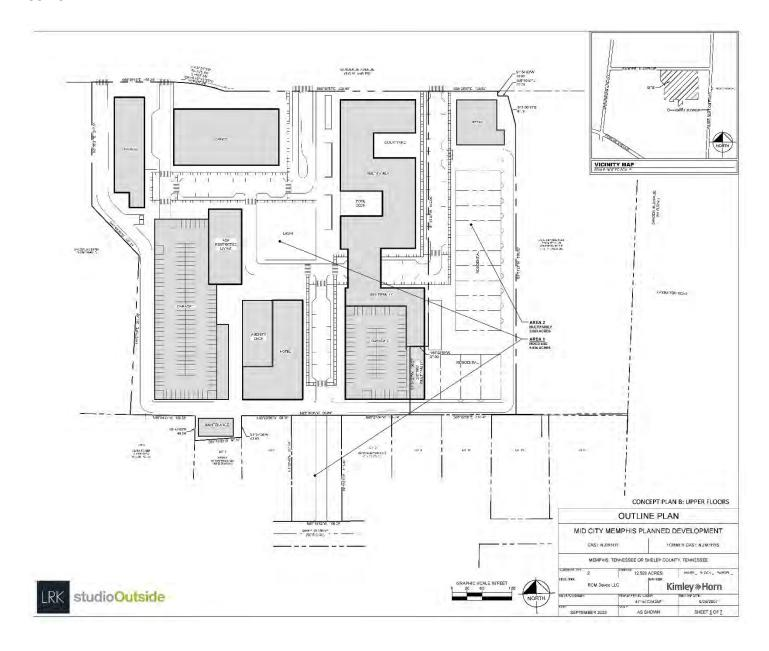
CONCEPT PLAN A - MAGNIFIED



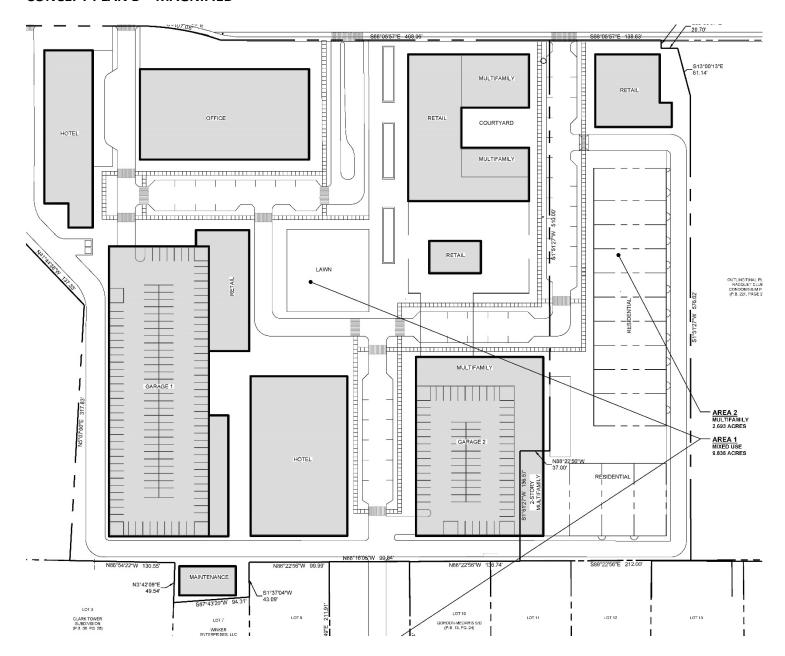
CONCEPT PLAN B



CONCEPT PLAN B



CONCEPT PLAN B - MAGNIFIED



STAFF ANALYSIS

Request

The application, planned development general provisions, and letter of intent have been added to this report.

The request is for a mixed-use planned development consisting of multifamily, office, retail, hotel and structured parking uses located at the previous Racquet Club of Memphis site.

Applicability

Staff agrees the applicability standards and criteria as set out in Section 4.10.2 of the Unified Development Code are or will be met.

4.10.2 Applicability

The governing bodies may, upon proper application, grant a special use permit for a planned development (see Chapter 9.6) for a tract of any size within the City or for tracts of at least three acres in unincorporated Shelby County to facilitate the use of flexible techniques of land development and site design, by providing relief from district requirements designed for conventional developments, and may establish standards and procedures for planned developments in order to obtain one or more of the following objectives:

- A. Environmental design in the development of land that is of a higher quality than is possible under the regulations otherwise applicable to the property.
- B. Diversification in the uses permitted and variation in the relationship of uses, structures, open space and height of structures in developments intended as cohesive, unified projects.
- C. Functional and beneficial uses of open space areas.
- D. Preservation of natural features of a development site.
- E. Creation of a safe and desirable living environment for residential areas characterized by a unified building and site development program.
- F. Rational and economic development in relation to public services.
- G. Efficient and effective traffic circulation, both within and adjacent to the development site, that supports or enhances the approved transportation network.
- H. Creation of a variety of housing compatible with surrounding neighborhoods to provide a greater choice of types of environment and living units.
- I. Revitalization of established commercial centers of integrated design to order to encourage the rehabilitation of such centers in order to meet current market preferences.
- J. Provision in attractive and appropriate locations for business and manufacturing uses in well-designed buildings and provision of opportunities for employment closer to residence with a reduction in travel time from home to work.
- K. Consistency with the Memphis 3.0 General Plan.

General Provisions

Staff agrees the general provisions standards and criteria as set out in Section 4.10.3 of the Unified Development Code are or will be met.

4.10.3 General Provisions

The governing bodies may grant a special use permit for a planned development which modifies the applicable district regulations and other regulations of this development code upon written findings and recommendations of the Land Use Control Board and the Planning Director which shall be forwarded pursuant to provisions

October 12, 2023 Page 19

contained in this Chapter.

A. The proposed development will not unduly injure or damage the use, value and enjoyment of surrounding property nor unduly hinder or prevent the development of surrounding property in accordance with the current development policies and plans of the City and County.

- B. An approved water supply, community waste water treatment and disposal, and storm water drainage facilities that are adequate to serve the proposed development have been or will be provided concurrent with the development.
- C. The location and arrangement of the structures, parking areas, walks, lighting and other service facilities shall be compatible with the surrounding land uses, and any part of the proposed development not used for structures, parking and loading areas or access way shall be landscaped or otherwise improved except where natural features are such as to justify preservation.
- D. Any modification of the district standards that would otherwise be applicable to the site are warranted by the design of the outline plan and the amenities incorporated therein, and are not inconsistent with the public interest.
- E. Homeowners' associations or some other responsible party shall be required to maintain any and all common open space and/or common elements.
- F. Lots of record are created with the recording of a planned development final plan.

Residential Criteria

Staff agrees the additional planned residential development criteria as set out in Section 4.10.4 of the Unified Development Code are or will be met.

4.10.4 Planned Residential Developments

In addition to the standards and criteria set forth in Section 4.10.3, planned residential developments shall comply with the standards and criteria set forth below:

A. Formal Open Space

A minimum of 0.6% of the total land area of a planned residential development of 15 acres or more shall be subject to the formal open space requirements of Section 6.2.3. No open area may be delineated or accepted as formal open space under the provisions of this Chapter unless it meets the standards of Chapter 6.2, Open Space.

B. Accessibility of Site

All proposed streets, alleys and driveways shall be adequate to serve the residents, occupants, visitors or other anticipated traffic of the planned residential development. The location of the entrance points of the streets, alleys and driveways upon existing public roadways shall be subject to the approval of the City or County Division of Public Works.

C. Off-Street Parking

Off-street parking shall be conveniently accessible to all dwelling units and other uses. Where appropriate, common driveways, parking areas, walks and steps may be provided, maintained and lighted for night use. Screening of parking and service areas shall be required through use of trees, shrubs and/or hedges and screening walls.

D. Pedestrian Circulation

The pedestrian circulation system and its related walkways shall be separated, whenever feasible, from the vehicular street system in order to provide an appropriate degree of separation of pedestrian and vehicular movement.

E. Privacy

The planned residential development shall provide reasonable visual and acoustical privacy for

October 12, 2023 Page 20

dwelling units within and adjacent to the planned residential development. Protection and enhancement of property and the privacy of its occupants may be provided by the screening of objectionable views or uses and reduction of noise through the use of fences, insulation, natural foliage, berms and landscaped barriers. High-rise buildings shall be located within the development in such a way as to minimize any adverse impact on adjoining low rise buildings.

F. Distance Requirements

Where minimum distance requirements are provided between single family residential zoning districts and certain stipulated uses in this Code, the single-family residential areas of planned developments shall be considered zoned residential.

Commercial or Industrial Criteria

Staff agrees the additional planned commercial or industrial development criteria as set out in Section 4.10.5 of the Unified Development Code are or will be met.

4.10.5 Planned Commercial or Industrial Developments

Approval of a planned commercial or industrial development may be issued by the governing bodies for buildings or premises to be used for the retail sale of merchandise and services, parking areas, office buildings, hotels and motels and similar facilities ordinarily accepted as commercial center uses and those industrial uses which can be reasonably be expected to function in a compatible manner with the other permitted uses in the area. In addition to the applicable standards and criteria set forth in Section 4.10.3, planned commercial or industrial developments shall comply with the following standards:

A. Screening

When commercial or industrial structures or uses in a planned commercial or industrial development abut a residential district or permitted residential buildings in the same development, screening may be required by the governing bodies.

B. Display of Merchandise

All business, manufacturing and processing shall be conducted, and all merchandise and materials shall be displayed and stored, within a completely enclosed building or within an open area which is completely screened from the view of adjacent properties and public rights-of-way, provided, however, that when an automobile service station or gasoline sales are permitted in a planned commercial development, gasoline may be sold from pumps outside of a structure.

C. Accessibility

The site shall be accessible from the proposed street network in the vicinity which will be adequate to carry the anticipated traffic of the proposed development. The streets and driveways on the site of the proposed development shall be adequate to serve the enterprises located in the proposed development.

D. Landscaping

Landscaping shall be required to provide screening of objectionable views of uses and the reduction of noise. High-rise buildings shall be located within the development in such a way as to minimize any adverse impact on adjoining low-rise buildings.

Approval Criteria

Staff agrees the approval criteria as set out in Section 9.6.9 of the Unified Development Code are being met.

9.6.9 Approval Criteria

No special use permit or planned development shall be approved unless the following findings are made

concerning the application:

- A. The project will not have a substantial or undue adverse effect upon adjacent property, the character of the neighborhood, traffic conditions, parking, utility facilities and other matters affecting the public health, safety, and general welfare.
- B. The project will be constructed, arranged and operated so as to be compatible with the immediate vicinity and not interfere with the development and use of adjacent property in accordance with the applicable district regulations.
- C. The project will be served adequately by essential public facilities and services such as streets, parking, drainage, refuse disposal, fire protection and emergency services, water and sewers; or that the applicant will provide adequately for such services.
- D. The project will not result in the destruction, loss or damage of any feature determined by the governing bodies to be of significant natural, scenic or historic importance.
- E. The project complies with all additional standards imposed on it by any particular provisions authorizing such use.
- F. The request will not adversely affect any plans to be considered (see Chapter 1.9), or violate the character of existing standards for development of the adjacent properties.
- G. The governing bodies may impose conditions to minimize adverse effects on the neighborhood or on public facilities, and to insure compatibility of the proposed development with surrounding properties, uses, and the purpose and intent of this development code.
- H. Any decision to deny a special use permit request to place, construct, or modify personal wireless service facilities shall be in writing and supported by substantial evidence contained in a written record, per the Telecommunications Act of 1996, 47 USC 332(c)(7)(B)(iii). The review body may not take into account any environmental or health concerns.

Site Description

The subject property is +/-12.529 acres consisting of three lots located along the south side of Sanderlin Avenue between Mendenhall Road and White Station Road. And an additional lot part of the request, Parcel ID 056033 00075, has frontage on the north side of Wheelis Drive. The two lots along the south side of Sanderlin (Parcels 056033 00241 and 056033 00242) previously made-up the campus site for the Racquet Club of Memphis. The tennis courts on Parcel 056033 00242 are all that remains of the Club. The adjacent lot is largely vacant other than some overbrush. Previous curb cuts along Sanderlin Avenue still remain.

The lot fronting Wheelis Drive contains a single-family structure converted to office space.

Site Zoning History

On February 21, 2012, the Council of the City of Memphis approved PD 2011-323 to allow additional tennis courts and associated restrooms and concession uses, as well as a reduction in the number of required parking spaces for the Racquet Club of Memphis. The approval was for a tract within one of the subject properties identified as Parcel 056033 00241. The Racquet Club had already been operating for numerous years prior to aforementioned approval. See page 23 of this report for said resolution.

On March 26, 2008, the Board of Adjustment approved Docket BOA 08-08 for a revised site plan, which removed approximately 3.5 acres from the site to accommodate development of the Lexington Condominiums, currently east of the subject property. The request also included setback reductions in relation to the condominiums' proximity to the Club.

Staff Report PD 2023-021 October 12, 2023 Page 22

On July 24, 1991, the Board of Adjustment approved Docket BOA 1991-044 to allow setback reductions for a stadium and a reduction in required parking spaces. See page 24 of this report for said notice of disposition.

RESOLUTION PD 2011-323

RESOLUTION

WHEREAS, Section 9.6 of the Memphis and Shelby County Unified Development Code, being a section of the Joint Ordinance-Resolution No. 5367, dated August 10, 2010, authorizes the Council of the City of Memphis to grant a planned development for certain stated purposes in the various zoning districts; and

WHEREAS, Application has been made for a planned development for property located on South side of Sanderlin Road, 262 feet west of White Station Road; and

WHEREAS, The Office of Planning and Development has received and reviewed the application in accordance with procedures, objectives and standards for planned developments as set forth in Article 9.6.9 with regard to the proposed development's impacts upon surrounding properties, availability of public facilities, both external and internal circulation, land use compatibility, and that the design and amenities are consistent with the public interest; and has submitted its findings and recommendation concerning the above considerations to the Land Use Control Board; and

WHEREAS, A public hearing in relation thereto was held before the Memphis and Shelby County Land Use Control Board on February 9, 2012, and said Board reported its recommendation to the City Council regarding the objectives, standards and criteria, and the effect of granting the planned development upon the character of the neighborhood and other matters pertaining to the public safety and general welfare; and

WHEREAS, The Council of the City of Memphis has reviewed the recommendation of the Land Use Control Board and the report and recommendation of the Office of Planning and Development; and

WHEREAS, The Council of the City of Memphis has held a public hearing on the planned development and has determined that the planned development meets the objectives, standards and criteria for a planned development, and said development is consistent with the public interests.

NOW, THEREFORE BE IT RESOLVED By the Council of the City of Memphis that the planned development is hereby granted in accordance with the Outline Plan incorporated in the application, and subject to the attached conditions.

BE IT FURTHER RESOLVED That the requirements of said aforementioned section of the Zoning Ordinance-Regulations shall be deemed to have been complied with; that the outline plan shall bind the applicant, owner, mortgagee, if any, and the legislative body with respect to the contents of said plan; and the applicant and/or owner may file a final plan of development in accordance with said outline plan and the provisions of Section 9.6.11 of the Zoning Ordinance-Regulations.

| I hereby certify that the foregoing is a true copy | I hereby certify that the foregoing is a true copy | I hereby certify that the foregoing is a true copy | I hereby certify that the foregoing is a true copy | I hereby certify that the foregoing is a true copy | I hereby certify that the foregoing is a true copy | I hereby certify that the foregoing is a true copy | I hereby certify that the foregoing is a true copy | I hereby certify that the foregoing is a true copy | I hereby certify that the foregoing is a true copy | I hereby certify that the foregoing is a true copy | I hereby certify that the foregoing is a true copy | I hereby certify that the foregoing is a true copy | I hereby certify that the foregoing is a true copy | I hereby certify that the foregoing is a true copy | I hereby certify that the foregoing is a true copy | I hereby certify that the foregoing is a true copy | I hereby certify that the foregoing is a true copy | I hereby certify that the foregoing is a true copy | I hereby certify that the foregoing is a true copy | I hereby certify that the foregoing is a true copy | I hereby certify that the foregoing is a true copy | I hereby certify that the foregoing is a true copy | I hereby certify that the foregoing is a true copy | I hereby certify that the foregoing is a true copy | I hereby certify that the foregoing is a true copy | I hereby certify that the foregoing is a true copy | I hereby certify that the foregoing is a true copy | I hereby certify | I hereby certify | I hereby certify | I hereby certify | I here

I hereby certify that the foregoing is a true copy and document was adopted, approved by the Council of the City of Memphis in regular

FEB 2 1 2012

Valerie C. Tripes

session on

Date

cc:

Office of Construction Code Enforcement
City Engineer
OPD - LUC
OPD - LUC (East)

Deputy Comptroller-Council Records

RESOLUTION PD 1991-044



MEMPHIS AND SHELBY COUNTY BOARD OF ADJUSTMENT

ROOM 1B-09 CITY HALL • 125 NORTH MID AMERICA MALL MEMPHIS, TENNESSEE 38103

NOTICE OF DISPOSITION

TO: Pete Aviotti, Jr.
Racquet Club of Memphis
5111 Sanderlin Avenue
Memphis, TN 38118

DATE: July 25, 1991

RE: DOCKET 91-44 City

IOCATION: 5111 Sanderlin Avenue, (at the southwest corner of Sanderlin Avenue and White Station Road)

On July 24, 1991, the MEMPHIS AND SHELBY COUNTY BOARD OF ADJUSTMENT approved your application, as submitted, requesting a variation from the Zoning Regulations to allow a reduction in the required side and rear yard setbacks for building expansion; with further variations to allow building height in excess of 35 feet, and to allow a reduction in the number of required parking spaces (64 additional spaces required); subject to the following condition:

1. The submitted plan is the approved plan and is to be so marked and made a part of the records of this case. Such approval is based in part upon the Board's evaluation and conclusion that the plan, as approved, eliminates or minimizes the potentially harmful characteristics or impact upon surrounding properties. Any change or deviation from this plan, including installation or placement of temporary and portable signs, is to be resubmitted to the Board for its review and reaffirmation of the approval hereby granted.

ALL APPEALS AND APPLICATIONS GRANTED ARE EXPRESSLY CONDITIONED UPON THE APPLICANT OBTAINING THE PERMIT REQUESTED OR OTHER ORDER WITHIN ONE (1) YEAR FROM THE DATE OF THE DECISION OF THE BOARD OF ADJUSTMENT.

The resolution of the Board is subject to your inspection at the office of the Board of Adjustment.

Respectfully,

Anita Forrester, Secretary Board of Adjustment

Site Plan Review

Detailed site plan review will occur during the final plan review process.

Conclusions

The applicant is requesting approval for a mixed-use planned development consisting of multifamily, office, retail, hotel and structured parking uses located at the previous Racquet Club of Memphis site.

A Concept Plan A and Plan B were submitted with slight variations of the aforementioned uses. Also, Area 2 near the eastern property line of both plans is restricted by covenants that limit uses to single-family attached or detached, surface parking, office or lighted tennis courts.

The proposed concept is in conformance with Memphis 3.0, as this location is designated as an urban center future land use type with a degree of change noted as accelerate.

The proposed concept would further complement the range of development in the area and help revitalize a vacant eyesore.

Concerns about congestion stemming from the proposed concept plan, in an already developed area, are eased by the required Trip Generation Report to Engineering.

The location and arrangement of the structures, parking areas, walks, lighting and other service facilities are compatible with the surrounding land uses.

RECOMMENDATION

Staff recommends approval with outline plan conditions.

Mid-City Memphis Planned Development Outline Plan Conditions PD 23-021

I. PERMITTED USES

A. Area 1

- 1. Uses permitted by right in the Commercial Mixed Use -3 district, including the additional following uses which shall be allowed without a Special Use Permit and approved as a part of this Planned Development:
 - a. Hotel
 - b. Multi-family residential
 - c. Retail Sales-Oriented uses, excluding the following principal and accessory uses:
 - i. Pawnshop
 - ii. Payday loans, title loan establishments
 - iii. Vehicle parts and accessories
 - iv. Wholesale Club
 - v. Convenience store, with or without gas pumps
 - vi. Automatic one bay car wash facility
 - vii. Drive-thru facility

- d. Retail Service-Oriented uses, excluding the following principal and accessory uses:
 - i. Animal hospital, animal shelter, kennel
 - ii. Laundromat, coin operated pickup station
 - iii. Taxidermist
 - iv. Truck stop, tractor-trailers (fueling of)
- e. Retail Repair-Oriented uses, excluding the following principal and accessory uses:
 - i. Appliance
- f. Parking structured or on grade
- 2. The following additional uses are excluded:
 - a. Vehicle sales, service and repair
 - b. Self-service storage

B. Area 2

- 1. Uses in Area 2 are limited by a restrictive covenant, per Instrument No. 05136735 recorded with the Shelby County Register of Deeds, which permits the following uses:
 - a. Surface parking lot
 - b. Single-family detached
 - c. Single-family attached
 - d. Office
 - e. Tennis courts with lights

II. BULK REGULATIONS

A. Area 1

- 1. The bulk regulations shall be in conformance with the Commercial Mixed Use 3 (CMU-
- 3) district regulations, with the following exceptions:
 - a. There shall be no maximum density requirements.
 - b. Building setbacks shall be 25' feet along public street frontages except where encroachments are permitted.
 - c. The maximum building height shall be 240'.

B. Area 2

- 1. For single-family uses, the bulk regulations shall be in conformance with the Residential Urban 3 (RU-3) district regulations, with the following exceptions:
 - a. Building setbacks shall be 25' along public street frontages and 5' along private street frontages.
 - b. The maximum building height shall be 40' and two (2) stories.
- 2. For parking and office uses, the bulk regulations shall be in conformance with the Office General (OG) district regulations, with the following exceptions:
 - a. Building setbacks shall be 25' along public street frontages and 5' along private street frontages.
 - b. The minimum lot width shall be 50.'
 - c. The maximum building height shall be 40' and two (2) stories (for office uses only).

III. CIRCULATION, ACCESS AND PARKING

- A. Permit four (4) points of full movement vehicular access along Sanderlin Avenue in the general location illustrated on the Outline Plan / Final Plan.
- B. Provide internal circulation between adjacent Areas, phases, lots, and sections. Common ingress/egress easements shall be shown on the final plans.
- C. All internal drives shall be private, owned and maintained by a property owner or a property owners association.

- D. Streets shall conform to the City of Memphis standards as modified herein.
- E. Shared Parking shall be permitted for all uses as part of this PD without necessitating the approval of an Alternative Parking Plan pursuant to UDC Sec. 4.5.4.
- F. Parking garages with facades along a public street shall not be required to have ground floor office, retail, commercial, or public amenity space. However, in these instances, parking garages shall have architectural character cohesive with the overall development.

IV. LANDSCAPING

- A. A landscape plan shall be submitted as part of each final plan.
- B. All required landscaping shall be irrigated.
- C. All common open areas outside of public rights-of-way including plazas, private/shared streets, and promenades shall be maintained by the Developer or a Private Property Owners Association.
- D. A Property Owners Association shall be established at the time of recording of any final plan. Any buffer areas, retention basins, landscape areas open areas, street medians, entrance signs, and any other common elements proposed to be dedicated to the Property Owners Association in that phase shall be deeded over to the Property Owners Association with the recording of the final plan of that respective phase. A copy of the finalized incorporation papers and any deeds transferring common elements to the Property Owners Association shall be submitted to the City of Memphis for inclusion in the file.
- E. The minimum proposed Street Tree size shall be 2.5" caliper, measured at 4.5' above finished grade.
- F. All required landscaping shall be located on the property such that it shall not interfere with any utility easement.
- G. All construction improvements within the development shall be compliant with erosion and sediment control guidelines and ordinances of the City of Memphis and the State of Tennessee.
- H. All Service Areas shall be properly screened from view with materials that complement the architectural character of the development.
- I. Brick columns, as prescribed by Unified Development Code (UDC) Item 4.6.5J(3)(b) shall not be required along fencing within buffer areas.
- J. A buffer pursuant to UDC Section 4.6.5B shall not be required adjacent to the Lexington Condominium property to the east; an alternative landscaping screen along this common property line shall be permitted and approved during the review of any final plan(s) that applies to this area.

V. DRAINAGE

- A. The stormwater drainage system shall be designed and constructed to the drainage design standards of the City of Memphis stormwater management program.
- B. A Storm Water Pollution Prevention Plan (SWPPP) will be filed with the state authorities prior to commencement of construction.
- C. Grading, drainage, and engineering construction plans shall be approved by the City Engineer.
- D. Drainage data for assessment of on-site detention requirements shall be submitted to the City Engineer.

VI. SANITY SEWER

- A. A Master Sanitary Sewer Concept Plan shall be submitted t at the time a Phase One final plan is submitted for review and approval. The City of Memphis will provide sanitary sewer service.
- B. Sizes of sanitary sewer lines internal to the subject property shall be determined at the time a final plan is submitted to the City Engineer.
- C. Sanitary Sewer Plans shall be submitted to the Tennessee Department of Environmental Conservation (TDEC) for written approval.

VII. WATER SERVICE / UTILITIES

A. A Master Water Service Concept Plan shall be submitted at the time Phase One Preliminary Plan is submitted for review and approval. The City of Memphis will provide public potable water service.

- B. Public water improvements shall be provided by the Developer under contract in accordance with the subdivision regulations and specifications of the city of Memphis and the State of Tennessee.
- C. Water service lines shall be installed with tracing wire at the top.
- D. All utilities and services are to be installed underground, with the exception of three-phase electric.

VIII. SIGNS

- A. Signage shall be in conformance with regulations established for Mixed Use Districts as defined in UDC Section 4.9.7D.
- B. Location and design of signs shall be shown on the final plan(s).

IX. DEVELOPMENT PHASING

- A. An Overall Anticipated Phasing Plan for Mid-City Memphis Outline Plan shall be submitted to the City of Memphis at the time a final plan is submitted.
- B. Temporary parking lots may be constructed and utilized during the phased construction of Mid-City Memphis.

X. ARCHITECTURAL GUIDELINES

- A. All buildings, regardless of the architectural style, will adhere to the basic principles of proper scale, street transparency, massing, and proportion. Individual architectural elements and facades will be varied in their design with a range of architectural styles and materials appropriate to an urban mixed-use district. High quality and durable exterior materials will be used such as brick, stone, stucco, metal, fiber cement panels, glass, cast stone, wood accents, and precast depending on the individual building style and character.
- B. Architectural elevations and materials will be subject to administrative review and approval by the Division of Planning and Development (DPD).
- C. EIFS may be used as an exterior finish up to an average of twenty-five percent (25%) per building.

XI. SITE PLAN REVIEW PROCESS

- A. A Final Plan shall be filed within five (5) years of the approval of the general plan. The Land Use Control Board may grant extensions at the request of the applicant.
- B. Any Final Plan is subject to the administrative approval of DPD and shall include the following:
 - 1. The Outline Plan Conditions
 - 2. The location and dimensions, including height of all buildings or buildable areas, pedestrian and utility easements, service drives, parking areas, trash receptacles, loading facilities, and required landscaping and screening areas.
 - 3. The location and ownership, whether public or private, of any easement.
 - 4. A landscape plan.
 - 5. Building elevations with exterior finishes, including signage.
- C. Minor Deviations from this Outline Plan may be administratively approved by the Planning Director pursuant to UDC Para. 9.6.11D(3).

October 12, 2023 Page 29

DEPARTMENTAL COMMENTS

The following comments were provided by agencies to which this application was referred:

City/County Engineer: See comments as follows:

NAME: 5111 Sanderlin Avenue; WHITE STATION

1. Standard Public Improvement Contract or Right-Of-Way Permit as required in Section 5.5.5 of the Unified Development Code.

Sewers:

2. The availability of City sanitary sewer is unknown at this time. Once the developer has submitted proposed sewer discharge rates to the City's Sewer Design Dept, a determination can be made as to available sewer capacity.

Roads:

- 3. The Developer shall be responsible for the repair and/or replacement of all existing curb and gutter along the frontage of this site as necessary.
- 4. All existing sidewalks and curb openings along the frontage of this site shall be inspected for ADA compliance. The developer shall be responsible for any reconstruction or repair necessary to meet City standards.

Traffic Control Provisions:

- 5. The developer shall provide a traffic control plan to the city engineer that shows the phasing for each street frontage during demolition and construction of curb gutter and sidewalk. Upon completion of sidewalk and curb and gutter improvements, a minimum 5-foot-wide pedestrian pathway shall be provided throughout the remainder of the project. In the event that the existing right of way width does not allow for a 5-foot clear pedestrian path, an exception may be considered.
- 6. Any closure of the right of way shall be time limited to the active demolition and construction of sidewalks and curb and gutter. Continuous unwarranted closure of the right of way shall not be allowed for the duration of the project. The developer shall provide on the traffic control plan, the time needed per phase to complete that portion of the work. Time limits will begin on the day of closure and will be monitored by the Engineering construction inspectors on the job.
- 7. The developer's engineer shall submit a <u>Trip Generation Report</u> that documents the proposed land use, scope and anticipated traffic demand associated with the proposed development. A detailed Traffic Impact Study will be required when the accepted Trip Generation Report indicates that the number for projected trips meets or exceeds the criteria listed in Section 210-Traffic Impact Policy for Land Development of the City of Memphis Division of Engineering Design and Policy Review Manual. Any required Traffic Impact Study will need to be formally approved by the City of Memphis, Traffic Engineering Department.

Curb Cuts/Access:

8. The City Engineer shall approve the design, number, and location of curb cuts.

Staff Report PD 2023-021 October 12, 2023 Page 30

9. Any existing nonconforming curb cuts shall be modified to meet current City Standards or closed with curb, gutter, and sidewalk.

10. Will require engineering ASPR.

Drainage:

- 11. A grading and drainage plan for the site shall be submitted to the City Engineer for review and approval prior to recording of the final plat.
- 12. Drainage improvements, including possible on-site detention, shall be provided under a Standard Subdivision contract in accordance with Unified Development Code and the City of Memphis/Shelby County Storm Water Management Manual.
- 13. Drainage data for assessment of on-site detention requirements shall be submitted to the City Engineer.
- 14. The following note shall be placed on the final plat of any development requiring on-site storm water detention facilities: The areas denoted by "Reserved for Storm Water Detention" shall not be used as a building site or filled without first obtaining written permission from the City and/or County Engineer. The storm water detention systems located in these areas, except for those parts located in a public drainage easement, shall be owned and maintained by the property owner and/or property owners' association. Such maintenance shall be performed so as to ensure that the system operates in accordance with the approved plan on file in the City and/or County Engineer's Office. Such maintenance shall include, but not be limited to removal of sedimentation, fallen objects, debris and trash, mowing, outlet cleaning, and repair of drainage structures.
- 15. The developer should be aware of his obligation under 40 CFR 122.26(b)(14) and TCA 69-3-101 et. seq. to submit a Notice of Intent (NOI) to the Tennessee Division of Water Pollution Control to address the discharge of storm water associated with the clearing and grading activity on this site.

General Notes:

- 16. The width of all existing off-street sewer easements shall be widened to meet current city standards.
- 17. Development is greater than 1 acre and is located within a sensitive drainage basin.
- 18. No other utilities or services may occupy sanitary sewer easements in private drives and yards except for crossings.
- 19. All connections to the sewer shall be at manholes only.
- 20. All commons, open areas, lakes, drainage detention facilities, private streets, private sewers and private drainage systems shall be owned and maintained by a Property Owner's Association. A statement to this effect shall appear on the final plat.
- 21. Required landscaping shall not be placed on sewer or drainage easements.

Staff Report October 12, 2023 PD 2023-021 Page 31

City/County Fire Division: See comments as follows:

Case Number: PD 2023 021 Date Reviewed: 9/25/23 Reviewed by: J. Stinson

Address or Site Reference: 5111Sanderlin

• All design and construction shall comply with the 2021 edition of the International Fire Code (as locally amended) and referenced standards.

• Fire apparatus access shall comply with section 503.

503.1.1 Buildings and facilities. Approved fire apparatus access roads shall be provided for every facility, building or portion of a building hereafter constructed or moved into or

within the jurisdiction. The fire apparatus access road shall comply with the requirements of this section and shall extend to within 150 feet (45 720 mm) of all portions of the facility and all portions of the exterior walls of the first story of the building as measured by an approved route around the exterior of the building or facility.

- Where security gates are installed that affect required fire apparatus access roads, they shall comply with section 503.6 (as amended).
- Fire protection water supplies (including fire hydrants) shall comply with section 507.
- Where fire apparatus access roads or a water supply for fire protection are required to be installed, such protection shall be installed and made serviceable prior to and during the time of construction except when approved alternate methods of protection are provided.
- IFC 510 In-building two-way emergency responder communication coverage shall be provided in all new and existing buildings. Buildings and structures that cannot support the required level of coverage shall be equipped with systems and components to enhance signals and achieve the required level of communication coverage.
- A detailed plans review will be conducted by the Memphis Fire Prevention Bureau upon receipt of complete construction documents. Plans shall be submitted to the Shelby County Office of Code Enforcement.

City Real Estate: No comments received.

City/County Health Department: No comments received.

Shelby County Schools: No comments received.

Construction Code Enforcement: No comments received.

Memphis Light, Gas and Water: No comments received.

Office of Sustainability and Resilience: See comments as follows:

General Comments & Analysis:

Located in Zone 2 of the Resilience Zone Framework:

Zone 2 areas have risks that can be mitigated with enhanced infrastructure. This zone includes areas with known localized flash flooding and/or insufficient storm drainage. Developing in Zone 2 is risky, but the risk can be mitigated. Consider the impact of new and existing development on localized flooding and propose measures to mitigate runoff and utilize potential development to mitigate areas of flood risk.

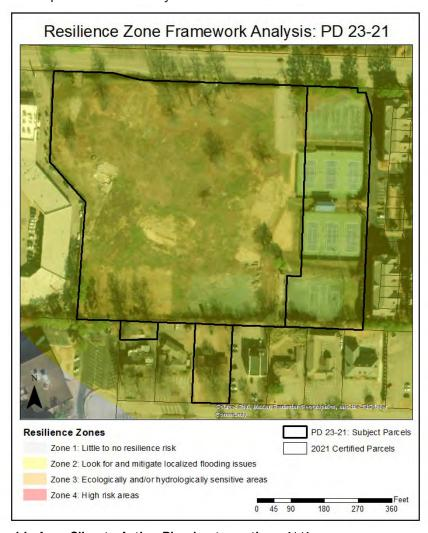
The site's Zone 2 designation is from noted flash flooding in the area, particularly at the intersection of Sanderlin Avenue and South White Station Road. The site is also located in the drainage basin for White Station Creek, which has been identified as a high sensitivity drainage basin.

The site is currently vacant with little tree cover according to aerial photography. Any development on the site will increase the amount of impervious surfaces on the site, as the majority of the site has been cleared.

Both potential versions of the site as submitted in the Outline Plans incorporate some green space elements in the form of a central lawn area. It is unclear at this time what landscaping will be used on the site.

Consistent with the Mid-South Regional Resilience Master Plan best practices: Yes

This application is generally consistent with the Mid-South Regional Resilience Master Plan. Section 4.1 – Resilient Sites notes that development in Zone 2 can be risky, as it can exacerbate the risk of flooding if proper precautions are not taken. At this stage of development, it is unclear as to what, if any, flood mitigation measures will be incorporated as part of the plan for the site. Increasing density in the area would be consistent with the recommendations in Section 4.2 – Smart Growth, as it could promote walkability in the area.



Consistent with the Memphis Area Climate Action Plan best practices: N/A

Recommendations: Staff recommends the following:

October 12, 2023 Page 33

• The incorporation of green or cool roofs for the site's buildings could help address the urban heat island effect generated by the increase in impervious surfaces and, in the case of green roofs, reduce the amount of stormwater runoff on the site. Additional information about the benefits of green roofs can be found in the Mid-South Regional Resilience Master Plan, Section 3.4 – Roof Design.

• Low-impact development (LID) techniques can be incorporated in common areas, which can also help mitigate the potential for flash flooding in the area. Some examples of LID techniques that could be helpful for the site include permeable pavement, bioretention, and rain gardens.

Office of Comprehensive Planning: See comments as follows:

Site Address/Location: 5111 Sanderlin Ave.

Overlay District/Historic District/Flood Zone: Not in an Overlay Zone, Historic District or Flood Zone

Future Land Use Designation: Urban Center (A-UC)

Street Type: Avenue

The applicant is requesting a planned development to allow mixed-use development.

The following information about the land use designation can be found on pages 76 – 122:

1. Future Land Use Planning Map



Red polygon indicates the application site on the Future Land Use Map.

2. Land Use Description/Intent

Urban Center (A-UC) are walkable, mixed-use center comprised of multi-story block scale and some house-scale buildings, extending for several adjacent blocks and alongside streets to start to form a district. May be anchored by a destination that attracts people from across the city. Graphic portrayal of A-UC is to the right.

"A-UC" Form & Location Characteristics

NURTURE, SUSTAIN, and ACCELERATE

Buildings primarily attached, Block-scale buildings, mix of uses, 1-12 stories height, Several blocks of extent

"A-UC" Zoning Notes

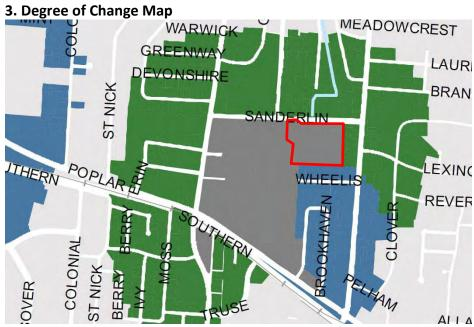
Generally compatible with the following zone districts: MU, CMU-3 and CMU-2 with frontage requirements (MO District), CMP-1, SE in accordance with Form and characteristics listed above.

Existing, Adjacent Land Use and Zoning

Existing Land Use and Zoning: Vacant, R-10, CMU-3

Adjacent Land Use and Zoning: Commercial, Office, and Multi-Family, CMU-1 and RW

Overall Compatibility: This requested use to allow the mixed-use development which will contain hotel, multifamily, and office buildings, with pedestrian promenade and ground-floor retail surrounding a Grand Lawn, and single-family townhouses is compatible with the land use description/intent, form & location characteristics and zoning notes of the future land use category. Additionally, the development will complement the adjacent land uses and zoning.



Red polygon denotes the proposed site in Degree of Change area. The Degree of Change is Accelerate.

4. Degree of Change Description

Accelerate areas rely on a mix of primarily private and philanthropic resources along with some public resources to intensify the existing pattern of a place.

The proposed application is a private investment and will allow greater mix of uses and increase density.

5. Objectives/Actions Consistent with Goal 1, Complete, Cohesive, Communities

The requested use is consistent with Objective 1.3 – Develop strategies that reduce blight and vacancy, Action 1.3.7 – Focus redevelopment efforts for vacant parcels within one-quarter mile of anchors (anchor neighborhoods). The proposed mixed use will reduce the vacancy by the redevelopment efforts.

Consistency Analysis Summary

The applicant is requesting a planned development to allow mixed-use development.

This requested use to allow the mixed-use development which will contain hotel, multifamily, and office buildings, with pedestrian promenade and ground-floor retail surrounding a Grand Lawn, and single-family townhouses is compatible with the land use description/intent, form & location characteristics and zoning notes of the future land use category. Additionally, the development will complement the adjacent land uses and zoning.

Accelerate areas rely on a mix of primarily private and philanthropic resources along with some public resources to intensify the existing pattern of a place.

The proposed application is a private investment and will allow greater mix of uses and increase density.

Staff Report PD 2023-021

October 12, 2023 Page 35

The requested use is consistent with Objective 1.3 – Develop strategies that reduce blight and vacancy, Action 1.3.7 – Focus redevelopment efforts for vacant parcels within one-quarter mile of anchors (anchor neighborhoods). The proposed mixed use will reduce the vacancy by the redevelopment efforts.

Based on the information provided, the proposal is CONSISTENT with the Memphis 3.0 Comprehensive Plan. Summary Compiled by: Faria Urmy, Comprehensive Planning.

APPLICATION



Record Summary for Planned Development

Record Detail Information

Record Type: Planned Development

Record Status: Assignment

Opened Date: September 8, 2023

Record Number: PD 2023-021

Expiration Date:

Record Name: Mid-City Memphis

Description of Work: Mid-City Memphis is a 12.5+ acre mixed-use development on the site of the former Racquet Club of Memphis. See Letter of Intent for further description.

Subject Parcels:

5111 Sanderlin Ave Parcel 056033 00241 5141 Sanderlin Ave Parcel 056033 00242

5148 Wheelis Dr Parcel 056033 00075

Parent Record Number:

Address:

5111 SANDERLIN AVE, MEMPHIS 38117

Owner Information

Primary

Owner Name

Y

RCM DEVCO LLC

Owner Address

Owner Phone

1 Dr ML King Jr Ave Suite 130, MEMPHIS, TN 38103

Parcel Information

056033 00241

Data Fields

Page 1 of 4 PD 2023-021

PREAPPLICATION MEETING

Name of DPD Planner
Date of Meeting
Pre-application Meeting Type

GENERAL PROJECT INFORMATION

Planned Development Type

Previous Docket / Case Number Medical Overlay / Uptown

If this development is located in unincorporated Shelby County, is the tract at least three acres? (Note a tract of less than three acres is not eligible for a planned development in

unincorporated Shelby County)

Is this application in response to a citation, stop

work order, or zoning letter

If yes, please provide a copy of the citation, stop

work order, and/or zoning letter along with any other relevant information

APPROVAL CRITERIA

UDC Sub-Section 9.6.9A

UDC Sub-Section 9.6.9B UDC Sub-Section 9.6.9C UDC Sub-Section 9.6.9D

UDC Sub-Section 9.6.9E UDC Sub-Section 9.6.9F

GENERAL PROVISIONS

UDC Sub-Section 4.10.3A

B) An approved water supply, community waste water treatment and disposal, and storm water drainage facilities that are adequate to serve the proposed development have been or will be provided concurrent with the development

C) The location and arrangement of the structures, parking and loading areas, walks, lighting and other service facilities shall be compatible with the surrounding land uses, and any part of the proposed development not used for such facilities shall be landscaped or otherwise improved except where natural features are such as to justify preservation

D) Any modification of the district standards that would otherwise be applicable to the site are warranted by the design of the outline plan and the amenities incorporated therein, and are not inconsistent with the public interest

 E) Homeowners' associations or some other responsible party shall be required to maintain Brett Ragsdale 08/28/2023 In Person

New Planned Development (PD)

No N/A

No

Affirmed. Please see Letter of Intent for further

description. Affirmed. Affirmed. Affirmed. Affirmed.

Affirmed.

Affirmed.

Affirmed.

Affirmed.

Affirmed.

Page 2 of 4 PD 2023-021

GENERAL PROVISIONS

any and all common open space and/or common

elements

F) Lots of record are created with the recording

of a planned development final plan

GIS INFORMATION

Central Business Improvement District

Case Layer

Class

Class C
Downtown Fire District No
Historic District -

Land Use VACANT
Municipality MEMPHIS

Overlay/Special Purpose District

Zoning R-10 State Route -Lot -

Subdivision EPPY WHITE

Planned Development District Wellhead Protection Overlay District Yes

Data Tables

AREA INFORMATION

Name: Area A
Size (Acres): 9.836
Existing Use of Property: Vacant

Requested Use of

Commercial Mixed Use

Property:

Name: Area B Size (Acres): 2.693

Existing Use of Property: Tennis Courts
Requested Use of Multifamily

Property:

Contact Information

Name Contact Type
DAVID LEWIS APPLICANT

Affirmed.

BOA1991-044, BOA2008-08, BOA1991-44,

PD11-323, SAC_1974-016

No

Address

Phone

(901)494-7154

Page 3 of 4 PD 2023-021

LETTER OF INTENT



LAW OFFICES
Burch, Porter & Johnson, PLLC
130 North Court Avenue
Memphis, TN 38103
Phone: 901.524,5000
Fax: 901.524,5024
bpjiaw.com

September 8, 2023

Brett Ragsdale, AIA Zoning Administrator Memphis and Shelby County Division of Planning and Development Mary W. Sharp and Members Memphis and Shelby County Land Use Control Board

Dear Mr. Ragsdale, Madam Chair and Members of the Board:

On behalf of RCM Devco, LLC and Carlisle Development Company, I am pleased to submit this application for a planned development ("PD") for the property on the south side of Sanderlin Avenue that was formerly the home of the Racquet Club of Memphis. Known as the Mid-City Memphis PD as a recognition of the site's location in the geographic and population center of the Memphis metropolitan area, this mixed-use development will contain hotel, multifamily, and office buildings, with pedestrian promenade and ground-floor retail surrounding a Grand Lawn, and single-family townhouses. These will complement the existing land uses in this superblock and adjacent properties that contain the Clark Tower, the i-Bank Tower (formerly known as the White Station Tower), Brookhaven Circle, two grocery stores, a DoubleTree Hotel, Malco Paradiso and a number of other retail, office and residential uses, firmly meeting the approval criteria required for PDs under Section 9.6.9 of the Memphis and Shelby County Unified Development Code.

The conditions of approval for the Mid-City Memphis PD will effectively rezone the site to the CMU-3 zoning district to match the zoning of the adjacent property to its west. The project is anticipated to contain approximately two high-rise buildings and five mid-rise buildings in its western portion (styled in the PD conditions as "Area A") and approximately 16 townhouses in its eastern portion (styled as "Area B"). The following uses are anticipated: a hotel of \pm -260,000 square feet ("SF"), retail space of \pm -50,000 SF, age restricted housing of \pm -170,000 SF, office space of \pm -175,000 SF, multi-family housing of \pm -320,000 SF, parking garage space of \pm -500,000 SF and single-family townhouse comprising \pm -75,000 SF.

The Mid-City Memphis PD site is identified in the Memphis 3.0 General Plan as an Urban Center (please see Exhibits "A" and "B," attached). As such, we believe the proposed use mix and bulk of its buildings are consistent with Memphis 3.0.

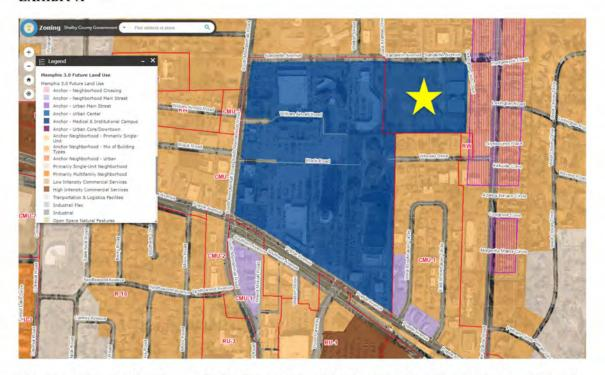
Thank you for your consideration of this matter.

Very truly yours,

Josh Whitehead

September 8, 2023 Page 2

EXHIBIT A



This excerpt from the Memphis and Shelby County Zoning Atlas shows the Memphis 3.0 Future Land Use and Planning map identifies the subject parcel (marked with a yellow "star") as an Urban Center Anchor.

September 8, 2023 Page 3

EXHIBIT B



Urban Center

A-UC

Urban Center anchors are characterized by attached buildings that continue for multiple blocks along a street. An Urban Center includes a vertical mix of uses, featuring civic and cultural institutions that serve many neighborhoods or the entire city and which may anchor the center, An Urban Center is a destination for walkable retail, service, and leisure, but accessible from across the city by multiple modes of transportation. Green space may be interspersed to provide community common space.

Description/Intent	Walkable, mixed-use center comprised of multi-story block- scale and some frouse-scale buildings, intending for several adjacent blocks and allonguide streets to start to form a district. May be anchored by a destination that attracts people from across the City.		
Applicability	Medium to large sized centers extending through a district where a vertical mox of uses and activities is present or appropriate as a higher-intensity anchor for a surrounding urbar neighborhood.		
Goals/Objectives	Support organization of services, amenities, opportunities, and housing choices in direct relationship to anchor neighborhoods focusing investment toward areas that support plan goals and objectives.		
Performance Metrics	Number of new businesses and services, housing infill, office, jobs locating within A-UC anchors, rents.		
Zoning Notes	Generally compatible with the following zone districts: MU, CMU.3 and CMU.2 with frontage requirements (MC District), CMP-1, SE in accordance with Form and characteristics listed below. Consult zoning map and applicable overlays for current and effective regulations. May consider recordings within anothor resplice/hood areas as appropriate, at the firms of a small area plan.		
	Analysis to check that minimum lot sizes and parking requirements are suitable to promote infill in all applicable zones. Recommend embedding private frontage standards into zones. Height calibration.		
Form and Location	NURTURE, SUSTAIN, and ACCELERATE -		
Characteristics	Buildings primarily attached		
	Block-scale buildings		
	Mix of uses.		
	1-12 stories height		
	Several blocks of extent:		



This description of an Urban Center Anchor is found in the Memphis 3.0 General Plan.

SIGN AFFIDAVIT

AFFIDAVIT

on the 2nd day of October 202			amon
	3, I posted 3	_ Public Notice	Sign(s
pertaining to Case No. PD 2023-21 at 5141	Sanderlin and 5148 Who	eelis	24.0
providing notice of a Public Hearing before the	(check one):		
Land Use Control Board			
Board of Adjustment			
Memphis City Council			
Shelby County Board of Commissioners	3		
for consideration of a proposed land use act	ion, a photograph	of said sign(s) being
attached hereon and a copy of the sign purc	hase receipt or re	ental contract a	ttached
nereto.	The state of the s		
101		4.5	
124		10/2/2023	
Owner, Applicant or Representative	Date	9	
bnc	· · · · · · · · · · · · · · · · · · · ·		72
Subscribed and sworn to before me this 2	_day of	, 20	<u>.</u>
andre to Dobson			
Notary Public	-	•	
	MINIMERLEY	Maria	
Totally I dollo	Will Williams	On the	
My commission expires: 10-6-2025	STATE	O THE STATE OF THE	

LETTERS RECEIVED

Three letters of opposition were received at the time of completion of this report and have subsequently been attached.

Cynthia Ross 506 Kinsman Rd Memphis, TN 38120

September 17, 2023

Memphis and Shelby County Division of Planning and Development Land Use Control Board 125 N Main St. #477 Memphis, TN 38103

Dear Board Members,

As a resident of a nearby neighborhood I was distressed to read recent news stories about the proposed new "Mid-City Memphis" development on the site of the former Racquet Club in East Memphis. I believe it to be far too large scale for the surrounding infrastructure and neighborhoods.

My concerns are:

- A) The adverse impact of increased traffic on Sanderlin, White Station, Mendenhall, and the already busy stretch of Poplar. Sanderlin already has problems with speeding and tailgating.
- B) The increased crowds at the two nearby supermarkets, Kroger and Whole Foods, especially on busy weekends. The Mendenhall Kroger parking lot is already frequently at or near capacity at busy times. And both stores seem to have chronic staffing issues which would be exacerbated by increased foot traffic.

Thank you for considering my concerns and those of other residents even closer to the proposed development.

Sincerely,

Cynthia Ross

andhearoes

From: <u>leslie leslieoleary.com</u>
To: <u>Cobbs, Kendra</u>

Subject: Mid City Memphis Planned Development Application (PD2023-021)

Date: Thursday, September 28, 2023 2:44:44 PM

Importance: High



The CoM Email Security System couldn't recognize this email as this is the first time you received an email from this sender leslie@leslieoleary.com

CAUTION: This email originated outside of the **City of Memphis** organization. Do not click links or open attachments unless you recognize the sender and know the content is safe.

Kendra Cobbs

Owen Harris

Jennifer Peregoy

My husband and I own 5168 Wheelis Drive, it is the location of my husband's business, Rick O'Leary Sales & Marketing, LLC. Unfortunately, we have a previous commitment and will not be able to attend tonight's meeting at the Library.

Since the demolition of the old Racquet Club the Vacant Land has been a terrible eye sore and source of critter infestation to the entire area. So of course, we are excited for the possibility of new growth and mixed-use development to the area, however the space is tricky as it land locked and limited. It appears these developers are trying to use every inch of land space to develop retail and residential and vertical air space for parking garages to accommodate their parking needs. It also, appears they propose to make an access/outlet onto Wheelis Drive for their development. Currently Wheelis is a very narrow unmarked two-way street that takes on more traffic than it was intended to and does not have sidewalks to accommodate pedestrian traffic.

In my professional and personal opinion, portions of this development are not in the best interest of any Wheelis Drive property owners and especially those on the north side of Wheelis as that is where these developers intend to put the bulk of the parking garages, maintenance buildings and trash bins.

We fear this access to and or from Wheelis Drive will not only create another point of access for crime onto our street, and the entire area but most importantly will lower our property values.

We do plan to be at the meeting on October 12,2023. But thought it best to let you know our thoughts on this development in advance.

We look forward to meeting.

Please reply to this email to confirm receipt. Thank you.

Sincerely,

Leslie

What's Your Home Worth?

Click Here to Get 3 Estimates Instantly.

Leslie O'Leary | REALTOR® | VP Crye-Leike Realtors | TN License # 296220

Accredited Buyer's Representative

Certified Residential Specialist

Graduate, REALTOR® Institute

Relocation Specialist

Crye-Leike Circle of Excellence

Life Member of the Memphis Area Association of Realtors Multi-Million Dollar Club

Crye-Leike Realtors | 7700 Poplar Ave # 216 | Germantown TN | Firm License # 225047

Mobile: 901.240.8368 | Office: 901.754.0800

<u>leslie@leslieoleary.com</u> | <u>www.LeslieOLeary.com</u>

From: bradley .

To: Cobbs, Kendra

Subject: Re: Mid-City Memphis

Date: Thursday, October 5, 2023 11:13:19 AM

Attachments: image001.png

image002.png image003.png image004.png

CAUTION: This email originated outside of the **City of Memphis** organization. Do not click links or open attachments unless you recognize the sender and know the content is safe.

Hi Kendra,

My wife and I attended the meeting and have a lot of concerns about the Wheelis access. At this point they do not have a lot of information and are referring to the project as a Super Block. This indicates to me there is a much larger plan and will further create traffic problems and security problems for our street. Based on what we know, I am opposed to allowing them access to Wheelis Drive and for being allowed to build a maintenance shop in our back yard. We would like to have setbacks established before approving the project. We would also like to have traffic plans in place as well as concessions for business disruptions as a result of the project regardless of who is doing the work; Ie: Carlisle or their contractors, MLGW, City of Memphis, etc. We can only expect for our business to be impacted in a negative way due to this project, especially if access is given to Wheelis and to our back yard.

Regards,

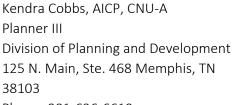
Bradley Williams

On Thursday, September 28, 2023 at 03:20:13 PM CDT, Cobbs, Kendra kendra.cobbs@memphistn.gov wrote:

Hi Mr. Williams.

Hopefully you'll be able to make the neighborhood meeting the applicants are hosting this evening, and your questions are answered. If after the meeting you'd like to send a letter of support or opposition, please feel free to forward to me.

Sincerely,



Phone: 901-636-6619

Email: Kendra.Cobbs@memphistn.gov



Visit our website

From: bradley . <bradley@curbsidecasseroles.com>

Sent: Tuesday, September 26, 2023 5:53 PM

To: Cobbs, Kendra < Kendra. Cobbs@memphistn.gov>

Subject: Mid-City Memphis



The CoM Email Security System couldn't recognize this email as this is the first time you received an email from this sender bradley@curbsidecasseroles.com

CAUTION: This email originated outside of the City of Memphis organization. Do not click links or open attachments unless you recognize the sender and know the content is safe.

Hi Kendra, it was great speaking with you today. I have attached a list of items that I would like to be considered before this project is approved.

I would be glad to hear clarification on any of the points you see or need more clarification from me on.

Thanks

Bradley Williams 5130 Wheelis Drive Memphis, TN 38117



Record Summary for Planned Development

Record Detail Information

Record Type: Planned Development Record Status: Assignment

Opened Date: September 8, 2023

Record Number: PD 2023-021 Expiration Date:

Record Name: Mid-City Memphis

Description of Work: Mid-City Memphis is a 12.5+ acre mixed-use development on the site of the former

Racquet Club of Memphis. See Letter of Intent for further description.

Subject Parcels:

5111 Sanderlin Ave Parcel 056033 00241 5141 Sanderlin Ave Parcel 056033 00242 5148 Wheelis Dr Parcel 056033 00075

Parent Record Number:

Address:

5111 SANDERLIN AVE, MEMPHIS 38117

Owner Information

Primary Owner Name

Y RCM DEVCO LLC

Owner Address Owner Phone

1 Dr ML King Jr Ave Suite 130, MEMPHIS, TN 38103

Parcel Information

056033 00241

Data Fields

Page 1 of 4 PD 2023-021

PREAPPLICATION MEETING

Name of DPD Planner Date of Meeting Pre-application Meeting Type

GENERAL PROJECT INFORMATION

Planned Development Type Previous Docket / Case Number

Medical Overlay / Uptown If this development is located in unincorporated

Shelby County, is the tract at least three acres? (Note a tract of less than three acres is not eligible for a planned development in unincorporated Shelby County)

Is this application in response to a citation, stop work order, or zoning letter

If yes, please provide a copy of the citation, stop work order, and/or zoning letter along with any other relevant information

APPROVAL CRITERIA

UDC Sub-Section 9.6.9A

UDC Sub-Section 9.6.9B UDC Sub-Section 9.6.9C UDC Sub-Section 9.6.9D UDC Sub-Section 9.6.9E UDC Sub-Section 9.6.9F **GENERAL PROVISIONS**

UDC Sub-Section 4.10.3A

water treatment and disposal, and storm water drainage facilities that are adequate to serve the proposed development have been or will be provided concurrent with the development C) The location and arrangement of the structures, parking and loading areas, walks, lighting and other service facilities shall be compatible with the surrounding land uses, and any part of the proposed development not used for such facilities shall be landscaped or otherwise improved except where natural features are such as to justify preservation

B) An approved water supply, community waste

D) Any modification of the district standards that would otherwise be applicable to the site are warranted by the design of the outline plan and the amenities incorporated therein, and are not inconsistent with the public interest

E) Homeowners' associations or some other responsible party shall be required to maintain **Brett Ragsdale** 08/28/2023 In Person

New Planned Development (PD)

No N/A

No

Affirmed. Please see Letter of Intent for further description.

Affirmed. Affirmed. Affirmed. Affirmed. Affirmed.

Affirmed. Affirmed.

Affirmed.

Affirmed.

Affirmed.

PD 2023-021 Page 2 of 4

GENERAL PROVISIONS

any and all common open space and/or common

elements

F) Lots of record are created with the recording

of a planned development final plan

GIS INFORMATION

Central Business Improvement District No

Case Layer BOA1991-044, BOA2008-08, BOA1991-44,

С

Affirmed.

PD11-323, SAC 1974-016

Class

Downtown Fire District No Historic District -

Land Use VACANT Municipality MEMPHIS

Overlay/Special Purpose District Zoning R-10
State Route Lot -

Subdivision EPPY WHITE

Planned Development District Wellhead Protection Overlay District Yes

Data Tables

AREA INFORMATION

Name: Area A
Size (Acres): 9.836
Existing Use of Property: Vacant

Requested Use of

Property:

Commercial Mixed Use

Name: Area B Size (Acres): 2.693

Existing Use of Property: Tennis Courts
Requested Use of Multifamily

Property:

Contact Information

Name Contact Type
DAVID LEWIS APPLICANT

Address

Phone

(901)494-7154

Page 3 of 4 PD 2023-021

Fee Information						
Invoice #	Fee Item	Quantity	Fees	Status	Balance	Date Assessed
1500745	Planned Development - each additional or fractional acres above 5	8	800.00	INVOICED	0.00	09/08/2023
1500745	Credit Card Use Fee (.026 x fee)	1	59.80	INVOICED	0.00	09/08/2023
1500745	Planned Development - 5 acres or less	1	1,500.00	INVOICED	0.00	09/08/2023

Total Fee Invoiced: \$2,359.80 Total Balance: \$0.00

Payment Information

Payment Amount Method of Payment \$2,359.80 Credit Card

Page 4 of 4 PD 2023-021



City Hall - 125 N. Main Street, Suite 468 - Memphis, Tennessee 38103 - (901) 636-6619

Property Owner's Affidavit

Memphis and Shelby County Unified Development Code Section 12.3.1
OWNER: Includes the holder of legal title as well as holders of any equitable interest, such as trust beneficiaries,
contract purchasers, option holders, lessees under leases having an unexpired term of at least ten years, and the like.
Whenever a statement of ownership is required by the Memphis and Shelby County Unified Development Code, full
disclosure of all legal and equitable interest in the property is required. Memphis and Shelby County Unified
I, Chancelow Carliste (Sign Name), state that I have read the definition of
"Owner" as outlined in the Memphis and Shelby County Unified Development Code Section 12.3.1 and hereby state
that (select applicable box):
I am the owner of record as shown on the current tax rolls of the county Assessor of Property; the mortgage holder of record as shown in the mortgage records of the county Register of Deeds; purchaser under a land contract; a mortgagee or vendee in possession; or I have a freehold or lesser estate in the premises
I have charge, care or control of the premises as trustee, agent, executor, administrator, assignee, receiver,
guardian or lessee (and have included documentation with this affidavit)
of the properties located at 5111 <u>Sanderlin, 5141 Sanderlin, and 5148 Wheelis</u> and further identified by Assessor's Parcel Numbers <u>056033 00241, 056033 00242, and 056033 00075,</u> for which an application is being made to the Division of Planning and Development.
Subscribed and sworn to (or affirmed) before me this STATE OF TENNESSEE NOTARY PUBLIC Signature of Notary Public My Commission Expires



Josh Whitehead Senior Attorney Direct: 901.524.5127 jwhitehead@bpjlaw.com Burch, Porter & Johnson, PLLC 130 North Court Avenue Memphis, TN 38103

Phone: 901.524.5000 Fax: 901.524.5024 bpjlaw.com

September 8, 2023

Mary W. Sharp and Members Memphis and Shelby County Land Use Control Board

Brett Ragsdale, AIA
Zoning Administrator
Memphis and Shelby County
Division of Planning and Development

Dear Mr. Ragsdale, Madam Chair and Members of the Board:

On behalf of RCM Devco, LLC and Carlisle Development Company, I am pleased to submit this application for a planned development ("PD") for the property on the south side of Sanderlin Avenue that was formerly the home of the Racquet Club of Memphis. Known as the Mid-City Memphis PD as a recognition of the site's location in the geographic and population center of the Memphis metropolitan area, this mixed-use development will contain hotel, multifamily, and office buildings, with pedestrian promenade and ground-floor retail surrounding a Grand Lawn, and single-family townhouses. These will complement the existing land uses in this superblock and adjacent properties that contain the Clark Tower, the i-Bank Tower (formerly known as the White Station Tower), Brookhaven Circle, two grocery stores, a DoubleTree Hotel, Malco Paradiso and a number of other retail, office and residential uses, firmly meeting the approval criteria required for PDs under Section 9.6.9 of the Memphis and Shelby County Unified Development Code.

The conditions of approval for the Mid-City Memphis PD will effectively rezone the site to the CMU-3 zoning district to match the zoning of the adjacent property to its west. The project is anticipated to contain approximately two high-rise buildings and five mid-rise buildings in its western portion (styled in the PD conditions as "Area A") and approximately 16 townhouses in its eastern portion (styled as "Area B"). The following uses are anticipated: a hotel of +/- 260,000 square feet ("SF"), retail space of +/- 50,000 SF, age restricted housing of +/- 170,000 SF, office space of +/-175,000 SF, multi-family housing of +/- 320,000 SF, parking garage space of +/- 500,000 SF and single-family townhouse comprising +/- 75,000 SF.

The Mid-City Memphis PD site is identified in the Memphis 3.0 General Plan as an Urban Center (please see Exhibits "A" and "B," attached). As such, we believe the proposed use mix and bulk of its buildings are consistent with Memphis 3.0.

Thank you for your consideration of this matter.

Very truly yours,

Josh Whitehead

EXHIBIT A



This excerpt from the Memphis and Shelby County Zoning Atlas shows the Memphis 3.0 Future Land Use and Planning map identifies the subject parcel (marked with a yellow "star") as an Urban Center Anchor.

Burch, Porter & Johnson, PLLC

EXHIBIT B

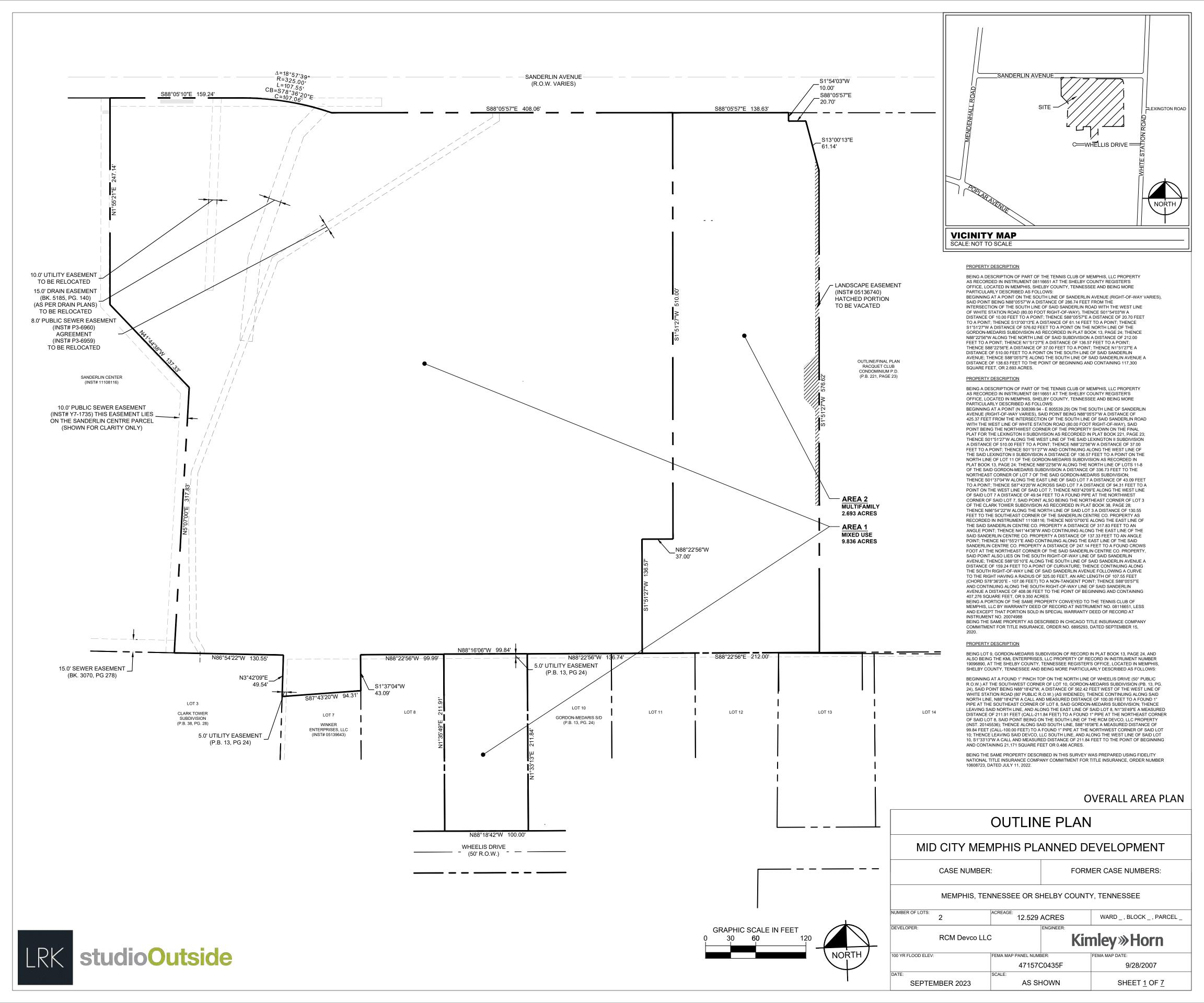


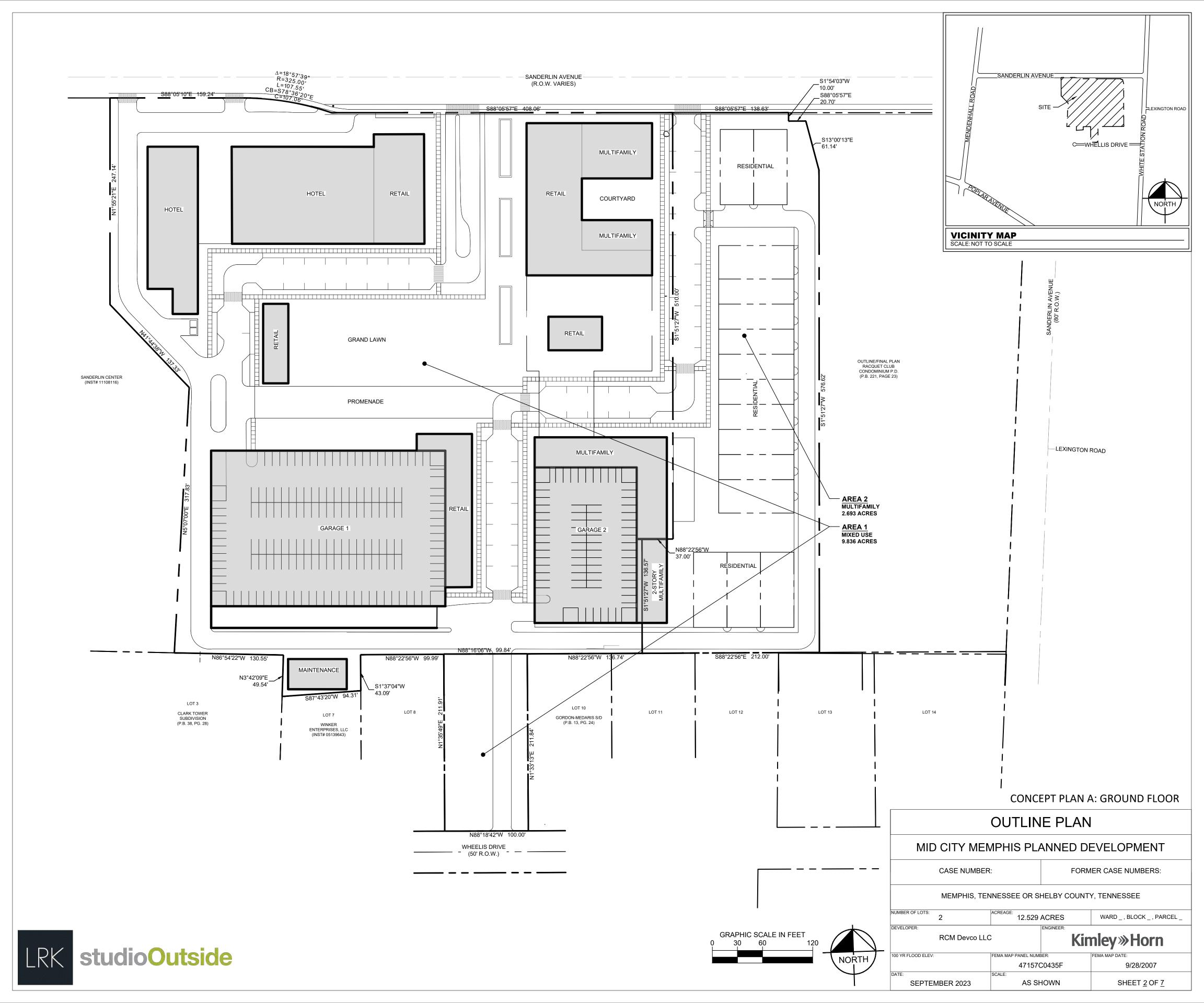
Urban Center anchors are characterized by attached buildings that continue for multiple blocks along a street. An Urban Center includes a vertical mix of uses, featuring civic and cultural institutions that serve many neighborhoods or the entire city and which may anchor the center. An Urban Center is a destination for walkable retail, service, and leisure, but accessible from across the city by multiple modes of transportation. Green space may be interspersed to provide community common space.

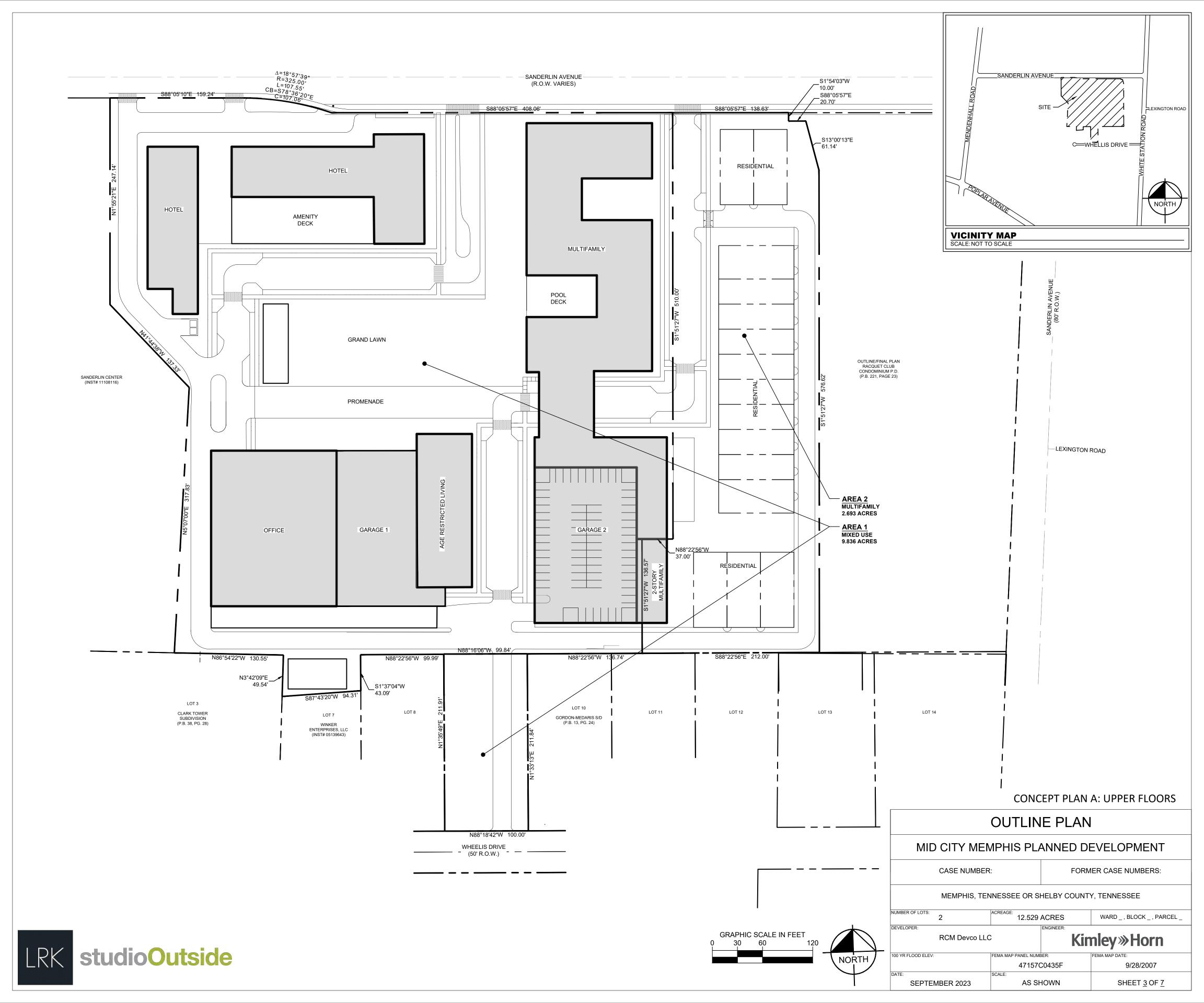
Description/Intent	Walkable, mixed-use center comprised of multi-story block- scale and some house-scale buildings, extending for several adjacent blocks and alongside streets to start to form a district. May be anchored by a destination that attracts people from across the City.		
Applicability	Medium to large sized centers extending through a district where a vertical mix of uses and activities is present or appropriate as a higher-intensity anchor for a surrounding urban neighborhood.		
Goals/Objectives	Support organization of services, amerities, opportunities, and housing choices in direct relationship to anchor reighborhoods, focusing investment toward areas that support plan goals and objectives.		
Performance Metrics	Number of new businesses and services, housing infill, office, jobs locating within A-UC anchors, rents.		
Zoning Notes	Generally compatible with the following zone districts: MU, CMU-3 and CMU-2 with frontage requirements (MO District), CMP-1, SE in accordance with Form and characteristics listed below. Consult zoning map and applicable overlays for current and effective regulations. May consider rezonings within anchor neighborhood areas as appropriate, at the time of a small area plan.		
	Analysis to check that minimum lot sizes and parking requirements are suitable to promote infill in all applicable zories. Recommend embedding private frontage standards into zories. Height calibration.		
Form and Location	NURTURE, SUSTAIN, and ACCELERATE		
Characteristics	Buildings primarily attached		
	Block-scale buildings		
	Mix of uses		
	1.12 stories height		
	Several blocks of extent		

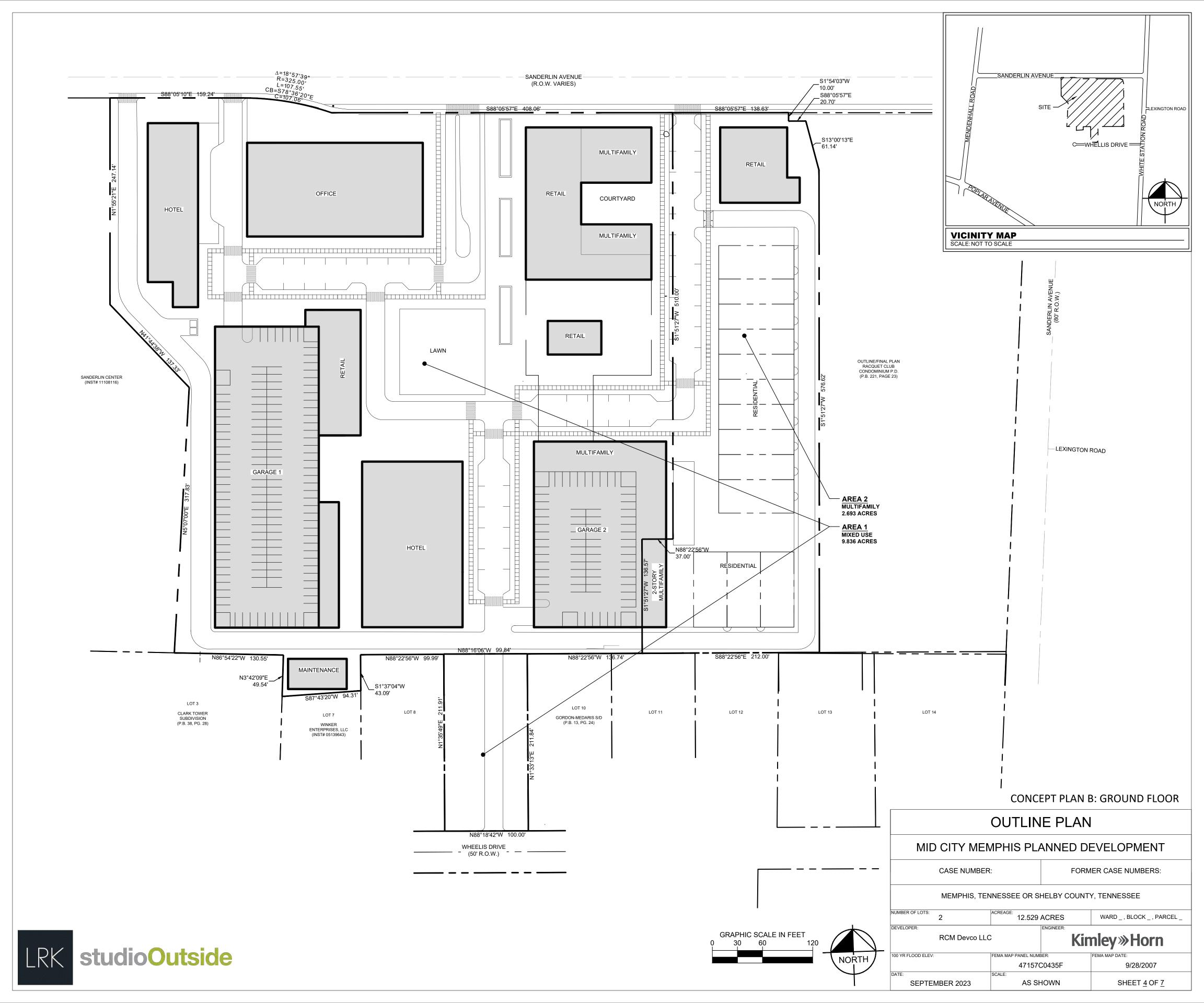


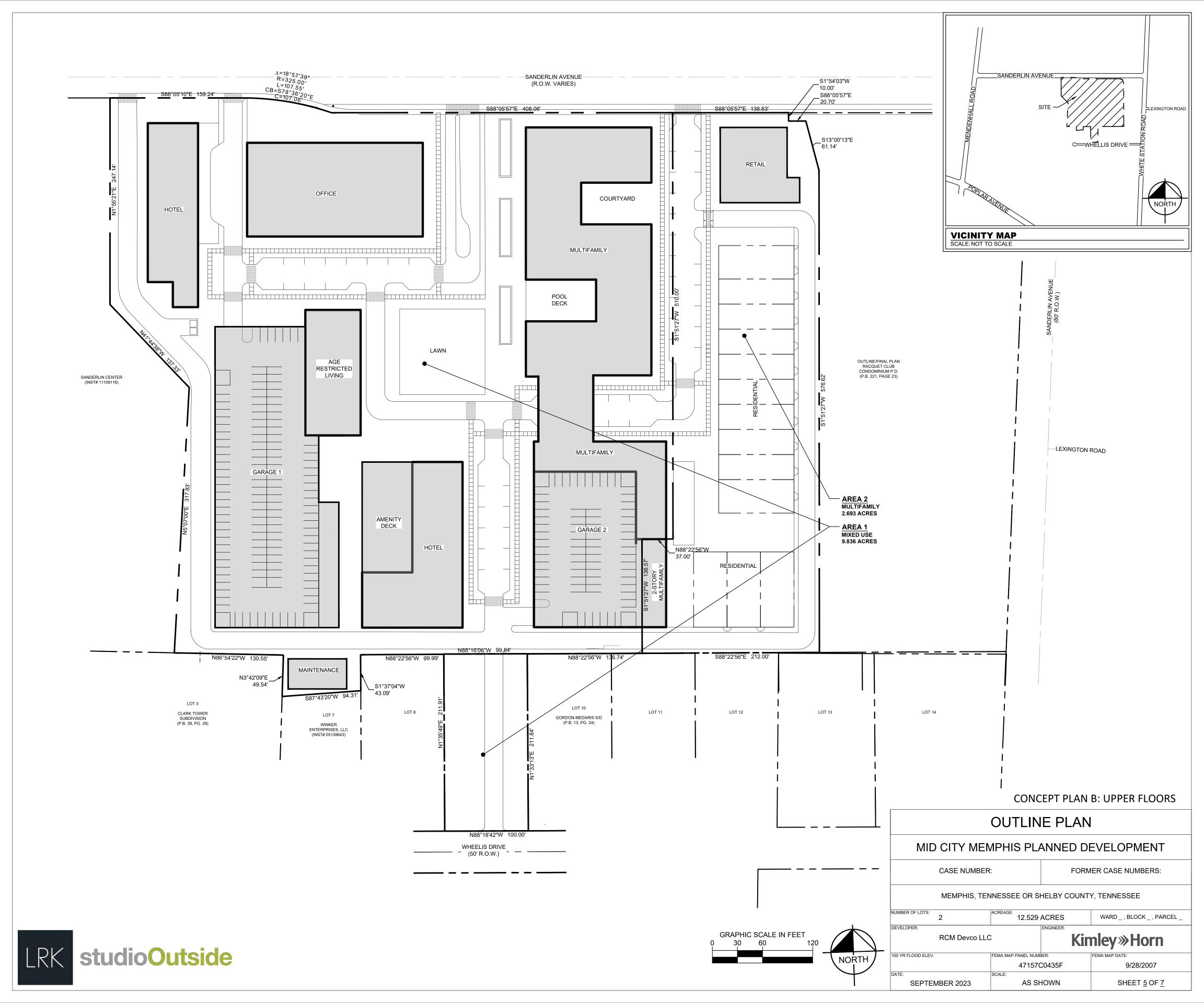
This description of an Urban Center Anchor is found in the Memphis 3.0 General Plan.











Mid-City Memphis Planned Development Outline Plan Conditions PD 23-__

I. PERMITTED USES

A. Area 1

- 1. Uses permitted by right in the Commercial Mixed Use 3 district, including the additional following uses which shall be allowed without a Special Use Permit and approved as a part of this Planned Development:
 - a. Hotel
 - b. Multi-family residential
 - c. Retail Sales-Oriented uses, excluding the following principal and accessory uses:
 - i. Pawnshop
 - ii. Payday loans, title loan establishments
 - iii. Vehicle parts and accessories
 - iv. Wholesale Club
 - v. Convenience store, with or without gas pumps
 - vi. Automatic one bay car wash facility
 - vii. Drive-thru facility
 - d. Retail Service-Oriented uses, excluding the following principal and accessory uses:
 - i. Animal hospital, animal shelter, kennel
 - ii. Laundromat, coin operated pickup station
 - iii. Taxidermist
 - iv. Truck stop, tractor-trailers (fueling of)
 - e. Retail Repair-Oriented uses, excluding the following principal and accessory uses:
 - i. Appliance
- f. Parking structured or on grade
- 2. The following additional uses are excluded:
 - a. Vehicle sales, service and repair
- b. Self-service storage

B. Area 2

- 1. Uses in Area 2 are limited by a restrictive covenant, per Instrument No. 05136735 recorded with the Shelby County Register of Deeds, which permits the following uses:
 - a. Surface parking lot
- b. Single-family detached
- c. Single-family attached
- d. Office
- e. Tennis courts with lights

II. BULK REGULATIONS

A. Area 1

- 1. The bulk regulations shall be in conformance with the Commercial Mixed Use 3 (CMU-3) district regulations, with the following exceptions:
 - a. There shall be no maximum density requirements.
 - b. Building setbacks shall be 25' feet along public street frontages except where encroachments are permitted.
 - c. The maximum building height shall be 240'.

B. Area 2

- 1. For single-family uses, the bulk regulations shall be in conformance with the Residential Urban 3 (RU-3) district regulations, with the following exceptions:
 - a. Building setbacks shall be 25' along public street frontages and 5' along private street frontages.
 - b. The maximum building height shall be 40' and two (2) stories.
- For parking and office uses, the bulk regulations shall be in conformance with the Office General (OG) district regulations, with the following exceptions:
 - a. Building setbacks shall be 25' along public street frontages and 5' along private street frontages.
 - b. The minimum lot width shall be 50.
 - c. The maximum building height shall be 40' and two (2) stories (for office uses only).

III. CIRCULATION. ACCESS AND PARKING

- A. Permit four (4) points of full movement vehicular access along Sanderlin Avenue in the general location illustrated on the Outline Plan / Final Plan.
- B. Provide internal circulation between adjacent Areas, phases, lots, and sections. Common ingress/egress easements shall be shown on the final plans.
- C. All internal drives shall be private, owned and maintained by a property owner or a property owners association.
- D. Streets shall conform to the City of Memphis standards as modified herein.
- E. Shared Parking shall be permitted for all uses as part of this PD without necessitating the approval of an Alternative Parking Plan pursuant to UDC Sec. 4.5.4.
- F. Parking garages with facades along a public street shall not be required to have ground floor office, retail, commercial, or public amenity space. However, in these instances, parking garages shall have architectural character cohesive with the overall development.

IV. LANDSCAPING

- A. A landscape plan shall be submitted as part of each final plan.
- B. All required landscaping shall be irrigated.
- C. All common open areas outside of public rights-of-way including plazas, private/shared streets, and promenades shall be maintained by the Developer or a Private Property Owners Association.
- D. A Property Owners Association shall be established at the time of recording of any final plan. Any buffer areas, retention basins, landscape areas open areas, street medians, entrance signs, and any other common elements proposed to be dedicated to the Property Owners Association in that phase shall be deeded over to the Property Owners Association with the recording of the final plan of that respective phase. A copy of the finalized incorporation papers and any deeds transferring common elements to the Property Owners Association shall be submitted to the City of Memphis for inclusion in the file.
- E. The minimum proposed Street Tree size shall be 2.5" caliper, measured at 4.5' above finished grade.

- F. All required landscaping shall be located on the property such that it shall not interfere with any utility easement.
- G. All construction improvements within the development shall be compliant with erosion and sediment control guidelines and ordinances of the City of Memphis and the State of Tennessee.
- H. All Service Areas shall be properly screened from view with materials that complement the architectural character of the development.
- I. Brick columns, as prescribed by Unified Development Code (UDC) Item 4.6.5J(3)(b) shall not be required along fencing within buffer areas.

V. DRAINAGE

- A. The stormwater drainage system shall be designed and constructed to the drainage design standards of the City of Memphis stormwater management program.
- B. A Storm Water Pollution Prevention Plan (SWPPP) will be filed with the state authorities prior to commencement of construction.
- C. Grading, drainage, and engineering construction plans shall be approved by the City Engineer.
- D. Drainage data for assessment of on-site detention requirements shall be submitted to the City Engineer.

VI. SANITY SEWER

- A. A Master Sanitary Sewer Concept Plan shall be submitted t at the time a Phase One final plan is submitted for review and approval. The City of Memphis will provide sanitary sewer service.
- B. Sizes of sanitary sewer lines internal to the subject property shall be determined at the time a final plan is submitted to the City Engineer.
- C. Sanitary Sewer Plans shall be submitted to the Tennessee Department of Environmental Conservation (TDEC) for written approval.

VII. WATER SERVICE / UTILITIES

- A. A Master Water Service Concept Plan shall be submitted at the time Phase One Preliminary Plan is submitted for review and approval. The City of Memphis will provide public potable water service.
- B. Public water improvements shall be provided by the Developer under contract in accordance with the subdivision regulations and specifications of the city of Memphis and the State of Tennessee.
- C. Water service lines shall be installed with tracing wire at the top.
- D. All utilities and services are to be installed underground, with the exception of three-phase electric.

VIII SIGN

- A. Signage shall be in conformance with regulations established for Mixed Use Districts as defined in UDC Section 4.9.7D.
- B. Location and design of signs shall be shown on the final plan(s).

IX. DEVELOPMENT PHASING

- A. An Overall Anticipated Phasing Plan for Mid-City Memphis Outline Plan shall be submitted to the City of Memphis at the time a final plan is submitted.
- B. Temporary parking lots may be constructed and utilized during the phased construction of Mid-City Memphis.

X. ARCHITECTURAL GUIDELINES

- A. All buildings, regardless of the architectural style, will adhere to the basic principles of proper scale, street transparency, massing, and proportion. Individual architectural elements and facades will be varied in their design with a range of architectural styles and materials appropriate to an urban mixed-use district. High quality and durable exterior materials will be used such as brick, stone, stucco, metal, fiber cement panels, glass, cast stone, wood accents, and precast depending on the individual building style and character.
- B. Architectural elevations and materials will be subject to administrative review and approval by the Division of Planning and Development (DPD).
- C. EIFS may be used as an exterior finish up to an average of twenty-five percent (25%) per building.

XI. SITE PLAN REVIEW PROCESS

- A. A Final Plan shall be filed within five (5) years of the approval of the general plan. The Land Use Control Board may grant extensions at the request of the applicant.
- B. Any Final Plan is subject to the administrative approval of DPD and shall include the following:
 - The Outline Plan Conditions
 - 2. The location and dimensions, including height of all buildings or buildable areas, pedestrian and utility easements, service drives, parking areas, trash receptacles, loading facilities, and required landscaping and screening areas.
 - 3. The location and ownership, whether public or private, of any easement
 - 4. A landscape plan.
 - 5. Building elevations with exterior finishes, including signage.
- C. Minor Deviations from this Outline Plan may be administratively approved by the Planning Director pursuant to UDC Para. 9.6.11D(3).

CONDITIONS

OUTLINE PLAN MID CITY MEMPHIS PLANNED DEVELOPMENT CASE NUMBER: FORMER CASE NUMBERS: MEMPHIS, TENNESSEE OR SHELBY COUNTY, TENNESSEE NUMBER OF LOTS 12.529 ACRES WARD _ , BLOCK _ , PARCEL . DEVELOPER: **Kimley** » Horn RCM Devco LLC 100 YR FLOOD ELEV EMA MAP PANEL NUMBER 47157C0435F 9/28/2007 SHEET 6 OF 7 SEPTEMBER 2023 AS SHOWN



Owner's Certificate	Surveyor's Certificate		
I,, RCM Devco LLC, the undersigned owner of the property shown, hereby adopt this plat as our plan of development. We certify that we are the owner of the said property in fee simple, duly authorized to act, and that said property is not encumbered by any taxes which have become due and payable.	unadjusted survey is 1: or greater, the individual supervision and conforms with apple.	survey and that the precision of the nat this plat has been prepared by me or under my icable State Laws, the Memphis and Shelby County conditions imposed on this development relating to	
Chance Carlisle, Owner, RCM Devco LLC	Ву	(Seal) Date	
	Tennessee Certificate No.		
	Engineer's Certificate		
Notary's Certificate	It is hereby certified that this plat is true and correct, is in conformance with the design requirements of the Memphis and Shelby County Unified Development Code and the specific conditions imposed on this development, and takes into account all applicable federal, state and local building laws and regulations.		
State of Tennessee County of Shelby			
Before me the undersigned, a Notary Public in and for the said State and County at MEMPHIS, duly commissioned and qualified, personally appeared,, with whom I am	Ву	(Seal) Date	
personally acquainted, and who upon his (her) oath acknowledged himself (herself) to be, owner of the property, the within named bargainer, and that he/she executed the foregoing instrument for the purpose therein contained. In witness whereof, I have hereunto set my hand and affixed my notarial seal at my office in, this day of	Tennessee Certificate No.		
Notary Public			
My Commission Expires	Land Use and Development Services Certificate		
		th the planned development amendment acted on , 2023, and approved by the Memphis City Council	
	ByZoning Administrator	Date	
	LUDS	Date	



SIGNATURES

OUTLINE PLAN					
MID CITY MEMPHIS PLANNED DEVELOPMENT					
	FORMER CASE NUMBERS:				
MEMPHIS, TENNESSEE OR SHELBY COUNTY, TENNESSEE					
ACREAGE: 12.529 ACRES WARD_, BLOCK_, PARC					
DEVELOPER: RCM Devco LLC		Kimley»Horn			
FEMA MAP PANEL NUMB	BER:	FEMA MAP DATE:			
47157C	0435F	9/28/2007			
SCALE:	IOWN	SHEET 7 OF 7			
	PHIS PLA NESSEE OR SH CREAGE: 12.529 A EMA MAP PANEL NUME 471570 CALE:	PHIS PLANNED DE FORM NESSEE OR SHELBY COUNTY CREAGE: 12.529 ACRES ENGINEER: KIN EMA MAP PANEL NUMBER: 47157C0435F			

I. PERMITTED USES

- A. Area 1
 - 1. Uses permitted by right in the Commercial Mixed Use 3 district, including the additional following uses which shall be allowed without a Special Use Permit and approved as a part of this Planned Development:
 - a. Hotel
 - b. Multi-family residential
 - c. Retail Sales-Oriented uses, excluding the following principal and accessory uses:
 - i. Pawnshop
 - ii. Payday loans, title loan establishments
 - iii. Vehicle parts and accessories
 - iv. Wholesale Club
 - v. Convenience store, with or without gas pumps
 - vi. Automatic one bay car wash facility
 - vii. Drive-thru facility
 - d. Retail Service-Oriented uses, excluding the following principal and accessory uses:
 - i. Animal hospital, animal shelter, kennel
 - ii. Laundromat, coin operated pickup station
 - iii. Taxidermist
 - iv. Truck stop, tractor-trailers (fueling of)
 - e. Retail Repair-Oriented uses, excluding the following principal and accessory uses:
 - i. Appliance
 - f. Parking structured or on grade
 - 2. The following additional uses are excluded:
 - a. Vehicle sales, service and repair
 - b. Self-service storage
- B. Area 2
 - Uses in Area 2 are limited by a restrictive covenant, per Instrument No. 05136735 recorded with the Shelby County Register of Deeds, which permits the following uses:
 - a. Surface parking lot
 - b. Single-family detached
 - c. Single-family attached
 - d. Office
 - e. Tennis courts with lights

II. BULK REGULATIONS

A. Area 1

- 1. The bulk regulations shall be in conformance with the Commercial Mixed Use 3 (CMU-3) district regulations, with the following exceptions:
 - a. There shall be no maximum density requirements.
 - b. Building setbacks shall be 25' feet along public street frontages except where encroachments are permitted.
 - c. The maximum building height shall be 240'.

B. Area 2

- 1. For single-family uses, the bulk regulations shall be in conformance with the Residential Urban 3 (RU-3) district regulations, with the following exceptions:
 - a. Building setbacks shall be 25' along public street frontages and 5' along private street frontages.
 - b. The maximum building height shall be 40' and two (2) stories.
- 2. For parking and office uses, the bulk regulations shall be in conformance with the Office General (OG) district regulations, with the following exceptions:
 - a. Building setbacks shall be 25' along public street frontages and 5' along private street frontages.
 - b. The minimum lot width shall be 50.'
 - c. The maximum building height shall be 40' and two (2) stories (for office uses only).

III. CIRCULATION, ACCESS AND PARKING

- A. Permit four (4) points of full movement vehicular access along Sanderlin Avenue in the general location illustrated on the Outline Plan / Final Plan.
- B. Provide internal circulation between adjacent Areas, phases, lots, and sections. Common ingress/egress easements shall be shown on the final plans.
- C. All internal drives shall be private, owned and maintained by a property owner or a property owners association.
- D. Streets shall conform to the City of Memphis standards as modified herein.
- E. Shared Parking shall be permitted for all uses as part of this PD without necessitating the approval of an Alternative Parking Plan pursuant to UDC Sec. 4.5.4.
- F. Parking garages with facades along a public street shall not be required to have ground floor office, retail, commercial, or public amenity space. However, in these instances, parking garages shall have architectural character cohesive with the overall development.

IV. LANDSCAPING

- A. A landscape plan shall be submitted as part of each final plan.
- B. All required landscaping shall be irrigated.
- C. All common open areas outside of public rights-of-way including plazas, private/shared streets, and promenades shall be maintained by the Developer or a Private Property Owners Association.

- D. A Property Owners Association shall be established at the time of recording of any final plan. Any buffer areas, retention basins, landscape areas open areas, street medians, entrance signs, and any other common elements proposed to be dedicated to the Property Owners Association in that phase shall be deeded over to the Property Owners Association with the recording of the final plan of that respective phase. A copy of the finalized incorporation papers and any deeds transferring common elements to the Property Owners Association shall be submitted to the City of Memphis for inclusion in the file.
- E. The minimum proposed Street Tree size shall be 2.5" caliper, measured at 4.5' above finished grade.
- F. All required landscaping shall be located on the property such that it shall not interfere with any utility easement.
- G. All construction improvements within the development shall be compliant with erosion and sediment control guidelines and ordinances of the City of Memphis and the State of Tennessee.
- H. All Service Areas shall be properly screened from view with materials that complement the architectural character of the development.
- I. Brick columns, as prescribed by Unified Development Code (UDC) Item 4.6.5J(3)(b) shall not be required along fencing within buffer areas.

V. DRAINAGE

- A. The stormwater drainage system shall be designed and constructed to the drainage design standards of the City of Memphis stormwater management program.
- B. A Storm Water Pollution Prevention Plan (SWPPP) will be filed with the state authorities prior to commencement of construction.
- C. Grading, drainage, and engineering construction plans shall be approved by the City Engineer.
- D. Drainage data for assessment of on-site detention requirements shall be submitted to the City Engineer.

VI. SANITY SEWER

- A. A Master Sanitary Sewer Concept Plan shall be submitted t at the time a Phase One final plan is submitted for review and approval. The City of Memphis will provide sanitary sewer service.
- B. Sizes of sanitary sewer lines internal to the subject property shall be determined at the time a final plan is submitted to the City Engineer.
- C. Sanitary Sewer Plans shall be submitted to the Tennessee Department of Environmental Conservation (TDEC) for written approval.

VII. WATER SERVICE / UTILITIES

- A. A Master Water Service Concept Plan shall be submitted at the time Phase One Preliminary Plan is submitted for review and approval. The City of Memphis will provide public potable water service.
- B. Public water improvements shall be provided by the Developer under contract in accordance with the subdivision regulations and specifications of the city of Memphis and the State of Tennessee.
- C. Water service lines shall be installed with tracing wire at the top.

D. All utilities and services are to be installed underground, with the exception of threephase electric.

VIII. SIGNS

- A. Signage shall be in conformance with regulations established for Mixed Use Districts as defined in UDC Section 4.9.7D.
- B. Location and design of signs shall be shown on the final plan(s).

IX. DEVELOPMENT PHASING

- A. An Overall Anticipated Phasing Plan for Mid-City Memphis Outline Plan shall be submitted to the City of Memphis at the time a final plan is submitted.
- B. Temporary parking lots may be constructed and utilized during the phased construction of Mid-City Memphis.

X. ARCHITECTURAL GUIDELINES

- A. All buildings, regardless of the architectural style, will adhere to the basic principles of proper scale, street transparency, massing, and proportion. Individual architectural elements and facades will be varied in their design with a range of architectural styles and materials appropriate to an urban mixed-use district. High quality and durable exterior materials will be used such as brick, stone, stucco, metal, fiber cement panels, glass, cast stone, wood accents, and precast depending on the individual building style and character.
- B. Architectural elevations and materials will be subject to administrative review and approval by the Division of Planning and Development (DPD).
- C. EIFS may be used as an exterior finish up to an average of twenty-five percent (25%) per building.

XI. SITE PLAN REVIEW PROCESS

- A. A Final Plan shall be filed within five (5) years of the approval of the general plan. The Land Use Control Board may grant extensions at the request of the applicant.
- B. Any Final Plan is subject to the administrative approval of DPD and shall include the following:
 - 1. The Outline Plan Conditions
 - 2. The location and dimensions, including height of all buildings or buildable areas, pedestrian and utility easements, service drives, parking areas, trash receptacles, loading facilities, and required landscaping and screening areas.
 - 3. The location and ownership, whether public or private, of any easement.
 - 4. A landscape plan.
 - 5. Building elevations with exterior finishes, including signage.
- C. Minor Deviations from this Outline Plan may be administratively approved by the Planning Director pursuant to UDC Para. 9.6.11D(3).



CHARLES STEVEN T LIVING TRUST	KELLER JODI R & JARROD S	SANTIAGO TERESA
597 LEXINGTON CLUB CT ##203	821 HARBOR ISLE CIR W	497 W RACQUET CLUB PL #
MEMPHIS TN 38117	MEMPHIS TN 38103	MEMPHIS TN 38117
CAFFREY MARGARET M AND RONDA CAMPBELL 464 MEADOWCREST CIR # MEMPHIS TN 38117	5169 N RACQUET CLUB PL #	497 E RACQUET CLUB PL #
HENDERSON BRIAN AND BRANDON HENDERSON 466 JACK KRAMER DR # MEMPHIS TN 38117	BRANDON RAY & DANA 481 W RACQUET CLUB PL # MEMPHIS TN 38117	
SLAPPEY GORDON B JR & GLADYS O 469 W RACQUET CLUB PL # MEMPHIS TN 38117	5191 N RACQUET CLUB PL #	
WALTON REDELL & CATHY	IGNAO CYNTHIA O & DANILO V	GRISSOM SANDRA F (TR)
468 JACK KRAMER DR #	485 W RACQUET CLUB PL #	5237 LEXINGTON PARK CIR N
MEMPHIS TN 38117	MEMPHIS TN 38117	MEMPHIS TN 38120
WILSON STEVEN G & KATHLEEN M STEWART 465 W RACQUET CLUB PL # MEMPHIS TN 38117		
STRASBERG LOUIS J LIVING TRUST	BELLOTT DOROTHY J W REVOCABLE TRUST	HU ZHILLIANG & WEI LIU
477 W RACQUET CLUB PL #	489 E RACQUET CLUB PL #	5233 LEXINGTON RD #
MEMPHIS TN 38117	MEMPHIS TN 38117	MEMPHIS TN 38120
GOLDBERG JEFFREY A & LORI K	DOOLEY PAUL J	GAUTHREAUX SUE C REVOCABLE TRUST
471 E RACQUET CLUB PL #	5130 SANDERLIN AVE #	5241 LEXINGTON RD #
MEMPHIS TN 38117	MEMPHIS TN 38117	MEMPHIS TN 38120
GRACE BRENDA P	COLES DONNA G	WILLIAMS BRADLEY & BRADFORD
1400 GROVE MEADOW CIR	PO BOX 770307 #	450 COLONIAL RD #
GERMANTOWN TN 38138	MEMPHIS TN 38177	MEMPHIS TN 38117
HOWELL JULIA E	FISHMAN RANDALL J & JACQUELYN P	HECKLE H MANEY JR
475 E RACQUET CLUB PL #	95 NORWAL RD #	5140 WHEELIS DR #
MEMPHIS TN 38117	MEMPHIS TN 38117	MEMPHIS TN 38117

	WADDELL DAVID S 5188 WHEELIS DR # MEMPHIS TN 38117	COATS PROPERTIES LLC 204 HONEY CREEK RD BOONEVILLE MS 38829
FRANKLIN HOMES INC	HATFIELD JACK & LINDA	COUCH GLORIA M (98%) AND BRIAN K HARWELL
3800 NEW GETWELL RD #	591 LEXINGTON CLUB CT ## 204	5161 N RACQUET CLUB PL #
MEMPHIS TN 38118	MEMPHIS TN 38117	MEMPHIS TN 38117
FRANKLIN HOMES INC	CHRISTIAN GEORGE M	RADIN ELAINE D LIVING TRUST
3800 NEW GETWELL RD #	455 GREEN ACRES RD #	5173 N RACQUET CLUB PL #
MEMPHIS TN 38118	MEMPHIS TN 38117	MEMPHIS TN 38117
OATES SHERRYL AND CHARLES OATES LIVING 546 THORN RIDGE CV # MEMPHIS TN 38117	PO BOX 771496 #	PETTY J L FAMILY TRUST 710 OAKLEAF OFFICE LN MEMPHIS TN 38117
	MITCHELL CHERYL 464 JACK KRAMER DR # MEMPHIS TN 38117	
ELLIOTT JUDY T AND RUSSELL T RABINOWITZ 5204 LEXINGTON CLUB CV #303 MEMPHIS TN 38117	BRACHA PARTNERSHIP 331 S YATES RD # MEMPHIS TN 38120	
WILSON SHEILA Z	GOOD CHERYL A LIVING TRUST	HERRING SUSANNAH J
219 N ROSE #	473 W RACQUET CLUB PL #	476 W RACQUET CLUB PL #
MEMPHIS TN 38117	MEMPHIS TN 38117	MEMPHIS TN 38117
ROSS LINDA M TRUST	ALSUP MARY K	READ ROBERT & TUCKER T
2303 RIDGELAND ST #	472 JACK KRAMER DR #	5171 N RACQUET CLUB PL #
MEMPHIS TN 38119	MEMPHIS TN 38117	MEMPHIS TN 38117
CG AND T LLC	DUNAVANT ENTERPRISES INC	SIBCO PARTNERSHIP
721 W BROOKHAVEN CIR #	5101 WHEELIS DR #	331 S YATES RD #
MEMPHIS TN 38117	MEMPHIS TN 38117	MEMPHIS TN 38120
DUNAVANT ENTERPRISES INC	LIU ANLIN & LU WANG	EASLEY WILLIAM C & HELEN G
3797 NEW GETWELL RD #	474 JACK KRAMER DR #	482 JACK KRAMER DR #
MEMPHIS TN 38118	MEMPHIS TN 38117	MEMPHIS TN 38117

FISCHER KELLY T KING AUBREY & CAROL WHITE DARLENE H 478 W RACQUET CLUB PL # 480 E RACQUET CL PL # 494 E RACQUET CLUB PL # MEMPHIS TN 38117 MEMPHIS TN 38117 MEMPHIS TN 38117 KAVANAUGH HOLLY HERRING SUSANNAH REYNOLDS BILLY W & RUTHELL M 484 JACK KRAMER DR # 421 AVOCA AVE # 500 S WHITE STATION RD # MEMPHIS TN 38117 NASHVILLE TN 37203 MEMPHIS TN 38117 WANG JING & PO SEN HUANG THORNTON MELINDA P SEALE JEFFREY S 5124 SANDERLIN AVE # 489 W RACQUET CLUB PL # 496 E RACQUET CLUB PL # MEMPHIS TN 38117 MEMPHIS TN 38117 MEMPHIS TN 38117 JOHNSTON STEPHEN E & GINA A DEHART VIRGINIA J ROBISON EVAN M AND LESLIE ROBISON (RS) P O BOX 772007 # 5126 SANDERLIN AVE # 498 E RACQUET CLUB PL # MEMPHIS TN 38177 MEMPHIS TN 38117 MEMPHIS TN 38117 BLUE STAR RANCH LLC BLUE STAR RANCH LLC CRONE PATRICIA H REVOCABLE LIVING TRUST 806 SWEETBRIER RD # 806 SWEETBRIER RD # 5230 HEDGEWYCK CT # MEMPHIS TN 38120 MEMPHIS TN 38120 MEMPHIS TN 38117 LAURAIN GERALD W BLUE STAR RANCH LLC WALLER ROBERT R REVOCABLE TRUST 486 JACK KRAMER DR # 806 SWEETBRIER RD # 5201 LEXINGTON CLUB CV #401 MEMPHIS TN 38117 MEMPHIS TN 38120 MEMPHIS TN 38117 SAMUELS BARBARA F REVOCABLE LIVING TRUST GREGORY PHYLLIS S GATTAS GEORGE A & MARY Y 10035 MOOSE RD # 505 W RACQUET CLUB PL # 5240 HEDGEWYCK CT # MILLINGTON TN 38053 MEMPHIS TN 38117 MEMPHIS TN 38117 JERK2 LLC NEWKIRK MADELEINE S REVOCABLE TRUST KING MALCOLM J 491 E RACQUET CLUB PL # 487 E RACQUET CLUB PL #101 5231 HEDGEWYCK CT # MEMPHIS TN 38117 MEMPHIS TN 38117 MEMPHIS TN 38117 PICKLE CONNIE L NASDAHL CLIFFORD S FOLK GLORIA F REVOCABLE TRUST 485 E RACQUET CLUB PL # 493 E RACQUET CLUB PL # 5239 HEDGEWYCK CT # MEMPHIS TN 38117 MEMPHIS TN 38117 MEMPHIS TN 38117

INFINITY REAL ESTATE LLC OSTNER MAX B JR
6005 PARK AVE # 891 DRAKE MANOR CV
MEMPHIS TN 38119 MEMPHIS TN 38117

HAN ZHONGJI AND ALEXIN LI 5230 LEXINGTON PARK CIR N MEMPHIS TN 38120

BOWEN ROBERT K & SANDRA C CONTEMPORARY HOMES INC FRANKLIN HOMES INC 109 E MAIN ST # 4990 POPLAR AVE # 3800 NEW GETWELL RD # SEARSPORT ME 4974 MEMPHIS TN 38117 MEMPHIS TN 38118 CRUZ DINIA C LIVING TRUST LEXINGTON PARK ASSOCIATION INC STAFFORD MARGARET H 5229 LEXINGTON PARK CIR N 5225 GLYNBOURNE PL # 5221 KIRKSIDE CV # MEMPHIS TN 38120 MEMPHIS TN 38117 MEMPHIS TN 38117 VICZOREK ROBERT E AZALEA TERRACE PARTNERS LTD SCOTT SUSAN L 5231 GLYNBOURNE PL # 5229 N LEXINGTON PARK CIR # 665 OAKLEAF OFFICE LN # MEMPHIS TN 38120 MEMPHIS TN 38117 MEMPHIS TN 38117 KIRKLAND JOSEPH T III 539 LEXINGTON PARK CIR E MCDOWELL RHONDA G SNOW STEVEN M 5237 GLYNBOURNE PL # 4670 SUMMER AVE # MEMPHIS TN 38120 MEMPHIS TN 38117 MEMPHIS TN 38122 SWANCO HOLDINGS LLC I FXINGTON PARK ASSOCING PRASAD M N RAMA & SUDHA R PO BOX 17962 # 5229 LEXINGTON PARK CIR N PO BOX 772479 # MEMPHIS TN 38120 MEMPHIS TN 38177 MEMPHIS TN 38187 CHENG DONGMEL & JUNMIN PENG SNOW STEVEN M ORION FEDERAL CREDIT UNION 4670 SUMMER AVE # 545 LEXINGTON PARK CIR E 400 MONROE AVE # MEMPHIS TN 38120 MEMPHIS TN 38122 MEMPHIS TN 38103 KISH SARKIS V JR SALTZ DAVID E OEGEL FAMILY L P 580 S WHITE STATION RD # 5179 WHEELIS DR # 4091 VISCOUNT AVE # MEMPHIS TN 38117 MEMPHIS TN 38117 MEMPHIS TN 38118 KML ENTERPRISES LLC WHITE STATION BAPTIST CHURCH INC MULLIS ANN M REVOCABLE TRUST P O BOX 770179 # 5302 S ANGELA RD # 621 S WHITE STATION RD # MEMPHIS TN 38120 MEMPHIS TN 38117 MEMPHIS TN 38177 LAWRENCE AND OLIVER HOLDINGS LLC RUDNER HENRY G III TRUST ROGERS ROBERT M & CAROLYN T 6240 POPLAR AVE # 5178 WHEELIS DR #

WADDELL DAVID S 5188 WHEELIS DR # MEMPHIS TN 38117

MEMPHIS TN 38117

TALLAHABLUFF II LLC 116 COLONY WAY BRANDON MS 39047

MEMPHIS TN 38119

PO BOX 671 # DYERSBURG TN 38025

MERCER LUTHER T AND CRYSTAL EPPS (RS) 597 LEXINGTON CLUB CT ##303 MEMPHIS TN 38117

VASIREDDY SAILENDRA 3035 INSPIRATION DR # GERMANTOWN TN 38138	PLAZA REALTY PO BOX 241750 # MEMPHIS TN 38124	UNIVERSITY OF TENNESSEE 301 ANDY HOLT TOWER # KNOXVILLE TN 37996
DAVIDSON ORIN L III & MARY G	UNIVERSITY OF TENNESSEE	MCLVOR MICHAEL J LIVING TRUST AND
5194 LEXINGTON CLUB CV ## 304	301 ANDY HOLT TOWER #	486 S WHITE STATION RD #
MEMPHIS TN 38117	KNOXVILLE TN 37996	MEMPHIS TN 38117
NOELL ELIZABETH L TRUST	UNIVERSITY OF TENNESSEE	0'LEARY PATRICK H
PO BOX 240176 #	301 ANDY HOLT TOWER #	1779 KIRBY PKWY #1 BOX 368
MEMPHIS TN 38124	KNOXVILLE TN 37996	GERMANTOWN TN 38138
COUCH DAVID	UPSHAW STEPHANIE & WALKER	LAZAROV RONALD J & DEBBIE B
9950 CENTER HILL RD #	4279 BELLE MEADE CV #	597 LEXINGTON CLUB CT #201
COLLIERVILLE TN 38017	MEMPHIS TN 38117	MEMPHIS TN 38117
MOORE MILES	ECONOMIDES NICHOLAS & LINDA	HARDAWAY ANFERNEE D AND FAE A HARDAWAY
725 W BROOKHAVEN CIR #	4850 PARKSIDE AVE	PO BOX 271965
MEMPHIS TN 38117	MEMPHIS TN 38117	HOUSTON TX 77277
728 BROOKHAVEN PARTNERS PO BOX 771076 # MEMPHIS TN 38177	PLAZA REALTY PO BOX 241750 # MEMPHIS TN 38124	LIGHTMAN MICHAEL A & JOAN B 5100 POPLAR AVE #2602 MEMPHIS TN 38137
PEREZ DENNIS J & SONYA M 6505 BIRCH MILL RD # BARTLETT TN 38135	PLAZA REALTY PO BOX 241750 # MEMPHIS TN 38124	LIGHTMAN MICHAEL A AND JOAN B LIGHTMAN 5100 POPLAR AVE #2602 MEMPHIS TN 38137
TAYLORWOOD LLC	UNIVERSITY OF TENNESSEE	MARKS LAURA B
5160 SANDERLIN AVE #7	301 ANDY HOLT TOWER #	591 LEXINGTON CLUB CT #403
MEMPHIS TN 38117	KNOXVILLE TN 37996	MEMPHIS TN 38117
TAYLORWOOD LLC	UNIVERSITY OF TENNESSEE	WEINBERG VAN S & CAROLYN H
5160 SANDERLIN AVE #7	301 ANDY HOLT TOWER #	591 LEXINGTON CLUB CT #404
MEMPHIS TN 38117	KNOXVILLE TN 37996	MEMPHIS TN 38117
UNIVERSITY OF TENNESSEE	UNIVERSITY OF TENNESSEE	HAGERMAN CATHERINE S
301 ANDY HOLT TOWER #	301 ANDY HOLT TOWER #	591 LEXINGTON CLUB CT #301
KNOXVILLE TN 37996	KNOXVILLE TN 37996	MEMPHIS TN 38117

SHAINBERG BARBARA H LIVING TRUST	KNOTTS HENRY J	WHITE STATION BUILDING LLC
591 LEXINGTON CLUB CT #302	5204 LEXINGTON CLUB CV #302	2328 10TH AVE N #401
MEMPHIS TN 38119	MEMPHIS TN 38117	LAKE WORTH FL 33461
BAER LARISA 591 LEXINGTON CLUB CT #303 MEMPHIS TN 38117		HOUSTON JANE M FAMILY TRUST 5201 LEXINGTON CLUB CV #301 MEMPHIS TN 38117
RYLEE KAY B REVOCABLE TRUST	PACE CYNTHIA L REVOCABLE LIVING TRUST	GLASS MARYLON R RESIDENE TRUST II
591 LEXINGTON CLUB CT #304	5204 LEXINGTON CLUB CV #204	5201 LEXINGTON CLUB CV #302
MEMPHIS TN 38117	MEMPHIS TN 38117	MEMPHIS TN 38117
PELTS JEFFREY D 591 LEXINGTON CLUB CT #201 MEMPHIS TN 38117	ZACHARY FRANCES M 5204 LEXINGTON CLUB CV #203 MEMPHIS TN 38117	
ROTH JEFF H LIVING TRUST	HORN ANN W	SALKY SAMUEL & ELLEN Y
591 LEXINGTON CLUB CT #202	5204 LEXINGTON CLUB DR #202	5201 LEXINGTON CLUB CV #202
MEMPHIS TN 38117	MEMPHIS TN 38117	MEMPHIS TN 38117
CLAYCOURT VILLAGE HOMEOWNERS ASSOC INC 6263 POPLAR AVE #440 MEMPHIS TN 38119		LAZAROV JOYCE B LIVING TRUST 597 LEXINGTON CLUB CT #401 MEMPHIS TN 38117
BARTUSCH JEFF	HENRY ELIZABETH	FINE RICHARD E & MELANIE
5204 LEXINGTON CLUB CV #403	12 BEEKMAN PL #2C	597 LEXINGTON CLUB CT #403
MEMPHIS TN 38117	NEW YORK NY 10022	MEMPHIS TN 38117
RASSI PATRICK	LAZAROV ROSELLE J REVOCABLE TRUST	CHAN SHIRLEY S
5204 LEXINGTON CLUB CV #402	5194 LEXINGTON CLUB CV #404	597 LEXINGTON CLUB CT #301
MEMPHIS TN 38117	MEMPHIS TN 38117	MEMPHIS TN 38117
MCFALL KATHERINE A	GARDEN PLAZA HOTEL CO III	GAMBRELL CYNTHIA S
5204 LEXINGTON CLUB CT #401	1661 AARON BRENNER DR #200	597 LEXINGTON CLUB CT #302
MEMPHIS TN 38117	MEMPHIS TN 38120	MEMPHIS TN 38117
RIFFE DARRELL AND COURTNEY LIVING TRUST	SANDERLIN CENTRE PARTNERS (PSO)	SCHWARTZ SUSAN K LIVING TRUST (2/3) AND
5204 LEXINGTON CLUB CV #4304	5100 POPLAR #2602	597 LEXINGTON CLUB CT #304
MEMPHIS TN 38117	MEMPHIS TN 38137	MEMPHIS TN 38117

RCM DEVCO LLC 119 S MAIN ST #800 MEMPHIS TN 38103

MARGER PARTNERSHIP 5170 SANDERLIN AVE #205 MEMPHIS TN 38117

FOGELMAN AVRON B LIFETIME TRUST AND SANDERLIN PROPERTIES LLC 5194 LEXINGTON CLUB CV #401 5160 SANDERLIN AVE #4 MEMPHIS TN 38117

MEMPHIS TN 38117

SILVA ANTHONY JR 5194 LEXINGTON CLUB CV #303 5160 SANDERLIN AVE #1 MEMPHIS TN 38117

SMITH GWIN S & CHRISTINE R MEMPHIS TN 38117

MCKNIGHT WILLIAM D & LAURA E 5194 LEXINGTON CLUB CV #302 5160 SANDERLIN AVE #1 MEMPHIS TN 38117

SMITH GWIN S & CHRISTINE R MEMPHIS TN 38117

CANNON R HOWARD 5194 LEXINGTON CLUB CV #301 5160 SANDERLIN AVE #1 MEMPHIS TN 38117

SMITH GWIN S & CHRISTINE R MEMPHIS TN 38117

WIENER EDWARD J & ROCHELLE G CLARK TOWER OWNER LLC 5194 LEXINGTON CLUB CV #203 MEMPHIS TN 38117

5350 POPLAR AVE #205 MEMPHIS TN 38119

KRYPEL ROBERT S & CATHERINE L 5194 LEXINGTON CLUB CV #202 MEMPHIS TN 38117

BRIGHT GLADE PROPCO LLC 201 JORDAN RD FRANKLIN TN 37067

ROSENBERG GARY 5194 LEXINGTON CLUB CV #201 510 S MENDENHALL #100 MEMPHIS TN 38117

LEXINGTON CONDOMINIUM OWNERS ASSOCIATION MEMPHIS TN 38117

PELTS LINDA 5204 LEXINGTON CLUB CV #404 MEMPHIS TN 38117

RCM DEVCO LLC 119 S MAIN ST #800 MEMPHIS TN 38103

WHEELIS INVESTORS LLC 5100 WHEELIS DR #206 MEMPHIS TN 38117

RCM DEVCO LLC 1 DR ML KING JR AVE #130 MEMPHIS TN 38103



Shelby County Tennessee

Shelandra Y Ford

Shelby County Register

As evidenced by the instrument number shown below, this document has been recorded as a permanent record in the archives of the Office of the Shelby County Register.



20145536

12/31/2020 - 08:53:51 AM

4 PGS	
CHRISTINAM 2148409 - 20145536	
VALUE	0.00
MORTGAGE TAX	0.00
TRANSFER TAX	0.00
RECORDING FEE	20.00
DP FEE	2.00
REGISTER'S FEE	0.00
TOTAL AMOUNT	22.00

SHELANDRA Y FORD

REGISTER OF DEEDS SHELBY COUNTY TENNESSEE

THIS INSTRUMENT PREPARED BY:

T. Gaillard Uhlhorn
Bass, Berry & Sims PLC
100 Peabody Place, Suite 1300
Memphis, TN 38103-3672
Telephone (901) 543-5900

QUITCLAIM DEED

Address New Owner:	Send Tax Bills To:	Map/Parcel Number(s):
RCM Devco LLC 119 South Main Street, Suite 800 Memphis, TN 38103	RCM Devco LLC 119 South Main Street, Suite 800 Memphis, TN 38103	Part of 056-33-00233 and 056-033-00239

FOR AND IN CONSIDERATION OF the sum of TEN AND NO/100 DOLLARS (\$10.00) cash in hand paid and other good and valuable consideration, the receipt and sufficiency of which are hereby acknowledged, THE TENNIS CLUB OF MEMPHIS, LLC, a Tennessee limited liability company (the "Grantor"), hereby quitclaims and conveys to RCM DEVCO LLC, a Tennessee limited liability company (the "Grantee"), all of Grantor's right, title and interest in and to certain real property in Shelby County, Tennessee, more particularly described as follows:

See attached Exhibit A

Being a portion of the same property conveyed to Grantor by Warranty Deed of record at Instrument No. 08116651 in the Register's Office for Shelby County, Tennessee.

This is unimproved property known as 5111 Sanderlin Avenue, Memphis, Tennessee.

IN WITNESS WHEREOF, the undersigned Grantor has executed this instrument or has caused the same to be executed this 30th day of December, 2020.

[Signature page follows.]

THE TENNIS CLUB OF MEMPHIS, LLC, a Tennessee limited liability company

Name: T. Gaillard Uhlhorn, V

Title: Authorized Person

STATE OF TENNESSEE)

COUNTY OF SHELBY)

Personally appeared before me, the undersigned, a Notary Public of the State and County aforesaid, personally appeared T. Gaillard Uhlhorn, V, with whom I am personally acquainted (or proved to me on the basis of satisfactory evidence), and who, upon oath, acknowledged himself to be the Authorized Person of The Tennis Club of Memphis, LLC, the within bargainor, a Tennessee limited liability company, and that he as such Authorized Person executed the foregoing instrument for the purpose therein contained, by signing the name of the company by himself as its President.

WITNESS my hand, at office, this 22nd day of December, 2020.

Notary Public

My Commission Expires:

1/30/2021

PUBLIC PU

STATE OF Tennessee)
COUNTY OF Shellen)

The actual consideration for this transfer is \$0,000

Affiant

Sworn to and subscribed before me this 25 day of December, 2020.

My Commission Expires:

PUBLIC My Comm Exp. November 21, 2021

Exhibit A

Legal Description

BEING A DESCRIPTION OF PART OF THE TENNIS CLUB OF MEMPHIS, LLC PROPERTY AS RECORDED IN INSTRUMENT 08116651 AT THE SHELBY COUNTY REGISTER'S OFFICE, LOCATED IN MEMPHIS, SHELBY COUNTY, TENNESSEE AND BEING MORE PARTICULARLY DESCRIBED AS FOLLOWS:

BEGINNING AT A POINT (N 308399.94 - E 805539.29) ON THE SOUTH LINE OF SANDERLIN AVENUE (RIGHT-OF-WAY VARIES), SAID POINT BEING N88°05' 57" W A DISTANCE OF 425.37 FEET FROM THE INTERSECTION OF THE SOUTH LINE OF SAID SANDERLIN ROAD WITH THE WEST LINE OF WHITE STATION ROAD (80.00 FOOT RIGHT-OF-WAY), SAID POINT BEING THE NORTHWEST CORNER OF THE PROPERTY SHOWN ON THE FINAL PLAT FOR THE LEXINGTON II SUBDIVISION AS RECORDED IN PLAT BOOK 221, PAGE 23; THENCE S01°51' 27" W ALONG THE WEST LINE OF THE SAID LEXINGTON II SUBDIVISION A DISTANCE OF 510.00 FEET TO A POINT; THENCE N88°22' 56" W A DISTANCE OF 37.00 FEET TO A POINT; THENCE S01°51' 27" W AND CONTINUING ALONG THE WEST LINE OF THE SAID LEXINGTON II SUBDIVISION A DISTANCE OF 136.57 FEET TO A POINT ON THE NORTH LINE OF LOT 11 OF THE GORDON-MEDARIS SUBDIVISION AS RECORDED IN PLAT BOOK 13. PAGE 24: THENCE N88°22' 56" W ALONG THE NORTH LINE OF LOTS 11-8 OF THE SAID GORDON-MEDARIS SUBDIVISION A DISTANCE OF 336.73 FEET TO THE NORTHEAST CORNER OF LOT 7 OF THE SAID GORDON-MEDARIS SUBDIVISION; THENCE S01°37' 04" W ALONG THE EAST LINE OF SAID LOT 7 A DISTANCE OF 43.09 FEET TO A POINT; THENCE S87°43' 20" W ACROSS SAID LOT 7 A DISTANCE OF 94.31 FEET TO A POINT ON THE WEST LINE OF SAID LOT 7; THENCE N03°42' 09" E ALONG THE WEST LINE OF SAID LOT 7 A DISTANCE OF 49.54 FEET TO A FOUND PIPE AT THE NORTHWEST CORNER OF SAID LOT 7, SAID POINT ALSO BEING THE NORTHEAST CORNER OF LOT 3 OF THE CLARK TOWER SUBDIVISION AS RECORDED IN PLAT BOOK 38, PAGE 28; THENCE N86°54°22" W ALONG THE NORTH LINE OF SAID LOT 3 A DISTANCE OF 130.55 FEET TO THE SOUTHEAST CORNER OF THE SANDERLIN CENTRE CO. PROPERTY AS RECORDED IN INSTRUMENT 11108116; THENCE N05°07' 00" E ALONG THE EAST LINE OF THE SAID SANDERLIN CENTRE CO. PROPERTY A DISTANCE OF 317.83 FEET TO AN ANGLE POINT: THENCE N41°44' 38" W AND CONTINUING ALONG THE EAST LINE OF THE SAID SANDERLIN CENTRE CO. PROPERTY A DISTANCE OF 137.33 FEET TO AN ANGLE POINT; THENCE N01°55' 21" E AND CONTINUING ALONG THE EAST LINE OF THE SAID SANDERLIN CENTRE CO. PROPERTY A DISTANCE OF 247.14 FEET TO A FOUND CROWS FOOT AT THE NORTHEAST CORNER OF THE SAID SANDERLIN CENTRE CO. PROPERTY, SAID POINT ALSO LIES ON THE SOUTH RIGHT-OF-WAY LINE OF SAID SANDERLIN AVENUE: THENCE S88°05'10" E ALONG THE SOUTH LINE OF SAID SANDERLIN AVENUE A DISTANCE OF 159.24 FEET TO A POINT OF CURVATURE; THENCE CONTINUING ALONG THE SOUTH RIGHT-OF-WAY LINE OF SAID SANDERLIN AVENUE FOLLOWING A CURVE TO THE RIGHT HAVING A RADIUS OF 325.00 FEET, AN ARC LENGTH OF 107.55 FEET (CHORD S78°36' 20" E - 107.06 FEET) TO A NON-TANGENT POINT: THENCE S88°05' 57" E AND CONTINUING ALONG THE SOUTH RIGHT-OF-WAY LINE OF SAID SANDERLIN AVENUE A DISTANCE OF 408.06 FEET TO THE POINT OF BEGINNING AND CONTAINING 407,276 SQUARE FEET, OR 9,350 ACRES.

BEING A PORTION OF THE SAME PROPERTY CONVEYED TO THE TENNIS CLUB OF MEMPHIS, LLC BY WARRANTY DEED OF RECORD AT INSTRUMENT NO. 08116651, LESS AND EXCEPT THAT PORTION SOLD IN SPECIAL WARRANTY DEED OF RECORD AT INSTRUMENT NO. 20074988.

29437367.2



Shelby County Tennessee

Shelandra Y Ford

Shelby County Register

As evidenced by the instrument number shown below, this document has been recorded as a permanent record in the archives of the Office of the Shelby County Register.

21032620

03/23/2021 - 09:04:30) AM
6 PGS	
TAMMY 2192504-21032620	
VALUE	2300000.00
MORTGAGE TAX	0.00
TRANSFER TAX	8510.00
RECORDING FEE	30.00
DP FEE	2.00
REGISTER'S FEE	1.00
EFILE FEE	2.00
TOTAL AMOUNT	8545.00

SHELANDRA Y FORD

REGISTER OF DEEDS SHELBY COUNTY TENNESSEE

THIS INSTRUMENT PREPARED BY:

Butler Snow LLP 6075 Poplar Avenue, Suite 500 Memphis, TN 38119

SPECIAL WARRANTY DEED

Address of New Owner:	Send Tax Bills To:	Map/Parcel Numbers:
RCM Devco LLC 1 Dr. ML King Jr. Avenue, Suite 130 Memphis, TN 38103	101,1 20110 == 0	Part of 056-33-00233

FOR AND IN CONSIDERATION OF the sum of TEN AND NO/100 DOLLARS (\$10.00) cash in hand paid and other good and valuable consideration, the receipt and sufficiency of which are hereby acknowledged, THE LEXINGTON PARTNERS, LLC, a Tennessee limited liability company (the "Grantor"), has bargained and sold, and hereby transfers and conveys, to RCM DEVCO LLC, a Tennessee limited liability company (the "Grantee"), certain real property in Shelby County, Tennessee, more particularly described on Exhibit A attached hereto and incorporated herein by reference.

TO HAVE AND TO HOLD said property, together with the appurtenances, hereditaments, estate, title and interest thereto belonging, to Grantee, forever.

This is unimproved property known as part of 5111 Sanderlin Avenue, Memphis, Tennessee.

Said property is conveyed subject to those matters more particularly described on <u>Exhibit</u> B attached hereto and incorporated herein by reference.

Grantor covenants and binds itself and its successors to warrant specially and defend to Grantee forever the title to said property against the lawful claims of all persons claiming by, through or under Grantor (excluding claims arising out of the matters set forth on Exhibit B), but not further or otherwise.

[Signature Page Follows]

IN WITNESS WHEREOF, the undersigned Grantor has executed this instrument or has caused same to be executed as of the day of March, 2021.

GRANTOR:

THE LEXINGTON PARTNERS, LLC, a Tennessee limited liability company

Name: George W. Bryan, Sr.

Title: Chief Manager

STATE OF COUNTY OF SUNCES

My Commission Expir

Personally appeared before me, the undersigned, a Notary Public having authority within the State and County aforesaid, George W. Bryan, Sr., with whom I am personally acquainted (or proved to me on the basis of satisfactory evidence), and who acknowledged that such person executed the within instrument for the purposes therein contained, and who further acknowledged that such person is the Chief Manager of the maker or a constituent of the maker and is authorized by the maker or by its constituent, the constituent being authorized by the maker, to execute this instrument on behalf of the maker.

WITNESS MY HAND, at office, this [7] day of March, 2021.

Notary Public (

CHERYL B. HICKS

ommission Expires. May 28, 2021

STATE OF TENNESSEE COUNTY OF SHELBY

I, or we, hereby swear or affirm that to the best of affiant's knowledge, information, and belief, the actual consideration for this transfer or value of the property transferred, whichever is greater, is \$2,300,000.00, which amount is equal to or greater than the amount which the property transferred would command at a fair and voluntary sale.

Affiant

Sworn to and subscribed before me this 14 day of March, 2021.

Notary Public

My Commission Expires:



EXHIBIT A

Lot 1, Final Plat, Lexington II Subdivision, as shown on Plat of record in Plat Book 286, Page 16, in the Register's Office of Shelby County, Tennessee, to which Plat reference is hereby made for a more particular description of said property.

BEING THE SAME property conveyed to Grantor by deed of record at Instrument No. 20074988 in the Register's Office for Shelby County, Tennessee.

EXHIBIT B

- 1. City of Memphis and Shelby County taxes for the year 2021, not yet liens, not yet due and payable.
- 2. Subdivision restrictions, building lines and easements of record in Plat Book 1, Page 117, in the Register's Office of Shelby County, Tennessee (the "Register's Office") and Plat Book 286, Page 16, in the Register's Office and shown by survey made by The Reaves Firm Incorporated, dated February 8, 2021 as Job No. 19-0010-1 (the "Survey").
- 3. Easement of record at Instrument No. 05136740, in the Register's Office and shown on the Survey.
- 4. Restrictive Covenant of record at Instrument No. 05136735, in the Register's Office and shown on the Survey.

Certificate of Authenticity

I, Rena Lu, do hereby make oath that I am the custodian of the electronic version of the attached document tendered for registration herewith and that this is a true and correct copy of the original document executed and authenticated according to law.

State of Tennessee


County of Shelby

Personally appeared before me, a notary public for this county and state, Rena Lu who acknowledges that this certification of an electronic document is true and correct, and whose signature I have witnessed.

Parnele Coxo
Signature

Rena Lu

MY COMMISSION EXPIRES: 3-19-2024





Shelby County Tennessee

Willie F. Brooks Jr

Shelby County Register

As evidenced by the instrument number shown below, this document has been recorded as a permanent record in the archives of the Office of the Shelby County Register.



22124498

11/14/2022 - 12:42:54 PM

5 PGS	_
BRANDON 2514331 - 22124498	
VALUE	800000.00
MORTGAGE TAX	0.00
TRANSFER TAX	2960.00
RECORDING FEE	25.00
DP FEE	2.00
REGISTER'S FEE	1.00
TOTAL AMOUNT	2988.00

WILLIE F. BROOKS JR REGISTER OF DEEDS SHELBY COUNTY TENNESSEE

THIS INSTRUMENT PREPARED BY AND RETURN TO:

Geoffrey Morris Butler Snow LLP 6075 Poplar Avenue, Suite 500 Memphis, TN 38119

SPECIAL WARRANTY DEED

Address of New Owner:	Send Tax Bills To:	Map/Parcel Numbers:
RCM Devco LLC	RCM Devco LLC	
c/o Carlisle LLC	c/o Carlisle LLC	056033 00075
Attn: Chancellor G. Carlisle and	Attn: Chancellor G. Carlisle and	
L. Don Campbell, Jr.	L. Don Campbell, Jr.	
1 Dr. ML King Jr. Ave.,	1 Dr. ML King Jr. Ave.,	
Suite 130	Suite 130	
Memphis, TN 38103	Memphis, TN 38103	

FOR AND IN CONSIDERATION OF the sum of TEN AND NO/100 DOLLARS (\$10.00) cash in hand paid and other good and valuable consideration, the receipt and sufficiency of which are hereby acknowledged, KML ENTERPRISES, LLC, a Tennessee limited liability company (the "Grantor"), has bargained and sold, and hereby transfers and conveys, to RCM DEVCO LLC, a Tennessee limited liability company, and its successors and assigns (the "Grantee"), certain real property in Shelby County, Tennessee, more particularly described on Exhibit A attached hereto and incorporated herein by reference.

TO HAVE AND TO HOLD said property, together with the appurtenances, hereditaments, estate, title and interest thereto belonging, to Grantee, forever.

This is improved property known as 5148 Wheelis Drive, Memphis, Tennessee 38117.

Said property is conveyed subject to those matters more particularly described on $\underline{Exhibit}$ \underline{B} attached hereto and incorporated herein by reference.

Grantor covenants and binds itself and its successors to warrant specially and defend to Grantee forever the title to said property against the lawful claims of all persons claiming by, through or under Grantor (excluding claims arising out of the matters set forth on Exhibit B), but not further or otherwise.

[Signature Page Follows]

IN WITNESS WHEREOF, the undersigned Grantor has executed this instrument or has caused same to be executed as of the 31st day of October, 2022.

GRANTOR:

KML ENTERPRISES, LLC, a Tennessee limited liability company

Name: James K. Fleck

Title: Member

Name: Sonya Fleck

Title: Member

STATE OF TENNESSEE

COUNTY OF SHELBY

Personally appeared before me, the undersigned, a Notary Public having authority within the State and County aforesaid, James K. Fleck and Sonya Fleck, with whom I am personally acquainted (or proved to me on the basis of satisfactory evidence), and who acknowledged that such person executed the within instrument for the purposes therein contained, and who further acknowledged that such persons are the Members of the maker or a constituent of the maker and is authorized by the maker or by its constituent, the constituent being authorized by the maker, to execute this instrument on behalf of the maker.

WITNESS MY HAND, at office, this 31st day of October, 2022.

Notary Public

My Commission Expires:

STATE OF TENNESSEE

COUNTY OF SHELBY

I, or we, hereby swear or affirm that to the best of affiant's knowledge, information, and belief, the actual consideration for this transfer or value of the property transferred, whichever is greater, is \$800,000.00, which amount is equal to or greater than the amount which the property transferred would command at a fair and voluntary sale.

Sworn to and subscribed before me this 31st day of Dolohan, 2022.

Notary Public

My Commission Expires:




EXHIBIT A

Land situated in Shelby County, Tennessee:

Lot 9, Gordon-Medaris Subdivision, as shown on plat of record in Plat Book 13, Page 24, in the Register's Office of Shelby County, Tennessee, to which reference is hereby made for a more particular description thereof.

This being the same property conveyed to KML ENTERPRISES, LLC, from FAMCOT, L.P., by Warranty Deed dated September 12, 2019, of record as Instrument Number 19096890, in the Register's Office of Shelby County, Tennessee.

EXHIBIT B

- 1. City of Memphis taxes for the year 2023, not yet a lien, not yet due and payable and Shelby County taxes for the year 2022, a lien, not yet due and payable.
- 2. Subdivision restrictions, building lines and easements of record in Plat Book 13, Page 24, in the Register's Office of Shelby County, Tennessee.
- 3. Declaration of Covenants, Conditions and Restrictions of record at Book 2770, Page 501, in the Register's Office of Shelby County, Tennessee.
- 4. Any right, interest or claim that may exist, arise or be asserted against the Title under or pursuant to the Perishable Agricultural Commodities Act of 1930, as amended, 7 USC 499a et seq., the Packers and Stockyard Act of 1921, as amended, 7 USC 181 et seq., or any similar state laws.



City Hall - 125 N. Main Street, Suite 468 - Memphis, Tennessee 38103 - (901) 636-6619

October 17, 2023

Burch, Porter & Johnson, PLLC 130 North Court Avenue Memphis, TN 38103

Sent via electronic mail to: jwhitehead@BPJLAW.COM

Mid-City Memphis Planned Development

Case Number: PD 2023-021

LUCB Recommendation: Approval with outline plan conditions as amended

Dear Applicant,

On Thursday, October 12, 2023, the Memphis and Shelby County Land Use Control Board recommended *approval* of your planned development application for the Mid-City Memphis Planned Development, subject to the attached outline plan conditions, which include the friendly amendment to Landscaping Section IV.J.

This application will be forwarded, for final action, to the Council of the City of Memphis. The Council will review your application in a committee meeting prior to voting on it in a public hearing. The applicant or the applicant's representative(s) shall be in attendance at all meetings and hearings.

It is the applicant's responsibility to contact the City Council Records Office to determine when the application is scheduled to be heard at committee and in public session. The City Council Records Office may be reached at (901) 636-6792.

If for some reason you choose to withdraw your application, a letter should be mailed to the Land Use and Development Services Department of the Division of Planning and Development at the address provided above or emailed to the address provided below.

If you have questions regarding this matter, please feel free to contact me at (901) 636-6619 or via email at Kendra.Cobbs@memphistn.gov.

Respectfully, Kendra Cobbs

Kendra Cobbs, AICP
Planner III
Land Use and Development Services
Division of Planning and Development

Letter to Applicant PD 2023-021

Cc: David Lewis, Carlisle Development Company File

Outline Plan Conditions

Mid-City Memphis Planned Development Outline Plan Conditions PD 23-021

I. PERMITTED USES

A. Area 1

- 1. Uses permitted by right in the Commercial Mixed Use 3 district, including the additional following uses which shall be allowed without a Special Use Permit and approved as a part of this Planned Development:
 - a. Hotel
 - b. Multi-family residential
 - c. Retail Sales-Oriented uses, excluding the following principal and accessory uses:
 - i. Pawnshop
 - ii. Payday loans, title loan establishments
 - iii. Vehicle parts and accessories
 - iv. Wholesale Club
 - v. Convenience store, with or without gas pumps
 - vi. Automatic one bay car wash facility
 - vii. Drive-thru facility
 - d. Retail Service-Oriented uses, excluding the following principal and accessory uses:
 - i. Animal hospital, animal shelter, kennel
 - ii. Laundromat, coin operated pickup station
 - iii. Taxidermist
 - iv. Truck stop, tractor-trailers (fueling of)
- e. Retail Repair-Oriented uses, excluding the following principal and accessory uses:
 - i. Appliance
 - f. Parking structured or on grade
- 2. The following additional uses are excluded:
 - a. Vehicle sales, service and repair
 - b. Self-service storage

B. Area 2

- 1. Uses in Area 2 are limited by a restrictive covenant, per Instrument No. 05136735 recorded with the Shelby County Register of Deeds, which permits the following uses:
 - a. Surface parking lot
 - b. Single-family detached
 - c. Single-family attached
 - d. Office
 - e. Tennis courts with lights

II. BULK REGULATIONS

- A. Area 1
 - 1. The bulk regulations shall be in conformance with the Commercial Mixed Use
 - -3 (CMU-3) district regulations, with the following exceptions:
 - a. There shall be no maximum density requirements.

Letter to Applicant PD 2023-021

- b. Building setbacks shall be 25' feet along public street frontages except where encroachments are permitted.
- c. The maximum building height shall be 240'.

B. Area 2

- 1. For single-family uses, the bulk regulations shall be in conformance with the Residential Urban 3 (RU-3) district regulations, with the following exceptions:
 - a. Building setbacks shall be 25' along public street frontages and 5' along private street frontages.
 - b. The maximum building height shall be 40' and two (2) stories.
- 2. For parking and office uses, the bulk regulations shall be in conformance with the Office General (OG) district regulations, with the following exceptions:
 - a. Building setbacks shall be 25' along public street frontages and 5' along private street frontages.
 - b. The minimum lot width shall be 50.'
 - c. The maximum building height shall be 40' and two (2) stories (for office uses only).

III. CIRCULATION, ACCESS AND PARKING

- A. Permit four (4) points of full movement vehicular access along Sanderlin Avenue in the general location illustrated on the Outline Plan / Final Plan.
- B. Provide internal circulation between adjacent Areas, phases, lots, and sections. Common ingress/egress easements shall be shown on the final plans.
- C. All internal drives shall be private, owned and maintained by a property owner or a property owners association.
- D. Streets shall conform to the City of Memphis standards as modified herein.
- E. Shared Parking shall be permitted for all uses as part of this PD without necessitating the approval of an Alternative Parking Plan pursuant to UDC Sec. 4.5.4.
- F. Parking garages with facades along a public street shall not be required to have ground floor office, retail, commercial, or public amenity space. However, in these instances, parking garages shall have architectural character cohesive with the overall development.

IV. LANDSCAPING

- A. A landscape plan shall be submitted as part of each final plan.
- B. All required landscaping shall be irrigated.
- C. All common open areas outside of public rights-of-way including plazas, private/shared streets, and promenades shall be maintained by the Developer or a Private Property Owners Association.
- D. A Property Owners Association shall be established at the time of recording of any final plan. Any buffer areas, retention basins, landscape areas open areas, street medians, entrance signs, and any other common elements proposed to be dedicated to the Property Owners Association in that phase shall be deeded over to the Property Owners Association with the recording of the final plan of that respective phase. A copy of the finalized incorporation papers and any deeds transferring common elements to the Property Owners Association shall be submitted to the City of Memphis for inclusion in the file.
- E. The minimum proposed Street Tree size shall be 2.5" caliper, measured at 4.5' above finished grade.
- F. All required landscaping shall be located on the property such that it shall not interfere with any utility easement.

Letter to Applicant

PD 2023-021

- G. All construction improvements within the development shall be compliant with erosion and sediment control guidelines and ordinances of the City of Memphis and the State of Tennessee.
- H. All Service Areas shall be properly screened from view with materials that complement the architectural character of the development.
- I. Brick columns, as prescribed by Unified Development Code (UDC) Item 4.6.5J(3)(b) shall not be required along fencing within buffer areas.
- J. A UDC Sec. 4.6.5D Class III buffer of a minimum width of 7 feet containing a masonry wall of a minimum height of 6 feet shall be installed along the east property line adjacent to the Lexington Condominium property.

V. DRAINAGE

- A. The stormwater drainage system shall be designed and constructed to the drainage design standards of the City of Memphis stormwater management program.
- B. A Storm Water Pollution Prevention Plan (SWPPP) will be filed with the state authorities prior to commencement of construction.
- C. Grading, drainage, and engineering construction plans shall be approved by the City Engineer.
- D. Drainage data for assessment of on-site detention requirements shall be submitted to the City Engineer.

VI. SANITY SEWER

- A. A Master Sanitary Sewer Concept Plan shall be submitted t at the time a Phase One final plan is submitted for review and approval. The City of Memphis will provide sanitary sewer service.
- B. Sizes of sanitary sewer lines internal to the subject property shall be determined at the time a final plan is submitted to the City Engineer.
- C. Sanitary Sewer Plans shall be submitted to the Tennessee Department of Environmental Conservation (TDEC) for written approval.

VII. WATER SERVICE / UTILITIES

- A. A Master Water Service Concept Plan shall be submitted at the time Phase One Preliminary Plan is submitted for review and approval. The City of Memphis will provide public potable water service.
- B. Public water improvements shall be provided by the Developer under contract in accordance with the subdivision regulations and specifications of the city of Memphis and the State of Tennessee.
- C. Water service lines shall be installed with tracing wire at the top.
- D. All utilities and services are to be installed underground, with the exception of three-phase electric.

VIII. SIGNS

- A. Signage shall be in conformance with regulations established for Mixed Use Districts as defined in UDC Section 4.9.7D.
- B. Location and design of signs shall be shown on the final plan(s).

IX. DEVELOPMENT PHASING

- A. An Overall Anticipated Phasing Plan for Mid-City Memphis Outline Plan shall be submitted to the City of Memphis at the time a final plan is submitted.
- B. Temporary parking lots may be constructed and utilized during the phased construction of Mid-City Memphis.

X. ARCHITECTURAL GUIDELINES

A. All buildings, regardless of the architectural style, will adhere to the basic principles of proper scale, street transparency, massing, and proportion. Individual architectural elements and facades will be varied in their design with a range of architectural styles and materials appropriate to an urban mixed-use district. High quality and durable exterior materials will be used such as brick, stone, stucco, metal, fiber cement panels, glass, cast stone, wood accents, and precast depending on the individual building style and character.

- B. Architectural elevations and materials will be subject to administrative review and approval by the Division of Planning and Development (DPD).
- C. EIFS may be used as an exterior finish up to an average of twenty-five percent (25%) per building.

XI. SITE PLAN REVIEW PROCESS

A. A Final Plan shall be filed within five (5) years of the approval of the general plan. The Land Use Control Board may grant extensions at the request of the applicant.

B. Any Final Plan is subject to the administrative approval of DPD and shall include the following:

- 1. The Outline Plan Conditions
- 2. The location and dimensions, including height of all buildings or buildable areas, pedestrian and utility easements, service drives, parking areas, trash receptacles, loading facilities, and required landscaping and screening areas.
- 3. The location and ownership, whether public or private, of any easement.
- 4. A landscape plan.
- 5. Building elevations with exterior finishes, including signage.
- C. Minor Deviations from this Outline Plan may be administratively approved by the Planning Director pursuant to UDC Para. 9.6.11D(3).

October 1, 2023

Brett Ragsdale Zoning Administrator Memphis and Shelby County Division of Planning and Development 125 North Main Street Memphis, TN 38103

Dear Mr. Ragsdale:

I am excited to hear about RCM Devco and Carlisle Development Company's proposal for the former Racquet Club site at 5111 Sanderlin Drive (styled as PD 2023-21). I am a business owner on nearby Brookhaven Circle, V2 Media.

The Mid-City Memphis Planned Development will provide not only provide additional potential customers to V2 Media, which has developed a history of partnering with East Memphis businesses and organizations along and near Brookhaven Circle, but also much needed additional hotel and meeting space to the area.

I support this development and would like to take this opportunity to encourage the Land Use Control Board and Memphis City Council to approve it as it will be a positive addition to the neighborhood.

Thank you for your consideration.

much Thomas

Mark Thompson

Partner

V2 Media

Studio/Offices

771 E. Brookhaven Circle

Memphis, TN 38117

October 5, 2023

Brett Ragsdale Zoning Administrator Memphis and Shelby County Division of Planning and Development 125 North Main Street, Ste. 468 Memphis, TN 38103

Mr. Ragsdale:

This letter in reference to the proposed redevelopment of the Racquet Club site, known as the Mid-City Planned Development.

I believe this project will have a significant positive impact on the large block that is bordered by Poplar on the south, Mendenhall on the west, Sanderlin on the north and White Station on the east. As a co-owner of one of the businesses within that block, Tops Bar-B-Q, I find the infusion of capital and customers into the area a very positive development.

Sincerely

Tiger Bryant

Tops Bar-B-Q, Inc.

5720 Mt. Moriah

Memphis, TN 38115

October 8, 2023

Brett Ragsdale Zoning Administrator Memphis and Shelby County Division of Planning and Development 125 North Main Street Memphis, TN 38103

Dear Mr. Ragsdale:

My name is Mary Van Dyke and I am the Artistic Director of the Children's Ballet Theater, and Co-Director of our non-profit program *Clara & the Nutcracker at the Cannon Center*. We are located at 621 S White Station Rd, 38117. I furthermore am a resident of East Memphis at 5345 Panda Lane, 38120.

I am writing to you today to express my support for RCM Devco and Carlisle Development Company's application to the Land Use Control Board for PD 2023-21 for Mid-City Memphis Racquet Club site development located at 5111 Sanderlin Drive.

This development will transform a blighted site into a vibrant location full of new housing options, commercial space and add an upscale hotel in East Memphis; providing residents in the surrounding neighborhoods with new options and increased connectivity within the immediate area.

As a business owner I am very enthusiast to have this opportunity for new commercial space and brand-new customers coming into the area. The design I have seen from the Carlisle company shows beautiful landscaping and family friendly walking areas, making it an ideal location for us to have our dance school as well as our to show case our non profit performance work. We are also excited to see that there are plans to build a small amphitheater where our non profit could perform famous ballets such as *Cinderella* for the neighborhood and visitors!

Lastly, my friends and I that live in East Memphis could not be more thrilled for this all to come to our area! We have always felt there is a big gap in entertainment, activities and dining in East Memphis. We welcome RCM Devco and Carlisle Development Company's proposed development to the neighborhood!

Thank you for your consideration,

Mary Van Dyke Artistic Director Children's Ballet Theater

CITY OF MEMPHIS COUNCIL AGENDA CHECK OFF SHEET

ONE ORIGINAL |
ONLY STAPLED |
TO DOCUMENTS

Planning & Zoning COMMITTEE: 11/07/2023

DATE

Planning & Development

DIVISION

PUBLIC SESSION:

11/07/2023

	DATE				
ITEM (CHECK ONE) ORDINANCE	X RESOLUTIO	N REQUEST FOR P	UBLIC HEARING		
ITEM DESCRIPTION:	Resolution approving the closure of section of alley west of Bellevue Boulevard between Madison Avenue and Monroe Avenue, known as case number SAC 2023-003				
CASE NUMBER:	SAC 2023-003				
LOCATION:	220 feet west o	Madison Ave. and Monroe Ave			
COUNCIL DISTRICTS:	District 6 and Sup	per District 8 – Positions 1, 2, a	and 3		
OWNER/APPLICANT:	Tim McCaskill				
REPRESENTATIVE:	Marty Regan				
REQUEST:	Close and vacate	the alley west of S. Bellevue E	Soulevard between Madison Avenue and Monroe Avenue.		
AREA:	+/- 4,821 SQFT				
RECOMMENDATION:	The Division of I The Land Use Co	Division of Planning and Development recommended Approval with conditions Land Use Control Board recommended Approval with conditions			
RECOMMENDED COUN	CIL ACTION: Pt	ublic Hearing Not Required earing – September 14, 2023			
PRIOR ACTION ON ITEM: (1) 09/14/2023 (1) Land Use Control Board		APPROVAL - (1) APPRODATE	APPROVAL - (1) APPROVED (2) DENIED DATE ORGANIZATION - (1) BOARD / COMMISSION		
FUNDING: (2) \$ \$ SOURCE AND AMOUNT OF FUNDS \$ \$ \$ ADMINISTRATIVE APPROVAL:		REQUIRES CITY EXPERAMOUNT OF EXPENDEREVENUE TO BE RECUIVE TO BE RECUIVED FOR THE PROJECT # FEDERAL/STATE/OTH DATE 10 30 2-3	EIVED		
+ = = = = = = = = = = = = = = = = = = =	=======================================	**************************************	COMPTROLLER FINANCE DIRECTOR CITY ATTORNEY CHIEF ADMINISTRATIVE OFFICER COMMITTEE CHAIRMAN		



Memphis City Council Summary Sheet

SAC 23-03

RESOLUTION APPROVING 15 FOOT CLOSURE OF SECTION OF ALLEY WEST OF BELLEVUE BOULEVARD BETWEEN MADISON AVENUE AND MONROE AVENUE, KNOWN AS CASE NUMBER SAC 23-03

- This item is a resolution with conditions to allow the above; and
- This item may require a new public improvement contract.

LAND USE CONTROL BOARD RECOMMENDATION

At its regular meeting on *Thursday, September 14, 2023,* the Memphis and Shelby County Land Use Control Board held a public hearing on the following application:

CASE NUMBER: SAC 23-03

LOCATION: 220 feet west of S. Bellevue Blvd. between Madison Ave. and Monroe Ave

COUNCIL DISTRICT(S): District 6 and Super District 8 – Positions 1, 2, and 3

OWNER/APPLICANT: Tim McCaskill

REPRESENTATIVE: Marty Regan

REQUEST: Close and vacate the alley west of S. Bellevue Boulevard between

Madison Avenue and Monroe Avenue.

EXISTING ZONING: CMU-1, Medical District Overlay

AREA: 4,281 sqft

The following spoke in support of the application: None

The following spoke in opposition of the application: None

The Land Use Control Board reviewed the application and the staff report. A motion was made and seconded to recommend approval with conditions of the application.

The motion passed by a unanimous vote of 8-0 on the consent agenda.

Respectfully,

Alexis Longstreet

Planner I

Land Use and Development Services
Division of Planning and Development

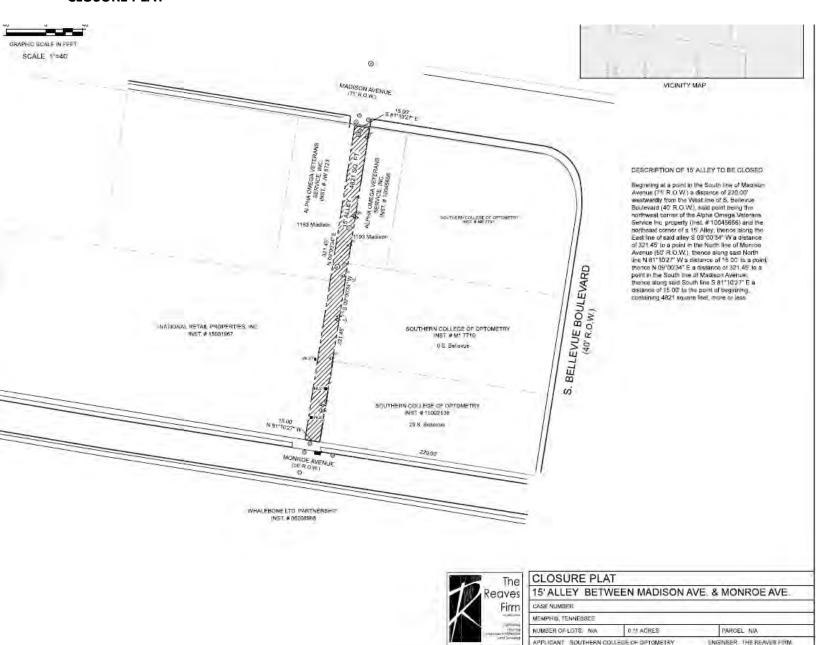
Cc: Committee Members

File

SAC 23-03 CONDITIONS

- 1. Provide easements for existing sanitary sewers, drainage facilities, and other utilities or relocate at developer's expense.
- 2. The applicant shall provide for the construction of curb, gutter and sidewalk across the closure as required by the City Engineer. If the City Engineer approves access, the applicant shall construct a City Standard curb cut across the closure, all to the satisfaction of the City Engineer, and at the applicant's expense. The applicant shall enter into a Standard Improvement Contract or obtain a curb cut permit from the City Engineer to cover the above required construction work.
- 3. The applicant shall comply with all conditions of the closure within three years of the conditional approval of the closure by the Council of the City of Memphis.
- 4. Dedicate 15' sewer easement for the public sewer lines and add the three notes below for the final plat and plan:
 - a. THE CITY OF MEMPHIS SHALL HAVE INGRESS/EGRESS RIGHTS TO USE PRIVATE DRIVES AND YARDS FOR THE PURPOSE OF MAINTAINING ALL PUBLIC SEWER LINES AND SHALL BEAR NO RESPONSIBILITY FOR THE MAINTENANCE OF SAID PRIVATE DRIVES, FENCE, AND YARDS.
 - b. NO TREES, SHRUBS, PERMANENT STRUCTURES, OR OTHER UTILITIES (EXCEPT FOR CROSSINGS) WILL BE ALLOWED WITHIN SANITARY SEWER EASEMENT. NO OTHER UTILITIES OR SERVICES MAY OCCUPY SANITARY SEWER EASEMENTS IN PRIVATE DRIVES AND YARDS EXCEPT FOR CROSSINGS.
 - c. ANY IMPROVEMENTS ENCROACHING SANITARY SEWER EASEMENTS WHICH ARE NOT AUTHORIZED BY THE CITY OF MEMPHIS MAY BE REMOVED BY THE CITY AT ANY TIME AND THE CITY SHALL BEAR NO RESPONSIBILITY FOR THE MAINTENANCE OF SAID IMPROVEMENTS. sewers are available to serve this development.

CLOSURE PLAT



AUGUST 2023

SCALE 1 40

SHEET FOR 1

RESOLUTION

RESOLUTION APPROVING ALLEY CLOSURE WEST OF BELLEVUE BOULEVARD BETWEEN MADISON AVENUE AND SOUTH TO MONROE AVENUE., KNOWN AS CASE NUMBER SAC 23-003

WHEREAS, the City of Memphis is the owner of real property known as the north-south public alley right-of-way west of Bellevue Boulevard between Madison and south to Monroe Avenue in Memphis, Tennessee and being more particularly described as follows:

Beginning a point in the south line of Madison Avenue, 235 feet westwardly from the intersection of the south line of Madison Avenue with the west line of Bellevue Boulevard as shown on said plat, said point being in the west line of 15-foot alley; thence westwardly along the south line of Madison Avenue a distance of 58.0 feet to the northeast corner of Lot 9 of said subdivision; thence southwardly along the east line of said Lot 9 a distance of 149.0 feet to a point in the north line of an alley; thence eastwardly along said north line a distance of 39.27 feet to a point in the northwest line of an alley; thence northeastwardly along said northwest line a distance of 124.0 feet to the point of beginning.

WHEREAS, the City of Memphis has reviewed the recommendation of the Land Use Control Board and the report and recommendation of the Division of Planning and Development and desires to close the hereinabove described public right-of-way and it is deemed to be in the best interest of the City of Memphis that said public right-of-way be vacated, and revert to the abutting property owner(s); and

WHEREAS, a public hearing in relation thereto was held before the Memphis and Shelby County Land Use Control Board on September 14, 2023 and said Board has submitted its findings and recommendation to the Council of the City of Memphis subject to the following conditions:

- 1. Provide easements for existing sanitary sewers, drainage facilities, and other utilities or relocate at developer's expense.
- 2. The applicant shall provide for the construction of curb, gutter and sidewalk across the closure as required by the City Engineer. If the City Engineer approves access, the applicant shall construct a City Standard curb cut across the closure, all to the satisfaction of the City Engineer, and at the applicant's expense. The applicant shall enter into a Standard Improvement Contract or obtain a curb cut permit from the City Engineer to cover the above required construction work.

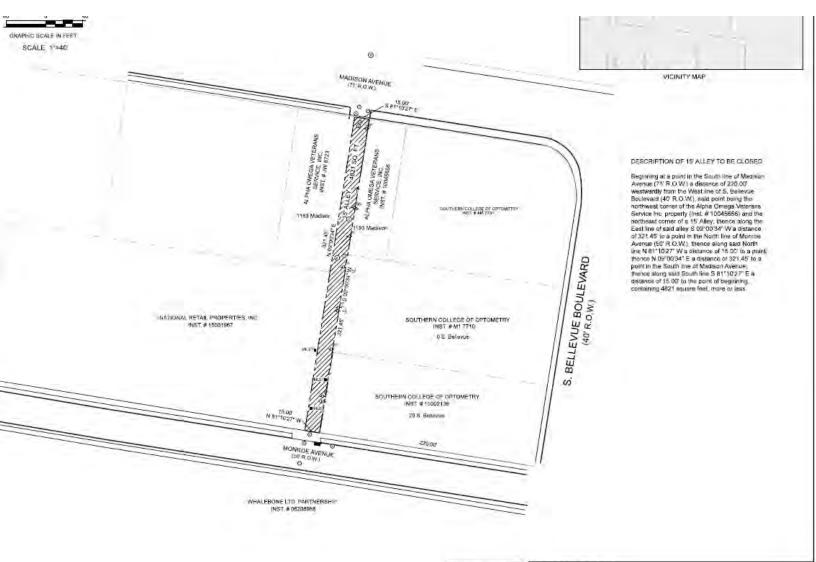
- 3. The applicant shall comply with all conditions of the closure within three years of the conditional approval of the closure by the Council of the City of Memphis.
- 4. Dedicate 15' sewer easement for the public sewer lines and add the three notes below for the final plat and plan:
 - a. THE CITY OF MEMPHIS SHALL HAVE INGRESS/EGRESS RIGHTS TO USE PRIVATE DRIVES AND YARDS FOR THE PURPOSE OF MAINTAINING ALL PUBLIC SEWER LINES AND SHALL BEAR NO RESPONSIBILITY FOR THE MAINTENANCE OF SAID PRIVATE DRIVES, FENCE, AND YARDS.
 - b. NO TREES, SHRUBS, PERMANENT STRUCTURES, OR OTHER UTILITIES (EXCEPT FOR CROSSINGS) WILL BE ALLOWED WITHIN SANITARY SEWER EASEMENT. NO OTHER UTILITIES OR SERVICES MAY OCCUPY SANITARY SEWER EASEMENTS IN PRIVATE DRIVES AND YARDS EXCEPT FOR CROSSINGS.
 - c. ANY IMPROVEMENTS ENCROACHING SANITARY SEWER EASEMENTS WHICH ARE NOT AUTHORIZED BY THE CITY OF MEMPHIS MAY BE REMOVED BY THE CITY AT ANY TIME AND THE CITY SHALL BEAR NO RESPONSIBILITY FOR THE MAINTENANCE OF SAID IMPROVEMENTS. sewers are available to serve this development.

NOW THEREFORE BE IT RESOLVED, by the Council of the City of Memphis that the above described public right-of-way be and is hereby closed for public use, subject to the aforementioned conditions.

BE IT FURTHER RESOLVED, that the Mayor is hereby authorized to execute all Quitclaim Deed(s) to the owners of the properties abutting on the above described public right-ofway, said Deeds not to be delivered until the conditions herein stated have been met by applicant.

BE IT FURTHER RESOLVED, that a copy of this resolution be sent to the Lawyers Title Insurance Company, the Memphis Title Company, the Chicago Title Company, the Security Title Company and the Shelby County Property Assessor's Office.

Division of Planning and Development – Land Use and Development Services City Engineering – Land Development City Real Estate Cc:





CLOSURE PLAT						
15' ALLEY BETWEEN MADISON AVE. & MONROE AVE.						
CASE NUMBER MEMPHIS, TENNESSEE						
						NUMBER OF LOTS: N/A
APPLICANT SOUTHERN COLLEGE OF OPTOMETRY ENGINEER. THE REAVES FROM						
AUGUST 2023	SCALE 1"-40"	SHEET LOF 1				
MUGUS 1 2023	SCALE 1 -40	SHEET FOR 1				

dpd STAFF REPORT

AGENDA ITEM: 20

CASE NUMBER: SAC 2023-003 L.U.C.B. MEETING: September 14, 2023

LOCATION: Alley adjacent to 1193 Madison Avenue

COUNCIL DISTRICT: District 6 and Super District 8 – Positions 1, 2, and 3

OWNER/APPLICANT: Tim McCaskill (Applicant)

REPRESENTATIVE: Marty Regan

REQUEST: Close and vacate the alley west of S. Bellevue Boulevard between Madison

Avenue and Monroe Avenue.

AREA: +/- 4, 821 SQF

EXISTING ZONING: CMU-1, Medical District Overlay

CONCLUSIONS

- 1. The applicant is seeking to close and vacate the alley west of S. Bellevue Boulevard between Madison Avenue and Monroe Avenue.
- 2. The alley closure is +/- 4,821 Square Foot in total.
- 3. The adjacent property owners, Southern College of Optometry, plans to purchase the two properties surrounding the alley.
- 4. The closure of the subject right-of-way would not have any undue or substantial effect upon the existing vehicular and pedestrian traffic flow of the surrounding area.

RECOMMENDATION

Approval with conditions

Staff Writer: Alexis Longstreet E-mail: Alexis.longstreet@memphistn.gov

Staff Report September 14, 2023 SAC 2023-003 Page 2

GENERAL INFORMATION

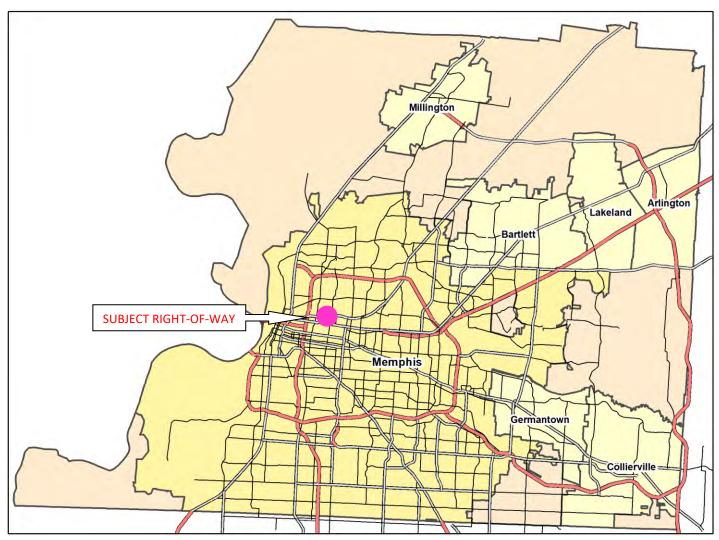
Zoning Atlas Page: 1930/2030

Existing Zoning: Commercial Mixed Use (CMU), Medical Overlay District

PUBLIC NOTICE

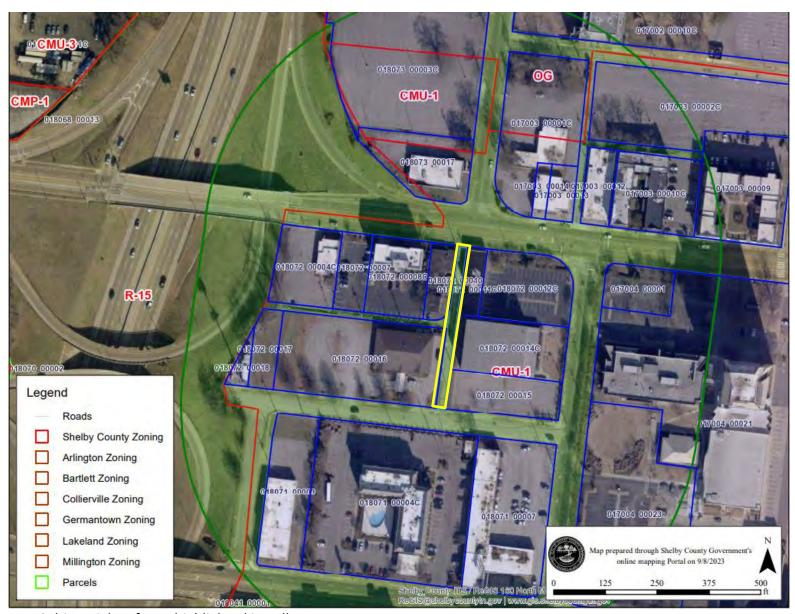
In accordance with Sub-Section 9.3.4A of the Unified Development Code, a notice of public hearing is required to be mailed and signs posted. A total of 30 notices were mailed on August 25, 2023, and a total of 2 signs was posted on each end of the right-of-way to be closed and vacated. The sign affidavit has been added to this report.

LOCATION MAP



Subject right-of-way located within the pink circle

VICINITY MAP



Subject right-of-way highlighted in yellow

AERIAL



Subject right-of-way outlined in yellow

ZONING MAP



Subject right-of-way highlighted in yellow

Existing Zoning: CMU-1

Surrounding Zoning

North: CMU-1

East: CMU-1

South: CMU-1

West: CMU-1

LAND USE MAP



Subject right-of-way outlined in yellow

SITE PHOTOS

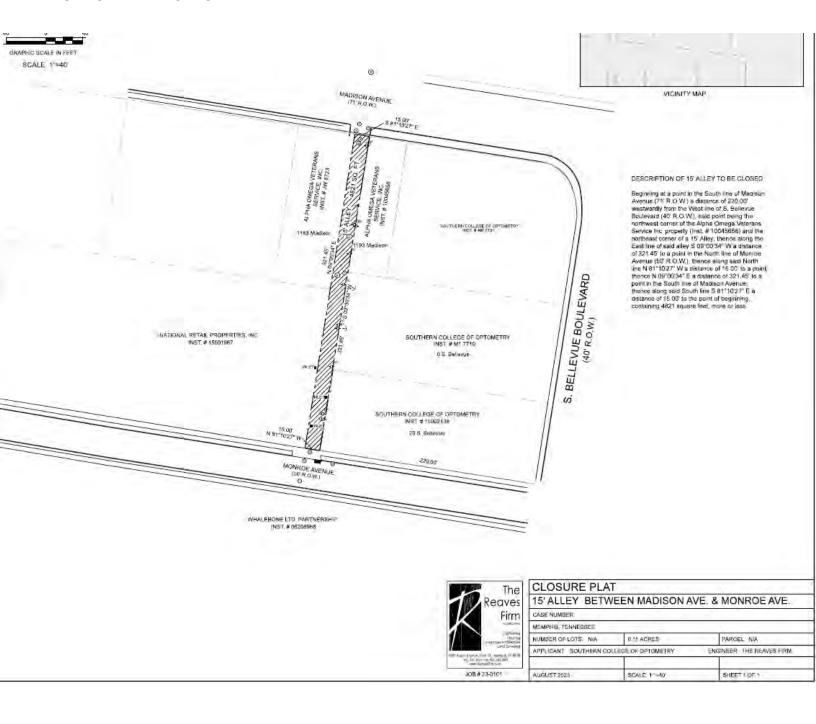


View of access point from Madison Avenue looking south



View of access point from Monroe Avenue looking north

RIGHT-OF-WAY VACATION PLAT



STAFF ANALYSIS

Request and Reason

The application and letter of intent have been added to this report.

The request is to close and vacate the alley west of S. Bellevue Boulevard between Madison Avenue and Monroe Avenue. The alley closure is to

Site Description

The subject right-of-way is a +/-15-foot wide and +/-321.45-foot-long north-south public alley for a total area of +/-4,821 between Madison Avenue and Monroe Avenue. The subject right-of-way is located in-between two parcels (018072 00010 and 018072 00010).

Conclusions

- 1. The applicant is seeking to close and vacate the alley west of S. Bellevue Boulevard between Madison Avenue and Monroe Avenue.
- 2. The alley closure is +/- 4,821 Square Foot in total.
- 3. The adjacent property owners, Southern College of Optometry, plans to purchase the two properties surrounding the alley.
- 4. The closure of the subject right-of-way would not have any undue or substantial effect upon the existing vehicular and pedestrian traffic flow of the surrounding area.

RECOMMENDATION

Staff recommends approval with conditions.

Conditions

- 1. Provide easements for existing sanitary sewers, drainage facilities, and other utilities or relocate at developer's expense.
- 2. The applicant shall provide for the construction of curb, gutter and sidewalk across the closure as required by the City Engineer. If the City Engineer approves access, the applicant shall construct a City Standard curb cut across the closure, all to the satisfaction of the City Engineer, and at the applicant's expense. The applicant shall enter into a Standard Improvement Contract or obtain a curb cut permit from the City Engineer to cover the above required construction work.
- 3. The applicant shall comply with all conditions of the closure within three years of the conditional approval of the closure by the Council of the City of Memphis.
- 1. Dedicate 15' sewer easement for the public sewer lines and add the three notes below for the final plat and plan:

- a. THE CITY OF MEMPHIS SHALL HAVE INGRESS/EGRESS RIGHTS TO USE PRIVATE DRIVES AND YARDS FOR THE PURPOSE OF MAINTAINING ALL PUBLIC SEWER LINES AND SHALL BEAR NO RESPONSIBILITY FOR THE MAINTENANCE OF SAID PRIVATE DRIVES, FENCE, AND YARDS.
- b. NO TREES, SHRUBS, PERMANENT STRUCTURES, OR OTHER UTILITIES (EXCEPT FOR CROSSINGS) WILL BE ALLOWED WITHIN SANITARY SEWER EASEMENT. NO OTHER UTILITIES OR SERVICES MAY OCCUPY SANITARY SEWER EASEMENTS IN PRIVATE DRIVES AND YARDS EXCEPT FOR CROSSINGS.
- c. ANY IMPROVEMENTS ENCROACHING SANITARY SEWER EASEMENTS WHICH ARE NOT AUTHORIZED BY THE CITY OF MEMPHIS MAY BE REMOVED BY THE CITY AT ANY TIME AND THE CITY SHALL BEAR NO RESPONSIBILITY FOR THE MAINTENANCE OF SAID IMPROVEMENTS. sewers are available to serve this development.

DEPARTMENTAL COMMENTS

The following comments were provided by agencies to which this application was referred:

City/County Engineer:

2. Standard Public Improvement Contract or Right-Of-Way Permit as required in Section 5.5.5 of the Unified Development Code.

Sewers:

- 3. Dedicate 15' sewer easement for the public sewer lines and add the three notes below for the final plat and plan:
 - a. THE CITY OF MEMPHIS SHALL HAVE INGRESS/EGRESS RIGHTS TO USE PRIVATE DRIVES AND YARDS FOR THE PURPOSE OF MAINTAINING ALL PUBLIC SEWER LINES AND SHALL BEAR NO RESPONSIBILITY FOR THE MAINTENANCE OF SAID PRIVATE DRIVES, FENCE, AND YARDS.
 - b. NO TREES, SHRUBS, PERMANENT STRUCTURES, OR OTHER UTILITIES (EXCEPT FOR CROSSINGS) WILL BE ALLOWED WITHIN SANITARY SEWER EASEMENT. NO OTHER UTILITIES OR SERVICES MAY OCCUPY SANITARY SEWER EASEMENTS IN PRIVATE DRIVES AND YARDS EXCEPT FOR CROSSINGS.
 - c. ANY IMPROVEMENTS ENCROACHING SANITARY SEWER EASEMENTS WHICH ARE NOT AUTHORIZED BY THE CITY OF MEMPHIS MAY BE REMOVED BY THE CITY AT ANY TIME AND THE CITY SHALL BEAR NO RESPONSIBILITY FOR THE MAINTENANCE OF SAID IMPROVEMENTS. sewers are available to serve this development.

Street Closures:

- 4. Provide easements for existing sanitary sewers, drainage facilities and other utilities or relocate at developer's expense.
- 5. City sanitary sewers/drainage facilities are located within the proposed closure area.
- 6. The applicant shall provide for the construction of curb, gutter and sidewalk across the closure as required by the City Engineer. If the City Engineer approves access, the applicant shall construct a City Standard curb cut across the closure, all to the satisfaction of the City Engineer, and at the applicant's expense. The applicant shall enter into a Standard Improvement Contract or obtain a Right of Way permit from the City Engineer to cover the above required construction work.
- 7. The applicant shall comply with all conditions of the closure within 3 years of the conditional approval of the closure by the City Council.
- 8. Adequate queuing spaces in accordance with section 4.4.8 of the UDC shall be provided between the street right-of-way line and any proposed gate/guardhouse/card reader.
- 9. Adequate maneuvering room shall be provided between the right-of-way and the gate/guardhouse/card reader for vehicles to exit by forward motion.

City/County Fire Division:

- 1. All future design and construction shall comply with the 2021 edition of the International Fire Code (as locally amended) and referenced standards.
- 2. Once closed, the ally shall continue to be accessible for Fire Department access.
- 3. A detailed plans review will be conducted by the Memphis Fire Prevention Bureau upon receipt of complete construction documents. Plans shall be submitted to the Shelby County Office of Code Enforcement

City Real Estate: No comments received.

City/County Health Department: No comments received.

Shelby County Schools: No comments received.

Construction Code Enforcement: No comments received.

Memphis Light, Gas and Water: No comments received.

Office of Sustainability and Resilience: No comments received.

Office of Comprehensive Planning: No comments received.

APPLICATION



Record Summary for Street and Alley Closure (Right of Way Vacation)

Record Detail Information

Record Type: Street and Alley Closure (Right of

Way Vacation)

Record Status: Pending

Opened Date: August 4, 2023

Record Number: SAC 2023-003 Expiration Date:

Record Name: Alley Closure Between Madison Ave. & Monroe Ave.

Description of Work: 15' Alley closure - 220' West of Bellevue Blvd. - Madison Ave. south to Monroe Ave.

Parent Record Number:

Address:

Owner Information

Primary Owner Name

N

Owner Address Owner Phone

Data Fields

PREAPPLICATION MEETING

Name of DPD Planner
Date of Meeting
Pre-application Meeting Type

GENERAL INFORMATION

Name of Street where closure will begin Name of Street where closure will end Chip Saliba 05/22/2023 Phone

Madison Ave. Monroe Ave.

Page 1 of 3 SAC 2023-003

GENERAL INFORMATION

What is the reason for the street closure?

Southern College of Optometry plans to purchase two properties from Alpha Omega located at 1193 & 1183 Madison. They will be vacated in early August and mid September respectively. For campus security purposes SCO requests to close the alley that connects Madison Ave. and Monroe Ave. as it serves no population other than the 1183 and 1193 properties being acquired by SCO.

4821

321.45

N/A

No

Nα

No

No

No

What is the total area of the right-of-way being

closed?

What is the overall length of the street closure?

Name of Street/Alley/ROW

Is this application in response to a citation from

Construction Code Enforcement or Zoning

If yes, please provide additional information

Is this application a time extension?

RELATED CASE INFORMATION

Previous Case Numbers

GIS INFORMATION

Central Business Improvement District

Case Layer

Class

Downtown Fire District

Historic District Land Use

Municipality

Overlay/Special Purpose District

Zoning State Route

Lot

Subdivision

Planned Development District

Wellhead Protection Overlay District

Data Tables

Property Owners

1183 Madison

Property Owner Name:

Alpha Omega Veterans Service

Mailing Address (if different than property

Property Address:

same

address):

Property Address:

1193 Madison

Property Owner Name:

Alpha Omega Veterans Services

Mailing Address (if different than property 1183 Madison

SAC 2023-003 Page 2 of 3

LETTER OF INTENT



From the Desk of:
Tim McCaskill
Direct Dial: 901.821,4974
E-Mail: TimMcCaskill@ReavesFirm.com

August 4, 2023

Mr. Brett Ragsdale Zoning Administrator Memphis and Shelby County Division of Planning and Development 125 N. Main Street Memphis, TN 38103

LETTER OF INTENT SOUTHERN COLLEGE OF OPTOMETRY ALLEY CLOSURE

This application is for the closure of a 15' wide alley between Madison Avenue and Union Avenue West of Bellevue Boulevard. The alley terminates at both Madison and Union and doesn't serve anyone besides the adjoining property owners. The Southern College of Optometry owns or is purchasing all of the property on the East side of the alley and the North half of the property West of the alley. National Retail Properties, Inc. owns the remainder of the adjacent property. The closure will enhance security for the students and staff of the college.

Owners: Southern College of Optometry 1245 Madison Avenue

Alpha Omega Veterans Service, Inc. 1183 Madison Avenue

National Retail Properties, Inc. 1166 Monroe Avenue

Consultants: Marty Regan – Lewis Thomason Law Firm mregan@lewisthomason.com 901-577-6143

Tim McCaskill – The Reaves Firm timmccaskill@reavesfirm.com 901-761-2016

> 6800 Poplar Avenue, Suite 101 * Memphis, TN 38138 901.761.2016 * Fax: 901.763.2847 www.ReavesFirm.com

SIGN AFFIDAVIT



AFFIDAVIT

No. SAC 23-03 at (1) Monroe and (1) Madison providing notice of a Public Hearing before the:		MCCOSKIII , being duly sworn, depose and say that at 11:45 min on st day of August , 202 3 , I posted a Public Notice Sign(s) pertaining to Case
XLand Use Control Board,Memphis City Council,Shelby County Board of Commissioners for consideration of a proposed:Land Use Action (Planned Development),X Street /Alley ClosureSpecial Use Permit,Use Variance,Zoning District Map Amendment. A photograph of said sign(s) being attached hereon and a copy of the sign purchase receipt or rental contract attached hereto.		
		그렇게 하게 하면서 되었다. 하게 되었다면 하게
Shelby County Board of Commissioners for consideration of a proposed: Land Use Action (Planned Development), X Street /Alley Closure Special Use Permit, Use Variance, Zoning District Map Amendment. A photograph of said sign(s) being attached hereon and a copy of the sign purchase receipt or rental contract attached hereto. \$\frac{8-31-2033}{5\text{Tate}} \text{Owner, Applicant or Representative} Date	-	
for consideration of a proposed: Land Use Action (Planned Development),X Street /Alley ClosureSpecial Use Permit,Use Variance,Zoning District Map Amendment. A photograph of said sign(s) being attached hereon and a copy of the sign purchase receipt or rental contract attached hereto. \$\frac{8-31-2033}{\text{State}}\$ Owner, Applicant or Representative Date	-	
Land Use Action (Planned Development),X Street /Alley ClosureSpecial Use Permit,Use Variance,Zoning District Map Amendment. A photograph of said sign(s) being attached hereon and a copy of the sign purchase receipt or rental contract attached hereto. \$\frac{8-31-2033}{\text{Enviolet}}\$ Owner, Applicant or Representative Date	A 2 2 5	
	for conside	
Special Use Permit,Use Variance,Zoning District Map Amendment. A photograph of said sign(s) being attached hereon and a copy of the sign purchase receipt or rental contract attached hereto. State OF TENNESSEE NOTARY PUBLIC SELBY COUNTY STATE OF TENNESSEE NOTARY PUBLIC	-	
Use Variance,Zoning District Map Amendment. A photograph of said sign(s) being attached hereon and a copy of the sign purchase receipt or rental contract attached hereto. \$\frac{\mathbb{S}}{2} = \frac{\mathbb{S}}{2}	-	
Zoning District Map Amendment. A photograph of said sign(s) being attached hereon and a copy of the sign purchase receipt or rental contract attached hereto. State Owner, Applicant or Representative Date Zoning District Map Amendment. 8-31-203 State OF TENNESSEE NOTARY PUBLIC OF TENNESSEE NOTARY PUBLIC OF TENNESSEE NOTARY PUBLIC OF TENNESSEE	-6	프랑스 공연 함께 가지 않는데
A photograph of said sign(s) being attached hereon and a copy of the sign purchase receipt or rental contract attached hereto. State Owner, Applicant or Representative Date A photograph of said sign(s) being attached hereon and a copy of the sign purchase receipt or rental contract attached hereto. State Owner, Applicant or Representative Date	-	
Contract attached hereto. Solution State State OF TENNIESSEE NOTARY PUBLIC SHELBY COUNTY	10	Zoning District Map Amendment.
Contract attached hereto. Solution State State OF TENNIESSEE NOTARY PUBLIC SHELBY COUNTY	A 24 44 5	
Owner, Applicant or Representative Date 8-31-203 STATE OF TENNESSEE NOTARY PUBLIC OF TENNESSEE NOTARY PUBLIC OF TENNESSEE NOTARY PUBLIC		그런데 그는 전한 경기 이 아니라면 모으로 모습을 보았다. 모르네도 보고 비한 나라도 모르겠습니다. 그를 모습니다.
Owner, Applicant or Representative Date STATE OF TENNIESSEE NOTARY PUBLIC	contract a	ttached hereto.
Owner, Applicant or Representative Date STATE OF TENNIESSEE NOTARY PUBLIC		WA MCIVOS
Owner, Applicant or Representative Date Date OF TENNESSEE NOTARY PUBLIC SELBY COUNTY	1	M/18 1 8-31-2023 (STATE)
Owner, Applicant or Representative Date	1	/ OF
SHELBY COUNTY	Owner, Ap	oplicant or Representative Date NOTARY
		10
Subscribed and sworn to before me this 31 day of PN9USA 2023.		
Win Wower	Subscribe	d and sworn to before me this 31 day of PV9V81 2023.
	Min	Wow
	My commi	ission expires: NOV. 9 2025

Staff Report SAC 2023-003 September 14, 2023 Page 18

LETTERS RECEIVED

No letters received at the time of completion of this report.



Record Summary for Street and Alley Closure (Right of Way Vacation)

Record Detail Information

Record Type: Street and Alley Closure (Right of

Way Vacation)

Record Status: Pending

Opened Date: August 4, 2023

Record Number: SAC 2023-003 Expiration Date:

Record Name: Alley Closure Between Madison Ave. & Monroe Ave.

Description of Work: 15' Alley closure - 220' West of Bellevue Blvd. - Madison Ave. south to Monroe Ave.

Parent Record Number:

Address:

Owner Information

Primary

Owner Name

Ν

Owner Address Owner Phone

Data Fields

PREAPPLICATION MEETING

Name of DPD Planner

Date of Meeting

Pre-application Meeting Type

Chip Saliba
05/22/2023

Phone

GENERAL INFORMATION

Name of Street where closure will begin Madison Ave.

Name of Street where closure will end Monroe Ave.

Page 1 of 3 SAC 2023-003

GENERAL INFORMATION

What is the reason for the street closure?

Southern College of Optometry plans to purchase two properties from Alpha Omega located at 1193 & 1183 Madison. They will be vacated in early August and mid September respectively. For campus security purposes SCO requests to close the alley that connects Madison Ave. and Monroe Ave. as it serves no population other than the 1183 and 1193 properties being acquired by SCO.

4821

321.45

N/A

No

No

No

What is the total area of the right-of-way being

closed?

What is the overall length of the street closure?

Name of Street/Alley/ROW

Is this application in response to a citation from Construction Code Enforcement or Zoning

Letter?

If yes, please provide additional information

Is this application a time extension?

RELATED CASE INFORMATION

Previous Case Numbers

GIS INFORMATION

Central Business Improvement District Case Layer

Class

Downtown Fire District No

Historic District Land Use

Municipality

Overlay/Special Purpose District

Zoning State Route

Lot

Subdivision

Planned Development District Wellhead Protection Overlay District No

Data Tables

Property Owners

1183 Madison **Property Address:**

Property Owner Name: Alpha Omega Veterans Service same

Mailing Address (if

different than property

address):

1193 Madison Property Address:

Property Owner Name: Alpha Omega Veterans Services

1183 Madison

Mailing Address (if

different than property

SAC 2023-003 Page 2 of 3

address):

1166 E. Monroe Ave. **Property Address:**

Property Owner Name: National Retail Properties Inc.

Mailing Address (if

different than property

address):

kristin.furniss@NNNReit.com **Email Address:**

Contact Information

Name **Contact Type** TIM MCCASKILL **APPLICANT**

450 S. Orange Ave. Ste. 900, Orlando, FL 32801

Address

Phone

(901)761-2016

Fee Information Invoice # Fee Item Quantity Fees Status Balance Date Assessed 1491705 Right of Way 1 400.00 **INVOICED** 0.00 08/04/2023 Vacation/Closure Fee 1491705 Credit Card Use Fee (.026 1 10.40 **INVOICED** 0.00 08/04/2023

x fee)

Total Fee Invoiced: \$410.40 Total Balance: \$0.00

Payment Information

Payment Amount Method of Payment \$410.40 Credit Card

SAC 2023-003 Page 3 of 3



From the Desk of:

Tim McCaskill
Direct Dial: 901.821.4974

E-Mail: TimMcCaskill@ReavesFirm.com

August 4, 2023

Mr. Brett Ragsdale Zoning Administrator Memphis and Shelby County Division of Planning and Development 125 N. Main Street Memphis, TN 38103

LETTER OF INTENT SOUTHERN COLLEGE OF OPTOMETRY ALLEY CLOSURE

This application is for the closure of a 15' wide alley between Madison Avenue and Union Avenue West of Bellevue Boulevard. The alley terminates at both Madison and Union and doesn't serve anyone besides the adjoining property owners. The Southern College of Optometry owns or is purchasing all of the property on the East side of the alley and the North half of the property West of the alley. National Retail Properties, Inc. owns the remainder of the adjacent property. The closure will enhance security for the students and staff of the college.

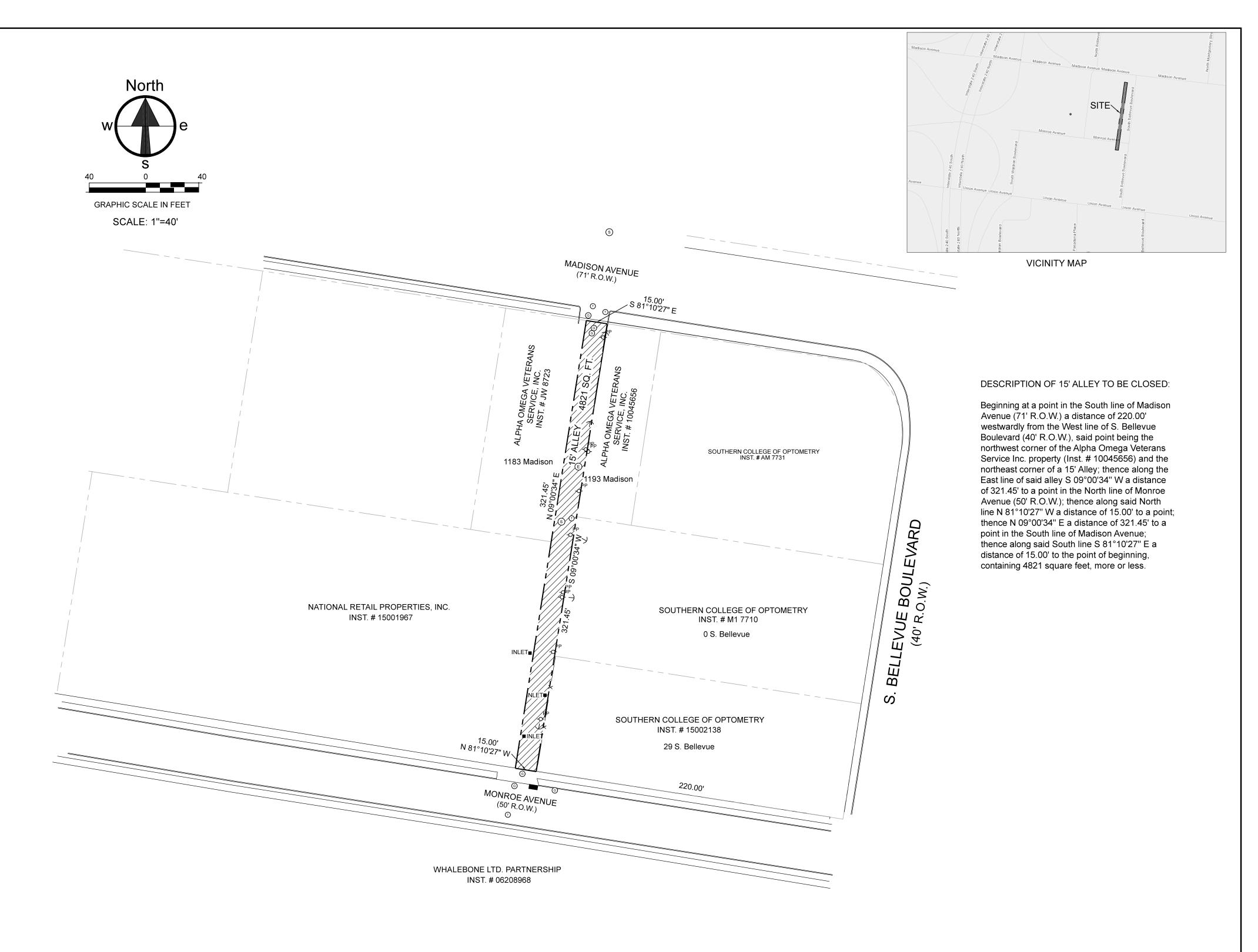
Owners: Southern College of Optometry 1245 Madison Avenue

Alpha Omega Veterans Service, Inc. 1183 Madison Avenue

National Retail Properties, Inc. 1166 Monroe Avenue

Consultants:
Marty Regan – Lewis Thomason Law Firm
mregan@lewisthomason.com
901-577-6143

Tim McCaskill – The Reaves Firm timmccaskill@reavesfirm.com 901-761-2016





6800 Poplar Avenue, Suite 101 Memphis, TN 38138 901,761,2016 Fax; 901,763,2847 www.ReavesFirm.com

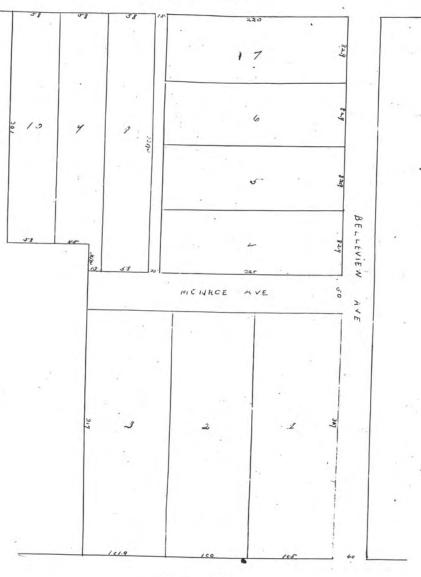
JOB # 23-0101

CLOSURE PLAT

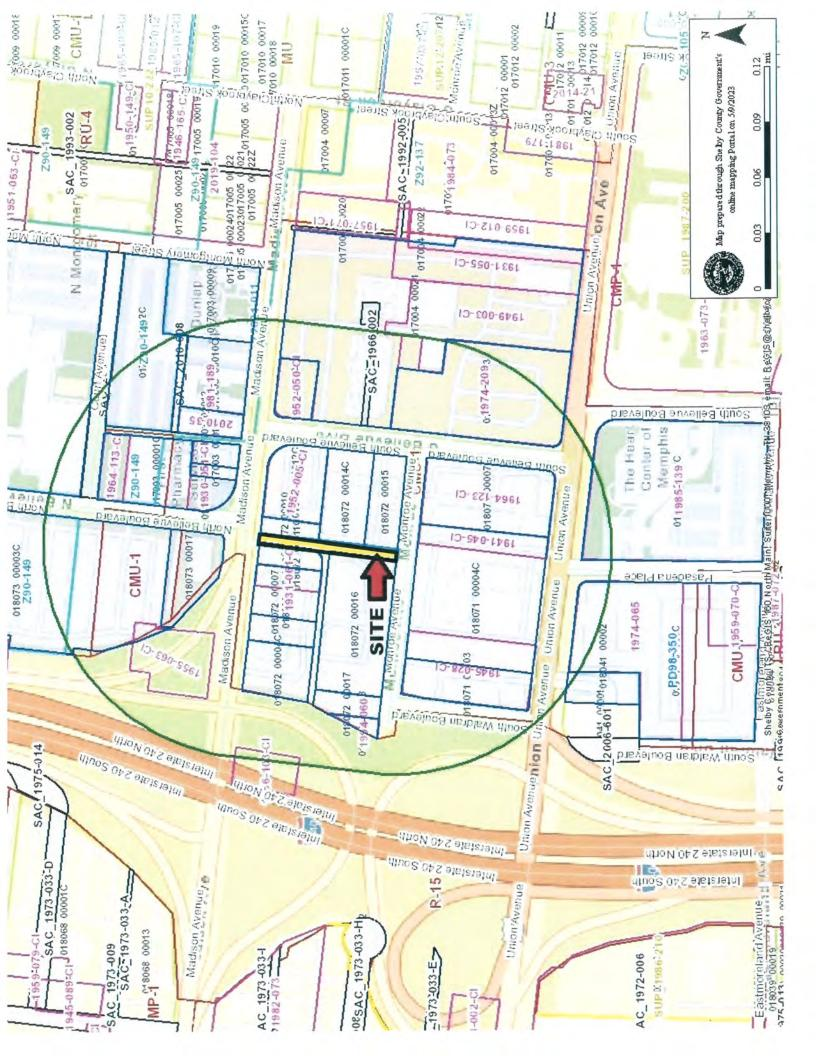
15' ALLEY BETWEEN MADISON AVE. & MONROE AVE.

16 / LEET BETWEEN WAR BIGGIT/ WE. G MOTHIGE / WE.					
CASE NUMBER:					
MEMPHIS, TENNESSEE	MEMPHIS, TENNESSEE				
NUMBER OF LOTS: N/A	0.11 ACRES	PARCEL: N/A			
APPLICANT: SOUTHERN COLLEG	SINEER: THE REAVES FIRM				
AUGUST 2023	SCALE: 1" =40'	SHEET 1 OF 1			

MADISON AVE



CHICH AVE



```
017002 00010C - MISSISSIPPI BOULEVARD CHRISTIAN CHURCH
017003 00012 - EZE CAPITAL LLC
017003 00014 - EZE CAPITAL LLC
018041 00002 - LONG MARK P & JUDY H
017003 00010C - JOHNSON WINFRED
018072 00014C - SOUTHERN COLLEGE OF OPTOMETRY
018072 00011C - ALPHA OMEGA VETERANS SERVICE INC
017003 00001C - MISSISSIPPI BOULEVARD CHRISTIAN CHURCH
017003 00002C - MISSISSIPPI BOULEVARD CHRISTIAN CHURCH
017003 00009 - JOHNSON ALDRED K
017003 00013 - TOTAL FOOTCARE INC OF TENNESSEE
018072 00004C - CLAY JAMES N IV & JENNIFER S
018072 00007 - PATEL MINESH
018072 00008C - PATEL MINESH
018072 00010 - ALPHA OMEGA VETERANS SERVICES INC
017004 00001 - SOUTHERN COLLEGE OF OPTOMETRY
017004 00021 - SOUTHERN COLLEGE OF OPTOMETRY
018072 00015 - SOUTHERN COLLEGE OF OPTOMETRY
017004 00023 - SOUTHERN COLLEGE OF OPTOMETRY
018041 00003C - MEMPHIS CENTER CITY REVENUE FINANCE CORP
018073 00003C - MISSISSIPPI BOULEVARD CHRISTIAN CHURCH
018072 00012C - SOUTHERN COLLEGE OF OPTOMETRY
018071 00007 - BHW UNION LLC
018072 00017 - 1160 UNION LLC
```

018042 00001C - MEDICAL CENTER ASSOCIATES LTD

018072 00016 - NATIONAL RETAIL PROPERTIES INC

018072 00018 - TVT I LLC

018073 00017 - HANGER PROSTHETICS & ORTHOTICS INC

018071 00004C - WHALEBONE LIMITED PARTNERSHIP

018071 00003 - 1160 UNION LLC



City Hall - 125 N. Main Street, Suite 468 - Memphis, Tennessee 38103 - (901) 636-6619

Property Owner's Affidavit

Memphis and Shelby County Unified Development Code Section 12.3.1

OWNER: Includes the holder of legal title as well as holders of any equitable interest, such as trust beneficiaries,
contract purchasers, option holders, lessees under leases having an unexpired term of at least ten years, and the like.
Whenever a statement of ownership is required by the Memphis and Shelby County Unified Development Code, full
disclosure of all legal and equitable interest in the property is required. Memphis and Shelby County Unified
Development Code Section 12.3.1.
I, Lewis N. Reich on PhD (Sign Name), state that I have read the definition of
'Owner" as outlined in the Memphis and Shelby County Unified Development Code Section 12.3.1 and hereby state
that (select applicable box):
I am the owner of record as shown on the current tax rolls of the county Assessor of Property; the mortgage holder of record as shown in the mortgage records of the county Register of Deeds; purchaser under a land contract; a mortgagee or vendee in possession; or I have a freehold or lesser estate in the premises
I have charge, care or control of the premises as trustee, agent, executor, administrator, assignee, receiver,
guardian or lessee (and have included documentation with this affidavit)
of the property located at 29 S. Bellevue & 0 S. Bellevue and further identified by Assessor's Parcel Number 018072 00015 & 018072 00014C, for which an application is being made to the Division of Planning and Development. Subscribed and sworn to (or affirmed) before me this 24th day of may in the year of 2023.



City Hall - 125 N. Main Street, Suite 468 - Memphis, Tennessee 38103 - (901) 636-6619

Property Owner's Affidavit

OWNER: Includes the holder of legal title as well as holders of any equitable interest, such as trust beneficiaries,

Memphis and Shelby County Unified Development Code Section 12.3.1

gnature of Notary Public

contract purchasers, option holders, lessees under leases having an unexpired term of at least ten years, and the like. Whenever a statement of ownership is required by the Memphis and Shelby County Unified Development Code, full disclosure of all legal and equitable interest in the property is required. Memphis and Shelby County Unified Development Code Section 12.3.1. (Print Name) (Sign Name) state that I have read the definition of "Owner" as outlined in the Memphis and Shelby County Unified Development Code Section 12.3.1 and hereby state that (select applicable box): I am the owner of record as shown on the current tax rolls of the county Assessor of Property; the mortgage holder of record as shown in the mortgage records of the county Register of Deeds; purchaser under a land contract; a mortgagee or vendee in possession; or I have a freehold or lesser estate in the premises I have charge, care or control of the premises as trustee, agent, executor, administrator, assignee receiver, STATE OF guardian or lessee (and have included documentation with this affidavit) TENNESSEE 1183 Madison Avenue and 1193 Madison Avenue of the property located at 018072 00010 & 018072 00011C,
My Commission Expires Aug. 3, 2025 and further identified by Assessor's Parcel Number for which an application is being made to the Division of Planning and Development.

THIS INSTRUMENT PREPARED BY:

E. WOODS WEATHERSBY EVANS & PETREE 81 MONROE AVENUE MEMPHIS, TENNESSEE 38103

WARRANTY DEED

THIS INDENTURE made and entered into this _______ day of ________, 1999, by and between Roberta Barbara Weinberger and Jeffrey Clark Weinberger, party of the first part, and Alpha Omega Veterans Services, Inc., party of the second part.

WITNESSETH: That for and in consideration of Ten Dollars (\$10.00) cash in hand paid, and other good and valuable consideration, the receipt of all of which is hereby acknowledged, the said party of the first part has bargained and sold and does hereby bargain, sell, convey and confirm unto the said party of the second part the following described real estate situated and being in Shelby County, Tennessee:

That certain real property described on Exhibit "A" attached hereto and incorporated herein by reference as if set forth verbatim.

Being all or a part of the property conveyed to party of the first part by Warranty Deed of record in Book 4048, page 55 in the aforesaid Register's Office.

TO HAVE AND TO HOLD the aforesaid real estate, together with all the appurtenances and hereditaments thereunto belonging or in any wise appertaining unto the said party of the second part, its heirs, successors and assigns in fee simple forever.

And the said party of the first part does hereby covenant with the said party of the second part that it is lawfully seized in fee of the aforedescribed real estate, that it has a good right to sell and convey the same: that the same is unencumbered except for restrictions and easements of record in Plat Book 3, Page 21 in the Register's Office of Shelby County, Tennessee, 2000 City of Memphis and Shelby County real property taxes which party of the second part assumes and agrees to pay, and all other restrictions and easements of record in the aforesaid Register's Office; and that the title and quiet possession thereto it will warrant and forever defend against the lawful claims of all persons.

It is the intent of Roberta Barbara Weinberger to convey her life estate interest in the real property described above and Jeffrey Clark Weinberger to convey his remainder interest in the real property described above to the party of the second part.

The word "party" as used herein shall mean "parties" if more than one person or entity be referred to, and pronouns shall be construed according to their proper gender and number according to the context hereof.

JW 8703

WITNESS the signature of the said party of the first part the day and year first above written.

Roberta Barbara Weinberger

Le Lay Class Line Lager

STATE OF TENNESSEE COUNTY OF SHELBY

On this 15th day of November, 1999, personally appeared before me Roberta Barbara Weinberger, to me known to be the person described in and who executed the foregoing instrument, and acknowledged that she executed the same as her free act and deed.

WITNESS my hand and seal, at office, this 15th day of Moranber, 1999.

Motary Public Kreicher

My Commission expires:

·11/aich 15, 2003

STATE OF TENNESSEE COUNTY OF SHELBY

On this 5th day of Leven bir, 1999, personally appeared before me Jeffrey Clark Weinberger, to me known to be the person described in and who executed the foregoing instrument, and acknowledged that he executed the same as his free act and deed.

WITNESS my hand and seal, at office, this Lith day of William 1999.

Notary Public) | Xxxcl

My Commission expires:

Natch 15, 3003

EXHIBIT "A"

JW 8723

Legal Description

That certain real property lying and being situated in the City of Memphis, Shelby County, Tennessee, and being more particularly described as follows:

Part of Lot 8, Bacigalupo Subdivision of Lots 64 and 65, Claybrook Subdivision, Plat Book 3, Page 197, in the Shelby County Register's Office, and being more particularly described as follows:

Beginning at a point in the south line of Madison Avenue, 235 feet westwardly from the intersection of the south line of Madison Avenue with the west line of Bellevue Boulevard as shown on said plat, said point being in the west line of a 15-foot alley; thence westwardly along the south line of Madison Avenue a distance of 58.0 feet to the northeast corner of Lot 9 of said subdivision; thence southwardly along the east line of said Lot 9 a distance of 149.0 feet to a point in the north line of an alley; thence eastwardly along said north line a distance of 33.0 feet to a point of curvature; thence on a curve to the left having a radius of 25 feet a distance of 39.27feet to a point in the northwest line of an alley; thence northeastwardly along said northwest line a distance of 124.0 feet to the point of beginning.

Tido Transfer
Warrusty Bood

D/G: 10 - HAZEL BILLS

TRANSFER VALUATION

TRANSFER VALUATION

TO TRANSFER TAX

TO TO FEE

REGISTER'S FEE

WALK THING FEE

TOTAL AMOUNT

STATE OF TERMESSEE, COUNTY OF SHELBY

Gary B. Batos, nesister

SHELBY COUNTY REGISTER OF DEEDS

99 DEC -7 AM 9: 42

JW8723

I, or we, hereby swear or affirm that, to the best of affiant's knowledge, information and belief, the actual consideration for this transfer or value of the property transferred, whichever is greater, is \$215,000.00, which amount is equal to or greater than the amount which the property transferred would command at a fair and voluntary sale.

Bartiano Monimo

Subscribed and sworn to before me this 16th day of

December , 19 99

My Commission expires:

 State Tax:
 \$

 Register's Fee:
 \$

 Recording Fee:
 \$

 Total:
 \$

New Property Owner:

Alpha Omega Veterans Services
1183 Madison
Memphis, Tn 38104

Property Address:

1183 Madison Avenue Memphis, TN

Tax Parcel No. 180-072-00010

Send Tax Bills to:
Alpha Omega Veterans Services
1183 Madison
Memphis, TN, 38104

After Recording, Return To:

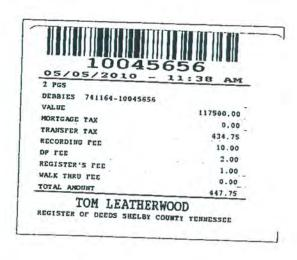
William T. Maxwell Jr. Bethea, Maxwell & Waddell 1789 Kirby Parkway, Suite 2 Memphis, Tennessee 38138



Tom Leatherwood

Shelby County Register

As evidenced by the instrument number shown below, this document has been recorded as a permanent record in the archives of the Office of the Shelby County Register.



This Instrument Prepared by & returned to: L. Christian Harrell, III, Attorney 1193 Madison Avenue Memphis, TN 38104

WARRANTY DEED

THIS INDENTURE, made and entered into this the 30th day of April, 2010, by and between Herschel L. Rosenberg and wife, Frances A. Rosenberg, party of the first part, and Alpha Omega Veterans Service, Inc., a corporation, duly established under the laws of the State of Tennessee, party of the second part.

WITNESSETH: That for and in consideration of Ten Dollars (\$10.00) cash in hand paid and other good and valuable consideration, the receipt of which is hereby acknowledged, the said party of the first part has bargained and sold and does hereby bargain, sell, convey and confirm unto the said party of the second part the following described real estate situated and being in the City of Memphis, County of Shelby, State of Tennessee:

Part of Lots 6 and 7, Bacigalupo and Montedonico Subdivision of Lots 64 and 65 of Claybrook Subdivision as recorded in Plat Book 3, Page 21 in the Register's Office of Shelby County, and being more particularly described as follows:

Beginning at a point in the south line of Madison Avenue, said point being 181.20 feet west of the west line of Bellevue Boulevard; thence South 00 degrees 16 minutes 12 seconds West a distance of 71.98 feet to an iron pin found; thence South 00 degrees 06 minutes 36 seconds West a distance of 65.80 feet to the north edge of a building; thence North 89 degrees 29 minutes 05 seconds West a distance of 38.80 feet to the east line of an alley; thence North 00 degrees 06 minutes 36 seconds East along said east line a distance of 137.50 feet to the south line of Madison Avenue; thence South 89 degrees 53 minutes 28 seconds East along said south line a distance of 39.00 feet to the point of beginning.

This being the same property conveyed to the parties of the first part by Warranty Deed of record as Instrument Number 08049741 as recorded in the Register's Office of Shelby County, Tennessee.

Tax ID # 018072-00011

TO HAVE AND TO HOLD the aforesaid real estate together with all the appurtenances and hereditaments thereunto belonging or in any wise appertaining to unto the said party of the second part his heirs and assigns in fee simple forever.

And the said parties of the first part does hereby covenant with the said party of the second part that it is lawfully seized in fee of the aforedescribed real estate that parties of the first part has a good right to sell and convey the same. The parties of the first part futher covenants that the same is unencumbered, except for 2010 property taxes, not yet due and payable, of which the Grantee assumes and agrees to pay and Land Use Restrictions as set forth in instrument number 04184401 and subject to Subdivision Restrictions, Building Lines and Easements of record if any, and that the title and quiet possession thereto they will warrant and forever defend against the lawful claims of all persons.

The word "party" as used herein shall mean "parties" if more than one person or entity be referred to, and pronouns shall be construed according to their proper gender and number according to the context hereof.

WITNESS the signature of the said parties of the first part the day and year first above written. HERSCHELL ROSENBERG STATE OF TENNESSEE COUNTY OF SHELBY: Before me, a Notary Public in and for said state and county, duly commissioned and qualified, personally appeared Herschel L. Rosenberg and Frances A. Rosenberg to me known to be the persons described in and who executed the foregoing Instrument and acknowledged that they executed the same for the purposes therein contained. WITNESS my hand and Notarial Seal this 30 day of 4011, 2010. My commission expires: I, or we hereby swear or affirm that, to the best of affient's knowledge, information, and belief, the actually consideration for this transfer of valuable property transferred, whichever is greater is \$117,500.00. SUBSCRIBED AND SWORN BEFORE, me this the 30th day of April, 2010. COMMISSION EXPIRES Property Address: 1193 Madison Avenue Memphis, TN 38104 Mail Tax Bills to: ALDAR ONICON VETCLONS SERVICOS, IM.
1183 MADISON AVE. MEMPHIS TN 38104 Owner's Name and Address: apple Broage Veteran Servisor, Inc. 1183 Maduén avenue Menplan, TN 38104



As evidenced by the instrument number shown below, this document has been recorded as a permanent record in the archives of the Office of the Shelby County Register.



This Warranty Deed is being re-record to include Exhibit A/

WARRANTY DEED

THIS INDENTURE, made and entered into this 15 day of October, 2014, by and between Thomas H. Turner, an unmarried man, Nancy Drummond Cook and George Albert Cook, Trustees of the Nancy Drummond Cook Revocable Living Trust, dated September 30, 2003, and Robert Michael Shreve, a married man, party of the first part, and Southern College of Optometry, a Tennessee Nonprofit Corporation, party of the second part.

WITNESSETH: That for and in consideration of Ten Dollars (\$10.00), cash in hand paid, and other good and valuable considerations, the receipt of which is hereby acknowledged, the said party of the first part has bargained and sold and does hereby bargain and sell, convey and confirm unto the said party of the second part, the following described real estate, situated and being in the County of Shelby, State of Tennessee:

Lot 4, Bacigalupo Subdivision (unrecorded) in Memphis, Shelby County, Tennessee and being more further described hereon:

Beginning at a found iron pin at the intersection of the west line of South Bellevue Boulevard with the north line of Monroe Avenue; thence North 89 degrees 07 minutes 24 seconds West along said north line of Monroe Avenue a distance of 219.77 feet (called 220) to a found chisel mark in the east line of an alley; thence North 00 degrees 59 minutes 13 seconds East along said east line a distance of 82.90 feet to a found iron pin (bent); thence South 89 degrees 07 minutes 24 seconds East a distance of 219.77 feet (called 220) to a found iron pin in the west line of South Bellevue Boulevard; thence South 00 degrees 59 minutes 13 seconds West along said west line a distance of 82.90 feet to the point of beginning. As shown on survey completed by Campbell Surveying Co. Inc. dated 09/23/2013, attached as Exhibit A.

Being the same property conveyed to Gilbert N. Drummond and Thomas H. Turner by Warranty Deed of record in Instrument No. P4-1369, corrected in P4-8538 in said Register's Office. Gilbert N. Drummond subsequently conveyed an undivided ¼ interest to his former spouse, Nancy N. Drummond (now known as Nancy Drummond Cook), retaining an undivided ¼ interest by Quit Claim Deed of record in Instrument No. Z8-6272. Nancy Drummond Cook subsequently conveyed her entire ¼ interest to Nancy Drummond Cook and George Albert Cook, Trustees of the Nancy Drummond Cook Revocable Living Trust, dated September 30, 2003 by Warranty Deed of record in Instrument No. 03209658. Gilbert N. Drummond died testate on November 29, 2012, devising his entire estate to Robert Michael Shreve pursuant to his Last Will and Testament admitted to probate in the Chancery Court of Hardin County, Tennessee, under Cause No. PR 140.

Robert Michael Shreve herein further warrants and covenants that the above-described property is not the principal residence of either himself or his present spouse.

TO HAVE AND TO HOLD the aforesaid real estate together with all the appurtenances and hereditaments thereunto or in any wise unto the said party of the second part, her heirs, successors and assigns in fee simple forever.

The said party of the first part does hereby covenant with the said party of the second part that they are lawfully seized in fee of the aforedescribed real estate; that they have good right to sell and convey the same; that the same is unencumbered except for subdivision restrictions, building lines and easements of record in Plat Book 3, Page 21; amended and restated charter of record in Instrument No. 02168492; and 2015 City of Memphis and 2015 Shelby County taxes, not yet due and payable, which the party of the second part hereby assumes and agrees to pay, and that the title and quiet possession thereto they will warrant and forever defend against the lawful claims of all persons.

The word "party" as used herein shall mean "parties" if more than one person or entity be referred to, and pronouns shall be construed according to their proper gender and number according to the context thereof.

WITNESS the signature of the parties written.	s of the first part the day and year first above
written.	. 1
	Themas N. Turner
	Thomas H. Turner
	4. 01 111
	nancy Grummond Cook
	Nancy Drummond Cook, Trustee of the
	Nancy Drummond Cook Revocable Living Trust, dated September 30, 2003
	Living Trust, dated September 50, 2003
	Three Whit Cook
	George Albert Cook, Trustee of the
1	Nancy Drummond Cook Revocable
	Living Trust, dated September 30, 2003
	Robert Michael Shave
	Robert Michael Shreve
	ACOUNT MAINTAIN ONLOTE
STATE OF Leunessee	
COUNTY OF	
On this 15th day of October	, 2014, before the undersigned, a Notary
Public within and for said state and county. d	uly commissioned and qualified, personally appeared,
Thomas H. Turner, to me known to be the	persons described in and who executed the foregoing
	ted the same for the purposes therein contained.
WITNIECO hand and Marriel Co	detaffice this 15 down of A-46.
WITNESS my hand and Notarial Sea	at other this 1/2 day of,
7. <u>7. 11.</u>	A VAM THE SHIP OUN HOOGHING
a de la companya de l	STATE STATE
My Commission Expires: 1-31-16	NOTARY PUBLIC OF
	* TENNESSEE *
STATE OF Levene 1100-	PUBLIC
STATE OF <u>Servessee</u> COUNTY OF <u>Shelly</u>	Comment of the second second
	SOVEXPIRES JANUAR
On this 65 day of October	, 20 14, before the undersigned, a Notary
	luly commissioned and qualified, personally appeared, ert Cook, Trustees of the Nancy Drummond Cook
	30, 2003, to me known to be the persons described in
and who executed the foregoing instrument, a	and acknowledged that they executed the same for the
purposes therein contained.	
NUTSUEGO I I N I C.	1 4 55 white (5 down of Dotthon
2014. WIINESS my hand and Notarial Sea	al at office this 15 day of Odober ATUAN A HARMINGOLN HOOGHING
20.1.	1 THE COLN HOOGHING
13111	VIVI VI VIACANI
My Commission Expires: 1-31-16	NOTARY PUBLIC OF TENNESSEE
	NOTARY
STATE OF Jennessee COUNTY OF Shelly	PUBLIC
COUNTY OF Sheller	Sall Land Continued and Contin
- H A . I	OV EXPIRES WHO
On this 15 day of Uctobe	, 2014, before the undersigned, a Notary
	duly commissioned and qualified, personally appeared, be the persons described in and who executed the
	at they executed the same for the purposes therein
contained.	and the same of th
2.2011.00.2014	A 16-
WITNESS my hand and Notarial Sea	al at office this 13 day of Uctaber
20 <u>77</u> .	al at office this 15 day of October
	al at office this 15 day of October May of October White the state of the state o
and the second s	I A THE THE THE THE TANK A THE TA
My Commission Expires: (-31-16	
My Commission Expires: (-34-16	NOTARY PUBLIC OF TENNESSEE *
My Commission Expires: (-34-16	
My Commission Expires: 1-34-16	
My Commission Expires: (-34-16	

Tom Leatherwood, Shelby County Register of Deeds: Instr. # 15002138

(FOR RECORDING DATA ONLY)

I hereby swear or affirm that, to the best of affiant's knowledge, information and belief, the actual consideration for this transfer or value of the property transferred, whichever is greater, is \$225,000.00 which amount is equal to or greater than the amount which the property transferred would command at a fair and voluntary sale.

Affiant Jalasque

Subscribed and sworn to before me this 15th day of October

My Commission Expires:

STATE WOTARY PUBLI

OF TENNESSEE NOTARY PUBLIC

My Commission Expires 03/23/2016

Property Address:

29 S. Bellevue Blvd.

Memphis, TN 38104

Tax Parcel ID#:

018-072-00015

Owner's Name and Address:

Southern College of Optometry

1245 Madison Avenue

Memphis, TN 38104

Mail Tax Bills to:

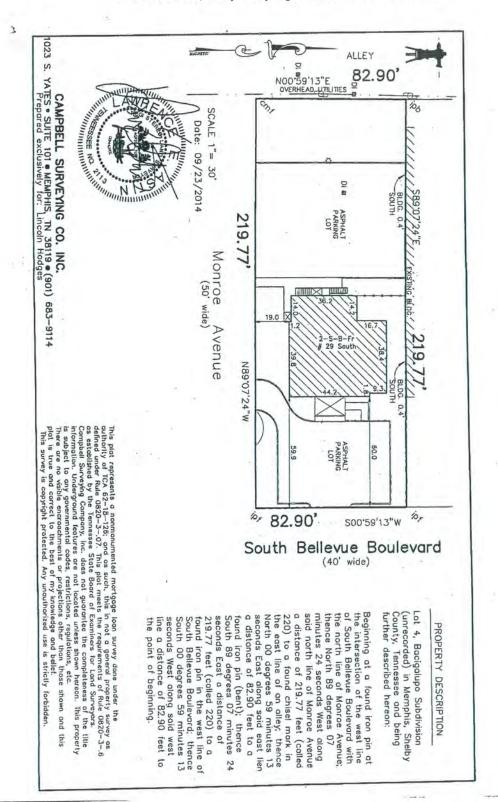
Southern College of Optometry

1245 Madison Avenue

Memphis, TN 38104


THIS INSTRUMENT PREPARED BY: Lincoln Hodges, Attorney, 2294 Germantown Rd. S., Germantown, TN 38138, 901-754-6440

After recording, return to: J. Martin Regan, Jr; One Commerce Square, 29th Floor 40 South Main Memphis, TN 38103





As evidenced by the instrument number shown below, this document has been recorded as a permanent record in the archives of the Office of the Shelby County Register.





As evidenced by the instrument number shown below, this document has been recorded as a permanent record in the archives of the Office of the Shelby County Register.

15001967 01/07/2015 - 02:52 PM

5 PGS	
TAMMY	1286525 - 15001967
VALUE	0.00
MORTGAGE TAX	0.00
TRANSFER TAX	0.00
RECORDING FEE	25.00
DP FEE	2.00
REGISTER'S FEE	0.00
WALK THRU FEE	0.00
TOTAL AMOUNT	27.00

TOM LEATHERWOOD

REGISTER OF DEEDS SHELBY COUNTY TENNESSEE

This Instrument was prepared by and should be returned to: Send Tax Bills To:

Parcel No .:

Christopher P. Tessitore, Esquire National Retail Properties, Inc. 450 S. Orange Avenue, Suite 900 Orlando, Florida 32801 National Retail Properties, Inc. Attn.: Senior VP-Asset Management 450 S. Orange Avenue, Suite 900 Orlando, Florida 32801 018072 00016

QUIT CLAIM DEED

THIS QUIT-CLAIM DEED, executed this 30th day of December, 2014, by NATIONAL RETAIL PROPERTIES, LP, a Delaware limited partnership, whose address is 450 S. Orange Ave., Suite 900, Orlando, Florida 32801, first party, to NATIONAL RETAIL PROPERTIES, INC., a Maryland corporation, whose address is 450 S. Orange Ave., Suite 900, Orlando, Florida 32801, second party;

WITNESSETH:

THAT the said first party, for and in consideration of the sum of ZERO AND NO/100 DOLLARS (\$0.00) cash, and other good and valuable consideration in hand paid by the said second party, the receipt whereof is hereby acknowledged, does hereby remise, release and quitclaim unto the said second party forever, all the right, title, interest, claim and demand which the said first party has in and to the following described lot, piece or parcel of land, situate, lying and being in the County of Shelby, State of Tennessee, to wit:

See Exhibit "A" attached hereto and made a part hereof, and being the same property conveyed by deed recorded at Inst. No. 11126576.

[REMAINDER OF PAGE INTENTIONALLY LEFT BLANK]

IN WITNESS WHEREOF, the said first party has hereunto set its hand and seal on the

Signed, sealed and delivered in the presence of: NATIONAL RETAIL PROPERTIES, LP. a Delaware limited partnership By: NNN GP Corp., a Delaware corporation Printed Name: as general partner Printed Name Christopher P. Tessitos Title: Executive Vice President STATE OF FLORIDA COUNTY OF ORANGE The foregoing instrument was acknowledged before me this Christopher P. Tessitore day of December, 2014, as Executive Vice President of NNN GP Corp., a by Delaware corporation, as general partner of NATIONAL RETAIL PROPERTIES, LP, a Delaware limited partnership, on behalf of said limited partnership. He is personally known to me. (NOTARY SEAL) Notary Public-State of Florida Print Name: Debra Dahmayski DEBRAL DABROWSKI Commission No.: MY COMMISSION # FF 153435 Commission Expires: EXPIRES: November 8, 2018

day and year first above written.

STATE OF FLORIDA COUNTY OF ORANGE

I hereby swear or affirm that the actual consideration for this transfer is ZERO AND NO/100 DOLLARS (\$0.00).

Signed, sealed and delivered in the presence of:

Printed Name: Dehva Dahroweld

Printed Name: Kella Schaible

NATIONAL RETAIL PROPERTIES, LP, a Delaware limited partnership

By: NNN GP Corp., a Delaware corporation as general partner

Title: Executive Vice President

STATE OF FLORIDA COUNTY OF ORANGE

The foregoing instrument was acknowledged before me this day of December, 2014, by as Executive Vice President of NNN GP Corp., a Delaware corporation, as general partner of NATIONAL RETAIL PROPERTIES, LP, a Delaware limited partnership, on behalf of said limited partnership. He is personally known to me.

(NOTARY SEAL)



Notary Public-State of Florida
Print Name:

Debra Dabrowski

Commission No.:

Commission Expires: ___

EXHIBIT "A"

BEING PART OF LOTS 8, 9 AND 10 OF BACIGALUPO SUBDIVISION AS RECORDED IN PLAT BOOK 3, PAGE 21 AND LOTS 14, 15, AND 16 OF SNEED'S WOODLAND PLACE SUBDIVISION AS RECORDED IN PLAT BOOK 203, PAGE 76, ALL IN THE SHELBY COUNTY REGISTER'S OFFICE AND BEING MORE PARTICULARLY DESCRIBED AS FOLLOWS:

BEGINNING AT A POINT IN THE NORTH LINE OF MONROE AVENUE (50 FOOT R/W), SAID POINT BEING 101.00 FEET EAST OF THE EAST LINE OF INTERSTATE HIGHWAY 240 AND IN THE LINE DIVIDING LOTS 13 AND 14; THENCE NORTH 00 DEGREES 19 MINUTES 00 SECONDS EAST ALONG THE LINE DIVIDING LOTS 13 AND 14 A DISTANCE OF 162.60 FEET TO A POINT IN THE SOUTH OF AN ALLEY (10 FEET WIDE); THENCE NORTH 90 DEGREES 00 MINUTES 00 SECONDS EAST ALONG SAID SOUTH LINE A DISTANCE OF 332.00 FEET TO A POINT (COTTON PICKER SPINDLE SET) IN THE WEST LINE OF AN ALLEY (15 FEET WIDE); THENCE SOUTH 00 DEGREES 19 MINUTES 00 SECONDS WEST ALONG SAID WEST LINE A DISTANCE OF 162.60 FEET TO A POINT IN THE NORTH LINE OF MONROE AVENUE (COTTON PICKER SPINDLE SET); THENCE NORTH 90 DEGREES 00 MINUTES 00 SECONDS WEST A DISTANCE OF 332.00 FEET TO THE POINT OF BEGINNING.

Certificate of Authenticity

and/or the custodian of the electronic registration herewith and that this	, do hereby make oath that I am a licensed attorney ronic version of the attached document tendered for s is a true and correct copy of the original document authenticated according to law.
	Signature
State of Williams	
	, a notary public for this who acknowledges that this ment is true and correct and whose signature I have witnessed.
Mbush	
My Commission Expires: 7-15	Notary's Signature
	<u>, γ</u>
Notary's Seal (If on paper)	

M. BURTON Notary Public—Arizona Maricopa County Expires 09/15/2016

DESCRIPTION OF 15' ALLEY TO BE CLOSED:

Beginning at a point in the South line of Madison Avenue (71' R.O.W.) a distance of 220.00' westwardly from the West line of S. Bellevue Boulevard (40' R.O.W.), said point being the northwest corner of the Alpha Omega Veterans Service Inc. property (Inst. # 10045656) and the northeast corner of a 15' Alley; thence along the East line of said alley S 09%%D00'34" W a distance of 321.45' to a point in the North line of Monroe Avenue (50' R.O.W.); thence along said North line N 81%%d10'27" W a distance of 15.00' to a point; thence N 09%%D00'34" E a distance of 321.45' to a point in the South line of Madison Avenue; thence along said South line S 81%%D10'27" E a distance of 15.00' to the point of beginning, containing 4821 square feet, more or less

EZE CAPITAL LLC EZE CAPITAL LLC MISSISSIPPI BOULEVARD 1210 MADISON AVE 1210 MADISON AVE **CHRISTIAN CHURCH** MEMPHIS TN 38104 MEMPHIS TN 38104 PO BOX 3005 MEMPHIS TN 38173 SOUTHERN COLLEGE OF OPTOMETRY JOHNSON WINFRED LONG MARK P & JUDY H 1245 MADISON AVE 1220 MADISON AVE 2316 S GERMANTOWN RD **MEMPHIS TN 38104 GERMANTOWN TN 38138** MEMPHIS TN 38104 MISSISSIPPI BOULEVARD MISSISSIPPI BOULEVARD ALPHA OMEGA VETERANS SERVICE CHRISTIAN CHURCH CHRISTIAN CHURCH 1183 MADISON AVE PO BOX 3005 PO BOX 3005 MEMPHIS TN 38104 **MEMPHIS TN 38173 MEMPHIS TN 38173 CLAY JAMES N IV & JENNIFER S** TOTAL FOOTCARE INC OF TENNESSEE JOHNSON ALDRED K 1157 MADISON AVE PO BOX 770385 1005 JARRELL RD MEMPHIS TN 38104 MC KENZIE TN 38201 MEMPHIS TN 38177 ALPHA OMEGA VETERANS SERVICES PATEL MINESH PATEL MINESH 1183 MADISON AVE 1177 MADISON AVE 1541 SYCAMORE VIEW MEMPHIS TN 38104 MEMPHIS TN 38134 MEMPHIS TN 38104 SOUTHERN COLLEGE OF OPTOMETRY SOUTHERN COLLEGE OF OPTOMETRY SOUTHERN COLLEGE OF OPTOMETRY 1245 MADISON AVE GENERAL DELIVERY 1245 MADISON AVE MEMPHIS TN 38101 MEMPHIS TN 38104 MEMPHIS TN 38104 MISSISSIPPI BOULEVARD MEMPHIS CENTER CITY SOUTHERN COLLEGE OF OPTOMETRY CHRISTIAN CHURCH REVENUE FINANCE CORP 1245 MADISON AVE 220 E 42ND ST 27TH PO BOX 3005 **MEMPHIS TN 38104 MEMPHIS TN 38173 NEW YORK NY 10017** 1160 UNION LLC SOUTHERN COLLEGE OF OPTOMETRY **BHW UNION LLC** 2400 POPLAR AVE 220 PO BOX 150262 1245 MADISON AVE **MEMPHIS TN 38112 NASHVILLE TN 37215** MEMPHIS TN 38104 TVTILLC MEDICAL CENTER ASSOCIATES LTD NATIONAL RETAIL PROPERTIES INC 495 TENNESSE ST 152 450 S ORANGE AVE 900 100 PEABODY PL 1400 **MEMPHIS TN 38103 ORLANDO FL 32801 MEMPHIS TN 38103**

WHALEBONE LIMITED PARTNERSHIP

1 PAGE AVE 215

ASHEVILLE NC 28801

HANGER PROSTHETICS & ORTHOTICS

10910 DOMAIN DR 300

AUSTIN TX 78758

1160 UNION LLC

2400 POPLAR AVE 220

MEMPHIS TN 38112

Tim McCaskill
The Reaves Firm, Inc.
6800 Poplar Ave. Suite 101
Memphis, TN 38138

MARTY REGAN
29th FLOOR, ONE COMMERCE SQUARE
40 SOUTH MAIN ST.
MEMPHIS, TN 38103

CITY OF MEMPHIS COUNCIL AGENDA CHECK OFF SHEET ONE ORIGINAL Planning & Development ONLY STAPLED | **DIVISION TO DOCUMENTS Planning & Zoning** COMMITTEE: 7/11/2023 DATE **PUBLIC SESSION:** 7/11/2023 DATE ITEM (CHECK ONE) X RESOLUTION REQUEST FOR PUBLIC HEARING ORDINANCE ITEM DESCRIPTION: Resolution pursuant to Chapter 9.6 of the Memphis and Shelby County Unified Development Code approving a planned development at the subject property located at 3337 Overton Crossing St., known as case PD 23-09 **CASE NUMBER:** PD 23-09 LOCATION: 3337 Overton Crossing St. **COUNCIL DISTRICTS:** District 7 and Super District 8 – Positions 1, 2, and 3 **OWNER/APPLICANT:** Cash America Central, Inc. SR Consulting REPRESENTATIVE: **EXISTING ZONING:** Commercial Mixed Use – 1 (CMU-1) New planned development and outline plan conditions to allow the expansion of an existing pawn shop at 3337 **REQUEST:** Overton Crossing St. +/-0.543 acres AREA: **RECOMMENDATION:** The Division of Planning and Development recommended Rejection The Land Use Control Board recommended Approval with conditions RECOMMENDED COUNCIL ACTION: Public Hearing Not Required Hearing – <u>July 11, 2023</u> **PRIOR ACTION ON ITEM:** APPROVAL - (1) APPROVED (2) DENIED 06/8/2023 DATE (1) Land Use Control Board ORGANIZATION - (1) BOARD / COMMISSION (2) GOV'T. ENTITY (3) COUNCIL COMMITTEE **FUNDING:** REQUIRES CITY EXPENDITURE - (1) YES (2) NO AMOUNT OF EXPENDITURE REVENUE TO BE RECEIVED SOURCE AND AMOUNT OF FUNDS **OPERATING BUDGET** CIP PROJECT # FEDERAL/STATE/OTHER ADMINISTRATIVE APPROVAL: **DATE POSITION** PLANNER III DEPUTY ADMINISTRATOR

ADMINISTRATOR

COMPTROLLER

CITY ATTORNEY

FINANCE DIRECTOR

COMMITTEE CHAIRMAN

DIRECTOR (JOINT APPROVAL)

CHIEF ADMINISTRATIVE OFFICER



Memphis City Council Summary Sheet

PD 23-09

RESOLUTION PURSUANT TO CHAPTER 9.6 OF THE MEMPHIS AND SHELBY COUNTY UNIFIED DEVELOPMENT CODE APPROVING A PLANNED DEVELOPMENT AT THE SUBJECT PROPERTY LOCATED AT 3337 OVERTON CROSSING STREET, KNOWN AS CASE PD 23-09

- This item is a resolution with conditions to allow a new planned development and outline plan conditions to allow the expansion of an existing pawn shop at 3337 Overton Crossing Street; and
- This resolution, if approved with conditions, will supersede the existing zoning for this property; and
- The item may require future public improvement contracts.

LAND USE CONTROL BOARD RECOMMENDATION

At its regular meeting on *Thursday, June 8, 2023*, the Memphis and Shelby County Land Use Control Board held a public hearing on the following application:

CASE NUMBER: PD 23-09

LOCATION: 3337 Overton Crossing St.

COUNCIL DISTRICTS: District 7 and Super District 8 – Positions 1, 2, and 3

OWNER/APPLICANT: Cash America Central, Inc.

REPRESENTATIVE: SR Consulting

EXISTING ZONING: Commercial Mixed Use – 1 (CMU-1)

REQUEST: New planned development and outline plan conditions to allow the

expansion of an existing pawn shop at 3337 Overton Crossing St.

AREA: +/-0.543 acres

The following spoke in support of the application: Cindy Reaves

The following spoke in opposition the application: Anthony Anderson

The Land Use Control Board reviewed the application and the staff report. A motion was made and seconded to recommend approval with conditions.

The motion passed by a vote of 4-2 with one member abstaining on the regular agenda.

Respectfully,

Seth Thomas

Planner III

Land Use and Development Services
Division of Planning and Development

chilan

Cc: Committee Members

File

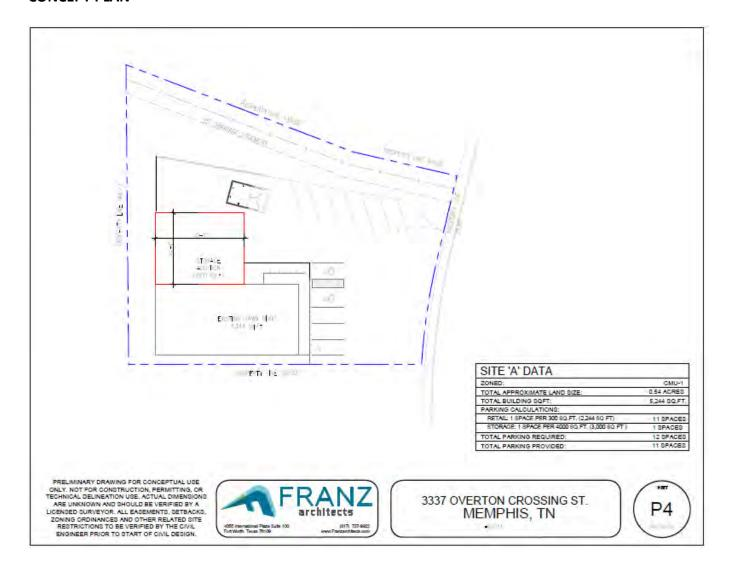
PD 23-09 CONDITIONS

Outline Plan Conditions

- Uses Permitted:
 - A. Any use permitted in the CMU-1 District including a Pawn Shop. No Payday loans, Title loan or Flexible loans permitted. The hours of operation will be 10 AM to 6 PM Monday through Friday and 10 AM to 5 PM Saturday. The business is not open on Sundays.
 - No sale of guns or ammunition permitted.
- II. Bulk Regulations: The bulk regulations of the CMU-1 District shall apply.
- III. Access, Parking and Circulation:
 - A. The design and location of curb cuts shall be subject to review and approval by the City Engineer.
 - B. Any existing nonconforming curb cuts shall be modified to meet current City Standards or closed with curb, gutter and sidewalk.
 - C. All existing sidewalks and curb openings along the frontage of this site shall be inspected for ADA compliance. The developer shall be responsible for any reconstruction or repair necessary to meet City standards.
- IV. Landscaping, Screening & Lighting:
 - All refuse containers shall be completed screened from view from all adjacent properties and public roads.
 - B. All outdoor lighting shall be directed downward to the extent possible and shall not glare into public rights-of-way or onto adjacent properties.
 - C. All required landscaping and screening shall not conflict with any easements and shall not be placed on any sewer or drainage easements.
 - A Landscape plan shall be recorded with the final plat.
- V. Signs:
 - Attached and detached signs shall be permitted in accordance with CMU-1 District regulations.

- VI. The Land Use Control Board may modify the bulk, access, parking, landscaping and sign requirements if equivalent alternatives are presented.
- VII. A final plan for recording shall be filed within five (5) years of approval by the Memphis City Council. The Land Use Control Board may grant extensions at the request of the applicant.
- VIII. Any final plan shall include the following:
 - The Outline Plan Conditions.
 - B. A Standard Subdivision Contract, if necessary, as required in Section 5.5 of Unified Development Code for any needed public improvements.
 - C. The exact location and dimensions, including height of all buildings or buildable areas, parking areas, and drives.
 - D. The number of employee parking, loading and docking spaces.
 - E. The location and ownership, whether public or private of any easement(s).
 - F. The one-hundred (100) year flood elevation.
 - G. All commons, open areas, lakes, drainage detention facilities, private streets, private sewers and private drainage systems shall be owned and maintained by a Property Owner's Association. A statement to this effect shall appear on the final plan.
 - H. Landscape Plan and elevations shall be recorded with the final plat.

CONCEPT PLAN



RESOLUTION PURSUANT TO CHAPTER 9.6 OF THE MEMPHIS AND SHELBY COUNTY UNIFIED DEVELOPMENT CODE APPROVING A PLANNED DEVELOPMENT AT THE SUBJECT PROPERTY LOCATED AT 3337 OVERTON CROSSING STREET, KNOWN AS CASE NUMBER PD 23-09

WHEREAS, Chapter 9.6 of the Memphis and Shelby County Unified Development Code, being a section of the Joint Ordinance Resolution No. 5367, dated August 10, 2010, authorizes the Council of the City of Memphis to grant a planned development for certain stated purposes in the various zoning districts; and

WHEREAS, the Cash America Central Inc. filed an application with the Memphis and Shelby County Division of Planning and Development to allow a new planned development and outline plan conditions to allow the expansion of an existing pawn shop and

WHEREAS, the Division of Planning and Development has received and reviewed the application in accordance with procedures, objectives and standards for planned developments as set forth in Chapter 9.6 with regard to the proposed development's impacts upon surrounding properties, availability of public facilities, both external and internal circulation, land use compatibility, and that the design and amenities are consistent with the public interest; and has submitted its findings and recommendation subject to outline plan conditions concerning the above considerations to the Memphis and Shelby County Land Use Control Board; and

WHEREAS, a public hearing in relation thereto was held before the Memphis and Shelby County Land Use Control Board on June 8, 2023, and said Board has submitted its findings and recommendation subject to outline plan conditions concerning the above considerations to the Council of the City of Memphis; and

WHEREAS, the Council of the City of Memphis has reviewed the aforementioned application pursuant to Tennessee Code Annotated Section 13-4-202(B)(2)(B)(iii) and has determined that said development is consistent with the Memphis 3.0 General Plan; and

WHEREAS, the Council of the City of Memphis has reviewed the recommendation of the Land Use Control Board and the report and recommendation of the Division of Planning and Development and has determined that said development meets the objectives, standards and criteria for a special use permit, and said development is consistent with the public interests.

NOW, THEREFORE, BE IT RESOLVED, BY THE COUNCIL OF THE CITY OF MEMPHIS, that, pursuant to Chapter 9.6 of the Memphis and Shelby County Unified Development Code, a planned development is hereby granted in accordance with the attached outline plan conditions.

BE IT FURTHER RESOLVED, that the requirements of said aforementioned clause of the Unified Development Code shall be deemed to have been complied with; that the outline plan shall bind the applicant, owner, mortgagee, if any, and the legislative body with respect to the contents of said plan; and the applicant and/or owner may file a final plan in accordance with said outline plan and the provisions of Section 9.6.11 of the Unified Development Code.

ATTEST:

Division of Planning and Development

– Land Use and Development Services

– Office of Construction Enforcement CC:

Outline Plan Conditions

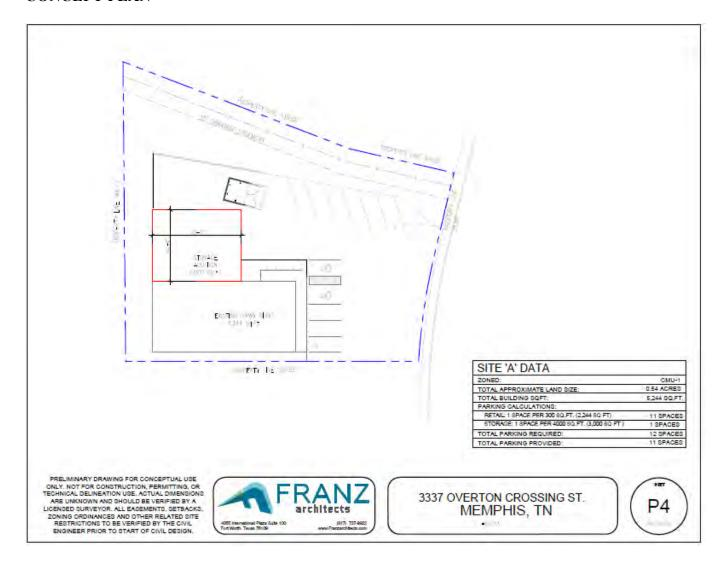
- Uses Permitted:
 - A. Any use permitted in the CMU-1 District including a Pawn Shop. No Payday loans, Title loan or Flexible loans permitted. The hours of operation will be 10 AM to 6 PM Monday through Friday and 10 AM to 5 PM Saturday. The business is not open on Sundays.
 - No sale of guns or ammunition permitted.
- II. Bulk Regulations: The bulk regulations of the CMU-1 District shall apply.
- III. Access, Parking and Circulation:
 - A. The design and location of curb cuts shall be subject to review and approval by the City Engineer.
 - B. Any existing nonconforming curb cuts shall be modified to meet current City Standards or closed with curb, gutter and sidewalk.
 - C. All existing sidewalks and curb openings along the frontage of this site shall be inspected for ADA compliance. The developer shall be responsible for any reconstruction or repair necessary to meet City standards.
- IV. Landscaping, Screening & Lighting:
 - All refuse containers shall be completed screened from view from all adjacent properties and public roads.
 - B. All outdoor lighting shall be directed downward to the extent possible and shall not glare into public rights-of-way or onto adjacent properties.
 - C. All required landscaping and screening shall not conflict with any easements and shall not be placed on any sewer or drainage easements.
 - A Landscape plan shall be recorded with the final plat.

V. Signs:

 Attached and detached signs shall be permitted in accordance with CMU-1 District regulations.

- VI. The Land Use Control Board may modify the bulk, access, parking, landscaping and sign requirements if equivalent alternatives are presented.
- VII. A final plan for recording shall be filed within five (5) years of approval by the Memphis City Council. The Land Use Control Board may grant extensions at the request of the applicant.
- VIII. Any final plan shall include the following:
 - The Outline Plan Conditions.
 - B. A Standard Subdivision Contract, if necessary, as required in Section 5.5 of Unified Development Code for any needed public improvements.
 - C. The exact location and dimensions, including height of all buildings or buildable areas, parking areas, and drives.
 - D. The number of employee parking, loading and docking spaces.
 - E. The location and ownership, whether public or private of any easement(s).
 - The one-hundred (100) year flood elevation.
 - G. All commons, open areas, lakes, drainage detention facilities, private streets, private sewers and private drainage systems shall be owned and maintained by a Property Owner's Association. A statement to this effect shall appear on the final plan.
 - H. Landscape Plan and elevations shall be recorded with the final plat.

CONCEPT PLAN



dpd STAFF REPORT

AGENDA ITEM: 9

CASE NUMBER: PD 2023-09 L.U.C.B. MEETING: June 8, 2023

DEVELOPMENT: Cash America Planned Development

LOCATION: 3337 Overton Crossing

COUNCIL DISTRICT: District 7 and Super District 8 – Positions 1, 2, and 3

OWNER/APPLICANT: Cash America Central, Inc.

REPRESENTATIVE: SR Consulting

REQUEST: New planned development and outline plan conditions to allow the expansion of

an existing pawn shop

AREA: +/-0.543 acres

EXISTING ZONING: Commercial Mixed Use -1 (CMU-1)

CONCLUSIONS

1. The applicant is requesting a new planned development to allow for the expansion of a legal nonconforming pawn shop.

- 2. The applicant intends to convert the site into a new prototype building. The proposed outline plan condition will remove the buildings legal nonconforming status and bring other aspects of the site into conformity with the Unified Development Code.
- 3. In staff's opinion, the proposed development will unduly injure or damage the use, value and enjoyment of surrounding property nor unduly hinder or prevent the development of surrounding property in accordance with the current development policies and plans of the City and County.

CONSISTENCY WITH MEMPHIS 3.0

This proposal is inconsistent with the Memphis 3.0 General Plan per the land use decision criteria. See further analysis on pages 19-21 of this report.

RECOMMENDATION

Rejection

Staff Writer: Seth Thomas E-mail: seth.thomas@memphistn.gov

Staff Report June 8, 2023 PD 2023-09 Page 2

GENERAL INFORMATION

Street Frontage: Overton Crossing Street +/-103.2 curvilinear feet

Zoning Atlas Page: 1735

Parcel ID: 072011 00048

Existing Zoning: Commercial Mixed Use – 1 (CMU-1)

NEIGHBORHOOD MEETING

The meeting was held at 5:30 PM on Wednesday, June 25, 2023, at 3337 Overton Crossing.

PUBLIC NOTICE

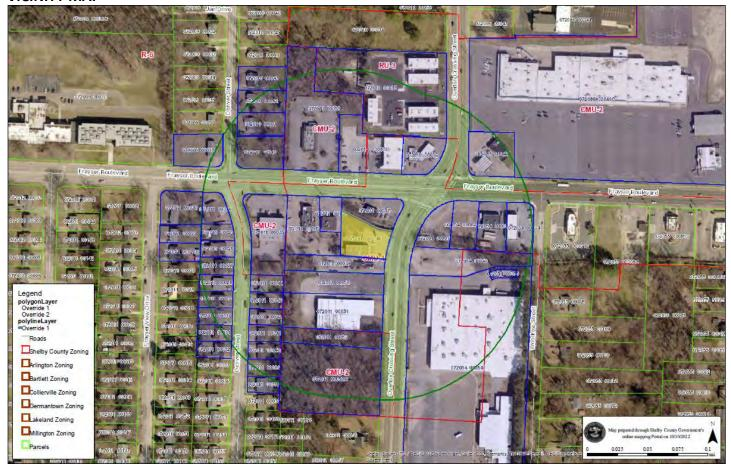
In accordance with Sub-Section 9.3.4A of the Unified Development Code, a notice of public hearing is required to be mailed and signs posted. A total of 50 notices were mailed on May 22, 2023, and a total of 1 sign posted at the subject property. The sign affidavit has been added to this report.

LOCATION MAP



Subject property located within the pink circle, Frayser neighborhood

VICINITY MAP



Subject property highlighted in yellow

AERIAL



Subject property outlined in yellow

ZONING MAP



Subject property highlighted in yellow

Existing Zoning: Commercial Mixed Use – 1 (CMU-1)

Surrounding Zoning

North: CMU-1, CMU-2, Office General, BOA 91-072, BOA 82-196

East: CMU-1, PD 10-305, BOA 60-112, BOA 58-013

South: CMU-1 and CMU-2

West: CMU-2 and R-6

LAND USE MAP



LandUse



Subject property indicated by a pink star

SITE PHOTOS



View of subject property from Overton Crossing Street looking west.



View of subject property from Overton Crossing Street looking southwest.



View of proposed expansion area from Overton Crossing Street looking west.

SURVEY



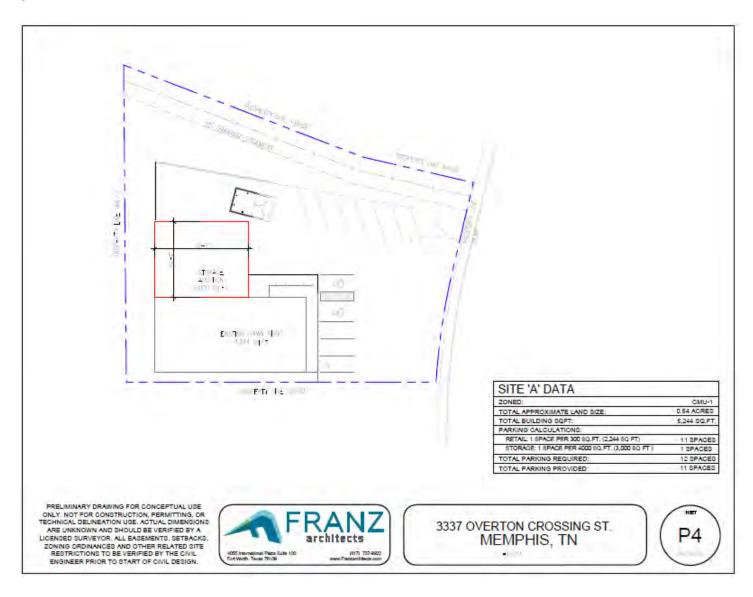
CONCEPT PLAN








SITE PLAN



LANDSCAPE PLAN



STAFF ANALYSIS

Request

The application, planned development general provisions, and letter of intent have been added to this report.

The request is a new planned development and outline plan conditions to allow the expansion of an existing pawn shop

Applicability

Staff disagrees the applicability standards and criteria as set out in Section 4.10.2 of the Unified Development Code are or will be met.

4.10.2 Applicability

The governing bodies may, upon proper application, grant a special use permit for a planned development (see Chapter 9.6) for a tract of any size within the City or for tracts of at least three acres in unincorporated Shelby County to facilitate the use of flexible techniques of land development and site design, by providing relief from district requirements designed for conventional developments, and may establish standards and procedures for planned developments in order to obtain one or more of the following objectives:

- A. Environmental design in the development of land that is of a higher quality than is possible under the regulations otherwise applicable to the property.
- B. Diversification in the uses permitted and variation in the relationship of uses, structures, open space and height of structures in developments intended as cohesive, unified projects.
- C. Functional and beneficial uses of open space areas.
- D. Preservation of natural features of a development site.
- E. Creation of a safe and desirable living environment for residential areas characterized by a unified building and site development program.
- F. Rational and economic development in relation to public services.
- G. Efficient and effective traffic circulation, both within and adjacent to the development site, that supports or enhances the approved transportation network.
- H. Creation of a variety of housing compatible with surrounding neighborhoods to provide a greater choice of types of environment and living units.
- I. Revitalization of established commercial centers of integrated design to order to encourage the rehabilitation of such centers in order to meet current market preferences.
- J. Provision in attractive and appropriate locations for business and manufacturing uses in well-designed buildings and provision of opportunities for employment closer to residence with a reduction in travel time from home to work.
- K. Consistency with the Memphis 3.0 General Plan.

General Provisions

Staff disagrees the general provisions standards and criteria as set out in Section 4.10.3 of the Unified Development Code are or will be met.

4.10.3 General Provisions

The governing bodies may grant a special use permit for a planned development which modifies the applicable district regulations and other regulations of this development code upon written findings and recommendations of the Land Use Control Board and the Planning Director which shall be forwarded pursuant to provisions

contained in this Chapter.

A. The proposed development will not unduly injure or damage the use, value and enjoyment of surrounding property nor unduly hinder or prevent the development of surrounding property in accordance with the current development policies and plans of the City and County.

- B. An approved water supply, community waste water treatment and disposal, and storm water drainage facilities that are adequate to serve the proposed development have been or will be provided concurrent with the development.
- C. The location and arrangement of the structures, parking areas, walks, lighting and other service facilities shall be compatible with the surrounding land uses, and any part of the proposed development not used for structures, parking and loading areas or access way shall be landscaped or otherwise improved except where natural features are such as to justify preservation.
- D. Any modification of the district standards that would otherwise be applicable to the site are warranted by the design of the outline plan and the amenities incorporated therein, and are not inconsistent with the public interest.
- E. Homeowners' associations or some other responsible party shall be required to maintain any and all common open space and/or common elements.
- F. Lots of record are created with the recording of a planned development final plan.

Commercial or Industrial Criteria

Staff disagrees the additional planned commercial or industrial development criteria as set out in Section 4.10.5 of the Unified Development Code are or will be met.

4.10.5 Planned Commercial or Industrial Developments

Approval of a planned commercial or industrial development may be issued by the governing bodies for buildings or premises to be used for the retail sale of merchandise and services, parking areas, office buildings, hotels and motels and similar facilities ordinarily accepted as commercial center uses and those industrial uses which can be reasonably be expected to function in a compatible manner with the other permitted uses in the area. In addition to the applicable standards and criteria set forth in Section 4.10.3, planned commercial or industrial developments shall comply with the following standards:

A. Screening

When commercial or industrial structures or uses in a planned commercial or industrial development abut a residential district or permitted residential buildings in the same development, screening may be required by the governing bodies.

B. Display of Merchandise

All business, manufacturing and processing shall be conducted, and all merchandise and materials shall be displayed and stored, within a completely enclosed building or within an open area which is completely screened from the view of adjacent properties and public rights-of-way, provided, however, that when an automobile service station or gasoline sales are permitted in a planned commercial development, gasoline may be sold from pumps outside of a structure.

C. Accessibility

The site shall be accessible from the proposed street network in the vicinity which will be adequate to carry the anticipated traffic of the proposed development. The streets and driveways on the site of the proposed development shall be adequate to serve the enterprises located in the proposed development.

D. Landscaping

Landscaping shall be required to provide screening of objectionable views of uses and the reduction

of noise. High-rise buildings shall be located within the development in such a way as to minimize any adverse impact on adjoining low-rise buildings.

Approval Criteria

Staff disagrees the approval criteria as set out in Section 9.6.9 of the Unified Development Code are being met.

9.6.9 Approval Criteria

No special use permit or planned development shall be approved unless the following findings are made concerning the application:

- A. The project will not have a substantial or undue adverse effect upon adjacent property, the character of the neighborhood, traffic conditions, parking, utility facilities and other matters affecting the public health, safety, and general welfare.
- B. The project will be constructed, arranged and operated so as to be compatible with the immediate vicinity and not interfere with the development and use of adjacent property in accordance with the applicable district regulations.
- C. The project will be served adequately by essential public facilities and services such as streets, parking, drainage, refuse disposal, fire protection and emergency services, water and sewers; or that the applicant will provide adequately for such services.
- D. The project will not result in the destruction, loss or damage of any feature determined by the governing bodies to be of significant natural, scenic or historic importance.
- E. The project complies with all additional standards imposed on it by any particular provisions authorizing such use.
- F. The request will not adversely affect any plans to be considered (see Chapter 1.9), or violate the character of existing standards for development of the adjacent properties.
- G. The governing bodies may impose conditions to minimize adverse effects on the neighborhood or on public facilities, and to insure compatibility of the proposed development with surrounding properties, uses, and the purpose and intent of this development code.
- H. Any decision to deny a special use permit request to place, construct, or modify personal wireless service facilities shall be in writing and supported by substantial evidence contained in a written record, per the Telecommunications Act of 1996, 47 USC 332(c)(7)(B)(iii). The review body may not take into account any environmental or health concerns.

Site Description

The subject property is located at 3337 Overton Crossing, zoning Commercial Mixed Use - 1 (CMU-1), in the Frayser Neighborhood. The site is +/-0.543 acres with an existing 3,280 square foot commercial structure. The property has an existing drainage easement that runs along the north property line.

Conclusions

The applicant is requesting a new planned development to allow for the expansion of a legal nonconforming pawn shop.

The applicant intends to convert the site into a new prototype building. The proposed outline plan condition will removing the buildings legal nonconforming status and bring other aspects of the site into conformity with the Unified Development Code.

In staff's opinion, the proposed development will unduly injure or damage the use, value and enjoyment of surrounding property nor unduly hinder or prevent the development of surrounding property in accordance with the current development policies and plans of the City and County.

RECOMMENDATION

Staff recommends rejection; however, if approved, staff recommends the following outline plan conditions:

Outline Plan Conditions

- I. Uses Permitted:
 - A. Any use permitted in the CMU-1 District including a Pawn Shop. No Payday loans, Title loan or Flexible loans permitted. The hours of operation will be 10 AM to 6 PM Monday through Friday and 10 AM to 5 PM Saturday. The business is not open on Sundays.
 - B. No sale of guns or ammunition permitted.
- II. Bulk Regulations: The bulk regulations of the CMU-1 District shall apply.
- III. Access, Parking and Circulation:
 - A. The design and location of curb cuts shall be subject to review and approval by the City Engineer.
 - B. Any existing nonconforming curb cuts shall be modified to meet current City Standards or closed with curb, gutter and sidewalk.
 - C. All existing sidewalks and curb openings along the frontage of this site shall be inspected for ADA compliance. The developer shall be responsible for any reconstruction or repair necessary to meet City standards.
- IV. Landscaping, Screening & Lighting:
 - A. All refuse containers shall be completed screened from view from all adjacent properties and public roads.
 - B. All outdoor lighting shall be directed downward to the extent possible and

shall not glare into public rights-of-way or onto adjacent properties.

- C. All required landscaping and screening shall not conflict with any easements and shall not be placed on any sewer or drainage easements.
- D. A Landscape plan shall be recorded with the final plat.

V. Signs:

- A. Attached and detached signs shall be permitted in accordance with CMU-1 District regulations.
- VI. The Land Use Control Board may modify the bulk, access, parking, landscaping and sign requirements if equivalent alternatives are presented.
- VII. A final plan for recording shall be filed within five (5) years of approval by the Memphis City Council. The Land Use Control Board may grant extensions at the request of the applicant.
- VIII. Any final plan shall include the following:
 - A. The Outline Plan Conditions.
 - B. A Standard Subdivision Contract, if necessary, as required in Section 5.5 of Unified Development Code for any needed public improvements.
 - C. The exact location and dimensions, including height of all buildings or buildable areas, parking areas, and drives.
 - D. The number of employee parking, loading and docking spaces.
 - E. The location and ownership, whether public or private of any easement(s).
 - F. The one-hundred (100) year flood elevation.
 - G. All commons, open areas, lakes, drainage detention facilities, private streets, private sewers and private drainage systems shall be owned and maintained by a Property Owner's Association. A statement to this effect shall appear on the final plan.
 - H. Landscape Plan and elevations shall be recorded with the final plat.

DEPARTMENTAL COMMENTS

The following comments were provided by agencies to which this application was referred:

City/County Engineer:

1. Standard Public Improvement Contract or Right-Of-Way Permit as required in Section 5.5.5 of the Unified Development Code.

Sewers:

- 2. City sanitary sewers are available to serve this development.
- 3. All sewer connections must be designed and installed by the developer. This service is no longer offered by the Public Works Division.
- 4. An overall sewer plan for the entire site shall be submitted to the City Engineer prior to approval of the first final plat.

Roads:

- 5. The Developer shall be responsible for the repair and/or replacement of all existing curb and gutter along the frontage of this site as necessary.
- 6. All existing sidewalks and curb openings along the frontage of this site shall be inspected for ADA compliance. The developer shall be responsible for any reconstruction or repair necessary to meet City standards.

Traffic Control Provisions:

- 7. The developer shall provide a traffic control plan to the city engineer that shows the phasing for each street frontage during demolition and construction of curb gutter and sidewalk. Upon completion of sidewalk and curb and gutter improvements, a minimum 5-foot-wide pedestrian pathway shall be provided throughout the remainder of the project. In the event that the existing right of way width does not allow for a 5-foot clear pedestrian path, an exception may be considered.
- 8. Any closure of the right of way shall be time limited to the active demolition and construction of sidewalks and curb and gutter. Continuous unwarranted closure of the right of way shall not be allowed for the duration of the project. The developer shall provide on the traffic control plan, the time needed per phase to complete that portion of the work. Time limits will begin on the day of closure and will be monitored by the Engineering construction inspectors on the job.
- 9. The developer's engineer shall submit a <u>Trip Generation Report</u> that documents the proposed land use, scope and anticipated traffic demand associated with the proposed development. A detailed Traffic Impact Study will be required when the accepted Trip Generation Report indicates that the number for projected trips meets or exceeds the criteria listed in Section 210-Traffic

Staff Report PD 2023-09 June 8, 2023 Page 21

Impact Policy for Land Development of the City of Memphis Division of Engineering Design and Policy Review Manual. Any required Traffic Impact Study will need to be formally approved by the City of Memphis, Traffic Engineering Department.

Curb Cuts/Access:

- 10. The City Engineer shall approve the design, number, and location of curb cuts.
- 11. Any existing nonconforming curb cuts shall be modified to meet current City Standards or closed with curb, gutter, and sidewalk.

Drainage:

- 12. Drainage improvements, including possible on-site detention, shall be provided under a Standard Subdivision contract in accordance with Unified Development Code and the City of Memphis/Shelby County Storm Water Management Manual.
- 13. Drainage data for assessment of on-site detention requirements shall be submitted to the City Engineer.
- 14. The following note shall be placed on the final plat of any development requiring on-site storm water detention facilities: The areas denoted by "Reserved for Storm Water Detention" shall not be used as a building site or filled without first obtaining written permission from the City and/or County Engineer. The storm water detention systems located in these areas, except for those parts located in a public drainage easement, shall be owned and maintained by the property owner and/or property owners' association. Such maintenance shall be performed so as to ensure that the system operates in accordance with the approved plan on file in the City and/or County Engineer's Office. Such maintenance shall include, but not be limited to removal of sedimentation, fallen objects, debris and trash, mowing, outlet cleaning, and repair of drainage structures.

General Notes:

- 15. No other utilities or services may occupy sanitary sewer easements in private drives and yards except for crossings.
- 16. All connections to the sewer shall be at manholes only.
- 17. All commons, open areas, lakes, drainage detention facilities, private streets, private sewers and private drainage systems shall be owned and maintained by a Property Owner's Association. A statement to this effect shall appear on the final plat.
- 18. Required landscaping shall not be placed on sewer or drainage easements.

City/County Fire Division: No comments received.

City Real Estate: No comments received.

City/County Health Department: No comments received.

Shelby County Schools: No comments received.

Construction Code Enforcement: No comments received.

Memphis Light, Gas and Water: No comments received.

Office of Sustainability and Resilience: No comments received.

Office of Comprehensive Planning:

1. Future Land Use Planning Map



Red polygon indicates the application site on the Future Land Use Map.

2. Land Use Description/Intent

Anchor Neighborhood Main Street (A-NMS) are walkable, mixed-use centers comprised of house-scale buildings, some of which may be attached, lining two facing blocks, sometimes extending for several adjacent blocks. Graphic portrayal of A-NMS is to the right.



"A-NMS" Form & Location Characteristics

ACCELERATE - Detached and attached single family, duplexes, triplexes, quadplexes, large homes and apartments, including those with active ground floor commercial uses (including live/work) along sidewalk, as

June 8, 2023 Page 23

well as commercial and institutional uses. Height: 1-5 stories. Scales: house-scale and block-scale.

"A-NMS" Zoning Notes

Generally compatible with the following zone districts: MU, NC, CMU-1, CMU-2 with frontage requirements (MO District) in accordance with Form and characteristics listed above.

Existing, Adjacent Land Use and Zoning

Existing Land Use and Zoning: Commercial, CMU-1

Adjacent Land Use and Zoning: Commercial, Industrial, Institutional and Single-Family, CMU-1, CMU-2 and R-6 **Overall Compatibility:** This requested use is compatible with the land use description/intent, form & location characteristics, and existing, adjacent land use and zoning. However, it is not compatible with the zoning notes as a pawn shop is not allowed in the CMU-1.

3. Degree of Change Map



Red polygon denotes the proposed site in Degree of Change area. The Degree of Change is Accelerate.

4. Degree of Change Description

Accelerate areas rely on a mix of primarily private and philanthropic resources along with some public resources to intensify the existing pattern of a place.

The proposed application is a private investment. However the proposed development does not promote pedestrian-oriented infill development or attract retail and service uses that cater to large-scale markets.

June 8, 2023 Page 24

5. Objectives/Actions Consistent with Goal 1, Complete, Cohesive, Communities

N/A

6. Pertinent Sections of Memphis 3.0 that Address Land Use Recommendations

The parcel is located in the Frayser Planning District and the requested use is not consistent with Frayser Planning District Priority – Improve the quality of commercial, retail, and restaurant options.

Additionally, the proposed use does not align with the vision and desired actions for the Frayser Plaza anchor, which focuses on pedestrian friendly commercial development.

Consistency Analysis Summary

The applicant is seeking a variance to allow expansion and renovation to the existing pawnshop building and site within the CMU-1 zoning district. This analysis will address the consistency of the expansion of the existing building.

This requested use is compatible with the land use description/intent, form & location characteristics, zoning notes, and existing, adjacent land use and zoning.

The proposed application is a private investment. However the proposed development does not promote pedestrian-oriented infill development or attract retail and service uses that cater to large-scale markets.

The parcel is located in the Frayser Planning District and the requested use is not consistent with Frayser Planning District Priority – Improve the quality of commercial, retail, and restaurant options.

Additionally, the proposed use does not align with the vision and desired actions for the Frayser Plaza anchor, which focuses on pedestrian friendly commercial development.

Overall the proposed development is not consistent with the future land use in many aspects.

Based on the information provided, the proposal is <u>NOT CONSISTENT</u> with the Memphis 3.0 Comprehensive Plan.

Summary Compiled by: Romana Haque Suravi, Comprehensive Planning.

APPLICATION



Record Summary for Planned Development

Record Detail Information

Record Type: Planned Development Record Status: Assignment

Opened Date: April 26, 2023

Record Number: PD 2023-009 Expiration Date:

Record Name: First Cash 3337 Overton Crossing

Description of Work: Use variance to allow expansion of the existing pawn shop.

Parent Record Number: BOA 2023-0011

Address

3337 OVERTON CROSSING ST, MEMPHIS 38127

Owner Information

Primary Owner Name

Y CASH AMERICA CENTRAL INC.

Owner Address

1600 W 7TH ST, FORT WORTH, TX 76102

Parcel Information

072011 00048

Data Fields

PREAPPLICATION MEETING

Name of DPD Planner Seth Thomas

Date of Meeting

Pre-application Meeting Type

GENERAL PROJECT INFORMATION

Planned Development Type New Planned Development (PD)

Page 1 of 8 PD 2023-009

GENERAL PROJECT INFORMATION

Previous Docket / Case Number No Medical Overlay / Uptown 0.543 ACRES If this development is located in unincorporated Shelby County, is the tract at least three acres? (Note a tract of less than three acres is not eligible for a planned development in unincorporated Shelby County) Is this application in response to a citation, stop No work order, or zoning letter If yes, please provide a copy of the citation, stop work order, and/or zoning letter along with any other relevant information APPROVAL CRITERIA UDC Sub-Section 9.6.9A SEE APPLICATION UDC Sub-Section 9.6.9B SEE APPLICATION UDC Sub-Section 9.6.9C SEE APPLICATION UDC Sub-Section 9.6.9D SEE APPLICATION UDC Sub-Section 9.6.9E SEE APPLICATION UDC Sub-Section 9.6.9F SEE APPLICATION GENERAL PROVISIONS UDC Sub-Section 4.10.3A SEE APPLICATION B) An approved water supply, community waste SEE APPLICATION water treatment and disposal, and storm water drainage facilities that are adequate to serve the proposed development have been or will be provided concurrent with the development C) The location and arrangement of the SEE APPLICATION structures, parking and loading areas, walks, lighting and other service facilities shall be compatible with the surrounding land uses, and any part of the proposed development not used for such facilities shall be landscaped or otherwise improved except where natural features are such as to justify preservation D) Any modification of the district standards that SEE APPLICATION would otherwise be applicable to the site are warranted by the design of the outline plan and the amenities incorporated therein, and are not inconsistent with the public interest SEE APPLICATION E) Homeowners' associations or some other responsible party shall be required to maintain any and all common open space and/or common SEE APPLICATION F) Lots of record are created with the recording of a planned development final plan GIS INFORMATION Central Business Improvement District No

Page 2 of 3 PD 2023-009

GIS INFORMATION

Case Layer C Class Downtown Fire District No

Historic District

Land Use COMMERCIAL Municipality MEMPHIS

Overlay/Special Purpose District

Zoning CMU-1 State Route 0 20 Lot

KNIGHT & GUY Subdivision

Planned Development District Wellhead Protection Overlay District

Contact Information

Contact Type Name FIRST CASH APPLICANT

Address

Phone

Fee Information Fee tem Status involce # Balance Date Accessed 1464787 Credit Card Use Fee (.026 INVOICED 13.00 0.00 04/26/2023 x fee) 500.00 1464787 Adjustment Fee 500 INVOICED 0.00 04/26/2023

> Total Fee Invoiced: \$513.00 Total Balance: \$0.00

Payment Information

Payment Amount Method of Payment \$513.00 Credit Card

PD 2023-009 Page 3 of 3

Staff Report PD 2023-09

June 8, 2023 Page 28

LETTER OF INTENT



Date: June 1, 2023

To: Division of Planning & Development

From: Cindy Reaves

Re: 3337 Overton Crossing Street

LETTER OF INTENT

We are submitting a Planned Development application for property at 3337 Overton Crossing. Street. The property is within the CMU-1 zoning district and the existing pawn shop was previously an approved use in the zoning district. We originally filed a Board of Adjustment case to expand a nonconforming use because they were closing a shop across the street at 2198 Frayser Blvd. but it was converted to a use variance instead of an expansion. A Planned Development will be a better fit for a use variance since it is more restrictive and our proposed enlargement of the building will be a more aesthetically pleasing site for the area than the current site. Section 10.3.2. Enlargement, Repair, Alterations of the UDC seems to allow "Any nonconforming structure may be enlarged, maintained, repaired or altered; provided, however, that no such enlargement, maintenance, repair or alteration shall either create an additional nonconformity or increase the degree of the existing nonconformity of all or any part of such structure." The enlargement of the building to add storage will not increase the degree of the existing nonconformity.

The proposed improvements to the existing building are only cosmetic improvements. They propose to raise the existing parapets to help hide the roof, paint the building and add a thin stone wainscot. These improvements and the expansion will not extend the eventual elimination of the building. The existing building is a very solid structure that was built in 1971. The addition will not extend the life of this building and no structural repairs will be done to the existing building. This will allow us to convert the site to their new prototype building and allow expansion for storage instead of continuing to operate in the current building that needs more storage area. This will not increase the business by adding storage. It will allow for a more orderly way to display their merchandise with storage in the rear expansion area and allow customers a more comfortable environment.

First Cash/Cash America Pawn has been in business since 1988 and has been in the Memphis area for over 25 years with 49 stores in Tennessee with 16 stores in Memphis. First Cash is a leading international operator of pawn stores with over 2,800 locations and 16,000 employees.

The Company's primary business line continues to be the operation of retail pawn stores, also known as "pawnshops," which focus on serving cash and credit-constrained consumers. Pawn stores are neighborhood based retail stores that help customers meet small short-term cash needs by providing

non-recourse pawn loans and buying merchandise directly from customers. Personal property, such as jewelry, electronics, tools, appliances, sporting goods and musical instruments, is pledged and held as collateral for the pawn loans over the typical 30-day term of the loan. Pawn stores also generate retail sales primarily from the merchandise acquired through collateral forfeitures and over-the-counter purchases from customers.

Pawn stores also provide a quick and convenient source of small, secured consumer loans, also known as pawn loans, to unbanked, under-banked and credit-constrained customers. Pawn loans are safe and affordable non-recourse loans for which the customer has no legal obligation to repay. The Company does not engage in post-default collection efforts, does not take legal actions against its customers for defaulted loans, does not ban its customers for nonpayment, nor does it report any negative credit information to credit reporting agencies, but rather, relies only on the resale of the pawn collateral for recovery. Cash America Pawn/First Cash is not a high interest payday loan shop and they do not sell guns or ammunition at this location. Their hours of operation are 9:00 to 6:00 and closed on Sundays.

I have included a document that gives you the background of their corporation along with before and after photos of a few of their renovated locations including the interior look they are looking for the Cash America Site.

The nearby location at 2198 Frayser Blvd., within 1300 feet of the subject tract, will be closed at the same time and the inventory will go to this store that First Cash owns. The nearest pawnshop from the Overton Park site is 5.2 miles at 3305 Austin Peay or 3202 Jackson Ave. is 6.8 miles. This area is not saturated with Pawn shops and the expansion will allow for storage space; it is not to add more retail space. The requested improvements are needed to improve safety, security and accessibility of the site. Improvements to the building, parking, landscaping and irrigation will be made and a masonry dumpster enclosure will be added. This will create a much more appealing site than the existing store and making the improvements of the new prototype building is much more desirable for the area.

We would appreciate your support with this request. Please contact me if you have any questions.

SIGN AFFIDAVIT

	n		

Shelby County State of Tennessee

I, <u>Kristin Reaves</u>, being duly sworn, depose and say that at <u>5:32</u> pm on the 24th day of May, 2023 I posted one Public Notice Sign pertaining to Case No. PD 23-009 on the property located at 3337 Overton Crossing providing notice of a Public Hearing before the <u>June 8,2023</u> Land Use Control Board for consideration of a proposed Land Use Action (Planned Development), a photograph of said sign(s) being attached hereon and a copy of the sign purchase receipt or rental contract attached hereto.

Owner, Applicant or Representative: Date

Notary Public
My commission expires:

MY COMMISSION
1111



Staff Report PD 2023-09 June 8, 2023 Page 33

LETTERS RECEIVED

No letters received at the time of completion of this report.



Record Summary for Planned Development

Record Detail Information

Record Type: Planned Development Record Status: Assignment

Opened Date: April 26, 2023

Record Number: PD 2023-009 Expiration Date:

Record Name: First Cash 3337 Overton Crossing

Description of Work: Use variance to allow expansion of the existing pawn shop.

Parent Record Number: BOA 2023-0011

Address:

3337 OVERTON CROSSING ST, MEMPHIS 38127

Owner Information

Primary Owner Name

Y CASH AMERICA CENTRAL INC

Owner Address Owner Phone

1600 W 7TH ST, FORT WORTH, TX 76102

Parcel Information

072011 00048

Data Fields

PREAPPLICATION MEETING

Name of DPD Planner Seth Thomas

Date of Meeting

Pre-application Meeting Type

GENERAL PROJECT INFORMATION

Planned Development Type New Planned Development (PD)

Page 1 of 3 PD 2023-009

GENERAL PROJECT INFORMATION

Previous Docket / Case Number	
Medical Overlay / Uptown If this development is located in unincorporated Shelby County, is the tract at least three acres? (Note a tract of less than three acres is not eligible for a planned development in unincorporated Shelby County) Is this application in response to a citation, stop	No 0.543 ACRES
work order, or zoning letter If yes, please provide a copy of the citation, stop work order, and/or zoning letter along with any other relevant information APPROVAL CRITERIA	-
UDC Sub-Section 9.6.9A UDC Sub-Section 9.6.9B UDC Sub-Section 9.6.9C UDC Sub-Section 9.6.9D UDC Sub-Section 9.6.9E UDC Sub-Section 9.6.9F GENERAL PROVISIONS	SEE APPLICATION SEE APPLICATION SEE APPLICATION SEE APPLICATION SEE APPLICATION
UDC Sub-Section 4.10.3A B) An approved water supply, community waste water treatment and disposal, and storm water drainage facilities that are adequate to serve the proposed development have been or will be provided concurrent with the development	SEE APPLICATION SEE APPLICATION
C) The location and arrangement of the structures, parking and loading areas, walks, lighting and other service facilities shall be compatible with the surrounding land uses, and any part of the proposed development not used for such facilities shall be landscaped or otherwise improved except where natural features are such as to justify preservation	SEE APPLICATION
D) Any modification of the district standards that would otherwise be applicable to the site are warranted by the design of the outline plan and the amenities incorporated therein, and are not	SEE APPLICATION
inconsistent with the public interest E) Homeowners' associations or some other responsible party shall be required to maintain any and all common open space and/or common elements	SEE APPLICATION
F) Lots of record are created with the recording of a planned development final plan GIS INFORMATION	SEE APPLICATION
Central Business Improvement District	No

Page 2 of 3 PD 2023-009

GIS INFORMATION

Case Layer - Class C

Downtown Fire District No

Historic District -

Land Use COMMERCIAL Municipality MEMPHIS

Overlay/Special Purpose District

Zoning CMU-1

State Route -

Lot 0 20

Subdivision KNIGHT & GUY

Planned Development District Wellhead Protection Overlay District -

Contact Information

Name Contact Type
FIRST CASH
APPLICANT

Address

Phone

Fee Information									
Invoice #	Fee Item	Quantity	Fees	Status	Balance	Date Assessed			
1464787	Credit Card Use Fee (.026 x fee)	1	13.00	INVOICED	0.00	04/26/2023			
1464787	Adjustment Fee	500	500.00	INVOICED	0.00	04/26/2023			

Total Fee Invoiced: \$513.00 Total Balance: \$0.00

Payment Information

Payment Amount Method of Payment \$513.00 Credit Card

Page 3 of 3 PD 2023-009



City Hall - 125 N. Main Street, Suite 468 - Memphis, Tennessee 38103 - (901) 636-6619

Property Owner's Affidavit

Memphis and Shelby County Unified Development Code Section 12.3.1

OWNER: Includes the holder of legal title as well as holders of any equitable interest, such as trust beneficiaries, contract purchasers, option holders, lessees under leases having an unexpired term of at least ten years, and the like. Whenever a statement of ownership is required by the Memphis and Shelby County Unified Development Code, full disclosure of all legal and equitable interest in the property is required. Memphis and Shelby County Unified Development Code Section 12.3.1.

Deve	elopment Code Section 12.3.1.	
l,	P. Doublet's ORR (Print Name)	(Sign Name) state that I have read the definition of
"Owr	ner" as outlined in the Memphis and S	Shelby County Unified Development Code Section 12.3.1 and hereby state
that	(select applicable box):	
		on the current tax rolls of the county Assessor of Property; the mortgage ortgage records of the county Register of Deeds; purchaser under a land
	contract; a mortgagee or vendee in	possession; or I have a freehold or lesser estate in the premises
	I have charge, care or control of the	premises as trustee, agent, executor, administrator, assignee, receiver,
	guardian or lessee (and have include	ed documentation with this affidavit)
of the	e property located at 3337 Overtor	n Crossing St.
and f	further identified by Assessor's Parcel	Number 072-011-00048
for w	hich an application is being made to t	he Division of Planning and Development.
Subs	scribed and sworn to (or affirmed) befo	ore me this 23rd day of September in the year of 2022.
	The second secon	

Signature of Notary Public

lotary Public, State of Texas iomm. Expires 09-24-2022 Notary ID 8302008 My Commission Expires

Date: April 28, 2023

To: Division of Planning & Development

From: Cindy Reaves

Re: 3337 Overton Crossing Street

LETTER OF INTENT

We are submitting a Planned Development application for property at 3337 Overton Crossing Street. The property is within the CMU-1 zoning district and the existing use was previously an approved use in the zoning district. We originally filed a Board of Adjustment case to expand a nonconforming use but it was converted to a use variance. We feel a Planned Development would be a better fit for a use variance since it is more restrictive and our proposed improvements with the addition will be a major improvement. This will allow us to convert this site to their new prototype building and allow expansion and renovation instead of continuing to operate in the current building.

The existing building is constructed of split block and is a very solid structure that was built in 1971. The addition will not extend the life of this building and no structural repairs will be done to the existing building. First Cash has been in business since 1988 and has been in the Memphis area for over 25 years with 49 stores in Tennessee with 16 stores in Memphis. First Cash is a leading international operator of pawn stores with over 2,800 locations and 16,000 employees. The Company's primary business line continues to be the operation of retail pawn stores, also known as "pawnshops," which focus on serving cash and credit-constrained consumers. Pawn stores are neighborhood based retail stored that help customers meet small short-term cash needs by providing non-recourse pawn loans and buying merchandise directly from customers. Personal property, such as jewelry, electronics, tools, appliances, sporting goods and musical instruments, is pledged and held as collateral for the pawn loans over the typical 30-day term of the loan. Pawn stores also generate retail sales primarily from the merchandise acquired through collateral forfeitures and over-the-counter purchases from customers.

Pawn stores also provide a quick and convenient source of small, secured consumer loans, also known as pawn loans, to unbanked, under-banked and credit-constrained customers. Pawn loans are safe and affordable non-recourse loans for which the customer has no legal obligation to repay. The Company does not engage in post-default collection efforts, does not take legal actions against its customers for defaulted loans, does not ban its customers for nonpayment, nor does it report any negative credit information to credit reporting agencies, but rather, relies only on the resale of the

pawn collateral for recovery. Cash America Pawn/First Cash is not a high interest payday loan shop and they do not sell guns or ammunition at this location.

I have included a document that gives you the background of their corporation along with before and after photos of a few of their renovated locations including the interior look they are looking for the Cash America Site.

A nearby location at 2198 Frayser Blvd., within 1300 feet of the subject tract, will be closed at the same time and the inventory will go to this store that First Cash owns. The expansion is needed to improve safety, security and accessibility of the site. Improvements to the building, parking, landscaping and irrigation will be made and a masonry dumpster enclosure will be added. This will create a much more appealing site than the existing store and making the improvements of the new prototype building is much more desirable for the area.

We would appreciate your support with this request. Please contact me if you have any questions.



FirstCash

FIRSTCASH AT A GLANCE

FIRSTCASH IS A LEADING INTERNATIONAL OPERATOR OF PAWN STORES WITH OVER 2,800 RETAIL PAWN LOCATIONS AND 16,000 EMPLOYEES IN 25 U.S. STATES, THE DISTRICT OF COLUMBIA AND FOUR COUNTRIES IN LATIN AMERICA INCLUDING MEXICO, GUATEMALA, COLOMBIA AND EL SALVADOR



PAWN STORES ARE NEIGHBORHOOD-BASED RETAIL LOCATIONS THAT BUY AND SELL PRE-OWNED CONSUMER PRODUCTS SUCH AS JEWELRY, ELECTRONICS, TOOLS, APPLIANCES, SPORTING GOODS AND MUSICAL INSTRUMENTS, AND MAKE SMALL CONSUMER PAWN LOANS



PROVIDE A QUICK AND CONVENIENT LOCATION TO BUY AND SELL VALUE-PRICED MERCHANDISE AND OBTAIN SMALL SECURED CONSUMER LOANS, ALSO KNOWN AS PAWN LOANS, TO UNBANKED, UNDERBANKED AND CREDIT-CHALLENGED CUSTOMERS

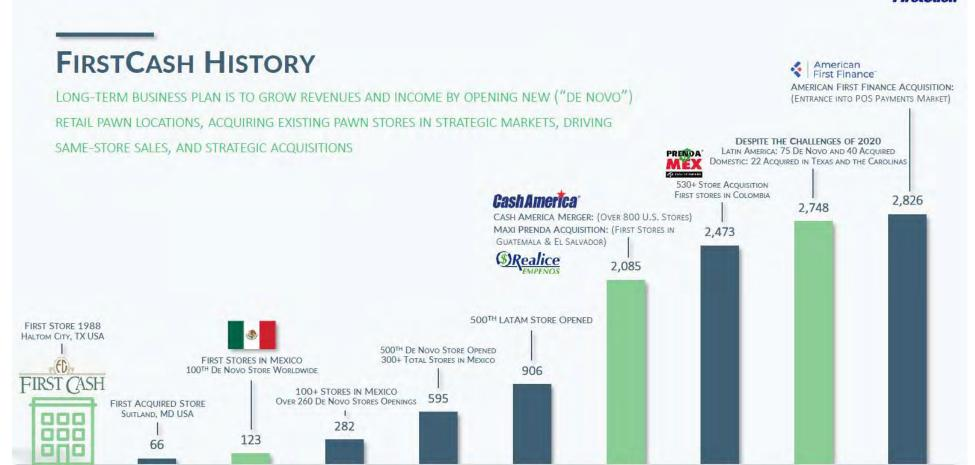
BUSINESS STRATEGY [

GROW REVENUES AND INCOME BY OPENING NEW RETAIL PAWN LOCATIONS, ACQUIRING EXISTING PAWN STORES IN STRATEGIC MARKETS AND INCREASING REVENUE AND OPERATING PROFITS IN EXISTING STORES

"About 53 million U.S. adults don't have credit scores. Another roughly 56 million have subprime scores. Some have a checkered borrowing history or high debt loads. But others, banks point out, just don't have traditional borrowing backgrounds, often because they are new to the U.S. or pay for most expenses with cash"

THE WALL STREET JOURNAL

FirstCash



2011 - 2013

2014 - 2016

2017 - 2019

2020

2021

1997 - 2001

2002 - 2005

2006 - 2010

1989 - 1996

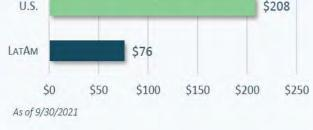
1988

PAWN LOAN OVERVIEW

Non-Recourse Loans Fully Collateralized with Personal Property

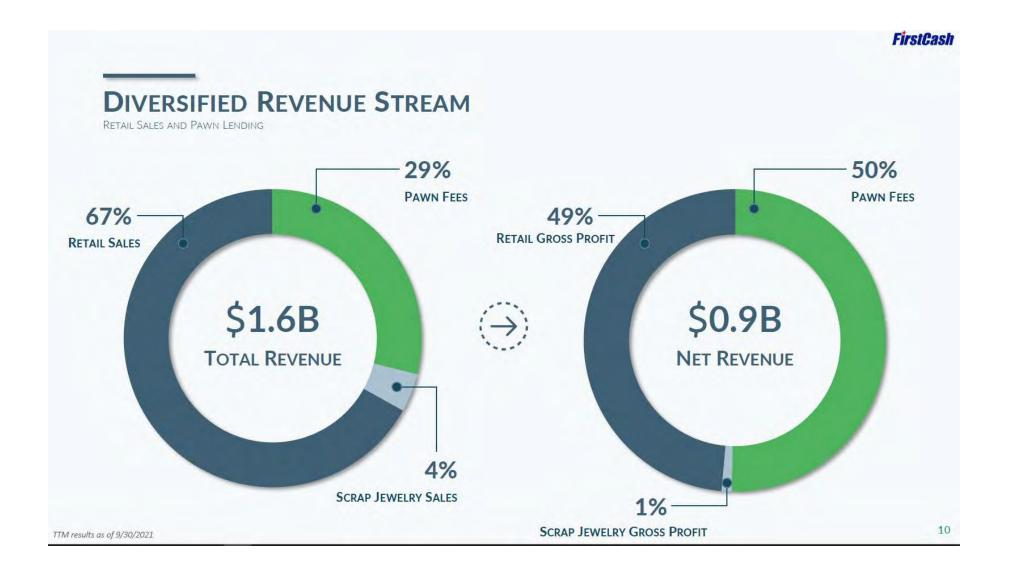
TYPICAL PAWN TRANSACTION CYCLE TOTAL TRANSACTION TIME LESS THAN 15 MINUTES **CUSTOMER ENTERS STORE** WITH PERSONAL ASSET ~25% - 30% ~70% - 75% PAWN LOAN SELLS ASSET TO (COLLATERALIZED WITH COMPANY ASSET) ~75% ~25% CUSTOMER REPAYS CUSTOMER DOES NOT LOAN & PAWN REPAY LOAN OR FEE SERVICE FEE RETAIL SALES PAWN SERVICE FEES MONTHLY YIELD: TYPICAL MARGIN: 35% - 45% 12% - 13%

PAWN LOANS ARE SMALL AND AFFORDABLE WITH A SHORT DURATION - TYPICALLY 30-TO-60-DAY TERM - AVERAGE LOAN SIZE: U.S. \$208



FIRSTCASH SERVES UNDERBANKED AND CASH CONSTRAINED CONSUMERS

- DESIGNATED ESSENTIAL BUSINESS IN MOST JURISDICTIONS
- COLLATERAL HELD IN SECURE BACKROOM OF STORE
- RAPID LIQUIDATION OF FORFEITED COLLATERAL THROUGH PAWNSHOP RETAIL OPERATIONS



ESG: COMMITMENT TO SOCIAL RESPONSIBILITY

FOR YOUR SAFETY THIS STORE IS EQUIPPED WITH A 24 HOUR REMOTE VIDEO BARRISANCE AND A TIME DELAY SAFE



- EMPLOYEE-TRAINING PROGRAMS THAT PROMOTE CUSTOMER SERVICE AND PROFESSIONALISM
- SPECIALIZED SKILL TRAINING PROGRAMS IN LENDING PRACTICES, MERCHANDISE VALUATION AND REGULATORY COMPLIANCE
- PROFIT SHARING, INCENTIVE AND BONUS PROGRAMS WHICH PAY ON AVERAGE 4-5% OF GROSS PROFIT DIRECTLY TO EMPLOYEES

4

CUSTOMER AND EMPLOYEE PROTECTIONS

- STRICT COVID-19 SAFETY PROTOCOLS
- ROBUST CONSUMER AND CORPORATE COMPLIANCE PROGRAMS
- PRIVACY AND DATA PROTECTION POLICIES

DIVERSE WORKPLACE





U.S. RACE & ETHNICITY

MANAGEMENT

ALL EMPLOYEES

All Demographics as of 12/31/2020

ESG: SUSTAINABILITY IS CORE TO FIRST CASH

REPLACING TAKE → MAKE → DISPOSE WITH BUY → USE → RETURN



NEIGHBORHOOD-BASED STORES CONTRIBUTE TO THE MODERN "CIRCULAR ECONOMY"

SAVING WATER AND CARBON EMISSIONS WITH NO PACKAGING OR HAZARDOUS WASTE

LOCAL SOURCING OF PRE-OWNED GOODS ELIMINATES CARBON FOOTPRINT OF MANUFACTURING FACILITIES, DISTRIBUTION CENTERS AND TRANSPORTATION SERVICES

EXTENDING LIFE CYCLE OF CONSUMER PRODUCTS

INVENTORY IS PRE-OWNED MERCHANDISE WHICH IS SOURCED AND THEN RECYCLED WITHIN EACH STORE'S GEOGRAPHIC NEIGHBORHOOD

SAFE ENVIRONMENT

BUY AND RESELL POPULAR CONSUMER PRODUCTS IN A SAFE AND SECURE ENVIRONMENT FOR EMPLOYEES AND CUSTOMERS



<u>Site</u>

- Address any overgrown or neglected plants and deliver a green scape consistent with the city of Memphis requirements. Assure that proper irrigation is in good working order and meets the needs of any new and existing landscaping,
- Assure that drainage meets or exceeds any retention associated with the impervious conditions that currently exist. Make any repairs to the parking lot to assure the personal and automobile safety.
- Dedicate handicapped parking that allows the simplest and safest access to the building.
- Retrofit the existing site lighting to LED for nighttime safety.
- Build masonry dumpster enclosure that meets city requirements.

Building

- Redesign the exterior to add a retail presence.
- Remove any fixed security bars added on the windows and doors. Interior roll down grills added for afterhours protection.
- Environmentally friendly interior design using polished concrete floors and LED lighting with sensor and motion controls.

Signage

• Remove the existing fabric awning. Install turnbuckle awning and new LED Channel letters to the entrance side of the fascia. Copy would be Cash America Pawn.

Before and After



Aransas Pass, TX

SWC of Hwy 361 and Harrison Blvd

Former 4,000 SF Vacant Boat Restoration Industrial Building converted to new 6,500 SF Cash America retail center. New Parking Lot, Façade of Stone and Stucco, new landscape and trees added.

Completed 2013





Charlotte, NC

NEC of Albemarle and N Sharon Amity Rd

Former 6,000 SF Vacant Restaurant/Retail Building converted to new 8,000 SF Cash America retail center. New Parking Lot, Façade of Stone and Stucco, new landscape and trees added.

Completed 2012/2013





Midland, TX

2613 W. Wall St.

Former used car lot Converted Into Cash America Pawn





Jacksonville, FL

4460 Blanding Blvd


Former Liquor Store Converted Into Cash America Pawn










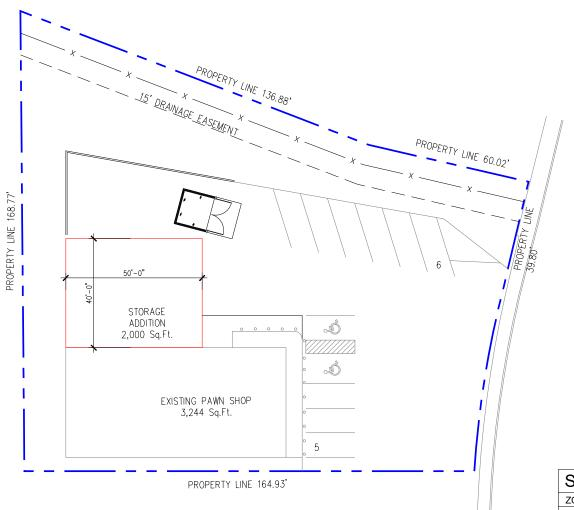






Codes Chart 1

Foutnotes	8	*	8	Я	8	R	×	- 8		×	×	W			v		-									
	AG	RSE	RS15	RS10	RS8	RS6	RD	RTII	RML	RMM	RMII	RMO	OL	OG "	CP	CL	CH "	CBD	IL "	III	II 8	CU *	FW *	P 8	8	cnin
Tire Motor vehicle												-						Circ	115	111		CU	F11	ľ	SMSD	CRID
sales & service	•		•	-	-	-	-	-	-	-	-		-		P	P*	X	X	X	X		-	-		-	X
Transmission			-						-		-		-		S	S	X	1'	X	X	_	_		_		
Truck service exceeds																	-	-1	-1	A	-	•	•		•	X
3/4 ton	-				•		-	-	-			-	*	-		S	X	X	X	X	-		-		-	X
Tune up	-			- 2		-		-	-		_			-		pe	X	1	X	1.						
Upholstery						-			-	-		-			-	S	X	X.	X	7.	÷	<u> </u>	-		•	X
Motor vehicle wash			-	-	-	-								-	P	P	P	p	P	P	÷		•		<u>·</u>	X.
Music or dancing																		<u> </u>	-	-	-	•	•	•	•	X
academy	*				•		•	•	•		-	-	-	•	P	х	X	X	X	X				-	-	X
Night club				-		-				-			-	S	S		Х	х	X	X				-		
	NOTE!	Night Cl	ub provid	des enter	tainmen	t in addit	ion to a	or withou	alcuho	ic bevere	iges fon	premises)				**		^	^	-	-	•	•		X
Footnotes									9	9	9		11						_		-	- 1		5		
Offices	-		•	-	•	•		-	S	S	S		P	P	P	X	X	X	x	x	P	P		P	x	x
Pawn shop	-		•		•	•	•	-		-			•		P	X	Х	X	X	х	-		-	÷	-	X
Personal service															Р		.,		-			-		_		_^
establishment															r	X	X	X	X	X			-			X
Palmist(TDN)	•		-	•	•	-	٠	-		•		-		-	P	J.	X	J.	X	A.	-					X
Tattoo (5/10.73)	-		-		*		-			-	-	-			P	.Y	A.	A.	x	X			-			1.
Massage parlor	-									-	-	-			P	X	λ^{r}	X	X	X					. 0	X
			Shall be	in compl	liance wi	ith Code	Codes C	Chapter 1	9																-	-1
Photo finishing			•				•		-		-			-			X	X	Х	х	-					X
Photo finishing pickup								-							P	3*			_			_		_		
station															r	X	X	х	X	X	-		•			X
Photo finishing by																									_	
computer & Retail							-			-		-			P	X	X	X	A.	X		-	4	- 50	- 20	X
sales																			17			- 1	100		-	.1
Plumbing shop	٠		+	-		•					•					-	X	х	X	X		-		-		X
Page 130																								_		
Private sales (D &	x	x	x	x	x	x	x	х	х	х	х													_		_
E)14					**	^	^	^	^	^	^	*				-		X		-		X		-		х



SITE 'A' DATA	
ZONED:	CMU-1
TOTAL APPROXIMATE LAND SIZE:	0.54 ACRES
TOTAL BUILDING SQFT:	5,244 SQ.FT.
PARKING CALCULATIONS:	
RETAIL: 1 SPACE PER 300 SQ.FT. (2,244 SQ FT)	11 SPACES
STORAGE: 1 SPACE PER 4000 SQ.FT. (3,000 SQ FT)	1 SPACES
TOTAL PARKING REQUIRED:	12 SPACES
TOTAL PARKING PROVIDED:	11 SPACES

PRELIMINARY DRAWING FOR CONCEPTUAL USE ONLY. NOT FOR CONSTRUCTION, PERMITTING, OR TECHNICAL DELINEATION USE. ACTUAL DIMENSIONS ARE UNKNOWN AND SHOULD BE VERIFIED BY A LICENSED SURVEYOR. ALL EASEMENTS, SETBACKS, ZONING ORDINANCES AND OTHER RELATED SITE RESTRICTIONS TO BE VERIFIED BY THE CIVIL ENGINEER PRIOR TO START OF CIVIL DESIGN.



3337 OVERTON CROSSING ST. MEMPHIS, TN

#22243






UTILITY NOTES

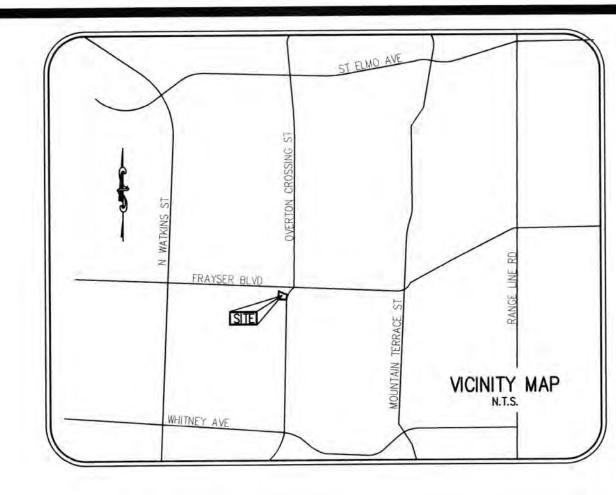
There are utilities, drain lines or sewer lines across this property that are not shown. The appropriate utility companies should be contacted for more specific locations and information on underground utilities.

Before digging in this area, call Tennessee One Call @ 1-800-351-1111 for field locations (request for ground markings) of underground utility lines.

MISCELLANEOUS NOTES

- Survey prepared for Cash America Central, Inc...
- 2. This survey was prepared in accordance with the laws of the State of Tennessee.
- Property is in the name of the Gail R. Schledwitz per Instrument Number 04208829 in the Shelby County Register's Office, Shelby County, Tennessee.
- 4. Bearings are relative to state plane coordinates (Tennessee NAD83).
- This survey was prepared without the benefit of abstract of title. No liability is assumed by the undersigned for loss relating to any matter that might be discovered by an abstract or title search of the property. This survey is based on the deeds of record as shown.
- The property shown hereon is subject to any existing easements, zoning restrictions,
 right—of—ways, restrictions and setback lines recorded or unrecorded in public records. No
 liability is assumed by the undersigned for loss relating to the existence of any such easements
 or restrictions.
- 7. Some features shown on this plat may be shown out of scale for clarity.
- 8. Visible address is 3337 Overton Crossing Street.
- The subject property has access to a public road.
- 10. Subsurface and environmental conditions were not examined or considered as part of this survey.
- 11. By map scaling and graphic plotting only, the subject property is located within an area having a Zone Designation "X" by the Federal Emergency Management Agency (FEMA), on Flood Insurance Rate Map No. 47157C0280F, with an effective date of September 28, 2007.





LEGEND

A/C CM OE INST. NO. P.B. PG P.O.B. R.O.W.	AIR CONDITIONER CHISEL MARK OVERHEAD ELECTRIC INSTRUMENT NUMBER PLAT BOOK PAGE POINT OF BEGINNING RIGHT OF WAY
PPØ	POWER POLE
GV	GAS VALVE
WM	WATER METER

BOLLARD
PROPERTY L
AWNING

CONCRETE

SURVEYOR'S DESCRIPTION

A tract of land situated in Memphis, Shelby County, Tennessee being the Gail R. Schledwitz property of record in Instrument Number 04208829 in the Shelby County Register's Office and being more particularly described as follows:

BEGINNING at a set chisel mark in the west line of Overton Crossing Street (40'from centerline) being the southeast corner of the Said A. Jaber and Osama A. Albrout property of record in Instrument Number 11002711 in said Register's Office, said point being 114.23 feet southwardly from the tangent intersection of said west line and the south line of Frayser Boulevard (80'R.O.W.); thence South 18 degrees 06 minutes 50 seconds West along said west line a distance of 39.80 feet

to a point of curvature; thence southwardly along said west line and along a curve to the left having a radius of 390.00 feet, a central angle of 10 degrees 01 minutes 21 seconds, a chord bearing of South 13 degrees 06 minutes 09 seconds West, a chord distance of 68.13 feet, a distance along its arc of 68.22 feet to a found 1 inch pipe being the northeast corner of the Russel Siegfried property of record in Instrument Number 16131832 in said Register's Office;

thence North 85 degrees 35 minutes 00 seconds West along the north line of said Siegfried property a distance of 164.93 feet to a found 1 inch pipe being the southeast corner of Lot 2 of Merritt Subdivision of record in Plat Book 37, Page 38 in said Register's Office; thence North 03 degrees 52 minutes 49 seconds East along the east line of Lots 2 and 1 of said Merritt Subdivision a distance of 168.77 feet to a point in the center of a concrete drainage

channel;
thence South 64 degrees 34 minutes 16 seconds East along the center of said channel a distance of 136.88 feet to an angle point;

thence South 72 degrees 26 minutes 02 seconds East along the center of said channel a distance of 60.02 feet to the POINT OF BEGINNING and containing 23,660 square feet or 0.543 acres of land,

SURVEYOR'S CERTIFICATE

I hereby certify that this survey meets the requirements of an urban land survey (Category 1), with a ratio of precision of the unadjusted survey of greater than 1:10,000 as per the Standards of Practice adopted by the Board of Examiners for Land Surveyors in the State of Tennessee; that this plat of survey represents an actual survey performed on the ground under my supervision.



Kenneth E. Francis, Jr., R.L.S. Tennessee Certificate Number 1567 Barge Waggoner Sumner & Cannon, Inc. BARGE WAGGONE SUMNER & SUMNER & CANNON, ENGINEERS ARCHITECTS PLANNERS SURV

IL R. SCHLEDWITZ PROPERTY OVERTON CROSSING STREET IS, SHELBY COUNTY, TENNESSEE

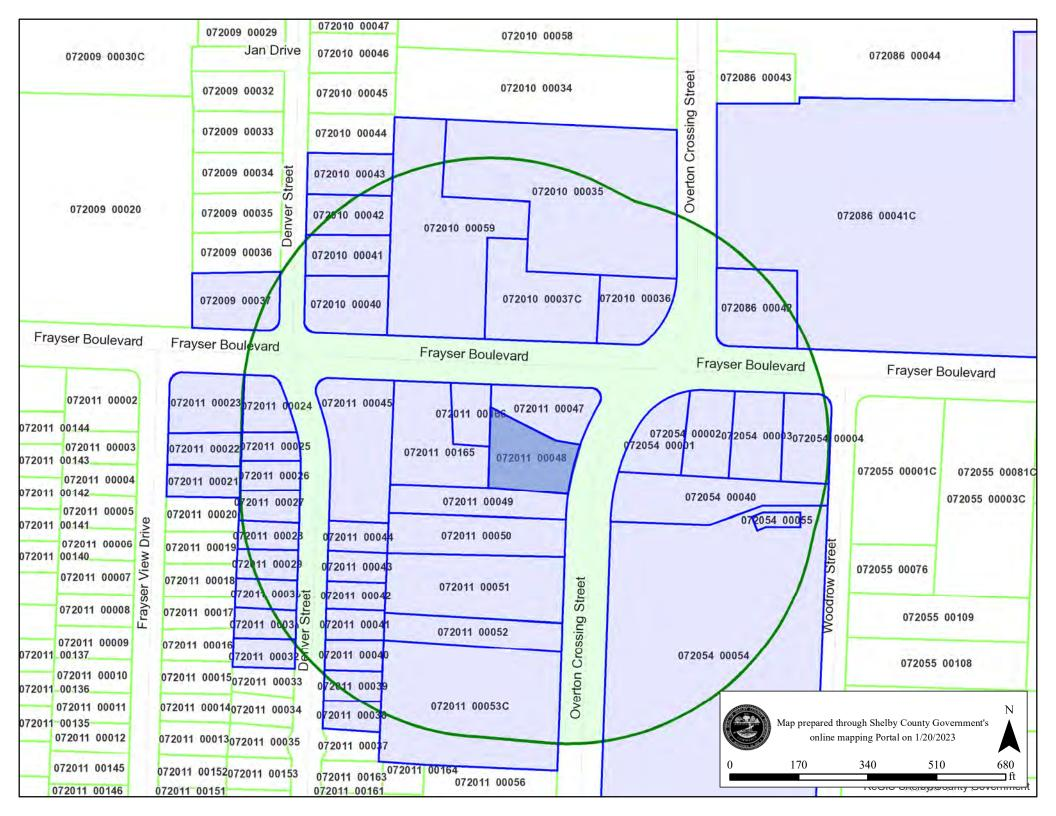
GAIL 3337

BOUNDARY

10/23/18 STAMPED ISSUE

SHEET 1 OF 1

FILE NO. 3650901



- 072086 00041C MEMPHIS BUSINESS ACADEMY 072010 00035 - J AND R LIBERI LLC 072010 00043 - WARE ELIZABETH J 072010 00041 - MITCHELL HERBERT L & PARTHENIA 072009 00037 - MITCHELL HERBERT & PARTHENIA 072011 00024 - HATCHETT CASSANDRA 072011 00045 - FULTHEIM GARY 072011 00165 - MEMPHIS FOODS LLC 072011 00047 - JABER SAID A AND OSAMA ALHROUT A 072054 00001 - S AND R OVERTON LLC 072054 00004 - TRAN HALX 072011 00025 - CAPLES CASSIE W 072011 00026 - SLAYDEN AARON 072011 00050 - GALLAGHER FAMILY LEASING CO LLC 072011 00028 - DE JESUS AUBREY N 072011 00044 - LOPEZ PAUL JR & TERESA J 072011 00051 - GALLAGHER FAMILY LEASING CO LLC 072011 00030 - CLAYBORNE CHENELL 072011 00042 - FRAYSER COMMUNITY DEVELOPMENT
- 072011 00031 COTTON JARVIOUS C & SABRINA SMITH
- 072011 00041 VB ONE LLC
- 072011 00052 GALLAGHER FAMILY LEASING CO LLC
- 072011 00032 COLLINS JAMES E
- 072011 00053C HUBBARD JANE
- 072011 00039 SHELBY COUNTY TAX SALE 17.01

- 072011 00038 CLARK DORIS M AND CHARLES E CLARK JR 072010 00059 - BHA INVESTMENT GROUP LLC 072010 00040 - GAMBLE FLORA J 072086 00042 - MAPCO PETROLEUM INC 072010 00036 - SHELLY DEBORAH 072011 00023 - HUGHES ERIC 072011 00166 - ABDIRASHID EDRIS M 072054 00002 - ALQIRM SALAH AND RAFAT M MASOUD 072054 00003 - AWWAD MAJDI 072011 00048 - CASH AMERICA CENTRAL INC 072011 00022 - PATTERSON BEVERLY AND DARYL L JOHNSON 072054 00040 - MEMPHIS BUSINESS ACADEMY 072011 00049 - SIEGFRIED RUSSELL 072011 00027 - MOORE DEMETRIUS R 072011 00040 - JACKSON NESBY E
- 072011 00029 WILLIAMS ESTER
- 072010 00042 BATTLE JOHN AND SHEILA BATTLE REVOCABLE
- 072054 00055 MEMPHIS BUSINESS ACADEMY
- 072054 00054 MEMPHIS BUSINESS ACADEMY
- 072011 00021 BAF 1 LLC
- 072011 00043 DMJL CORP
- 072010 00037C AUTOZONE INC

MEMPHIS BUSINESS ACADEMY TRAN HALX VB ONE LLC 454 POLO CLUB DR # 3306 OVERTON CROSSING ST # 5550 HUBER RD # GLENDALE HEIGHTS IL 60139 MEMPHIS TN 38127 HUBER HEIGHTS OH 45424 CAPLES CASSIE W J AND R LIBERI LLC GALLAGHER FAMILY LEASING CO LLC 16192 COASTAL HWY # 3339 DENVER ST # 3315 OVERTON CROSSING ST # LEWES DE 19958 MEMPHIS TN 38127 MEMPHIS TN 38127 WARE ELIZABETH J SLAYDEN AARON COLLINS JAMES E 3398 DENVER ST # 3333 DENVER ST # 815 NE 123 ST # MEMPHIS TN 38127 MEMPHIS TN 38127 SEATTLE WA 98125 MITCHELL HERBERT L & PARTHENIA GALLAGHER FAMILY LEASING CO LLC HUBBARD JANE 3371 DENVER ST # 3315 OVERTON CROSSING ST # 8607 LOXLEY FAIRWAY # MEMPHIS TN 38127 MEMPHIS TN 38127 CORDOVA TN 38018 MITCHELL HERBERT & PARTHENIA DE JESUS AUBREY N SHELBY COUNTY TAX SALE 17.01 2912 WHEELER ST # PO BOX 2751 3371 DENVER ST # MEMPHIS TN 38127 MEMPHIS TN 38101 HOUSTON TX 77004 HATCHETT CASSANDRA LOPEZ PAUL JR & TERESA J CLARK DORIS M AND CHARLES E CLARK JR 22265 DELTA CT # 3351 DENVER ST # 3288 DENVER ST # TEHACHAPI CA 93561 MEMPHIS TN 38127 MEMPHIS TN 38127 FULTHEIM GARY GALLAGHER FAMILY LEASING CO LLC BHA INVESTMENT GROUP LLC PO BOX 06116 # 3315 OVERTON CROSSING ST # 518 WINOKA CV E CHICAGO IL 60606 MEMPHIS TN 38127 COLLIERVILLE TN 38017 CLAYBORNE CHENELL MEMPHIS FOODS LLC GAMBLE FLORA J 3311 DENVER ST # 139 SOUTHWEST DR # 4393 BRIGHT RD # JONESBORO AR 72401 MEMPHIS TN 38127 HERNANDO MS 38632 JABER SAID A AND OSAMA ALHROUT A FRAYSER COMMUNITY DEVELOPMENT MAPCO PETROLEUM INC 3684 N WATKINS ST # 9100 GROVELAWN CV # 2424 RIDGE RD **ROCKWALL TX 75087** GERMANTOWN TN 38139 MEMPHIS TN 38127

COTTON JARVIOUS C & SABRINA SMITH

3303 DENVER ST

MEMPHIS TN 38127

SHELLY DEBORAH

BARTLETT TN 38135

5769 SPRINGLAKE RD #

S AND R OVERTON LLC

9375 OWL HILL DR #

ARLINGTON TN 38002

HUGHES ERIC 555 W 23RD ST #S-6D NEW YORK NY 10011

JACKSON NESBY E 3298 DENVER ST # MEMPHIS TN 38127

ABDIRASHID EDRIS M 2067 FRAYSER BLVD # MEMPHIS TN 38127

BATTLE JOHN AND SHEILA BATTLE REVOCABLE 4938 KIMBALL AVE # MEMPHIS TN 38117

ALQIRM SALAH AND RAFAT M MASOUD MEMPHIS BUSINESS ACADEMY 9375 OWL HILL DR # 2450 FRAYSER BLVD # LAKELAND TN 38002

MEMPHIS TN 38127

AWWAD MAJDI 2125 FRAYSER BLVD # MEMPHIS TN 38127

MEMPHIS BUSINESS ACADEMY 2450 FRAYSER BLVD # MEMPHIS TN 38127

CASH AMERICA CENTRAL INC 1600 W 7TH ST # FORT WORTH TX 76102

BAF 1 LLC 5001 PLAZA ON THE LAKE #200 AUSTIN TX 78746

PATTERSON BEVERLY AND DARYL L JOHNSON DMJL CORP 3340 FRAYSER VIEW DR # 4535 W SAHARA AVE #200 MEMPHIS TN 38127

LAS VEGAS NV 89102

MEMPHIS BUSINESS ACADEMY AUTOZONE INC 3306 OVERTON CROSSING # MEMPHIS TN 38127

PO BOX 2198 #8088 MEMPHIS TN 38101

SIEGFRIED RUSSELL 5764 RAYBEN CIR # MEMPHIS TN 38115

MOORE DEMETRIUS R 2841 RUSSELL BOND RD # MILLINGTON TN 38053

WILLIAMS ESTER 3317 DEVER ST # MEMPHIS TN 38127

SR Consulting Engineering 5909 Shelby Oaks Drive, Suite 200 Memphis TN 38134 SR Consulting Engineering 5909 Shelby Oaks Drive, Suite 200 Memphis TN 38134 SR Consulting Engineering 5909 Shelby Oaks Drive, Suite 200 Memphis TN 38134

SR Consulting Engineering 5909 Shelby Oaks Drive, Suite 200 Memphis TN 38134 SR Consulting Engineering 5909 Shelby Oaks Drive, Suite 200 Memphis TN 38134

Cash America Central, Inc. 1600 West 7th Street Fort Worth, Texas 76102 Cash America Central, Inc. 1600 West 7th Street Fort Worth, Texas 76102

Cash America Central, Inc. 1600 West 7th Street Fort Worth, Texas 76102

Cash America Central, Inc. 1600 West 7th Street Fort Worth, Texas 76102 Cash America Central, Inc. 1600 West 7th Street Fort Worth, Texas 76102



Shelby County Tennessee Shelandra Y. Ford

Shelby County Register

As evidenced by the instrument number shown below, this document has been recorded as a permanent record in the archives of the Office of the Shelby County Register.

18124276 12/05/2018 - 02:04 PM

12/03/2010 - 02:04 .	PM
6 PGS	
LAKECIA 1813379-18124276	
VALUE	1230000.00
MORTGAGE TAX	0.00
TRANSFER TAX	4551.00
RECORDING FEE	30.00
DP FEE	2.00
REGISTER'S FEE	1.00
WALK THRU FEE	0.00
TOTAL AMOUNT	4584.00

SHELANDRA Y FORD

REGISTER OF DEEDS SHELBY COUNTY TENNESSEE

THOMAS TITLE & ESCROW 6 F4 1089NTL

PREPARED BY AND AFTER **RECORDING RETURN TO:**

Cash America Central, Inc. 1600 West 7th Street Fort Worth, Texas 76102 ATTN: Chris Lee

GENERAL WARRANTY DEED

STATE OF TENNESSEE

§ §

KNOW ALL MEN BY THESE PRESENTS:

COUNTY OF SHELBY

That Gail R. Schledwitz ("Grantor") and spouse, Karl Schledwitz, for and in consideration of the sum of ten and no/100 dollars (\$10.00) and other good and valuable consideration to Grantor paid by Cash America Central, Inc., a Tennessee corporation ("Grantee"), the receipt and sufficiency of which are hereby acknowledged, has GRANTED, SOLD AND CONVEYED, and by these presents does GRANT, SELL AND CONVEY, unto Grantee all of the real property in Shelby County, Tennessee, described in Exhibit "A" attached hereto and made a part hereof, together with all improvements attached thereto (collectively, the "Property"), subject to the items in Exhibit "B" attached hereto and made a part hereof.

TO HAVE AND TO HOLD the Property, together with all and singular the rights and appurtenances thereto in anywise belonging unto Grantee and Grantee's successors and assigns forever; and Grantor does hereby bind Grantor and Grantor's successors and assigns to WARRANT AND FOREVER DEFEND all and singular the Property unto Grantee and Grantee's successors and assigns, against every person whomsoever lawfully claiming or to claim the same or any part thereof.

Title to the above described property is vested in Gail R. Schledwitz, Karl Schledwitz, husband of Gail R. Schledwitz, joins herein to grant, sell and convey, and does hereby grant, sell and convey, all right, title and interest he may have in said property by virtue of his marriage to the said Gail R. Schledwitz, but does not join in the covenants or warranties of this indenture.

Executed and effective as of the 3rd day of December, 2018.

Gail R. Schledwitz

Karl Schledwitz

STATE OF TENNESSEE

8

COUNTY OF SHELBY

8

This instrument was acknowledged before me this <u>3</u> day of December, 2018, by Gail R. Schledwitz and Karl Schledwitz, known to me personally or proved to me to be the persons stated in the herein described instrument, and acknowledged before me on this day that, being informed of the contents of the conveyance, they executed same voluntarily as a free act and deed.

Notary Public in and for the State of Tennessee

My Commission Expires October 19, 2022

Property Address: 3337 Overton Crossing Street, Memphis, TN 38127 And 1302 Poplar Avenue Memphis, TN 38104

Name and Address of the Property Owner: Cash America Central, Inc. a Texas corporation 1600 West 7th Street Fort Worth, TX 76102

Name & Address of the Person or Entity Responsible for Payment of Real Property Taxes:

Cash America Central, Inc. a Texas corporation
1600 West 7th Street
Fort Worth, TX 76102

Tax Parcel ID Number.: 072011 0048 & 020025 00009

I, or we, hereby swear or affirm that to the best of affiant's knowledge, information, and belief, the actual consideration for this transfer or value of the property transferred, whichever is greater, is \$1,230,000.00, which amount is equal to or greater than the amount which the property transferred would command at a fair and

Affiant

voluntary sale

Subscribed and sworn to before me this

of November, 2018,

Notary Public

My commission expires:

RICHARD M. HUDICEK Notary Public State of Texas ID # 128347877 Comm. Expires 05/31/2020

EXHIBIT "A"

Tract 1:

Part of Lot 20, Knight & Guy Subdivision, in Shelby County, Tennessee, and being more particularly described as follows:

BEGINNING at a point in Overton Crossing Road 135 feet south of the south line of Raleigh-Frayser Road, as measure in a straight line; thence southwardly with Overton Crossing Road 103 feet to a point;

thence westwardly parallel with Raleigh Frayser Road 200 feet to a stake; thence northwardly parallel to the east line of Lot 20, 174 feet to a point;

thence southeastwardly 212.3 feet to the point of beginning.

Being the same property conveyed to Gail R. Schledwitz in Quit Claim Deed filed for record 12-15-2004 at Instrument Number 04208829 as shown in the Register's Office of Shelby County, Tennessee.

Tract 2:

Parts of Lots 7 and 8 and 1/2 of Alley to North, JOHN BROWN Subdivision, of Lots 4 and 5, WILLIAM LAWRENCE Subdivision, City of Memphis, Shelby County, Tennessee, and being more particularly described as follows:

BEGINNING at a point in the present north line of Poplar Avenue 23 feet eastwardly from the intersection of said present north line of Poplar Avenue with the east line of North Claybrook Street:

thence eastwardly along the present north line of Poplar Avenue 77 feet to a P.K. Nail in the line dividing Lots 6 and 7;

thence northwardly with said dividing line and continuing in a straight line and parallel to North Claybrook Street 152.07 feet to a stake;

thence westwardly parallel to Poplar Avenue 100 feet to a chisel mark in the east line of North Claybrook Street;

thence southwardly along said east line of North Claybrook Street 129.07 feet to a point of curve; thence southeastwardly along a curve to the left having a radius of 23 feet 36.13 feet to the point of beginning.

Being the same property conveyed to Gail R. Schledwitz in Warranty Deed filed for record 12-31-1991 at Instrument Number CP 2737 as shown in the Register's Office of Shelby County, Tennessee.

EXHIBIT "B"

- 1. Taxes for the year 2019, a lien, not yet due and payable.
- 2. Deed restrictions recorded at Warranty Deed of record in Book 5091, Page 35 as recorded in the Register's Office of Shelby County, Tennessee. (TRACT 2)
- 3. Todd Creek Drainage District Easement recorded at Book 5476, Page 19 as shown in the Register's Office of Shelby County, Tennessee. (TRACT 1)
- 4. Reservation of Easement granted for establishing maintenance of public utilities, service for sewers, light, telephone and telegraph pole lines, underground conduits, etc. of record in Quit Claim Deed recorded in Book 1823, Page 506, in the Register's Office of Shelby County, Tennessee. (TRACT 2)

Tennessee Certification of Electronic Document

, Hilip	Frentice , do hereby make oath that I am a licensed attorney and/or th
custodian of t	Signer's Name the electronic version of the attached document tendered for registration herewith and that th
	correct copy of the original document executed and authenticated according to law.
	/ til. //n
	/ Signature
State of	Texas Dallas
County of $\overline{\underline{)}}$	Dallas
ersonally ap	peared before me, Richard M. Hudice K., a notary public for this county and
tate, <u>Hi</u>	ip Frentic , who acknowledges that this certification of an electronic
locument is t	rue and correct and whose signature I have witnessed Manage
	Notary Signature
	MY COMMISSION EXPIRES:
NOTARY'S SEA	RICHARD M. HUDICEK Notary Public State of Texas ID # 128347877 Comm. Expires 05/31/2020



City Hall - 125 N. Main Street, Suite 468 - Memphis, Tennessee 38103 - (901) 636-6619

June 20, 2023

Cash America Central Inc. 1600 W 7th Street Fort Worth, TX 76102

Sent via electronic mail to: jeff.cullum@firstcash.com

Cash America Planned Development

Case Number: PD 23-09

LUCB Recommendation: Approval with outline plan conditions

Dear applicant,

On Thursday, June 8, 2023, the Memphis and Shelby County Land Use Control Board recommended *approval* of your planned development application for the Cash America Planned Development, subject to the attached outline plan conditions.

This application will be forwarded, for final action, to the Council of the City of Memphis. The Council will review your application in a committee meeting prior to voting on it in a public hearing. The applicant or the applicant's representative(s) shall be in attendance at all meetings and hearings.

It is the applicant's responsibility to contact the City Council Records Office to determine when the application is scheduled to be heard at committee and in public session. The City Council Records Office may be reached at (901) 636-6792.

If for some reason you choose to withdraw your application, a letter should be mailed to the Land Use and Development Services Department of the Division of Planning and Development at the address provided above or emailed to the address provided below.

If you have questions regarding this matter, please feel free to contact me at (901) 636-6619 or via email at seth.thomas@memphistn.gov.

Respectfully,

eks franz

Seth Thomas

Letter to Applicant PD 23-09

Planner III
Land Use and Development Services
Division of Planning and Development

Cc: Cindy Reaves, SR Consulting, LLC File

Letter to Applicant PD 23-09

Outline Plan Conditions

- I. Uses Permitted:
 - A. Any use permitted in the CMU-1 District including a Pawn Shop. No Payday loans, Title loan or Flexible loans permitted. The hours of operation will be 10 AM to 6 PM Monday through Friday and 10 AM to 5 PM Saturday. The business is not open on Sundays.
 - B. No sale of guns or ammunition permitted.
- II. Bulk Regulations: The bulk regulations of the CMU-1 District shall apply.
- III. Access, Parking and Circulation:
 - A. The design and location of curb cuts shall be subject to review and approval by the City Engineer.
 - B. Any existing nonconforming curb cuts shall be modified to meet current City Standards or closed with curb, gutter and sidewalk.
 - C. All existing sidewalks and curb openings along the frontage of this site shall be inspected for ADA compliance. The developer shall be responsible for any reconstruction or repair necessary to meet City standards.
- IV. Landscaping, Screening & Lighting:
 - A. All refuse containers shall be completed screened from view from all adjacent properties and public roads.
 - B. All outdoor lighting shall be directed downward to the extent possible and shall not glare into public rights-of-way or onto adjacent properties.
 - C. All required landscaping and screening shall not conflict with any easements and shall not be placed on any sewer or drainage easements.
 - D. A Landscape plan shall be recorded with the final plat.

V. Signs:

- A. Attached and detached signs shall be permitted in accordance with CMU-1 District regulations.
- VI. The Land Use Control Board may modify the bulk, access, parking, landscaping and sign requirements if equivalent alternatives are presented.

Letter to Applicant PD 23-09

- VII. A final plan for recording shall be filed within five (5) years of approval by the Memphis City Council. The Land Use Control Board may grant extensions at the request of the applicant.
- VIII. Any final plan shall include the following:
 - A. The Outline Plan Conditions.
 - B. A Standard Subdivision Contract, if necessary, as required in Section 5.5 of Unified Development Code for any needed public improvements.
 - C. The exact location and dimensions, including height of all buildings or buildable areas, parking areas, and drives.
 - D. The number of employee parking, loading and docking spaces.
 - E. The location and ownership, whether public or private of any easement(s).
 - F. The one-hundred (100) year flood elevation.
 - G. All commons, open areas, lakes, drainage detention facilities, private streets, private sewers and private drainage systems shall be owned and maintained by a Property Owner's Association. A statement to this effect shall appear on the final plan.
 - H. Landscape Plan and elevations shall be recorded with the final plat.

CITY OF MEMPHIS COUNCIL AGENDA CHECK OFF SHEET

Planning & Development ONE ORIGINAL | ONLY STAPLED | **DIVISION TO DOCUMENTS Planning & Zoning COMMITTEE:** 11/07/2023 DATE **PUBLIC SESSION:** 11/07/2023 **DATE** ITEM (CHECK ONE) X ORDINANCE RESOLUTION X REQUEST FOR PUBLIC HEARING **ITEM CAPTION:** Zoning ordinance amending Ordinance No. 5367 of Code of Ordinance, City of Memphis, Tennessee, adopted on August 10, 2010, as amended, known as the Memphis and Shelby County Unified Development code, to authorize a zoning use district reclassification for land located on the south side of Cornell St. between Felts Station Rd. and Thomas St. By taking the land out of the Residential Urban - 3 (RU-3) Use District and including it in the Heavy Industrial (IH) Use District, known as case number Z 23-11 **CASE NUMBER:** Z 23-11 LOCATION: South side of Cornell St. between Felts Station Rd. and Thomas St. **COUNCIL DISTRICTS:** District 7 and Super District 8 – Positions 1, 2, and 3 **OWNER/APPLICANT:** Marcino Pigram **REPRESENTATIVES:** The Bray Firm, David Bray **REQUEST:** Rezoning of +/- 0.5 acres from Residential Urban – 3 (RU-3) to Heavy Industrial (IH) **RECOMMENDATION:** The Division of Planning and Development recommended Rejection The Land Use Control Board recommended Approval RECOMMENDED COUNCIL ACTION: Public Hearing Required Set date for first reading – October 10, 2023 Second reading – October 24, 2023 Third reading – November 7, 2023 PRIOR ACTION ON ITEM: APPROVAL - (1) APPROVED (2) DENIED (1)09/14/2023 DATE (1) Land Use Control Board ORGANIZATION - (1) BOARD / COMMISSION (2) GOV'T. ENTITY (3) COUNCIL COMMITTEE **FUNDING:** REQUIRES CITY EXPENDITURE - (1) YES (2) NO AMOUNT OF EXPENDITURE REVENUE TO BE RECEIVED SOURCE AND AMOUNT OF FUNDS **OPERATING BUDGET** CIP PROJECT # FEDERAL/STATE/OTHER ADMINISTRATIVE APPROVAL: **DATE POSITION** LUDS STAFF PLANNER **DEPUTY ADMINISTRATOR ADMINISTRATOR** DIRECTOR (JOINT APPROVAL) COMPTROLLER FINANCE DIRECTOR CITY ATTORNEY CHIEF ADMINISTRATIVE OFFICER

COMMITTEE CHAIRMAN



Memphis City Council Summary Sheet

Z 23-11

ZONING ORDINANCE AMENDING ORDINANCE NO. 5367 OF CODE OF ORDINANCE, CITY OF MEMPHIS, TENNESSEE, ADOPTED ON AUGUST 10, 2010, AS AMENDED, KNOWN AS THE MEMPHIS AND SHELBY COUNTY UNIFIED DEVELOPMENT CODE, TO AUTHORIZE A ZONING USE DISTRICT RECLASSIFICATION FOR LAND LOCATED ON THE SOUTH SIDE OF CORNELL ST. BETWEEN FELTS STATION RD. AND THOMAS ST. BY TAKING THE LAND OUT OF THE RESIDENTIAL URBAN — 3 (RU-3) USE DISTRICT AND INCLUDING IT IN THE HEAVY INDUSTRIAL (IH) USE DISTRICT, KNOWN AS CASE NUMBER Z 23-11

- Approval of this zoning district reclassification will be reflected on the Memphis and Shelby County Zoning Atlas; and
- No contracts are affected by this item; and
- No expenditure of funds/budget amendments are required by this item.

LAND USE CONTROL BOARD RECOMMENDATION

At its regular meeting on *Thursday, September 14, 2023,* the Memphis and Shelby County Land Use Control Board held a public hearing on the following application:

CASE NUMBER: Z 23-11

LOCATION: South side of Cornell St. between Felts Station Rd. and Thomas St.

COUNCIL DISTRICT(S): District 7, Super District 8 – Positions 1, 2, and 3

OWNER/APPLICANT: Marcino Pigram

REPRESENTATIVE: The Bray Firm, David Bray

REQUEST: Rezoning of \pm - 0.5 acres from Residential Urban – 3 (RU-3) to Heavy

Industrial (IH)

The following spoke in support of the application: David Bray, Marcino Pigram

The following spoke in opposition of the application: None

The Land Use Control Board reviewed the application and the staff report. A motion was made and seconded to recommend approval of the application.

The motion passed by a unanimous vote of 8-0

Respectfully,

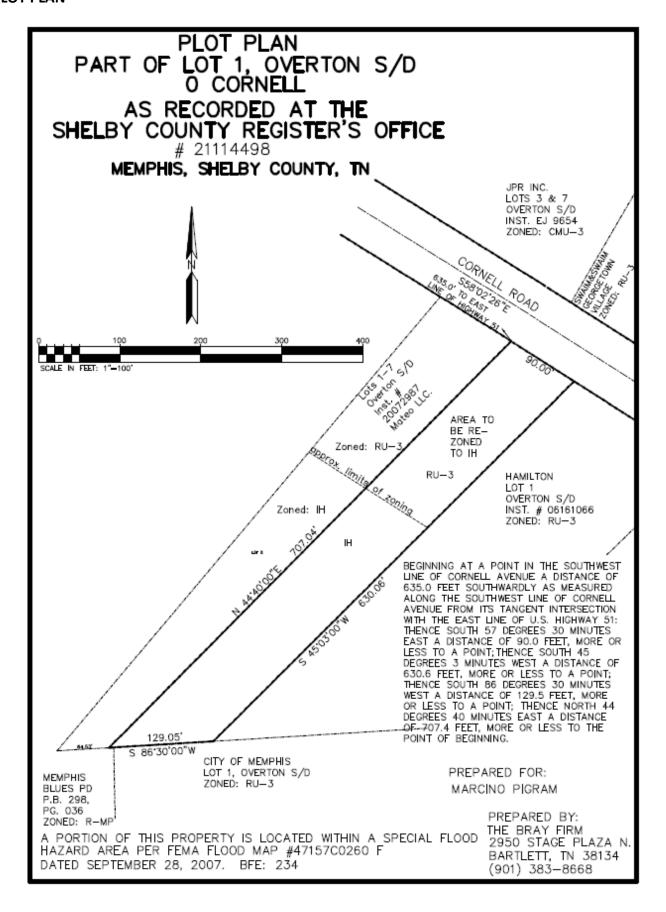
Nicholas Wardroup

Land Use and Development Services
Division of Planning and Development

whole Walne

Cc: Committee Members

File



ORDINANCE NO:	
----------------------	--

ZONING ORDINANCE AMENDING ORDINANCE NO. 5367 OF CODE OF ORDINANCE, CITY OF MEMPHIS, TENNESSEE, ADOPTED ON AUGUST 10, 2010, AS AMENDED, KNOWN AS THE MEMPHIS AND SHELBY COUNTY UNIFIED DEVELOPMENT CODE, TO AUTHORIZE A ZONING USE DISTRICT RECLASSIFICATION FOR LAND LOCATED ON THE SOUTH SIDE OF CORNELL ST. BETWEEN FELTS STATION RD. AND THOMAS ST. BY TAKING THE LAND OUT OF THE RESIDENTIAL URBAN – 3 (RU-3) USE DISTRICT AND INCLUDING IT IN THE HEAVY INDUSTRIAL USE DISTRICT, KNOWN AS CASE NUMBER Z 23-11

WHEREAS, a proposed amendment to the Memphis and Shelby County Unified Development Code, being Ordinance No. 5367 of the Code of Ordinances, City of Memphis, Tennessee, as amended, has been submitted to the Memphis and Shelby County Land Use Control Board for its recommendation, designated as Case Number: Z 23-11; and

WHEREAS, the Memphis and Shelby County Land Use Control Board has filed its recommendation and the Division of Planning and Development has filed its report and recommendation with the Council of the City of Memphis; and

WHEREAS, the Council of the City of Memphis has reviewed the aforementioned amendment pursuant to Tennessee Code Annotated Section 13-4-202(B)(2)(B)(iii) and has determined that said amendment is consistent with the Memphis 3.0 General Plan; and

WHEREAS, the provisions of the Code of Ordinances, City of Memphis, Tennessee, as amended, relating to the proposed amendment, have been complied with.

NOW THEREFORE, BE IT ORDAINED, BY THE COUNCIL OF THE CITY OF MEMPHIS:

SECTION 1:

THAT, the Memphis and Shelby County Unified Development Code, Ordinance No. 5367 of the Code of Ordinances, City of Memphis, as amended, be and the same hereby is amended with respect to Use Districts, as follows:

BY TAKING THE FOLLOWING PROPERTY OUT OF THE RESIDENTIAL URBAN – 3 (RU-3) USE DISTRICT AND INCLUDING IT IN THE HEAVY INDUSTRIAL USE DISTRICT.

The following property located in the City of Memphis, Tennessee being more particularly described as follows:

PARCEL 1

PART OF THE R.L. PHELPS 27.6 ACRE TRACT, UNRECORDED, IN MEMPHIS, SHELBY COUNTY, TENNESSEE, AND BEING MORE PARTICULARLY DESCRIBED AS FOLLOWS:

BEGINNING AT A POINT IN THE SOUTHWEST LINE OF CORNELL AVENUE A DISTANCE OF

635 FEET SOUTHWESTARDLY AS MEASURED ALONG THE SOUTHWEST LINE OF CORNELL AVENUE FROM ITS TANGENT INTERSECTION WITH THE EAST LINE OF U.S. HIGHWAY 51; THENCE SOUTH 57 DEGREES 30 MINUTES EAST A DISTANCE OF 90 FEET, MORE OR LESS TO A POINT; THENCE SOUTH 45 DEGREES 3 MINUTES WEST A DISTANCE OF 630.6 FEET, MORE OR LESS TO A POINT, THENCE SOUTH 86 DEGREES 30 MINUTES WEST A DISTANCE OF 129.5 FEET, MORE OR LESS TO A POINT; THENCE NORTH 44 DEGREES 40 MINUTES EAST A DISTANCE OF 707.4 FEET, MORE OR LESS TO THE POINT OF BEGINNING.

SECTION 2:

THAT, the Zoning Administrator of the Division of Planning and Development be, and is hereby directed to make the necessary changes in the Official Use District Maps to conform to the changes herein made; that all official maps and records of the Memphis and Shelby County Land Use Control Board and the City of Memphis be, and they hereby are, amended and changed so as to show the aforementioned amendment of the said Zoning Ordinance.

SECTION 3:

THAT, this ordinance take effect from and after the date it shall have been passed by the Council, signed by the Chairman of the Council, certified and delivered to the Office of the Mayor in writing by the comptroller, and become effective as otherwise provided by law.

ATTEST:

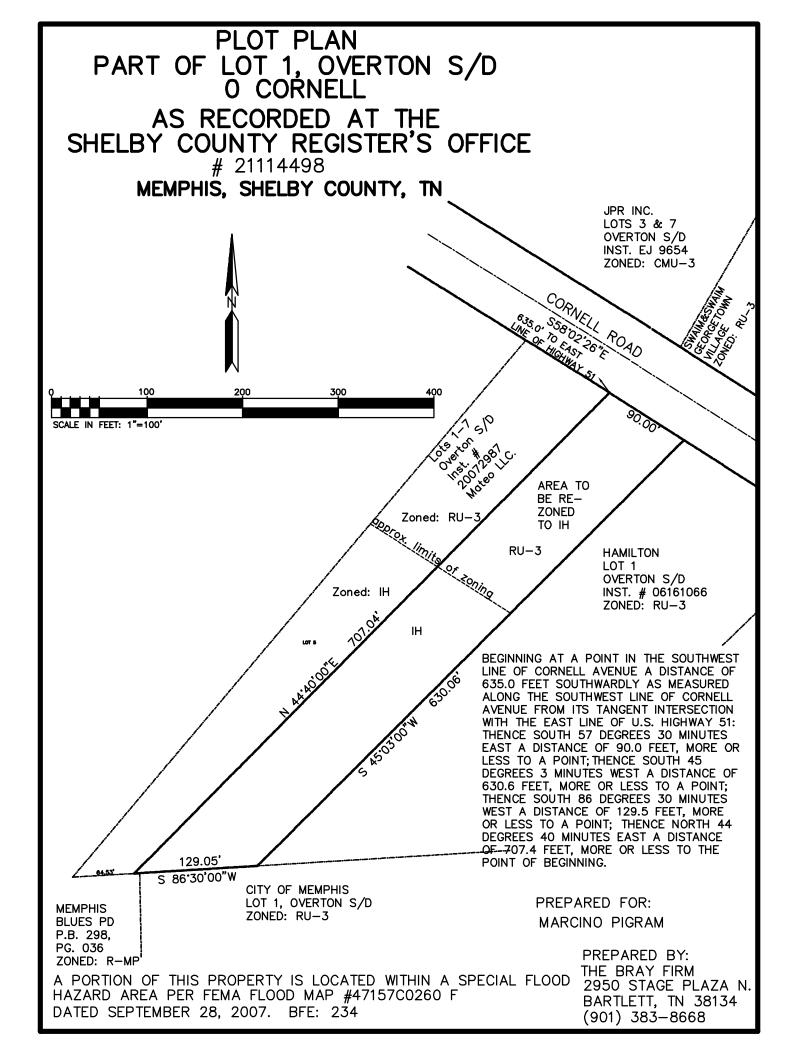
Division of Planning and Development

– Land Use and Development Services CC:

- Office of Construction Enforcement

Shelby County Assessor

//: ATTACHMENTS **Plot Plan**



dpd STAFF REPORT

AGENDA ITEM: 10

CASE NUMBER: Z 2023-011 L.U.C.B. MEETING: September 14, 2023

LOCATION: 0 Cornell St, Frayser

COUNCIL DISTRICT: District 7 and Super District 9 – Positions 1, 2, and 3

OWNER/APPLICANT: Marcino Pigram

REPRESENTATIVE: David G. Bray, P.E., The Bray Firm

REQUEST: Rezone +/- 0.5 acres from Residential Urban – 3 (RU-3) to Heavy Industrial (IH)

AREA: +/-0.5 acres

EXISTING ZONING: Residential Urban – 3 (RU-3)

CONCLUSIONS

- 1. The request is to rezone +/- 0.5 Acres from Residential Urban 3 (RU-3) to Heavy Industrial (IH).
- 2. Staff recommends *rejection* of this request due to its inconsistency with the Memphis 3.0 Comprehensive Plan.
- 3. Even if comprehensive plan consistency were not considered, staff would find the allowance of additional industrial uses in the proximity of nearby residences inappropriate.
- 4. This request is also inconsistent with the Mid-South Resiliency Plan, see Office of Sustainability and Resilience comments pg. 14.

CONSISTENCY WITH MEMPHIS 3.0

This proposal is *inconsistent* with the Memphis 3.0 General Plan per the land use decision criteria. See further analysis on page 16 of this report.

RECOMMENDATION

Rejection

Staff Writer: Nicholas Wardroup E-mail: nicholas.wardroup@memphistn.gov

Staff Report Z 2023-009

August 10, 2023 Page 2

GENERAL INFORMATION

Street Frontage: Cornell Street +/- 90 linear feet

Zoning Atlas Page: 1630

Parcel ID: 069065 00005

Existing Zoning: Residential Urban – 3 (RU-3)

Requested Zoning: Heavy Industrial (IH)

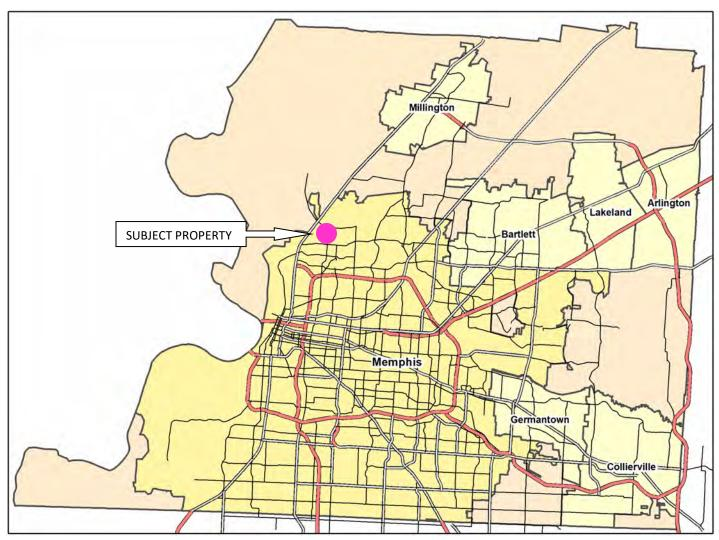
NEIGHBORHOOD MEETING

The meeting was held on Monday, July 24, 2023.

PUBLIC NOTICE

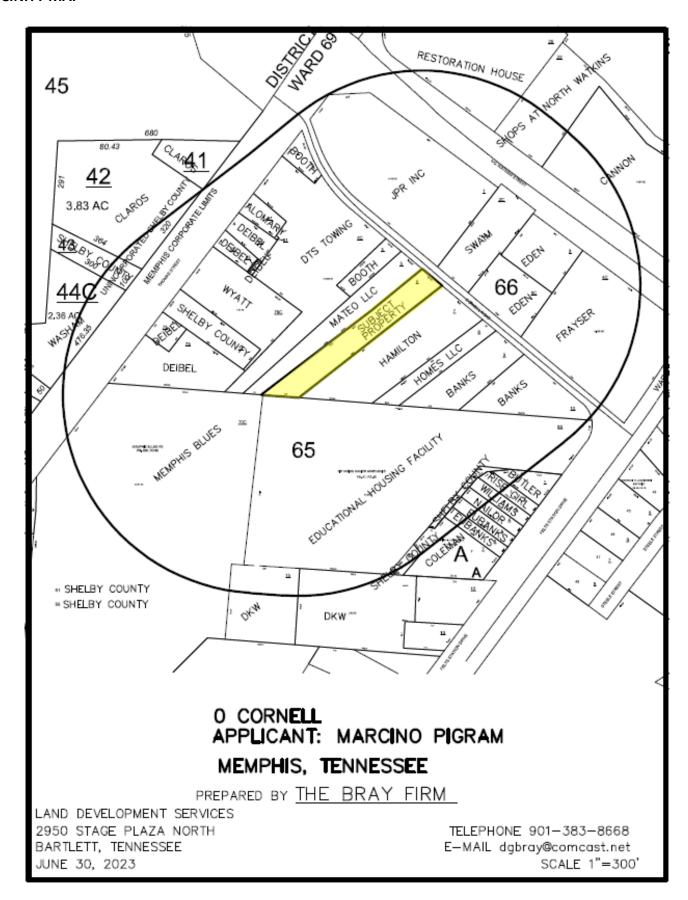
In accordance with Sub-Section 9.3.4A of the Unified Development Code, a notice of public hearing is required to be mailed and signs posted. A total of 30 notices were mailed on August 24, 2023, and a total of 1 sign posted at the subject property. The sign affidavit has been added to this report.

LOCATION MAP



Subject property located within the pink circle, Frayser

VICINITY MAP



In the following maps, the subject property is outlined in cyan.

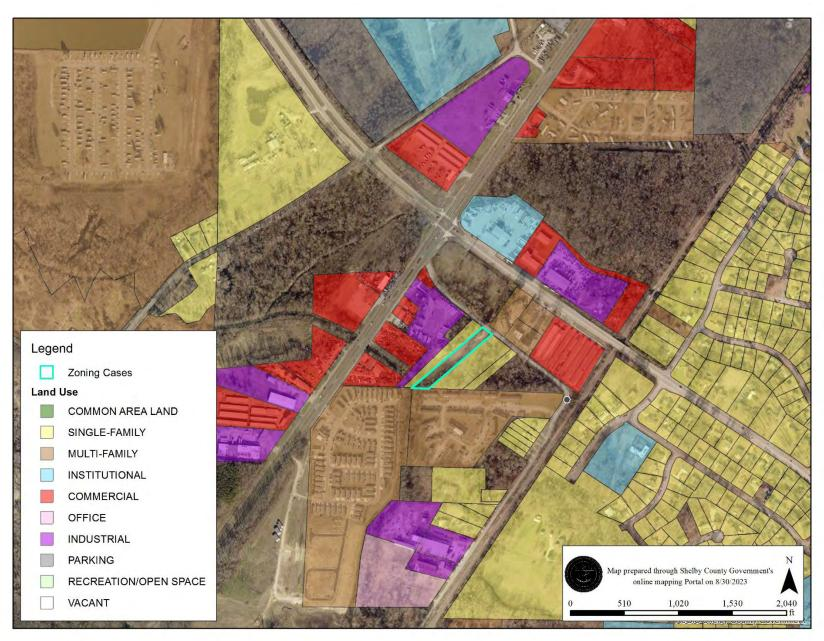
AERIAL



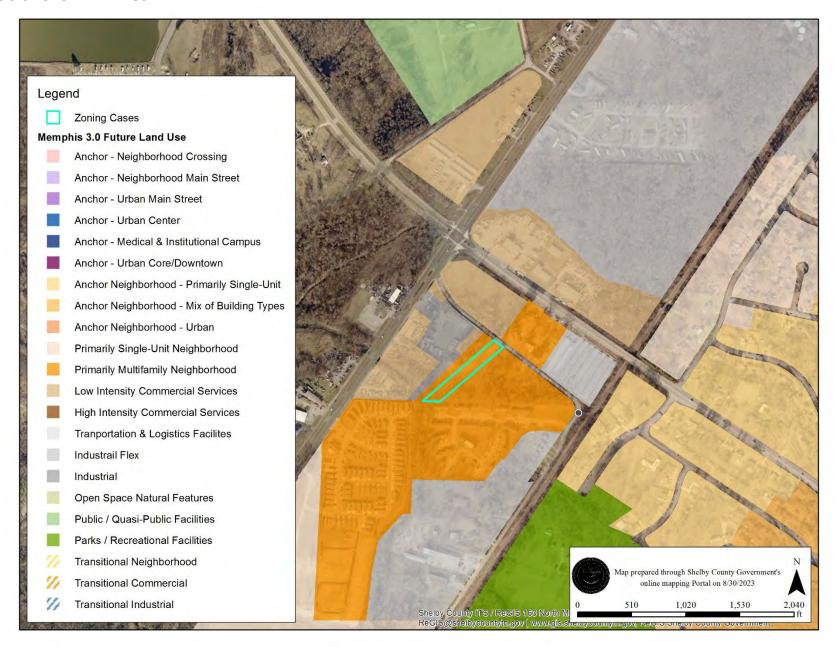
ZONING MAP



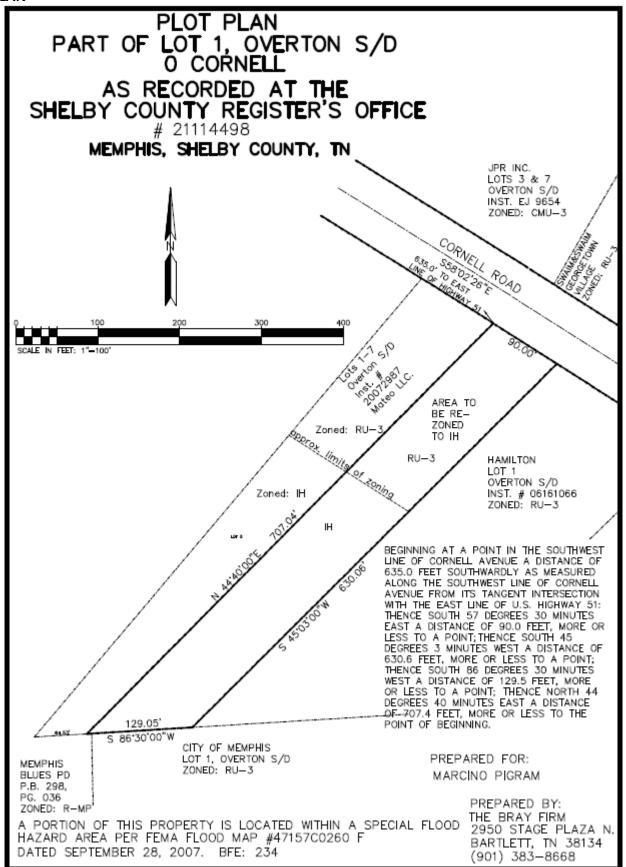
LAND USE MAP



MEMPHIS 3.0 FUTURE LAND USE




PLOT PLAN



SITE PHOTOS



View of subject property from Cornell St. looking southeast.



View of subject property from Cornell St. looking southwest.

Staff Report Z 2023-009 August 10, 2023 Page 11

STAFF ANALYSIS

Request

The application and letter of intent have been added to this report.

The request is to rezone +/- 0.5 acres from Residential Urban – 3 (RU-10) to Heavy Industrial (IH) zoning district.

Review Criteria

Staff *disagrees* the review criteria as set out in Sub-Section 9.5.7B of the Unified Development Code are met. The exact language of these criteria is listed below and followed by more detailed staff analysis.

9.5.7B Review Criteria

In making recommendations, the Land Use Control Board shall consider the following matters:

9.5.7B(1)	Consistency with	th any plans	to be considered	(see Chapter 1.9);

- 9.5.7B(2) Compatibility with the present zoning (including any residential corridor overlay district) and conforming uses of nearby property and with the character of the neighborhood;
- 9.5.7B(3) Suitability of the subject property for uses permitted by the current versus the proposed district;
- 9.5.7B(4) Whether the proposed change tends to improve the balance of uses, or meets a specific demand in the City or County; and
- 9.5.7B(5) The availability of adequate police services, fire services, school, road, park, wastewater treatment, water supply and stormwater drainage facilities for the proposed zoning.

Criteria Analysis

1. The requested rezoning is inconsistent with the Memphis 3.0 comprehensive plan. This site is designated as a primarily multifamily neighborhood by the future land use map. Memphis 3.0's land use decision criteria, in combination with Tennessee state law's requirement that zoning changes be consistent with the approved comprehensive plan (if one exists), are sufficient to recommend rejection of this request. The exact language of the Memphis 3.0 land use decision criteria is included on pages 19-20.

Staff recognizes that the site's proximity to future industrial uses may lead the Board to reasonably disagree with our consistency determination. We find however, that this request also falls short several of the other UDC 9.5.7B criteria (see below). Our recommendation, therefore, would stand even if comprehensive planning consistency were not to be considered.

- 2. Staff has determined that the allowance of additional IH uses would be incompatible with the existing multifamily land uses in the immediate vicinity, potentially damaging property owners and residents.
- 3. Staff cites the Memphis 3.0 future land use map, sewer availability, and proximity to existing multifamily developments in determining that this site is suitable for RU-3 uses. Our analysis of criterion #3 therefore supports our general recommendation of rejection.
- 4. Staff does not find that the proposed change would improve the balance of uses in the City. We are concerned that it would further undermine the potential for future residential development of the nearby vacant parcels zoned RU-3.

5. This site is adequately served by the necessary public services for both the existing and requested permissible uses.

Site Description

The subject site roughly the northeastern third of a lot known as parcel 069065 00006 located near the City of Memphis's northwestern boundary. The remainder of the lot already zoned IH and the applicant is seeking to rezone the subject portion to facilitate the use of the entire lot for similar uses. The site is currently vacant.

As shown by the land use map (pg. 7), the site primarily abuts single-family residential uses. Commercial, industrial, and auto-oriented uses exist the to west along Thomas St and to the north along N Watkins St. Three large multifamily complexes surround the site to the south and northeast.

Conclusions

- 1. The request is to rezone +/- 0.5 Acres from Residential Urban 3 (RU-3) to Heavy Industrial (IH).
- 2. Staff recommends *rejection* of this request due to its inconsistency with the Memphis 3.0 Comprehensive Plan.
- 3. Even if comprehensive plan consistency were not considered, staff would find the allowance of additional industrial uses in the proximity of nearby residences undesirable.
- 4. This request is also inconsistent with the Mid-South Resiliency Plan, see Office of Sustainability and Resilience comments pg. 14.

RECOMMENDATION

Staff recommends rejection.

August 10, 2023 Page 13

DEPARTMENTAL COMMENTS

The following comments were provided by agencies to which this application was referred:

City/County Engineer:

1. Standard Public Improvement Contract or Right-Of-Way Permit as required in Section 5.5.5 of the Unified Development Code.

Sewers:

2. City sanitary sewers are available to serve this development.

City/County Fire Division: No comments received.

City Real Estate: No comments received.

City/County Health Department: No comments received.

Shelby County Schools: No comments received.

Construction Code Enforcement: No comments received.

Memphis Light, Gas and Water: No comments received.

Office of Sustainability and Resilience:



MEMORANDUM

To: Nicholas Wardroup, LUDS Intern

From: Robin Richardson, Planner

Date: August 28, 2023

Subject: OSR Comments on Z 23-011: FRAYSER

General Comments & Analysis:

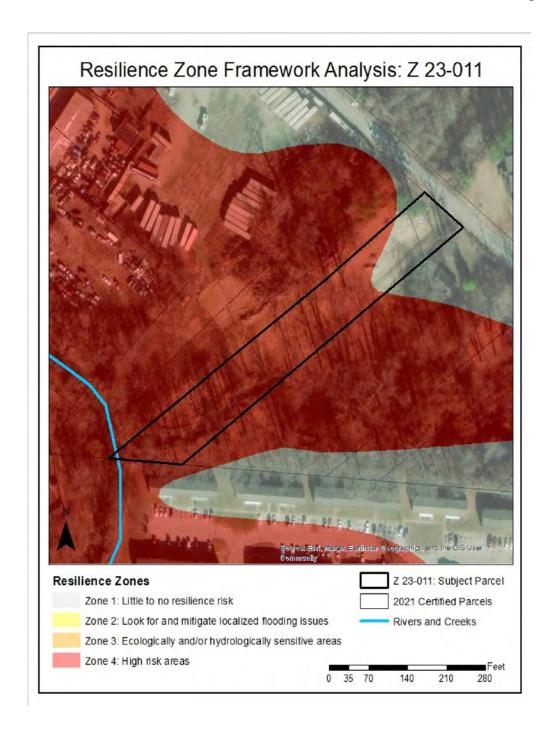
Located in Zones 1 and 4 of the Resilience Zone Framework:

Zone 1 areas have the lowest level of development risk and conflict. These areas avoid high risk disaster zones, such as floodplains, and they also do not conflict with sensitive ecological areas. These areas are the most straightforward for development, and development would have the lowest impact on regional resilience. Consider incorporating the protection of ecological assets while balancing the promotion of low-impact site design and compact development typologies in appropriate areas.

Zone 4 areas are high risk locations, namely riparian corridors, floodplains, and especially high vulnerability to earthquakes. Development in these locations is often directly at risk for flooding. Although these risks could be mitigated through the construction of major flood control infrastructure and higher seismic construction standards, it is generally advisable to avoid these areas for future development whenever possible. Efforts should be made to protect and further prevent development within Zone 4 for the purposes of mitigating the risk exposure to health and safety.

The site's designation in Zone 4 is due to its location within the 100-year and 500-year floodplains for Todd Creek. This creek is a tributary of the Loosahatchie River, which is located just over a mile west of the site. The Tennessee Department of Environmental Conservation (TDEC) has determined that neither body of water is currently supporting its classified uses due to poor water quality.

The applicant is requesting a rezoning of this parcel to IH in order for the parcel to be located in only one zone as opposed to two. According to the Shelby County Zoning Atlas, this parcel is currently zoned in both Residential Urban-3 (RU-3) and Industrial-Heavy (IH).



Consistent with the Mid-South Regional Resilience Master Plan best practices: No

This rezoning request is generally inconsistent with the Mid-South Regional Resilience Master Plan. Section 4.1 – Resilient Sites discourages development within sensitive areas such as floodplains, and increasing the intensity of zoning for a parcel within the floodplain would be in conflict with that part of the plan.

Consistent with the Memphis Area Climate Action Plan best practices: N/A

Recommendations: Staff recommends denial of this rezoning request.

Office of Comprehensive Planning:

Comprehensive Planning Review of Memphis 3.0 Consistency

This summary is being produced in response to the following application to support the Land Use and Development Services department in their recommendation: LUCB Z 23-11: Frayser

Site Address/Location: 0 Cornell Avenue (Parcel 069065 00006)

Overlay District/Historic District/Flood Zone: Not located in an overlay or historic district, Located in a floodplain and flood zone with a 0.2% Annual Chance Flood Hazard Future Land Use Designation: Primarily Multifamily Neighborhood (NM)

Street Type: N/A

The applicant is seeking to rezone a parcel with RU-3 zoning to EMP zoning.

The following information about the land use designation can be found on pages 76 – 122: 1. Future

Land Use Planning Map



Red polygon indicates the application site on the Future Land Use Map.

2. Land Use Description/Intent

Primarily Multifamily Neighborhood (NM) are residential neighborhoods consisting primarily of multi-unit buildings that are not near a Community Anchor. Graphic portrayal of NM is to the right. "NM" Form & Location Characteristics

Attached, semi-detached, and detached House-scale and some block-scale buildings, Primarily residential with mixed use encouraged along avenues, boulevards and parkways as identified in the Street Types Map, 1-3+ stories height; Beyond 1/2 mile from a Community Anchor

"NM" Zoning Notes

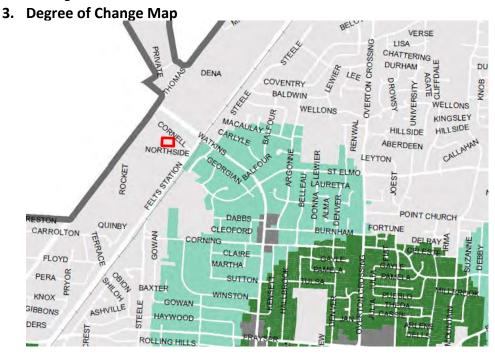
Generally compatible with the following zone districts: R-E, R-15, R-10, R-8, R-6 in accordance with Form and characteristics listed above.

Existing, Adjacent Land Use and Zoning

Existing Land Use and Zoning: Vacant lot, RU-3

Adjacent Land Use and Zoning: Multifamily, Industrial, Vacant; IH, CMU-3

Overall Compatibility: This requested use is not compatible with the land use description/intent, form & location characteristics. Additionally, it is not compatible with zoning notes, and existing, adjacent land use and zoning.



Red polygon denotes the proposed site on the Degree of Change Map. There is no Degree of Change.

- 4. Degree of Change Description N/A
- 5. Objectives/Actions Consistent with Goal 1, Complete, Cohesive, Communities N/A

6. Pertinent Sections of Memphis 3.0 that Address Land Use Recommendations N/A

Consistency Analysis Summary

The applicant is seeking to rezone a parcel with RU-3 zoning to EMP zoning. This requested use is not compatible with the land use description/intent, form & location characteristics. Additionally, it is not compatible with zoning notes, and existing, adjacent land use and zoning.

Based on the information provided, the proposal is <u>INCONSISTENT</u> with the Memphis 3.0 Comprehensive Plan.

Summary Compiled by: Melanie Batke Olejarczyk, Comprehensive Planning.

MEMPHIS 3.0 LAND USE DECISION CRITERIA

Using The Plan

Legal Basis

Tennessee Code Annotated Section 13-4-202 provides for the manner in which a general plan is adopted by the Board and the City Council. TCA Section 13-4-202(B)(2)(B)(iii) states once the general plan is adopted by the Council, all land use decisions in the City shall thereafter be consistent with the plan. For the purposes of defining "consistency," only those elements of the plan related to land use decisions become effective pursuant to the guidance on the following pages. All other sections of the plan are intended as a guide and only for planning purposes.

Future Land Use Planning Map Purpose

The heart of the Memphis 3.0 Comprehensive Plan is the Future Land Use Planning Map. The Future Land Use Planning Map helps guide the City on land use decisions, streets, transportation, transit, public investments in infrastructure and civic spaces, and investments and incentives in housing, neighborhoods, and job centers. The value of the Future Land Use Planning Map is its clarity and predictability in how these resources can be invested in Memphis.

Between November, 2017, through August, 2018, the planning team combined its efforts with various organizations, artists, and architects/ designers to engage Memphians in all 14 districts in a series of three



72 Our Framowork For Change Memphis 3

USING THE PLAN

workshops conducted to envision the future of the neighborhoods that shaped the Future Land Use Planning Map. Each set of district workshops culminated in a draft map for the area.

It is important to understand what the Future Land Use Planning Map is not. The Future Land Use Planning Map does not replace or change zoning. The Future Land Use Planning Map does not have the authority to allow the uses shown to be built by-right; it guides. Only the zoning code (the Unified Development Code or UDC) and decision-making bodies such as the Memphis City Council, Memphis and Shelby County Land Use Control Board, and Memphis and Shelby County Board of Adjustment can allow uses to be built. In those instances where a request goes before one of these bodies, the Future land use planning map is a guide for the decisions made. The guidelines, review, and process for applications subject to historic zoning through the Memphis Landmarks Commission do not change as a result of the Comprehensive Plan.

Zoning and Overlays

Adopted land use does not alter, circumvent, or supersede established zoning or overlays in the Unified Development Code (UDC). The zoning map in the UDC is not changed as a result of the adoption of the Comprehensive Plan, nor does the effect of zoning change. Proposed developments that meet zoning standards are still by-right. And proposed developments requiring a variance from zoning standards still require approval from City Council, Land Use Control Board, Board of Adiustment, even if they conform to recommended land use.

Likewise, areas of the City that are zoned with an overlay (such as the Midtown Overlay) or historic overlay (or local Landmarks district) are not changed as a result of plan adoption. If anything, these areas are strengthened by the recommended land use, degree of change, and recommended actions of the plan. Any changes to zoning as a result of recommended land use will be addressed in a Small Area Plan, which is described in more detail in a later section of the plan.

In order to reinforce this point, the following language shall be added to the UDC: The Memphis 3.0 General Plan shall be used to guide land use decisions but not in any way supplant the regulations of this Code [the UDC], including but not limited to its Zoning Map or Overlay Districts. A determination of consistency with Memphis 3.0 shall not supersede the approval criteria and findings of fact required for individual land use decisions, as provided in this Code."

Decision Criteria

Pursuant to the legal basis of the plan, the test of 'consistency' with the plan is only applied to land use decisions, or when an application is made to change or deviate from zoning. The steps below describe the decision process that will be used to determine consistency, and that will be added to the UDC. This criteria is to be used by staff from Office of Planning and Development (OPD) and Office of Comprehensive Planning (OCP) to review development proposal applications submitted to OPD in order to make an interpretation of consistency in their staff recommendations. This criteria is intended to guide the various bodies in position of making decisions on applications in their interpretations of consistency, as well. In instances where a determination is made that consistency is met, this does not constitute or require approval of a proposal. A determination of consistency shall not supercede the approval criteria and findings of fact for individual land use decisions as provided in the Unified Development Code (UDC).

When making land use decisions, the Land Use Control Board, Memphis City Council and Board of Adjustment shall consider all of the following elements of the Memphis 3.0 General Plan in its determination of consistency:

- 1. The Future Land Use Planning Map:
- The land use category descriptions and graphic portrayals, including whether the proposed use would be compatible with the zone districts listed in the zoning notes, the proposed building(s) fit the listed form and location characteristics, and existing, adjacent land uses and zoning;
- The degree of change map
- 4. The degree of change descriptions:
- The objectives and actions articulated in Goal 1, Complete, Cohesive Communities; and
- Any other pertinent sections of the Memphis 3.0 General Plan that address land use recommendations.
- 7. When making recommendations to the Land Use Control Board, Memphis City Council and Board of Adjustment and when consulting with applicants on the appropriateness of a particular land use application, the Office of Planning and Development shall consider all of the sections of the Memphis 3.0 General Plan cited in Paragraphs 1 through 6 of this Sub-Section in its determination

Mamphis 3.0 Our Framiliework Fox Change 73

LETTER OF INTENT



Telephone 901-383-8668 2950 Stage Plaza North Bartlett, Tennessee 38134

June 30, 2023

Brett Ragsdale Memphis and Shelby County Division of Planning and Development 125 North Main Street Memphis, Tennessee 38103

RE: Re-zoning application for 0 Cornell (Parcel ID 069065 00006)

Existing zoning: RU-3 on front ½ of property Proposed zoning: IH to match rear of property

Mr. Ragsdale;

Please find attached the above referenced application for a rezoning of the front portion (approximately 250 feet deep) of the subject property, a 1.685 acre tract, from RU-3 to IH. The subject property has frontage on Cornell. The rear of the property is zoned IH but the property cannot be utilized in this manner as the front portion is zoned RU-3. Rezoning of the front portion of this tract would allow this property to be utilized in a similar fashion as the other parcels west of this site towards Thomas Street.

Thank you for considering this request. If you have any questions or need any additional information, please feel free to call.

Sincerely,

David Gean Bray, P.E.

SIGN AFFIDAVIT

AFFIDAVIT

	m, depose and say that at 5:00 Pm 3. I posted a Public Notice Sign(s) pertaining
Land Use Action (Planned DevelopmentX	missioners for consideration of a proposed Special Use Permit, Zoning Closure), a photograph of said sign(s) being
Owner, Applicant of Representative	8/10/2023 Date
Subscribed and sworn to before me this 10th day Molary Public My commission expires: 08/08/26	of Ougust , 2023.
, olb	STATE OF TENNESSEE NOTARY PUBLIC OF STATE OF STA

LETTERS RECEIVED

No letters received at the time of completion of this report.



Record Summary for Rezoning

Record Detail Information

Record Type: Rezoning Record Status: Pending

Opened Date: June 30, 2023

Record Number: Z 2023-011 Expiration Date:

Record Name: 0 Cornell Rezoning

Description of Work: Reznoning request for 0 Cornell from RU-3 to EMP

Parent Record Number:

Address:

0 cornell 38105

Owner Information

Primary Owner Name

Y PIGRAM MARCINO

Owner Address Owner Phone

21 NEELY ST, MEMPHIS, TN 38105

Parcel Information

069065 00006

Data Fields

PREAPPLICATION MEETING

Name of DPD Planner Chip Saliba
Date of Meeting 06/07/2023
Pre-application Meeting Type In Person

GENERAL INFORMATION

Is this application in response to a citation from No

Page 1 of 2 Z 2023-011

GENERAL INFORMATION

Construction Code Enforcement or Zoning

Letter?

Have you held a neighborhood meeting? No If yes, please provide additional information -

GIS INFORMATION

Central Business Improvement District No
Case Layer Class -

Class Downtown Fire District No
Historic District Land Use Municipality -

Overlay/Special Purpose District Zoning -

Zoning State Route Lot -

Subdivision Planned Development District Wellhead Protection Overlay District No

Contact Information

Name Contact Type
PIGRAM MARCINO APPLICANT

Address

Phone

(901)288-6437

Fee Information						
Invoice #	Fee Item	Quantity	Fees	Status	Balance	Date Assessed
1482796	Non-Residential Rezoning - 5 acres or less	1	1,000.00	INVOICED	0.00	06/30/2023
1482796	Credit Card Use Fee (.026 x fee)	1	26.00	INVOICED	0.00	06/30/2023

Total Fee Invoiced: \$1,026.00 Total Balance: \$0.00

Payment Information

Payment Amount Method of Payment \$1,026.00 Credit Card

Page 2 of 2 Z 2023-011

City Hall - 125 N. Main Street, Suite 468 - Memphis, Tennessee 38103 - (901) 636-6619

Property Owner's Affidavit

OWNER: Includes the holder of legal title as well as holders of any equitable interest, such as trust beneficiaries.

Memphis and Shelby County Unified Development Code Section 12.3.1

contract purchasers, option holders, lessees under leases having an unexpired term of at least ten years, and the like. Whenever a statement of ownership is required by the Memphis and Shelby County Unified Development Code, full disclosure of all legal and equitable interest in the property is required. Memphis and Shelby County Unified Development Code Section 12.3.1. 1, MAIRCING TIGIRAM Marien , state that I have read the definition of (Sign Name) "Owner" as outlined in the Memphis and Shelby County Unified Development Code Section 12.3.1 and hereby state 6/29/2023 that (select applicable box): I am the owner of record as shown on the current tax rolls of the county Assessor of Property; the mortgage holder of record as shown in the mortgage records of the county Register of Deeds; purchaser under a land contract; a mortgagee or vendee in possession; or I have a freehold or lesser estate in the premises I have charge, care or control of the premises as trustee, agent, executor, administrator, assignee, receiver, guardian or lessee (and have included documentation with this affidavit) of the property located at O COMEN 5+ and further identified by Assessor's Parcel Number 0 6906500000060 for which an application is being made to the Division of Planning and Development.

Signature of Notary Public

Subscribed and sworn to (or affirmed) before me this .

OF SALE

My Commission Expires



Record Summary for Rezoning

Record Detail Information

Record Type: Rezoning Record Status: Pending

Opened Date: June 30, 2023

Record Number: Z 2023-011 Expiration Date:

Record Name: 0 Cornell Rezoning

Description of Work: Reznoning request for 0 Cornell from RU-3 to EMP

Parent Record Number:

Address:

0 cornell 38105

Owner Information

Primary Owner Name

Y PIGRAM MARCINO

Owner Address Owner Phone

21 NEELY ST, MEMPHIS, TN 38105

Parcel Information

069065 00006

Data Fields

PREAPPLICATION MEETING

Name of DPD Planner Chip Saliba
Date of Meeting 06/07/2023
Pre-application Meeting Type In Person

GENERAL INFORMATION

Is this application in response to a citation from No

Page 1 of 2 Z 2023-011

GENERAL INFORMATION

Construction Code Enforcement or Zoning

Letter?

Have you held a neighborhood meeting? No If yes, please provide additional information -

GIS INFORMATION

Central Business Improvement District No
Case Layer Class -

Class Downtown Fire District No
Historic District Land Use Municipality -

Overlay/Special Purpose District Zoning -

Zoning State Route Lot -

Subdivision Planned Development District Wellhead Protection Overlay District No

Contact Information

Name Contact Type
PIGRAM MARCINO APPLICANT

Address

Phone

(901)288-6437

Fee Information						
Invoice #	Fee Item	Quantity	Fees	Status	Balance	Date Assessed
1482796	Non-Residential Rezoning - 5 acres or less	1	1,000.00	INVOICED	0.00	06/30/2023
1482796	Credit Card Use Fee (.026 x fee)	1	26.00	INVOICED	0.00	06/30/2023

Total Fee Invoiced: \$1,026.00 Total Balance: \$0.00

Payment Information

Payment Amount Method of Payment \$1,026.00 Credit Card

Page 2 of 2 Z 2023-011

City Hall - 125 N. Main Street, Suite 468 - Memphis, Tennessee 38103 - (901) 636-6619

Property Owner's Affidavit

OWNER: Includes the holder of legal title as well as holders of any equitable interest, such as trust beneficiaries.

Memphis and Shelby County Unified Development Code Section 12.3.1

contract purchasers, option holders, lessees under leases having an unexpired term of at least ten years, and the like. Whenever a statement of ownership is required by the Memphis and Shelby County Unified Development Code, full disclosure of all legal and equitable interest in the property is required. Memphis and Shelby County Unified Development Code Section 12.3.1. 1, MAIRCING TIGIRAM Marien , state that I have read the definition of (Sign Name) "Owner" as outlined in the Memphis and Shelby County Unified Development Code Section 12.3.1 and hereby state 6/29/2023 that (select applicable box): I am the owner of record as shown on the current tax rolls of the county Assessor of Property; the mortgage holder of record as shown in the mortgage records of the county Register of Deeds; purchaser under a land contract; a mortgagee or vendee in possession; or I have a freehold or lesser estate in the premises I have charge, care or control of the premises as trustee, agent, executor, administrator, assignee, receiver, guardian or lessee (and have included documentation with this affidavit) of the property located at O COMEN 5+ and further identified by Assessor's Parcel Number 0 6906500000060 for which an application is being made to the Division of Planning and Development.

Signature of Notary Public

Subscribed and sworn to (or affirmed) before me this .

OF SALE

My Commission Expires



Telephone 901-383-8668 2950 Stage Plaza North Bartlett, Tennessee 38134

June 30, 2023

Brett Ragsdale Memphis and Shelby County Division of Planning and Development 125 North Main Street Memphis, Tennessee 38103

RE: Re-zoning application for 0 Cornell (Parcel ID 069065 00006)

Existing zoning: RU-3 on front ½ of propety Proposed zoning: IH to match rear of property


Mr. Ragsdale;

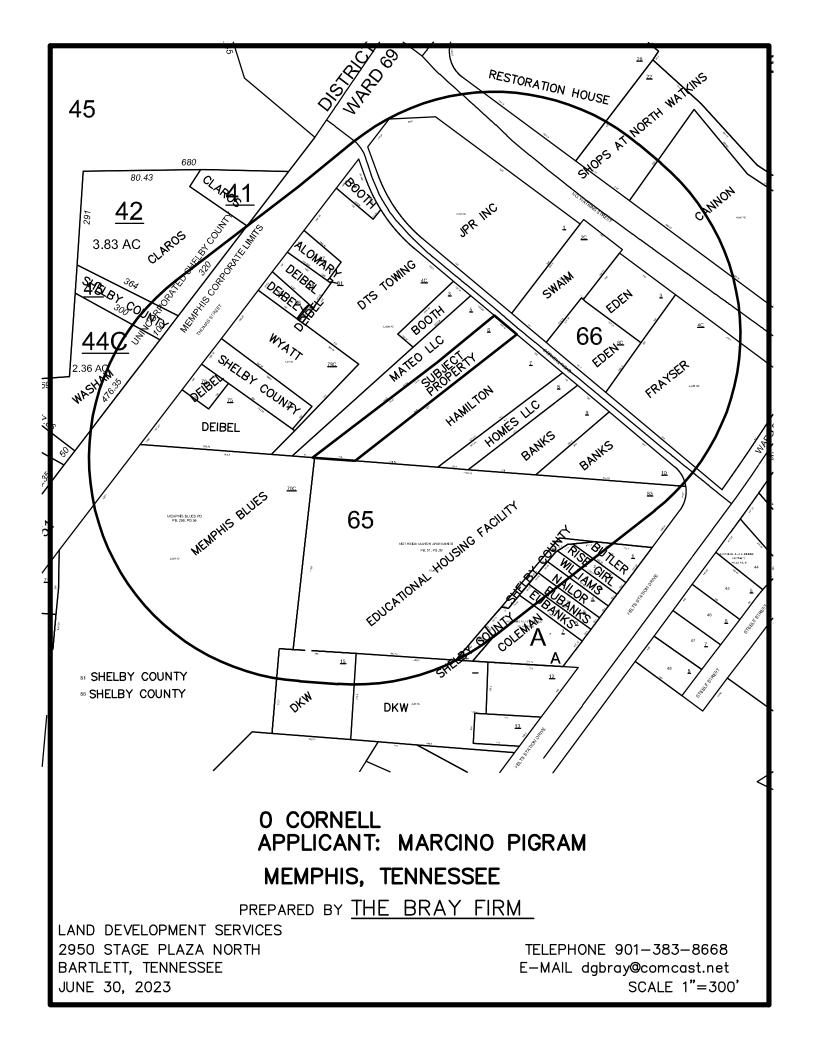
Please find attached the above referenced application for a rezoning of the front portion (approximately 250 feet deep) of the subject property, a 1.685 acre tract, from RU-3 to IH. The subject property has frontage on Cornell. The rear of the property is zoned IH but the property cannot be utilized in this manner as the front portion is zoned RU-3. Rezoning of the front portion of this tract would allow this property to be utilized in a similar fashion as the other parcels west of this site towards Thomas Street.

Thank you for considering this request. If you have any questions or need any additional information, please feel free to call.

Sincerely,

David Gean Bray, P.E.





0 Cornell Page 1 of 2

Marcino Pigram 21 Neely Street Memphis, TN 38105 The Bray Firm 2950 Stage Plaza North Bartlett, TN 38134

Owner

Engineer

Mateo LLC 1735 SWANSEA CV CORDOVA TN 38016 3541 Roy F Booth 6719 HOLSTON RD SARDIS MS 38666 3384 DTS Towing LLC 3930 THOMAS ST MEMPHIS TN 38127 3732

Ismail A Alomary 3990 THOMAS ST MEMPHIS TN 38127 3732

Robert E Deibel III 1255 FITE RD MILLINGTON TN 38053 6963

165 N MAIN ST

Shelby County

MEMPHIS TN 38103 1802

Connon D Wyatt 9330 NEW BETHEL RD MILLINGTON TN 38053 8829

Memphis Blues 1401 MEMPHIS BLUES AVE N MEMPHIS TN 38127 Health Educational and Housing Facility Board of the City of Memphis 35 UNION AVE STE 200 MEMPHIS TN 38103

Vennie B Butler 3899 FELTS STATION RD MEMPHIS TN 38127 3808

Rise Girl Walk Woman LLC 3737 OUTLAND RD MEMPHIS TN 38118 6475 Resident 3893 Felts Station PD MEMPHIS TN 38127

Canzater Williams 3887 FELTS STATION RD MEMPHIS TN 38127 3808 Gloria Nailor 3881 FELTS STATION RD MEMPHIS TN 38127 3808 Joyce Eubanks 3869 FELTS STATION RD MEMPHIS TN 38127 3808

Resident 3875 FELTS STATION DR MEMPHIS TN 38127 Coleman Enterprises and Holding 41 CALLOWAY CV MEDINA TN 38355 8928 DKW Professional Removal Services 2262 SANTA FE AVE TORRANCE CA 90501 4314

Joe Hamilton 1115 W 57TH ST LOS ANGELES CA 90037 Ashley Homes LLC 924 DOLAN DR DRUMMONDS TN 38023 6416

Dion M Banks 1735 SWANSEA CV CORDOVA TN 38016 0 Cornell Page 2 of 2 SS North Watkins Frayser LLC PO BOX 800729 DALLAS TX 75380 0729 Eden Estates 3171 SIGNAL ST MEMPHIS TN 38127 7273

Swaim and Swaim West LLC PO BOX 33 MARTIN TN 38237 JPR INC 1208 FOXWOOD DR MIDLAND MI 48642 7106 Shops at North Watkins LLC 4485 RAINFORD CV MEMPHIS TN 38128 1919

Darren & Vealer L Cannon 4000 N WATKINS AVE MEMPHIS TN 38127 4336 Erick Claros & Kriscia L P De Alas 8915 GERMANTOWN RD OLIVE BRANCH MS 38654 8533



Shelby County Tennessee

Shelandra Y Ford

Shelby County Register

As evidenced by the instrument number shown below, this document has been recorded as a permanent record in the archives of the Office of the Shelby County Register.

21114498

09/14/2021 - 03:56:30 PM	
4 PGS	
LINDA 2299638-21114498	
VALUE	3080.00
MORTGAGE TAX	0.00
TRANSFER TAX	11.40
RECORDING FEE	20.00
DP FEE	2.00
REGISTER'S FEE	1.00
TOTAL AMOUNT	34.40

SHELANDRA Y FORD

REGISTER OF DEEDS SHELBY COUNTY TENNESSEE

QUIT CLAIM DEED

KNOW ALL MEN BY THESE PRESENTS, that the County of Shelby, a political subdivison of the State of Tennessee, for and in consideration of:

THREE THOUSAND EIGHTY DOLLARS & NO/100

\$3,080.00 Dollars,

does hereby bargain, sell, remise, quit claim and convey unto the said:

MARCINO PIGRAM

the following described real estate located in Shelby County, Tennesee, to-wit:

(SEE ATTACHED EXHIBIT "A")

Being the same property conveyed to Shelby County Government in Tax Sale 1502 on 10/23/2018 which sale was confirmed in Docket # 2017-1 Property Address: 0 CORNELL Parcel # 06906500000060

Conveyance of the above described property is made without warranties of any sort. IN WITNESS WHEREOF, the grantor has caused this instrument to be executed by the duly authorized County Trustee, this MORAISON NEWMAN, SHELBY COUNTY TRUSTEE STATE OF TENNESSEE, COUNTY OF SHELPY Before me, a Notary Public in and for said County, duly commissioned and qualified, personally appeared Regina Morrison Newman, as Trustee of Shelby County, to me known to be the person described in and who executed the foregoing instrument, and acknowledged that he same for the purposes therein contained. vined.
WITNESS my hand and Notarial Seal at office his STATE O AUG 1 9 2021 TENNESSEE

TENNESSEE

NOTARY
PUBLIC OF THE PUBLIC

TO THE PUBLIC OF THE My Commission Expires:

IN WITNESS WHEREOF, the grantor has caused this instrument to be executed by the duly authorized County Mayor, this 18 _day of ___

LEE HARRIS, SHELBY COUNTY MAYOR

OF

PUBLIC

A EXP FEB.

1. 0F 5

STATE OF TENNESSEE, COUNTY OF SHELBY

Before me, a Notary Public in and for said County, duly commissioned and qualified, personally appeared Lee Harris as Mayor of Shelby County, to me known to be the person described in and who executed the foregoing instrument, and acknowledged that he executed the same for the purposes therein contained. , 20<u>බ</u>ෑ

WITNESS my hand and Notarial Seal at office this 🚨

My Commission Expires:

APPROVED AS TO FORM:

U homes Thomas Koelbl #037574) **DELINQUENT TAX ATTORNEY**

RECORDING DATA ONLY

Return Address:

Office of the Shelby County Trustee 157 Poplar Avenue - Third Floor Memphis, TN 38103

ATTENTION: LESLIE BLESSIKE

Property Address:

0 CORNELL 06906500000060

Mail Tax Bills To:

MARCINO PIGRAM

21 NEELY STREET

MEMPHIS TN 38105

Property Owner:

MARCINO PIGRAM

21 NEELY STREET

MEMPHIS TN 38105

This instrument prepared by: Thomas Koelbi #037574)
DELINQUENT TAX ATTORNEY
157 POPLAR AVENUE, 2ND FLOOR MEMPHIS, TN 38103

STATE TAX_

REGISTER'S FEE_

RECORDING FEE

TOTAL

Subscribed and sworn to before me $\underset{\text{this}}{\text{AUG 1}} \ \ 9 \ \ \text{2021}$

I/We hereby swear/affirm that to the best of

affiant's knowledge, information, and belief, the actual consideration for this transfer

ly Blooks

\$3,080.00

NOTARY

STATE OF
TENNESSEE
NOTARY
PUBLIC

ON THE BY COUNTY OF THE BY COUNT

"Exhibit A"

Part of the R. L. Phelps 27.6 Acre Tract, Unrecorded, in Memphis, Shelby County, Tennessee, and being more particularly described as follows:

Beginning at a point in the southwest line of Cornell Avenue a distance of 635.0 feet southwardly as measured along the southwest line of Cornell Avenue from its tangent intersection with the east line of U.S. Highway 51; thence south 57 degrees 30 minutes east a distance of 90.0 feet, more or less to a point; thence south 45 degrees 3 minutes west a distance of 630.6 feet, more or less to a point; thence south 86 degrees 30 minutes west a distance of 129.5 feet, more or less to a point; thence north 44 degrees 40 minutes east a distance of 707.4 feet, more or less to the point of beginning.

Being part of the same property as described in Instrument No. M8 7253. The above description is the same as found in prior deed of record as a boundary line survey was not done at the time of this conveyance.

PARCEL ID: 06906500000060

I, Thomas Koelbl, do hereby make oath that I am a licensed attorney and/or the custodian of the paper version of the electronic record tendered for registration herewith and that this is a true and correct copy of the electronic record executed pursuant to § 47-10-112 and other provisions of the Uniform Electronic Transactions Act or other provisions of law.

Thomas Kellel Signature

> STATE OF TENNESSEE) COUNTY OF SHELBY)

On this AUG 0 5 2021 before me personally appeared Thomas Koelbl, to me known to be the person described in and who acknowledges that this certification is true and correct and whose signature I have witnessed.

STATE OF

My Commission Expires:



Shelby County Tennessee

Shelandra Y Ford

Shelby County Register

As evidenced by the instrument number shown below, this document has been recorded as a permanent record in the archives of the Office of the Shelby County Register.

21114498

09/14/2021 - 03:56:30 PM	
4 PGS	
LINDA 2299638-21114498	
VALUE	3080.00
MORTGAGE TAX	0.00
TRANSFER TAX	11.40
RECORDING FEE	20.00
DP FEE	2.00
REGISTER'S FEE	1.00
TOTAL AMOUNT	34.40

SHELANDRA Y FORD

REGISTER OF DEEDS SHELBY COUNTY TENNESSEE

QUIT CLAIM DEED

KNOW ALL MEN BY THESE PRESENTS, that the County of Shelby, a political subdivison of the State of Tennessee, for and in consideration of:

THREE THOUSAND EIGHTY DOLLARS & NO/100

\$3,080.00 Dollars,

does hereby bargain, sell, remise, quit claim and convey unto the said:

MARCINO PIGRAM

the following described real estate located in Shelby County, Tennesee, to-wit:

(SEE ATTACHED EXHIBIT "A")

Being the same property conveyed to Shelby County Government in Tax Sale 1502 on 10/23/2018 which sale was confirmed in Docket # 2017-1 Property Address: 0 CORNELL Parcel # 06906500000060

Conveyance of the above described property is made without warranties of any sort. IN WITNESS WHEREOF, the grantor has caused this instrument to be executed by the duly authorized County Trustee, this MORAISON NEWMAN, SHELBY COUNTY TRUSTEE STATE OF TENNESSEE, COUNTY OF SHELPY Before me, a Notary Public in and for said County, duly commissioned and qualified, personally appeared Regina Morrison Newman, as Trustee of Shelby County, to me known to be the person described in and who executed the foregoing instrument, and acknowledged that he same for the purposes therein contained. vined.
WITNESS my hand and Notarial Seal at office his STATE O AUG 1 9 2021 TENNESSEE

TENNESSEE

NOTARY
PUBLIC OF THE PUBLIC

TO THE PUBLIC OF THE My Commission Expires:

IN WITNESS WHEREOF, the grantor has caused this instrument to be executed by the duly authorized County Mayor, this 18 _day of ___

LEE HARRIS, SHELBY COUNTY MAYOR

OF

PUBLIC

A EXP FEB.

1. 0F 5

STATE OF TENNESSEE, COUNTY OF SHELBY

Before me, a Notary Public in and for said County, duly commissioned and qualified, personally appeared Lee Harris as Mayor of Shelby County, to me known to be the person described in and who executed the foregoing instrument, and acknowledged that he executed the same for the purposes therein contained. , 20<u>බ</u>ෑ

WITNESS my hand and Notarial Seal at office this 🚨

My Commission Expires:

APPROVED AS TO FORM:

U homes Thomas Koelbl #037574) **DELINQUENT TAX ATTORNEY**

RECORDING DATA ONLY

Return Address:

Office of the Shelby County Trustee 157 Poplar Avenue - Third Floor Memphis, TN 38103

ATTENTION: LESLIE BLESSIKE

Property Address:

0 CORNELL 06906500000060

Mail Tax Bills To:

MARCINO PIGRAM

21 NEELY STREET

MEMPHIS TN 38105

Property Owner:

MARCINO PIGRAM

21 NEELY STREET

MEMPHIS TN 38105

This instrument prepared by: Thomas Koelbi #037574)
DELINQUENT TAX ATTORNEY
157 POPLAR AVENUE, 2ND FLOOR MEMPHIS, TN 38103

STATE TAX_

REGISTER'S FEE_

RECORDING FEE

TOTAL

Subscribed and sworn to before me $\underset{\text{this}}{\text{AUG 1}} \ \ 9 \ \ \text{2021}$

I/We hereby swear/affirm that to the best of

affiant's knowledge, information, and belief, the actual consideration for this transfer

ly Blooks

\$3,080.00

NOTARY

STATE OF
TENNESSEE
NOTARY
PUBLIC

ON THE BY COUNTY OF THE BY COUNT

"Exhibit A"

Part of the R. L. Phelps 27.6 Acre Tract, Unrecorded, in Memphis, Shelby County, Tennessee, and being more particularly described as follows:

Beginning at a point in the southwest line of Cornell Avenue a distance of 635.0 feet southwardly as measured along the southwest line of Cornell Avenue from its tangent intersection with the east line of U.S. Highway 51; thence south 57 degrees 30 minutes east a distance of 90.0 feet, more or less to a point; thence south 45 degrees 3 minutes west a distance of 630.6 feet, more or less to a point; thence south 86 degrees 30 minutes west a distance of 129.5 feet, more or less to a point; thence north 44 degrees 40 minutes east a distance of 707.4 feet, more or less to the point of beginning.

Being part of the same property as described in Instrument No. M8 7253. The above description is the same as found in prior deed of record as a boundary line survey was not done at the time of this conveyance.

PARCEL ID: 06906500000060

I, Thomas Koelbl, do hereby make oath that I am a licensed attorney and/or the custodian of the paper version of the electronic record tendered for registration herewith and that this is a true and correct copy of the electronic record executed pursuant to § 47-10-112 and other provisions of the Uniform Electronic Transactions Act or other provisions of law.

Thomas Kellel Signature

> STATE OF TENNESSEE) COUNTY OF SHELBY)

On this AUG 0 5 2021 before me personally appeared Thomas Koelbl, to me known to be the person described in and who acknowledges that this certification is true and correct and whose signature I have witnessed.

STATE OF

My Commission Expires:

NOTICE OF PUBLIC HEARING ON PROPOSED AMENDMENT TO THE ZONING MAP OF THE CITY OF MEMPHIS

Notice is hereby given that a Public Hearing will be held by the City Council of the City of Memphis in the Council Chambers, First Floor, City Hall, 125 North Main Street, Memphis, Tennessee 38103 on Tuesday, November 27, 2023 at 3:30 P.M., in the matter of amending the Zoning Map of the City of Memphis, being Chapter 28, Article IV of the Code of Ordinances, City of Memphis, Tennessee, as amended, as follows:

CASE NUMBER: Z 23-11

LOCATION: South side of Cornell St. between Felts Station Rd. and Thomas St.

COUNCIL DISTRICTS: District 7 and Super District 8 – Positions 1, 2, and 3

OWNER/APPLICANT: Marcino Pigram

REPRESENTATIVE: The Bray Firm, David Bray

REQUEST: Rezoning of +/- 0.5 acres from Residential Urban – 3 (RU-3) to Heavy Industrial (IH)

RECOMMENDATIONS:

TITIC TITE

TO BE PUBLISHED:

Memphis and Shelby County Division of Planning and Development: Rejection

Memphis and Shelby County Land Use Control Board: Approval

NOW, THEREFORE, you will take notice that on Tuesday, November 27, at 3:30 P.M. the City Council of the City of Memphis, Tennessee will be in session at the City Hall, Council Chambers, 125 North Main Street, Memphis, Tennessee 38103 to hear remonstrance's or protests against the making of such changes; such remonstrance's or protests must be by personal appearances, or by attorneys, or by petition, and then and there you will be present if you wish to remonstrate or protest against the same.

This case will also be heard at the Planning and Zoning Committee on the same day with the specific time to be determined prior to the meeting date and posted on the City of Memphis' website.

ты ты	
	MARTAVIUS JONES CHAIRMAN OF COUNCIL
ATTEST:	
WALTER PERSON	
CITY COMPTROLLER	



CLAROS ERICK & KRISCIA PARADA ASHLEY HOMES LLC 4182 BRIGHTON DR # HORN LAKE MS 38637

924 DOLAN DR # DRUMMONDS TN 38023

SHELBY COUNTY TAX SALE #83.1 EXH #6841 160 N MAIN ST # MEMPHIS TN 38103

CLAROS ERICK & KRISCIA L P DE ALAS BANKS DION M 8915 GERMANTOWN RD # OLIVE BRANCH MS 38654

1735 SWANSEA CV # CORDOVA TN 38016

DEIBEL ROBERT E III 1255 FITE RD # MILLINGTON TN 38053

SHELBY COUNTY 160 N MAIN ST # MEMPHIS TN 38103 BANKS DION M 1735 SWANSEA CV # CORDOVA TN 38016

HEALTH EDUCATIONAL AND HOUSING FACILITY 35 UNION AVE # MEMPHIS TN 38103

WASHAM SHIRLEY 6930 HEDGEWOOD LN # BARTLETT TN 38135

DKW PROFESSIONAL REMOVAL SERVICES 2262 SANTA FE AVE # TORRANCE CA 90501

DEIBEL ROBERT E III 1255 FITE RD # MILLINGTON TN 38053

BOOTH ROY F 6719 HOLSTON RD # SARDIS MS 38666

DKW PROFESSIONAL REMOVAL SERVICES 2262 SANTA FE AVE # TORRANCE CA 90501

SHELBY COUNTY TAX SALE 15.02 PO BOX 2751 # MEMPHIS TN 38101

BOOTH ROY F 6719 HOLSTON RD # SARDIS MS 38666

MEMPHIS BLUES 1401 MEMPHIS BLUES AVE # MEMPHIS TN 38127

ALOMARY ISMAIL A A 3990 THOMAS ST # MEMPHIS TN 38127

DTS TOWING LLC 3930 THOMAS ST # MEMPHIS TN 38127

DEIBEL ROBERT E III 1255 FITE RD # MILLINGTON TN 38053

DEIBEL ROBERT E III 1255 FITE RD # MILLINGTON TN 38053

MATEO LLC 1735 SWANSEA CV # CORDOVA TN 38016

DEIBEL ROBERT 1255 FITE RD # MILLINGTON TN 38053

SHELBY COUNTY TAX SALE 16.03 PO BOX 2751 # MEMPHIS TN 38101

PIGRAM MARCINO 21 NEELY ST # MEMPHIS TN 38105

SHELBY COUNTY 165 N MAIN ST # MEMPHIS TN 38103 SHELBY COUNTY TAX SALE 16.03 PO BOX 2751 # MEMPHIS TN 38101

HAMILTON JOE 1115 W 57TH ST # LOS ANGELES CA 90037

WYATT CONNON D IRREVOCABLE TRUST 9330 NEW BETHEL RD # MILLINGTON TN 38053

BUTLER VENNIE B 3899 FELTS STATION RD # MEMPHIS TN 38127

RISE GIRL WALK WOMAN INC 3737 OUTLAND RD # MEMPHIS TN 38118 EDEN ESTATES INC 3171 SIGNAL ST # MEMPHIS TN 38127

WILLIAMS CANZATER
3887 FELTS STATION RD #
MEMPHIS TN 38127

CANNON DARREN & VEALER L 4000 N WATKINS AVE # MEMPHIS TN 38127

NAILOR GLORIA 3881 FELTS STATION RD # MEMPHIS TN 38127 SHOPS AT NORTH WATKINS LLC 4485 RAINFORD CV # MEMPHIS TN 38128

EUBANKS JOYCE 3869 FELTS STATION RD # MEMPHIS TN 38127 RESTORATION HOUSE 4050 THOMAS ST # MEMPHIS TN 38127

EUBANKS JOYCE 3869 FELTS STATION RD # MEMPHIS TN 38127

COLEMAN ENTERPRISES AND HOLDING 41 CALLOWAY CV # MEDINA TN 38355

JPR INC 1208 FOXWOOD DR # MIDLAND MI 48642

SWAIM AND SWAIM WEST LLC PO BOX 33 # MARTIN TN 38237

EDEN ESTATES INC 3171 SIGNAL ST # MEMPHIS TN 38127

SS NORTH WATKINS FRAYSER LLC PO BOX 800729 # DALLAS TX 75380

CITY OF MEMPHIS COUNCIL AGENDA CHECK OFF SHEET

Planning & Development ONE ORIGINAL | ONLY STAPLED | **DIVISION TO DOCUMENTS Planning & Zoning** COMMITTEE: 12/05/2023 DATE **PUBLIC SESSION:** 12/05/2023 **DATE** ITEM (CHECK ONE) RESOLUTION X REQUEST FOR PUBLIC HEARING X ORDINANCE **ITEM CAPTION:** Zoning ordinance amending Ordinance No. 5367 of Code of Ordinance, City of Memphis, Tennessee, adopted on August 10, 2010, as amended, known as the Memphis and Shelby County Unified Development code, to authorize a zoning use district reclassification for land located on 1106 Colonial Road. By taking the land out of the Residential – 10 (R-10) Use District and including it in the Residential – 8 (R-8) Use District, known as case number Z 23-009 **CASE NUMBER:** Z 23-009 LOCATION: 1106 Colonial Road District 5 and Super District 9 - Positions 1, 2, and 3 **COUNCIL DISTRICTS: OWNER/APPLICANT:** Church of Christ at White Stations, Inc. **REPRESENTATIVES:** David G. Bray / The Bray Firm **REQUEST:** Rezoning of +/-11.604 acres from Residential Single Family - 10 (R-10) to Residential Single Family - 8 (R-The Division of Planning and Development recommended Approval RECOMMENDATION: The Land Use Control Board recommended Approval RECOMMENDED COUNCIL ACTION: Public Hearing Required Set date for first reading – November 7, 2023 Second reading – November 21, 2023 Third reading – December 5, 2023 **PRIOR ACTION ON ITEM:** APPROVAL - (1) APPROVED (2) DENIED (1) 08/10/2023 DATE ORGANIZATION - (1) BOARD / COMMISSION (1) Land Use Control Board (2) GOV'T. ENTITY (3) COUNCIL COMMITTEE **FUNDING:** REQUIRES CITY EXPENDITURE - (1) YES (2) NO AMOUNT OF EXPENDITURE REVENUE TO BE RECEIVED SOURCE AND AMOUNT OF FUNDS **OPERATING BUDGET** CIP PROJECT # FEDERAL/STATE/OTHER ADMINISTRATIVE APPROVAL: **DATE POSITION** PRINCIPAL PLANNER **DEPUTY ADMINISTRATOR** Britt Rysdole 10/30/2023 ADMINISTRATOR DIRECTOR (JOINT APPROVAL) COMPTROLLER FINANCE DIRECTOR CITY ATTORNEY CHIEF ADMINISTRATIVE OFFICER

COMMITTEE CHAIRMAN



Memphis City Council Summary Sheet

Z 23-009

ZONING ORDINANCE AMENDING ORDINANCE NO. 5367 OF CODE OF ORDINANCE, CITY OF MEMPHIS, TENNESSEE, ADOPTED ON AUGUST 10, 2010, AS AMENDED, KNOWN AS THE MEMPHIS AND SHELBY COUNTY UNIFIED DEVELOPMENT CODE, TO AUTHORIZE A ZONING USE DISTRICT RECLASSIFICATION FOR LAND LOCATED ON 1106 COLONIAL ROAD. BY TAKING THE LAND OUT OF THE RESIDENTIAL SINGLE FAMILY – 10 (R-10) USE DISTRICT AND INCLUDING IT IN THE RESIDENTIAL SINGLE FAMILY – 8 (R-8) USE DISTRICT, KNOWN AS CASE NUMBER Z 23-009

- Approval of this zoning district reclassification will be reflected on the Memphis and Shelby County Zoning Atlas; and
- No contracts are affected by this item; and
- No expenditure of funds/budget amendments are required by this item.

LAND USE CONTROL BOARD RECOMMENDATION

At its regular meeting on *Thursday, August 10, 2023*, the Memphis and Shelby County Land Use Control Board held a public hearing on the following application:

CASE NUMBER: Z 23-009

LOCATION: 1106 Colonial Road

COUNCIL DISTRICT(S): District 5 and Super District 9 – Precinct 1311

OWNER/APPLICANT: Church of Christ at White Stations, Inc.

REPRESENTATIVE: David G. Bray / The Bray Firm

REQUEST: Rezoning of +/-11.604 acres from Residential Single Family – 10 (R-

10) to Residential Single Family - 8 (R-8)

The following spoke in support of the application:

David Bray, Pastor Bob Turner, Virginia Roberts and Kendrick Simpson

The following spoke in opposition of the application:

Barbara Orr

The Land Use Control Board reviewed the application and the staff report. A motion was made and seconded to recommend approval of the application.

The motion passed by a unanimous vote of 8-0 on the consent agenda.

Respectfully,

Brett Ragsdale

Zoning Administrator

Land Use and Development Services

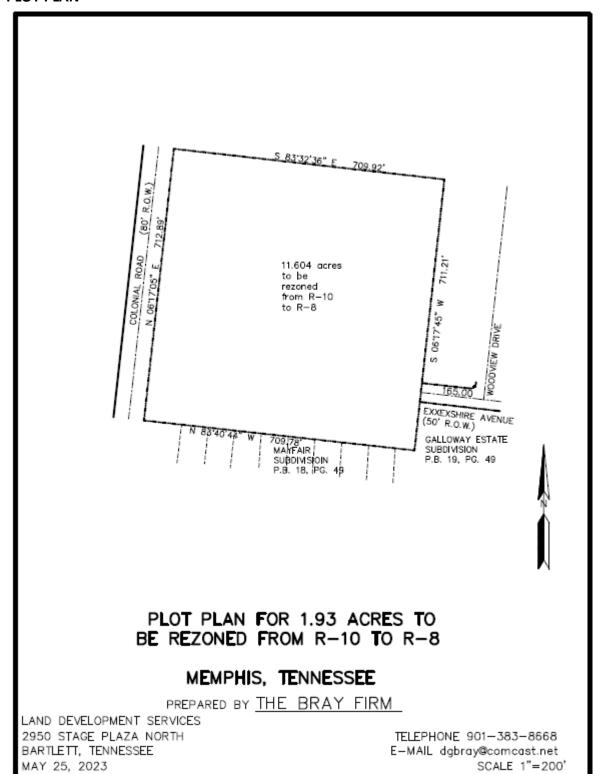
H Rypdole

Division of Planning and Development

Cc: Committee Members

File

PLOT PLAN



ORDINANCE NO:	
----------------------	--

ZONING ORDINANCE AMENDING ORDINANCE NO. 5367 OF CODE OF ORDINANCE, CITY OF MEMPHIS, TENNESSEE, ADOPTED ON AUGUST 10, 2010, AS AMENDED, KNOWN AS THE MEMPHIS AND SHELBY COUNTY UNIFIED DEVELOPMENT CODE, TO AUTHORIZE A ZONING USE DISTRICT RECLASSIFICATION FOR LAND LOCATED ON 1106 COLONIAL ROAD. BY TAKING THE LAND OUT OF THE RESIDENTIAL SINGLE FAMILY – 10 (R-10) USE DISTRICT AND INCLUDING IT IN THE RESIDENTIAL SINGLE FAMILY – 8 (R-8) USE DISTRICT, KNOWN AS CASE NUMBER Z 23-009

WHEREAS, a proposed amendment to the Memphis and Shelby County Unified Development Code, being Ordinance No. 5367 of the Code of Ordinances, City of Memphis, Tennessee, as amended, has been submitted to the Memphis and Shelby County Land Use Control Board for its recommendation, designated as Case Number: Z 23-009; and

WHEREAS, the Memphis and Shelby County Land Use Control Board has filed its recommendation and the Division of Planning and Development has filed its report and recommendation with the Council of the City of Memphis; and

WHEREAS, the Council of the City of Memphis has reviewed the aforementioned amendment pursuant to Tennessee Code Annotated Section 13-4-202(B)(2)(B)(iii) and has determined that said amendment is consistent with the Memphis 3.0 General Plan; and

WHEREAS, the provisions of the Code of Ordinances, City of Memphis, Tennessee, as amended, relating to the proposed amendment, have been complied with.

NOW THEREFORE, BE IT ORDAINED, BY THE COUNCIL OF THE CITY OF MEMPHIS:

SECTION 1:

THAT, the Memphis and Shelby County Unified Development Code, Ordinance No. 5367 of the Code of Ordinances, City of Memphis, as amended, be and the same hereby is amended with respect to Use Districts, as follows:

BY TAKING THE FOLLOWING PROPERTY OUT OF THE RESIDENTIAL – 10 (R-10) USE DISTRICT AND INCLUDING IT IN THE RESIDENTIAL – 8 (R-8) USE DISTRICT.

The following property located in the City of Memphis, Tennessee being more particularly described as follows:

Beginning at a point in the east line of the said Church of Christ at White Station, Inc. property (Instrument # 08135908), said point also being on the centerline of Essexshire Avenue (50-foot right-of-way) at its western terminus at the said Church of Christ property, said point also being 165.00 feet west of the point of intersection of Essexshire Avenue and Woodview Drive as measured along said Essexshire centerline; thence along the east line of said Church of Christ

property and along the west line of Lot 60, Galloway Estates Subdivision S 6°17'45" W a distance of 152.22 feet to a point, said point being the southeast corner of said Church of Christ property; thence along the south line of said Church of Christ property and the north line of Mayfair Park Subdivision N 83°40'44" W a distance of 709.78 feet to a point in the east line of Colonial Road (80-foot right-of-way); thence along said east line of Colonial N 06°17'05" E a distance of 712.89 feet to a point in the south line of Colonial Woodland Village Subdivision (P.B. 22, Pg. 24); thence along the south line of said Colonial Woodland Village Subdivision S 83°32'36" E a distance of 709.92 feet to a point in the west line of said Galloway Estate Subdivision (P.B. 19, Pages 17 & 49) S 06°17'45" W a distance of 558.99 feet to the Point of Beginning and containing 11.604 acres of land, more or less.

SECTION 2:

THAT, the Zoning Administrator of the Division of Planning and Development be, and is hereby directed to make the necessary changes in the Official Use District Maps to conform to the changes herein made; that all official maps and records of the Memphis and Shelby County Land Use Control Board and the City of Memphis be, and they hereby are, amended and changed so as to show the aforementioned amendment of the said Zoning Ordinance.


SECTION 3:

THAT, this ordinance take effect from and after the date it shall have been passed by the Council, signed by the Chairman of the Council, certified and delivered to the Office of the Mayor in writing by the comptroller, and become effective as otherwise provided by law.

ATTEST:

CC: Division of Planning and Development

- Land Use and Development Services
- Office of Construction Enforcement Shelby County Assessor



dpd STAFF REPORT

AGENDA ITEM: 8

CASE NUMBER: Z 2023-009 **L.U.C.B. MEETING:** August 10, 2023

LOCATION: 1106 Colonial Rd.

COUNCIL DISTRICT: District 5 and Super District 9 – Positions 1, 2, and 3

OWNER/APPLICANT: Church of Christ at White Station, Inc.

REPRESENTATIVE: David G. Bray, P.E., The Bray Firm

REQUEST: Request to rezone 11.604 acres from Residential – 10 (R-10) to Residential – 8 (R-10) to Residential – 8 (R-10) to Residential – 8 (R-10) to Residential – 10 (R-10) to Resi

8) zoning district.

AREA: +/-11.604 acres

EXISTING ZONING: Residential Single-Family – 10 (R-10)

CONCLUSIONS

- 1. The request to rezone 11.604 acres from Residential 10 (R-10) to Residential 8 (R-8) zoning district.
- 2. The underlying purpose of this request is a reclassification of 1.93 acres at the southeast corner of the subject property from R-10 to R-8 zoning district.
- 3. The proposed development will not unduly injure or damage the use, value and enjoyment of surrounding property nor unduly hinder or prevent the development of surrounding property in accordance with the current development policies and plans of the City and County.

CONSISTENCY WITH MEMPHIS 3.0

This proposal is consistent with the Memphis 3.0 General Plan per the land use decision criteria. See further analysis on pages 12-14 of this report.

RECOMMENDATION Approval

Staff Writer: Teresa Shelton E-mail: teresa.shelton@memphistn.gov

Staff Report Z 2023-009

August 10, 2023 Page 2

GENERAL INFORMATION

Street Frontage: Colonial Road +/-716.1 curvilinear feet

Zoning Atlas Page: 2140

Parcel ID: 065029 00039

Existing Zoning: Residential Single-Family – 10 (R-10)

Requested Zoning: Residential Single-Family – 8 (R-8)

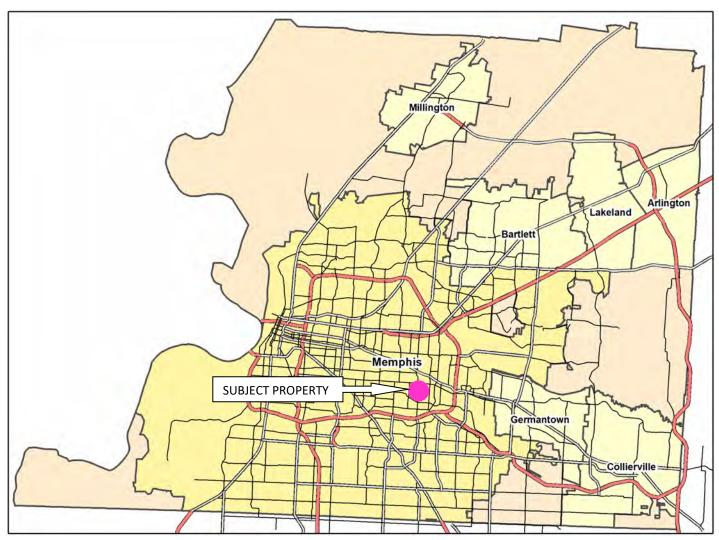
NEIGHBORHOOD MEETING

The meeting was held at 6:00 PM on Monday, June 26, 2023, at White Station Church of Christ, 1106 Colonial Road, Memphis, TN 38117.

PUBLIC NOTICE

In accordance with Sub-Section 9.3.4A of the Unified Development Code, a notice of public hearing is required to be mailed and signs posted. A total of 150 notices were mailed on July 25, 2023, and a total of 1 sign posted at the subject property. The sign affidavit has been added to this report.

LOCATION MAP



Subject property located within the pink circle

VICINITY MAP



Subject property highlighted in yellow



CITY COUNCIL MEETING AGENDA November 7, 2023 3:30 p.m.

Council Chambers, Lobby Floor
City Hall - 125 North Main Street
Memphis, Tennessee 38103-2017

If You Are In Need Of A Special Accommodation While Attending The Meeting, Please Alert The Council Staff.

Super District 8-3. Chairman Martavius Jones

Super District 8-1. Vice Chairman JB Smiley, Jr.

District 1. Rhonda Logan

District 2. Frank Colvett, Jr.

District 3. Patrice J. Robinson

District 4. Jana Swearengen-Washington

District 5. Worth Morgan

District 6. Edmund Ford, Sr.

District 7. Michalyn Easter-Thomas

Super District 8-2. Cheyenne Johnson

Super District 9-1. Chase Carlisle

Super District 9-2. J. Ford Canale

Super District 9-3. Dr. Jeff Warren

ORDER OF BUSINESS

I. CALL TO ORDER by the Sergeant-at-Arms

II. INVOCATION

Any invocation that may be offered before the official start of the Council meeting shall be the voluntary offering of a private citizen, to and for the benefit of the Council. The views or beliefs expressed by the invocation speaker have not been previously reviewed or approved by the Council and do not necessarily represent the religious beliefs or views of the Council in part or as a whole. No member of the community is required to attend or participate in the invocation and such decision will have no impact on their right to actively participate in the business of the Council. Copies of the policy governing invocations and setting forth the procedure to have a volunteer deliver an invocation are available upon written request submitted to the Chief of Staff of the Memphis City Council.

- III. PLEDGE OF ALLEGIANCE
- IV. CALL OF ROLL by the Comptroller
- V. APPROVAL OF PREVIOUS MEETING MINUTES (October 24, 2023)
- VI. ANNOUNCEMENT FOR APPEARANCE CARDS FOR PUBLIC SPEAKING
- VII. ITEMS HELD OR DROPPED FROM THE AGENDA

PRESENTATIONS AND RECOGNITION OF VISITORS

- 1. RESOLUTION approving an Honorary Street Name Change on Marechalneil Street between Park Avenue and Spottswood Avenue for Bishop E. Lynn Brown. District 4, Super District 8. This Resolution is sponsored by Councilwoman Johnson.
- 2. RESOLUTION declaring November 13th through 19th as National Apprenticeship Week in the City of Memphis. This Resolution is sponsored by Councilman Canale.

PUBLIC HEARING (None)

DIVISION OF PLANNING AND DEVELOPMENT

3. RESOLUTION pursuant to Chapter 9.6 of the Memphis and Shelby County Unified

Johnson Development Code approving a planned development at the subject property located at 7057 Shelby Drive. This Resolution is sponsored by the Division of Planning and

Planning Development.

& Zoning
Committee Case No. PD 23-20

Applicant: Focal Point Investment, LLC

Dedrick Brittenum, Brittenum Law (Representative)

Request: Amendment to The Villages of Bennington PD to allow

self-service storage

LUCB and DPD recommendation: APPROVAL, with conditions

ACTION REQUESTED: Take whatever action Council deems advisable

No opposition at LUCB; No Public Hearing Required

RESOLUTION pursuant to Chapter 9.6 of the Memphis and Shelby County Unified Development Code approving a planned development at the subject property located at 5111 Sanderlin Avenue. This Resolution is sponsored by the Division of Planning and

Development.

4.

Johnson

Planning & Zoning

Chairman,

Committee Case No. PD 23-21

Applicant: RCM DEVCO LLC/ David Lewis

Josh Whitehead - Burch, Porter & Johnson, PLLC (Representative)

Request: New mixed-use planned development

DPD recommendation: APPROVAL, with conditions

LUCB recommendation: APPROVAL, with conditions, as amended

ACTION REQUESTED: Take whatever action Council deems advisable

Opposition at LUCB; No Public Hearing Required

5.
Johnson
Chairman,
Planning
& Zoning
Committee

RESOLUTION approving an alley closure west of Bellevue Boulevard between Madison Avenue and Monroe Avenue. This Resolution is sponsored by the Division of Planning and Development.

Case No. SAC 23-03

Applicant: Tim McCaskill

Marty Regan (Representative)

Request: Close and vacate the alley west of S. Bellevue Boulevard

between Madison Avenue and Monroe Avenue.

LUCB and DPD recommendation: APPROVAL, with conditions

ACTION REQUESTED: Take whatever action Council deems advisable

No opposition at LUCB; No Public Hearing Required

6.
Johnson
Chairman,
Planning
& Zoning
Committee

RESOLUTION pursuant to Chapter 9.6 of the Memphis and Shelby County Unified Development Code approving a planned development at the subject property located at 3337 Overton Crossing St. This Resolution is sponsored by the Division of Planning and Development. (Held from 7/11; 8/8; 8/22; 9/12; 10/24)

Case No. PD 23-09

Applicant: Cash America Central, Inc.

SR Consulting, LLC (Representative)

Request: New planned development and outline plan conditions to allow

the expansion of an existing pawn shop at 3337 Overton Crossing St.

LUCB recommendation: APPROVAL, with conditions

DPD recommendation: REJECTION

ACTION REQUESTED: Take whatever action Council deems advisable

Opposition at LUCB; No Public Hearing Required

ZONING ORDINANCE- THIRD AND FINAL READING

7.
Johnson
Chairman,
Planning
& Zoning
Committee

ZONING ORDINANCE amending Ordinance No. 5367 of Code of Ordinances, City of Memphis, Tennessee, adopted on August 10, 2010, as amended, known as the Memphis and Shelby County Unified Development Code, to authorize a Zoning Use District reclassification for land located on the south side of Cornell St. between Felts Station Rd. and Thomas St. by taking the land out of the Residential Urban – 3 (RU-3) Use District and including it in the Heavy Industrial (IH) Use District, up for T H I R D and F I N A L reading. This Ordinance is sponsored by the Division of Planning and Development.

Case No. Z 23-11 Ordinance No. 5886

Applicant: Marcino Pigram

David Bray of the Bray Firm (Representative)

Request: Rezoning of +/- 0.5 acres from Residential Urban – 3

(RU-3) to Heavy Industrial (IH)

DPD recommendation: REJECTION

LUCB recommendation: APPROVAL

ACTION REQUESTED: Take whatever action Council deems advisable

CONSENT AGENDA

GENERAL ORDINANCE - FIRST READING (None)

GENERAL ORDINANCE - SECOND READING

8.
Jones
Chairman,
Executive
Session

ORDINANCE amending Ordinance 5551 and Ordinance 5734 relative to Smart City Fiber Access Systems, establishing criteria for qualification as Smart City Fiber Access Systems, defining Smart City Fiber Access Systems, and authorizing for qualifying Smart City Fiber Access Systems alternative requirements, terms, conditions, limitations, and provisions for recovery of the City's cost incurred, for the construction, maintenance, policing, management or repair of the streets, alleys, thoroughfares, and rights-of-way of the city, up for S E C O N D reading. Ordinance No. 5887 is sponsored by the Administration.

ACTION REQUESTED: No recommendation

ZONING ORDINANCE - FIRST READING

9.
Johnson
Chairman,
Planning
& Zoning
Committee

ZONING ORDINANCE amending Ordinance No. 5367 of Code of Ordinances, City of Memphis, Tennessee, adopted on August 10, 2010, as amended, known as the Memphis and Shelby County Unified Development Code, to authorize a Zoning Use District reclassification for land located on 1106 Colonial Road by taking the land out of the Residential Single Family – 10 (R-10) Use District and including it in the Residential Single Family – 8 (R-8) Use District, up for F I R S T reading. This Ordinance is sponsored by the Division of Planning and Development.

Case No. Z 23-09 Ordinance No. 5889

Applicant: Church of Christ at White Station, Inc.

David G. Bray of the Bray Firm (Representative)

Request: Rezoning of +/-11.604 acres from Residential Single Family – 10 (R-10)

to Residential Single Family – 8 (R-8)

LUCB and DPD recommendation: APPROVAL

ACTION REQUESTED: Adopt the Ordinance on First Reading

ZONING ORDINANCE - SECOND READING

10.
Johnson
Chairman,
Planning
& Zoning
Committee

ZONING ORDINANCE amending Ordinance No. 5367 of Code of Ordinances, City of Memphis, Tennessee, adopted on August 10, 2010, as amended, known as the Memphis and Shelby County Unified Development Code, to delete a section of the South Parkway East Residential Corridor Overlay, up for S E C O N D reading. This Ordinance is sponsored by the Division of Planning and Development.

Case No. RC 23-01 Ordinance No. 5888

Applicant: Alhrout Osama and Jaber Said

David Bray of the Bray Firm (Representative)

Request: Residential corridor overlay deletion at 1560 South Parkway East

LUCB and DPD recommendation: APPROVAL, with conditions

ACTION REQUESTED: Adopt the Ordinance on Second Reading

NOTATION FROM DPD

11. **NOTATION** from the Land Use Control Board that the following case was heard and recommendations made requesting a date of public hearing:

A. Case No. PD 23-14 – ROCKY POINT ROAD PLANNED DEVELOPMENT

Located at 8851 Rocky Point Road

Applicant: Patrick Ardis

David Bray of the Bray Firm (Representative)

Request: 128-lot single-family residential planned development

LUCB and DPD recommendation: APPROVAL, with conditions

ACTION REQUESTED: Set a date of public hearing

SUGGESTED DATE: November 21, 2023

ENGINEERING DIVISION

12. RESOLUTION accepting public improvements for MURRAY FARMS BUSINESS PARK PHASE I [CR#5422] and releasing bond held as security. (Request for Same Night Minutes)

(Contract No. CR-5422)

Resolution accepts public improvements in the present limits of the City of Memphis, as reflected on the plat and located at the extension of Murray Farms Road, west of Appling City Cove in Memphis, Tennessee. Resolution also accepts the release of the BancorpSouth Letter of Credit No. 316001105610 in the amount of \$208,400.00 as security.

ACTION REQUESTED: Adopt the Resolution

GENERAL ITEMS (None)

FISCAL CONSENT AGENDA

- 13. RESOLUTION accepting grant funds in the amount of (\$40,000.00) from Tennessee Commission on Aging and Disability. All Council Districts. This Resolution is sponsored by Memphis Parks. (Request for Same Night Minutes)
- 14. RESOLUTION authorizing and providing for the financing of the construction of a Wastewater Facilities project, in the amount of (\$39,636,000.00) including authorizing the execution of applications, contractual agreements, and other necessary documents, and making certain representations, certifications, and pledges of certain revenue in connection with such financing. Project Number SW05001. All Council Districts. This Resolution is sponsored by Public Works Division. (Request for Same Night Minutes)

MLGW FISCAL CONSENT

Chair: Patrice Robinson, Vice Chair: Worth Morgan

- 15. RESOLUTION approving the execution, delivery and performance of an Amendment to the Natural Gas Supply Agreement with the Municipal Gas Authority of Georgia, for the sale and purchase of natural gas, and other documents respecting the natural gas prepayment transaction.
- 16. RESOLUTION approving Change No. 5 to Contract No. 12013, MLGW Water Engineering & Operations Generator Maintenance and Repair with Cummins, Incorporated (This change is to extend the current contract for one year in the funded amount of \$24,760.00, which reflects a 5% increase from the previous renewal due to increases in material costs.) in the funded amount of \$50,000.00.
- 17. RESOLUTION approving Change No. 1 to Contract No. 12385 (solicited under Contract No. 12302), Substation Engineering Services (Transmission) with Allen & Hoshall, Incorporated (This change is to renew the current contract for the first of four annual renewal terms for the period covering December 14, 2023 through December 13, 2024) in the funded not-to-exceed amount of \$300,000.00.
- 18. RESOLUTION approving Change No. 1 to Contract No. 12386 (solicited under Contract No. 12302), Substation Engineering Services (Substation) with Allen & Hoshall, Incorporated (This change is to renew the current contract for the first of four annual renewal terms for the period covering December 5, 2023 through December 4, 2024) in the funded not-to-exceed amount of \$300,000.00.
- 19. RESOLUTION approving Change No. 1 to Contract No. 12302, Substation Engineering Services (Protection) with Fisher & Arnold, Incorporated (This change is to renew the current contract for the first of four annual renewal terms for the period covering November 21, 2023 through November 20, 2024) in the funded not-to-exceed amount of \$500,000.00.
- 20. RESOLUTION awarding a purchase order to Automotive Tool Group for connectors in the amount of \$264,220.00
- 21. RESOLUTION awarding a twenty-four month blanket purchase order to Mueller Company LLC., for fire hydrants in the amount of \$2,055,725.28.

REGULAR AGENDA

APPOINTMENTS (None)

GENERAL ORDINANCES THIRD AND FINAL READING

22. **REFERNDUM ORDINANCE** to amend, pursuant to Article XI, § 9 of the

Constitution of the State of Tennessee (Home Rule Amendment), provisions
of the Charter of the City of Memphis, the same being Chapter 11 of the

Chairman, Acts of 1879, as amended, relative to partisan elections for the Offices of
the Mayor and City Council Members and to repeal all provisions of the City's
Charter inconsistent with this Amendment, up for T H I R D and F I N A L reading.
Ordinance No. 5883 is sponsored by Chairman Jones.

Committee

ACTION REQUESTED: Take whatever action Council deems advisable

23. **REFERENDUM ORDINANCE** to amend, pursuant to Article XI, § 9 of the EasterConstitution of the State of Tennessee (Home Rule Amendment), provisions of the Charter of the City of Memphis, the same being Chapter 11 of the Acts of 1879, as amended, relative to application of City Charter Referendum Ordinance No. 1794 to city municipal elections, up for T H I R D and F I N A L reading. Ordinance No. 5884 is sponsored by Councilmembers Smiley, Johnson, Logan, and Warren.

ACTION REQUESTED: Take whatever action Council deems advisable

24. **ORDINANCE** to create a Police Advisory and Review Committee, up for T H I R D and F I N A L reading. Ordinance No. 5885 is sponsored by the Administration.

Public Safety

Committee

Committee

& Homeland

Committee

& Homeland ACTION REQUESTED: Take whatever action Council deems advisable Security

ORDINANCE to amend Chapter 41 - Wreckers or Towing Operators of the Code of Ordinances of Memphis, Tennessee, so as to update fees prescribed, up for Chairman, THIRD and FINAL reading. Ordinance No. 5876 is sponsored by Councilman

Public Safety Canale. (Held from 7/11; 7/25; 8/8; 8/22; 9/12; 9/26; 10/10; 10/24)

Security ACTION REQUESTED: Take whatever action Council deems advisable

CITY COUNCIL-EXTRAORDINARY COUNCIL RESOLUTIONS (None)

ENGINEERING DIVISION (None)

EXECUTIVE DIVISION (None)

FINANCE & ADMINISTRATION (None)

DIVISION OF FIRE SERVICES (None)

DIVISION OF GENERAL SERVICES (None)

<u>DIVISION OF HOUSING AND COMMUNITY DEVELOPMENT</u> (None)

DIVISION OF HUMAN RESOURCES (None)

<u>INFORMATION TECHNOLOGY</u> (None)

LAW DIVISION (None)

LIBRARY SERVICES (None)

MLGW DIVISION (None)

MEMPHIS PARKS (None)

DIVISION OF POLICE SERVICES (None)

DIVISION OF PUBLIC SERVICES (None)

DIVISION OF PUBLIC WORKS (None)

<u>DIVISION OF SOLID WASTE</u> (None)

GENERAL ITEM (None)

APPEARANCE CARDS FOR PUBLIC SPEAKING

<u>ADJOURNMENT</u>

AERIAL



Subject property outlined in yellow

ZONING MAP



Subject property highlighted in yellow

Existing Zoning: Residential Single-Family – 10 (R-10)

Surrounding Zoning

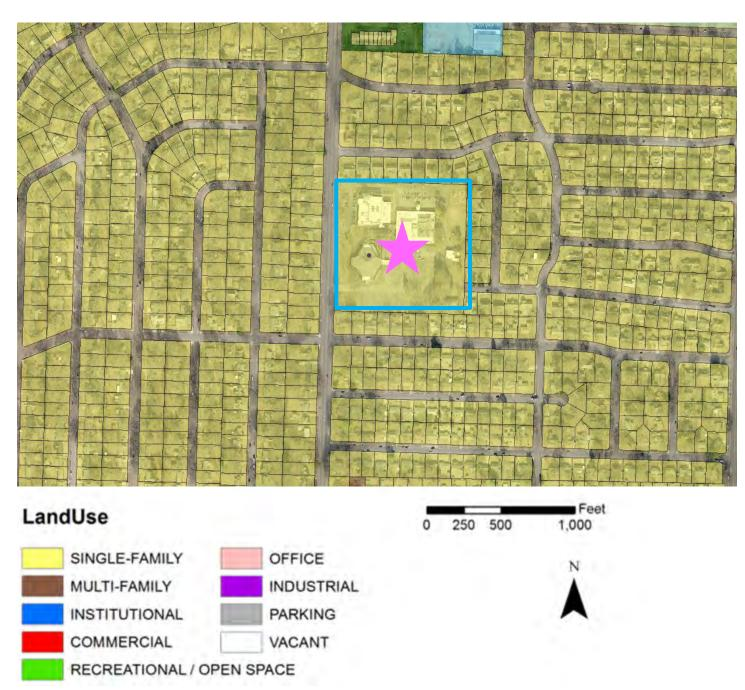
North: RU-2

East: R-10

South: R-6

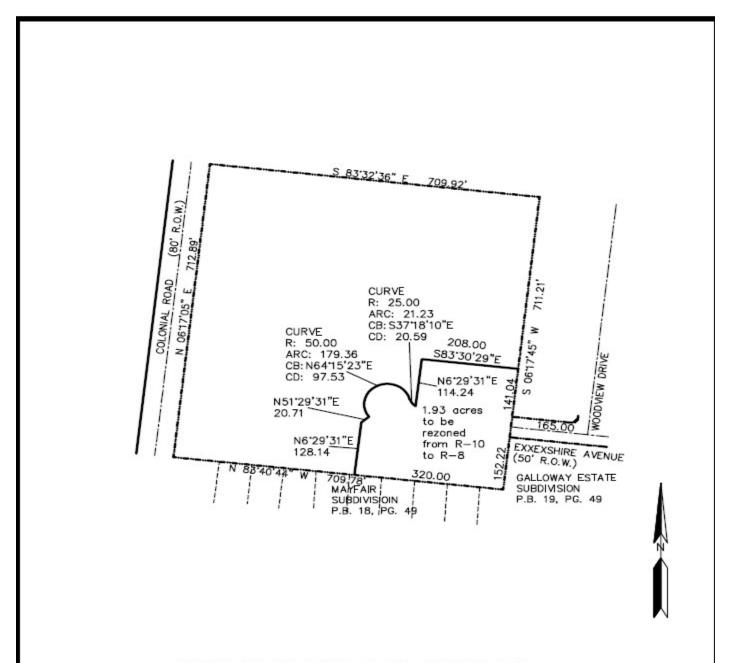
West: R-10

LAND USE MAP



Subject property outlined in electric blue and indicated by pink stars

PLOT PLAN



PLOT PLAN FOR 1.93 ACRES TO BE REZONED FROM R-10 TO R-8


MEMPHIS, TENNESSEE

PREPARED BY THE BRAY FIRM

LAND DEVELOPMENT SERVICES 2950 STAGE PLAZA NORTH BARTLETT, TENNESSEE MAY 25, 2023

TELEPHONE 901-383-8668 E-MAIL dgbray@comcast.net SCALE 1"=200'

SITE PHOTOS



View of subject property from Colonial Rd looking north



STAFF ANALYSIS

Request

The application and letter of intent have been added to this report.

The request to rezone 11.604 acres from Residential – 10 (R-10) to Residential – 8 (R-8) zoning district.

Review Criteria

Staff agrees the review criteria as set out in Sub-Section 9.5.7B of the Unified Development Code are met.

9.5.7B Review Criteria

In making recommendations, the Land Use Control Board shall consider the following matters:

9.5.7B(1)	Consistency with any plans to be considered (see Chapter 1.9);
9.5.7B(2)	Compatibility with the present zoning (including any residential corridor overlay district) and
	conforming uses of nearby property and with the character of the neighborhood:

conjoining uses of hearby property and with the character of the heighborhood,
Suitability of the subject property for uses permitted by the current versus the proposed district;
Whether the proposed change tends to improve the balance of uses, or meets a specific demand
in the City or County; and

9.5.7B(5) The availability of adequate police services, fire services, school, road, park, wastewater treatment, water supply and stormwater drainage facilities for the proposed zoning.

Site Description

The subject property is +/-11.604 acres and located at the southeast corner of the subject property, zoned Residential Single-Family -10. The site is comprised of one lot and is part of a sister subdivision case #S 2023-027 for a ten-lot major subdivision.

Conclusions

The request to rezone 11.604 acres from Residential – 10 (R-10) to Residential – 8 (R-8) zoning district.

The underlying purpose of this request is a reclassification of 1.93 acres at the southeast corner of the subject property from R-10 to R-8 zoning district.

The proposed development will not unduly injure or damage the use, value and enjoyment of surrounding property nor unduly hinder or prevent the development of surrounding property in accordance with the current development policies and plans of the City and County.

RECOMMENDATION

Staff recommends approval.

August 10, 2023 Page 12

DEPARTMENTAL COMMENTS

The following comments were provided by agencies to which this application was referred:

City/County Engineer: NAME: 1106 Colonial Rd.; COLONIAL ACRES

1. Standard Public Improvement Contract or Right-Of-Way Permit as required in Section 5.5.5 of the Unified Development Code.

City/County Fire Division: No comments received.

City Real Estate: No comments received.

City/County Health Department: No comments received.

Shelby County Schools: No comments received.

Construction Code Enforcement: No comments received.

Memphis Light, Gas and Water: No comments received.

Office of Sustainability and Resilience: No comments received.

Office of Comprehensive Planning:

This summary is being produced in response to the following application to support the Land Use and Development Services department in their recommendation: <u>Z 2023-009</u>: Colonial Acres

Site Address/Location: 1106 Colonial Rd

Overlay District/Historic District/Flood Zone: Not in an Overlay District, Historic District, or Flood Zone

Future Land Use Designation: Public & Quasi-Public Buildings & Uses (PQP)

Street Type: Avenue

The applicant is requesting to rezone 1.93 acres of an existing parcel to R-8 from R-10. The intent is to create eight (8) new single family lots in the R-8 zoning district.

The following information about the land use designation can be found on pages 76 – 122:

1. Future Land Use Planning Map



Red polygon indicates the application site on the Future Land Use Map.

2. Land Use Description/Intent

Civic buildings, schools, religious institutions, community facilities, plazas. and other gathering spaces. Graphic portrayal of PQP is to the right.



"PQP" Form & Location Characteristics

Recreational and Institutional uses. Redevelopment where PQP is applied on the Future Land Use Map should consider initially development consistent with the surrounding land use type.

"PQP" Zoning Notes

Generally compatible with the following zone districts: CIV, CBD (compatible only in the greater downtown area) in accordance with Form and characteristics listed above. Consult zoning map and applicable overlays for current and effective regulations.

Existing, Adjacent Land Use and Zoning

Existing Land Use and Zoning: Institutional, R-10

Adjacent Land Use and Zoning: Single-Family, R-6

Overall Compatibility: This requested use is not compatible with the future land use description/intent, form & location characteristics, zoning notes, and existing land use, however the proposed development is compatible with adjacent land use and existing and adjacent zoning as the proposed use will be residential in a primarily residential neighborhood.

3. Degree of Change Map



Red polygon denotes the proposed site in Degree of Change area. There is no Degree of Change.

- 4. Degree of Change Description N/A
- 5. Objectives/Actions Consistent with Goal 1, Complete, Cohesive, Communities N/A
- 6. Pertinent Sections of Memphis 3.0 that Address Land Use Recommendations N/A Consistency Analysis Summary

The applicant is requesting to rezone 1.93 acres of an existing parcel to R-8 from R-10. The intent is to create eight (8) new single family lots in the R-8 zoning district.

This requested use is not compatible with the future land use description/intent, form & location characteristics, zoning notes, and existing land use, however the proposed development is compatible with adjacent land use and existing and adjacent zoning as the proposed use will be residential in a primarily residential neighborhood.

Based on the information provided, the proposal is CONSISTENT with the Memphis 3.0 Comprehensive Plan.

Summary Compiled by: Romana Haque Suravi, Comprehensive Planning.

APPLICATION



Record Summary for Rezoning

Record Detail Information

Record Type: Rezoning Record Status: Pending

Opened Date: June 2, 2023

Record Number: Z 2023-009 Expiration Date:

Record Name: White Station Church of Christ Rezoning application
Description of Work: Request to rezone 1.93 acres from R-10 to R-8

Parent Record Number:

Address:

1106 COLONIAL RD, MEMPHIS 38117

Owner Information

Primary Owner Name

Y CHURCH OF CHRIST AT WHITE STATION INC.

Owner Address Owner Phone

1106 COLONIAL RD, MEMPHIS, TN 38117

Parcel Information

065029 00039

Data Fields

PREAPPLICATION MEETING

Name of DPD Planner Chip Saliba
Date of Meeting 03/01/2023
Pre-application Meeting Type Email

GENERAL INFORMATION

Is this application in response to a citation from No

Page 1 of 2 Z 2023-009

GENERAL	INFOR	MATION
---------	-------	--------

Construction Code Enforcement or Zoning

Letter?

Have you held a neighborhood meeting? No If yes, please provide additional information

GIS INFORMATION

Central Business Improvement District No Case Layer Class Downtown Fire District No

Historic District Land Use Municipality Overlay/Special Purpose District Zoning State Route

Lot Subdivision

Planned Development District Wellhead Protection Overlay District

Contact Information

Contact Type CHURCH OF CHRIST AT WHITE STATION INC APPLICANT

Address

Phone

Fee Inform	mation					
Invoice #	Fee Item	Quantity	Fees	Status	Balance	Date Assessed
1474393	Residential Rezoning - 5 acres or less	1	750.00	INVOICED	0.00	06/02/2023
1474393	Credit Card Use Fee (.026 x fee)	1	19.50	INVOICED	0.00	06/02/2023

Total Balance: \$0.00 Total Fee Invoiced: \$769.50

Payment Information

Method of Payment **Payment Amount** Credit Card \$769.50

LETTER OF INTENT

The Bray Firm

Telephone 901-383-8668 2950 Stage Plaza North Bartlett, Tennessee 38134

May 31, 2023

Brett Ragsdale Memphis and Shelby County Division of Planning and Development 125 North Main Street Memphis, Tennessee 38103

RE: White Station Church of Christ Subdivision and Re-Zoning 1106 Colonial Road Memphis, Tennessee

Mr. Ragsdale;

Please find attached the above referenced applications for the White Station Church of Christ property identified as 1106 Colonial Road. A rezoning application is to rezone the 1.9 acres at the southeast corner of the subject property from R-10 to R-8 zoning. The lots immediately south of the parent tract are zoned R-6 along with the lots on the south side of Essexshire. The remaining surrounding properties are zoned R-10. The area of the rezoning application will be phase two of the proposed plan of subdivision to create eight (8) new single family lots in the R-8 zoning district that will be accessed through an extension of Essexshire west into the parent property. The proposed phase one will consist of Lot 1 which will house the existing church and accessory buildings and parking and a newly created Lot 2 on the southwest corner of the property with frontage on Colonial Road. The parsonage located on a part of Phase 2 will remain until such time that Phase 2 is developed.

Thank you for considering this request. If you have any questions or need any additional information, please feel free to call.

Sincerely,

David Gean Bray, P.E.

SIGN AFFIDAVIT

AFFIDAVIT

Shelby County State of Tennessee		
to Case No.	duly sworn, depose and say that at \$\frac{9.00}{and}\text{gm}, 2023. I posted a Public Notice Sign(s) pertaining the \$\frac{100}{200} \text{Colonial Rd} \text{Memphis} \text{TV} \\ the \$\sum_{\text{Land Use Control Board}} \text{Memphis} \text{Memphis} \\ the \$\frac{1}{200} \text{Land Use Control Board} \text{Memphis} \\ the \$\frac{1}{200} \text{Land Use Consideration of a propose poment, \$\sum_{\text{Special Use Permit}} \text{V} \text{Zonion Vor Alley Closure} \text{), a photograph of said sign(s) being a percept or rental contract attached hereto.}	ng his ed
Owner, Applicant or Representative	Placest 1, 2023	
Subscribed and swom to before me this 1		
Notary Public	A STATE OF THE PARTY OF THE PAR	
My commission expires: 11/18/2024	STATE OF TENNESSEE NOTARY PUBLIC STATE OF TENNESSEE NOTARY PUBLIC STATE OF TENNESSEE OF COUNTRIES NOVEMBER NOVE	

Staff Report Z 2023-009

August 10, 2023 Page 19

LETTERS RECEIVED

Five letters of support and a nine-page petition of opposition were received at the time of completion of this report and have subsequently been attached.

 From:
 Don and Vicki

 To:
 Shelton, Teresa

 Subject:
 Case #5 2023-027

Date: Monday, July 31, 2023 10:25:38 PM

CAUTION: This email originated outside of the City of Memphis organization. Do not click links or open attachments unless you recognize the sender and know the content is safe.

To whom it may concern,

I received a letter regarding the notice of public hearing on case # 2023-027. I am writing in support of Case # S 2023-027. I fully support the changes requested by the applicants.

I attended our Colonial Acres Neighborhood Association meeting last week where a vote was taken on the issue. The vote resulted in a majority of those in attendance voting to support this case also.

Let Mercy Lead, Vicki Kinder
 From:
 Mike Cochran

 To:
 Shelton, Teresa

Subject: White Station Church of Christ

Date: Tuesday, August 01, 2023 6:12:48 PM



The CoM Email Security System couldn't recognize this email as this is the first time you received an email from this sender mcochran@linux.com

CAUTION: This email originated outside of the **City of Memphis** organization. Do not click links or open attachments unless you recognize the sender and know the content is safe.

Hi Ms. Shelton.

I'm a neighbor of White Station Church of Christ, living at 4915 Kaye Rd right around the corner. And I wanted to express my great support of their project and application to rezone and sell off a portion of land for development and to open the Isaiah 117 House to support foster children while they wait to be placed in a home. This project would bring a tremendous amount of good to the city and I believe it will do even more for these children during an incredibly difficult time in their lives.

Mike Cochran

mcochran@linux.com

 From:
 Sydney Schreckengost

 To:
 Shelton, Teresa

Subject: White Station Church of Christ youth support project

Date: Tuesday, August 01, 2023 6:40:52 PM



The CoM Email Security System couldn't recognize this email as this is the first time you received an email from this sender sydney@sydneythe.dev

CAUTION: This email originated outside of the **City of Memphis** organization. Do not click links or open attachments unless you recognize the sender and know the content is safe.

Hello!

I am writing in support of the youth support project at White Station Church of Christ. I no longer live in Shelby County, but I have a love for the city and its people, and I cannot see a reasonable argument against such a project.

There are those who say, without thought or evidence, that this project will invite the problems of the most vulnerable; to that, I must point out that helping to prevent the problems of the most vulnerable, as this project aims to do, means that they don't become problems for all of us.

The kinds of people who are pushing against these projects form a huge part of why I left Shelby County. I could not stand the selfish, entitled beliefs of those who would wield the power they have to harm others.

Thank you for your time. SAS
 From:
 Haile Meregillano

 To:
 Shelton, Teresa

Subject: White Station Church of Christ - Support Date: Tuesday, August 01, 2023 7:44:59 PM



The CoM Email Security System couldn't recognize this email as this is the first time you received an email from this sender hhiatt15@gmail.com

CAUTION: This email originated outside of the **City of Memphis** organization. Do not click links or open attachments unless you recognize the sender and know the content is safe.

Good evening Ms. Shelton.

I am a Memphis resident and recently heard about the Isaiah 117 House project. I would like to send my support. I am a former foster child myself and can't express how much this would have helped me and my siblings. We were foster children in Arkansas many, many moons ago. But I still remember so clearly all the emotions of that time. If I had had something similar to this project, it would have changed everything for me at that time. This is such an important project and deserves a chance to help others.

Please let me know how I can help make sure voices like mine are heard.

Thank you so much.

Haile Meregillano

 From:
 Brianna

 To:
 Shelton, Teresa

 Subject:
 Isaiah 117 House Support

Date: Tuesday, August 01, 2023 9:13:19 PM



The CoM Email Security System couldn't recognize this email as this is the first time you received an email from this sender brianna.r.frye@gmail.com

CAUTION: This email originated outside of the **City of Memphis** organization. Do not click links or open attachments unless you recognize the sender and know the content is safe.

Greetings,

I'm not directly a resident of the proposed area, but I live nearby and regularly commute through the area in question. I wanted to voice my support for the youth shelter project. I've seen some very vocal opposition to it, but I feel that doesn't represent the views on it in my circles.

Particularly upsetting to me are the implications that the shelter will bring crime and gangs. I believe this comes from people not looking up the organization and seeing what they do. Even without the "return value" of reduced crime (which it may well bring), a children's shelter is a vital resource and I wholeheartedly support any initiative to provide support to our young Memphians navigating the foster care system.

You can see the negative social media posts forever, but you can't see the positive face-to-face conversations that people have had about it, so I just wanted to make sure my views go on the record too.

Thanks for your time, Brianna Frye

Petition

We, the undersigned living in Colonial Acres Area, OPPOSE:

- 1. Z 2023-009 rezoning of 11.604 acres at 1106 Colonial Rd. from R-10 to R-8
- 2. S 2023-027 creation of a 10 lot Major Subdivision at 1106 Colonial Rd.

These 2 proposals submitted by the Church of Christ at White Station, 1106 Colonial Rd., Memphis, TN

Exhibit A Letter Sent to Immediate Homeowners Exhibit B Proposed Plot

_					1
	Printed Name	Signature	Address	Phone #	
/ 7	Mark w Parrish	KAN	1101 Wedges De	901-461-6244	
2	Phillis Zeno	as de	1119 Change		
.	2	Phallis Tega	Ryden		
37	BRBO WYATT	- Red Water	1097 COLUNIAL	901-4-62-4911	
47	PEWWI Y TOULE	STUDIO	11+7 MB VZCA	48, 901-410	-0010
5	Hishley Fisher	- Matingles	4867 Welchshine	401317-12/98	8810
66	Erolya Dellira	Coroly Waller	\$ 1042 WOOD GIGOD Dr	901-412-7098	
77	James Leongra	fame	04973 Welchschie	401-335-0352	
8	Benjamin Rhea	Ban (Kkin	4860 Welchrhise	901-292-7396	
94	MARK HARTHUN	Marken	485E WELLHSHIRE	901-413-9249	
101	AULA WITEK	tarla Witek	4777 MARLINAM		
//	Cynthya Eschbach	Cychicaling	1422 Dearing RD	901-682-4736	
124	Ingstasio Dylan Dibi	egons Afligated		re 901-687.1492	<u></u>
/3	Mayle Corcoro	spayle onene	1021834 Marly	619-5162	
/ 4	Jorgan reejer	Marin 1.0	4000 Marin tive	901-8-11-182	
15	Dennis Mayte		14814 Madin Hue	10,00	
16-	DEDDIE EDWARDS	Electric Eduques	1839 EASEXALULAN	901-281-1208	
17	Caroline Kelly	CC Ruy	4816 Welchshipe A	re 404-229-82	l ·
18	Margic Amo	or margic from	62 1041 CA	11e 901 734362	
200	MINDEY BELLE /	ATE THEY WE		CONIAL 901625	73ZZ
21	VINOR Pipes	CF (Yours IW)	1057 VY RD	901.969.742	5
22	Angela Short	Circle short	4118 Parkside	901-130-2747	
23	Trandon Bunner	But Da	4815 Dec Pecs	205-657-7759	
3 y	Anser Shether	Man Salton	4815 Dec Phys ,	662-251-3599	
25	Soshua Sames	Orall	4601 R2 Rd	417 631 6263	
3 5	11160 x		100110	11 /	
	· · · · · · · · · · · · · · · · · · ·				
			1		

Petition

We, the undersigned living in Colonial Acres Area, OPPOSE:

- 1. Z 2023-009 rezoning of 11.604 acres at 1106 Colonial Rd. from R-10 to R-8
- 2. S 2023-027 creation of a 10 lot Major Subdivision at 1106 Colonial Rd.

These 2 proposals submitted by the Church of Christ at White Station, 1106 Colonial Rd., Memphis, TN

Exhibit A Letter Sent to Immediate Homeowners Exhibit B Proposed Plot

				1
Printed Name ,	12 Signature/	Address	Phone_#	
Haren Pallaher	Marken Vallaha	4927 Essexshire	901-292-450	DI
Susan Scott	X VIII Van Lott	4928 Essexshire	901-482-607	7
3 Dan. el Rajos	bang poh) (a	4904 Essexshir	907-525-60	79
Ronda Buck	Ronda Buck	4912 Essexshire	901-682-682	5
Holli Sovern	Hollo loves	4936 Essevishire	470-230-2417	
Catalle Onto.	and the second	4942 Essessive	901-233-4697	
7 Paul Borrett	Top A Sal	4950 Essexshire	901-351-1338	
B Don Leiling	(Yelly	4976 ESSEXSLINE	901-239-3913	-
7 Villiam 5/15	Mal an	4965 ESSET Shire	911-6826855	
o y Journal Magil	Minor	4955 ESSEXSMIE	840 547 541 Nat- 1905-1641	S
Vare 15-1401	Och Orten	4941 ESSEXSHIRE	981-619-5010	
3 Men Ann Stevens	Margene Devens	4941 I SSEX- WITE	an-211-6-240	
Jon Murdser	ZOM. N. VI	4919 Escerchive	901 233 4199	
TONY SCOTT	Janu State	4808 ESEXSHIPE	101	
Steve Tucain	There Is make	4911 Essexshice	901-502-124-	
1 Leab PLOSS	15- Geal TV.	Polessens	761-4025	4905 Ess
PERIC HENRY	Wille	41885 ESSEXSHITZE	912-505-KS9	
Amanda Helton-Clark	Minute 1 Helton-Clark	4855 Essexshire	(90) 833-6109	
James C Goodson	Jana St Har	4849 Essexshire	901-340-3462	
Alber Vaibor "	Mon	1900 BBOOR Essusive	479-857-3824	,
3 Jissila baiber	79	4869 Eslex Shre	214.663.0717	
3 Joshua Dhy	2 gm/W	4920 EssasWe Ave	731-275-1622	
y Justin Ddy	Smury.	4720 Essessive time	876-530-5775	
/				

PETITION

We, the undersigned living in the Colonial Acres Area, OPPOSE:

1.) Z 2023-009 rezoning of 11.604 acres at 1106 Colonial Rd. from R-10 to R-8

2.) S 2023-027 creation of a 10 lot Major Subdivision on 11.604 acres at 1106 Colonial RD.

These 2 proposals submitted by the Church of Christ at White Station, 1106 Colonial Rd, Memphis, TN

Printed Name	Signature	Address	Phone #
Amy Lawrence	any Jourence	4786 Dee Rd.	901.530.8986
Sandra McDev	HH Olahous moderio	# 4792 Dec ed	901-355-3233
VICKI HARJESTY	Weda Sarlets	4841 Det fa	901 356-2184
Sara Reed	Sna Roed	4863 Dec Rd	901-691-5800
Carol McCarley	Caral me Garage	4827 Dec Rd	901-355-0218
Martha & Williams	Martha & Milliams	4870 QQ Rd.	901-761-0768
Britany Herry	Coffee	4885 ESTERANTE AVE	(9012584197)
Michael Miore	totale Morre	4814 Dec Rd	901-590-8116
Jeff Owings	A LA	4828 Dec R1.	901-626-1337
Parlattail	Jule duce.	4961 Marin Ave	901 682 6500
NOBIS 4 4AUSSTON	Down & Langeton	48 PR Due Rd	901-682-211
Brende R Ger	But By	4N 05 PER PL	651241
ART BITZER	art Beter	4805 Dec RD	901-378-0152
AnnaBelle Buter	andrewans	1157 (olonal Rd	681 594 751
Jami Selly	2. 2. 00	1403 Dearing Rd.	901-608-68660
Ann Schiller	07 < Du	4859 Hummingland in	911-832-9488
I.SADallank	and tolland	4911 DERE	9068486673
18cm Cunnig-Jan	long	4252 hummingbitch	967. 518 3647
Denise Hilly	Menels Witte	4793 ambon Rd	901-251-2396
Wes Wright	day Digla	7801 De Roch	411-734-4333
Thomas Hodun	Hay Alex	4820 Dee Pel	901-481-4092
Sordan William		4639 Monaco rol	
Joi Johnson		4639 Munaces Kd	901-258-4365
GENE TICHENOR	Mand Dichena	7950 Dec PD	901 319 2930
LOU BAINE	Mary & Braine	1185 NassausT	901-636-0133
Rebecco France	All and	4905 Dee Rd	911/100136
Acks beleva	1. XIONIGO Deda Kalensi		751 +41 7111
Pavan Crowder	Ation Usuall	4791 Dec Vd	901-569-785
Evich Bitzer	C. Bub	4806 Dee Rd	901 682 1567
Evilly prize	Court BUS	1600 DEC 100	121 492 189
	E.		
	E.		

Dage 1

Pet. tion

We, the undersigned living in Colonial Acres Area, OPPOSE:

- 1. Z 2023-009 rezoning of 11.604 acres at 1106 Colonial Rd. from R-10 to R-8
- 2. S 2023-027 creation of a 10 lot Major Subdivision at 1106 Colonial Rd.

These 2 proposals submitted by the Church of Christ at White Station, 1106 Colonial Rd., Memphis, TN

Exhibit A Letter Sent to Immediate Homeowners Exhibit B Proposed Plot

		T		
Printed Name	Signature	Address	Phone #	
Margaret T Willies		4958 Dee	901-239-3149	
Marcy C. Crews.	Martin	4867 Kaye	912-441-2414	
Samuelt. Crew	Soll Sully	4847 Kaxe	901-562-3983	
(corolina Moil	1-19-1-	4916 Kaye	229 715 4920	
- Mar Novalancesco	O P	967 Gran Doucs	9013406243	
Alissa Aberchombie		4863 Essexshire	901-302-8831	
Corne Dittee	Cals	939 Green Daks A	401-242-2707	
JANE T. Smith	Jun hande	4881 KeyaRd,	961-857-5263	
Ton Fitching	3014	14892 Kaye Rd	731 - 345 - 4473	/70
Holam Williams	John Solling	4958 Dec 19		238-438
Cathy Dice	Carry	4884 Parkside	9016826925	
LISa Johnson	mouse	498aEdenshire	901-277-5668	
JASON Ell's	y asil Elli	4897 Hampshive	901-848-7908	
	<u> </u>			
	-			
-				

PETITION

We, the undersigned living in the Colonial Acres Area, **OPPOSE:**1.) Z 2023-009 rezoning of +/- 1.93 acres at 1106 Colonial Rd. from R-10 to R-8
2.) S 2023-027 creation of a 10 lot Major Subdivision at 1106 Colonial RD.
These 2 proposals submitted by the Church of Christ at White Station, 1106 Colonial Rd, Memphis, TN

	Printed Name	Signature	Address	Phone #
/	Ruth D. 1vy	Luth Walada	4185 Dee R1	901-685-1273
	Danne less		Half D. Pl	901-833-3391
ž	KinHuLhers		4897 0	901-412 0410
334	Steva Muley	GO P. A. VANDO	Manch	901-110-11-017
5	Marilly Mosten	Martine	11906 Dog Pa	961 335 3200
6	Broth all	D- d- 198.1	4914 100 80	6/2 =305=244
7	Reith LeMAR	Church Solh_	963 Goorn Act DO	901-1109-4111
′		7	TO CHE TO DIES DE	101 401 7416
	•			
				•
-				
-				
1				
}				
-				
ŀ				
-				
-				
1				
-				
-				
		-		
-	-			
-				
1				

Petition

We, the undersigned living in Colonial Acres Area, OPPOSE:

- 1. Z 2023-009 rezoning of 11.604 acres at 1106 Colonial Rd. from R-10 to R-8
- 2. S 2023-027 creation of a 10 lot Major Subdivision at 1106 Colonial Rd.

These 2 proposals submitted by the Church of Christ at White Station, 1106 Colonial Rd., Memphis, TN

Exhibit A Letter Sent to Immediate Homeowners Exhibit B Proposed Plot

Printed Name	Signature	Address	Phone #
Amender Your	Enando (fry	4833 Marlin	901 484 %
II. Dud	511- par Od)	1855 Markon	901-2045747
I'm and	CION TORON	JOSS (IV PAINTS	10112013141
	-		
			-
			17
			+
			11

7

AMENDMENT TO PETITION REGARDING CASE/RECORD NUMBER Z 2023-009 AND CASE/RECORD NUMBER S 2023-027

This Amendment is to the Petition submitted by neighbors living in the Colonial Acres area who are opposed to the two (2) Case/Record Numbers referenced above that have been submitted by Church of Christ at White Station, Inc./David G. Bray, The Bray Firm.

This Amendment is to correct a typographical error as follows:

1) Z 2023-009: The acreage noted on the Petition is hereby revised to be +/- 1.93 acres

in place of 11.604 acres (Rezoning from R-10 to R-8)

2) S 2023-027: The acreage noted on the Petition is hereby revised to be +/- 1.93 acres

in place of 11.604 acres (10 lot Major Subdivision)



Telephone 901-383-8668 2950 Stage Plaza North Bartlett, Tennessee 38134

RE: S 23-27 and Z 23-09
White Station Church of Christ Subdivision
1106 Colonial Road
Memphis, TN

Dear Sir or Madam:

Applications for a new residential subdivision and rezoning of a portion of the property at the above referenced address has been filed with the Land Use Control Board. The specific request is to allow a 10 lot residential subdivision via an extension of Essexshire into the church property and a rezoning request to rezone the southeast corner of the site from R-10 zoning to R-8 zoning.

This application will be heard by the Memphis and Shelby County Land Use Control Board at 9:00 a.m. on July 13^{th} . You will receive another notice regarding that meeting time and place.

This notice is to invite you to attend a neighborhood meeting to discuss this application prior to the public hearing. Your attendance is not required but if you have questions, comments, or concerns you are welcome to attend. This meeting is intended to provide answers to any question you or your neighbors may have regarding this project.

Time: 6:00 p.m. To 7:00 p.m. Date: Monday, June 26, 2023

Location: White Station Church of Christ

1106 Colonial Road Memphis, TN 38117

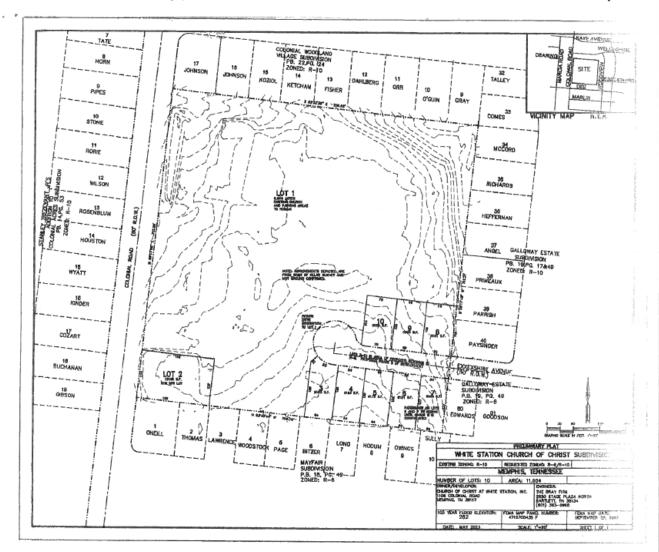
If you have any questions about the application or the meeting, please feel free to call me at 901.383.8668.

Thanks,

David Gean Bray

Exhibit B

9





Record Summary for Rezoning

Record Detail Information

Record Type: Rezoning Record Status: Pending

Opened Date: June 2, 2023

Record Number: Z 2023-009 Expiration Date:

Record Name: White Station Church of Christ Rezoning application

Description of Work: Request to rezone 1.93 acres from R-10 to R-8

Parent Record Number:

Address:

1106 COLONIAL RD, MEMPHIS 38117

Owner Information

Primary Owner Name

Y CHURCH OF CHRIST AT WHITE STATION INC

Owner Address Owner Phone

1106 COLONIAL RD, MEMPHIS, TN 38117

Parcel Information

065029 00039

Data Fields

PREAPPLICATION MEETING

Name of DPD Planner

Date of Meeting

Pre-application Meeting Type

Chip Saliba
03/01/2023

Email

GENERAL INFORMATION

Is this application in response to a citation from No

Page 1 of 2 Z 2023-009

GENERAL INFORMATION

Construction Code Enforcement or Zoning

Letter?

Have you held a neighborhood meeting? No If yes, please provide additional information -

GIS INFORMATION

Central Business Improvement District No
Case Layer Class -

Overlay/Special Purpose District - Zoning - State Route -

Lot Subdivision Planned Development District -

Contact Information

Wellhead Protection Overlay District

Name Contact Type
CHURCH OF CHRIST AT WHITE STATION INC APPLICANT

Address

Phone

- Fee Information

1 00 miorination							
Invoice #	Fee Item	Quantity	Fees	Status	Balance	Date Assessed	
1474393	Residential Rezoning - 5	1	750.00	INVOICED	0.00	06/02/2023	
	acres or less						
1474393	Credit Card Use Fee (.026	1	19.50	INVOICED	0.00	06/02/2023	
	x fee)						

Total Fee Invoiced: \$769.50 Total Balance: \$0.00

Payment Information

Payment Amount Method of Payment \$769.50 Credit Card

Page 2 of 2 Z 2023-009

City Hall - 125 N. Main Street, Suite 468 - Memphis, Tennessee 38103 - (901) 636-6619

Property Owner's Affidavit

Memphis and Shelby County Unified Development Code Section 12.3.1

OWNER: Includes the holder of legal title as well as holders of any equitable interest, such as trust beneficiaries, contract purchasers, option holders, lessees under leases having an unexpired term of at least ten years, and the like. Whenever a statement of ownership is required by the Memphis and Shelby County Unified Development Code, full disclosure of all legal and equitable interest in the property is required. Memphis and Shelby County Unified Development Code Section 12.3.1. state that I have read the definition of "Owner" as outlined in the Memphis and Shelby County Unified Development Code Section 12.3.1 and hereby state that (select applicable box): I am the owner of record as shown on the current tax rolls of the county Assessor of Property; the mortgage holder of record as shown in the mortgage records of the county Register of Deeds; purchaser under a land contract; a mortgagee or vendee in possession; or I have a freehold or lesser estate in the premises I have charge, care or control of the premises as trustee, agent, executor, administrator, assignee, receiver, guardian or lessee (and have included documentation with this affidavit) of the property located at 1106 Colonia and further identified by Assessor's Parcel Number for which an application is being made to the Division of Planning and Development. Subscribed and sworn to (or affirmed) before me this WHNE A

The Bray Firm

Telephone 901-383-8668 2950 Stage Plaza North Bartlett, Tennessee 38134

May 31, 2023

Brett Ragsdale Memphis and Shelby County Division of Planning and Development 125 North Main Street Memphis, Tennessee 38103

RE: White Station Church of Christ Subdivision and Re-Zoning 1106 Colonial Road Memphis, Tennessee

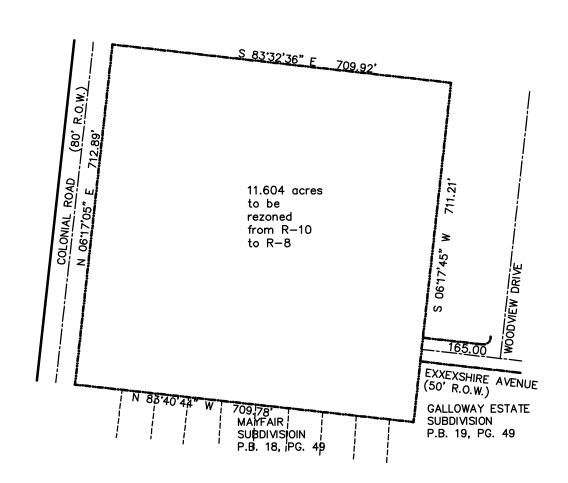
Mr. Ragsdale;

Please find attached the above referenced applications for the White Station Church of Christ property identified as 1106 Colonial Road. A rezoning application is to rezone the 1.9 acres at the southeast corner of the subject property from R-10 to R-8 zoning. The lots immediately south of the parent tract are zoned R-6 along with the lots on the south side of Essexshire. The remaining surrounding properties are zoned R-10. The area of the rezoning application will be phase two of the proposed plan of subdivision to create eight (8) new single family lots in the R-8 zoning district that will be accessed through an extension of Essexshire west into the parent property. The proposed phase one will consist of Lot 1 which will house the existing church and accessory buildings and parking and a newly created Lot 2 on the southwest corner of the property with frontage on Colonial Road. The parsonage located on a part of Phase 2 will remain until such time that Phase 2 is developed.

Thank you for considering this request. If you have any questions or need any additional information, please feel free to call.

Sincerely,

David Gean Bray, P.E.



PLOT PLAN FOR 1.93 ACRES TO BE REZONED FROM R-10 TO R-8

MEMPHIS, TENNESSEE

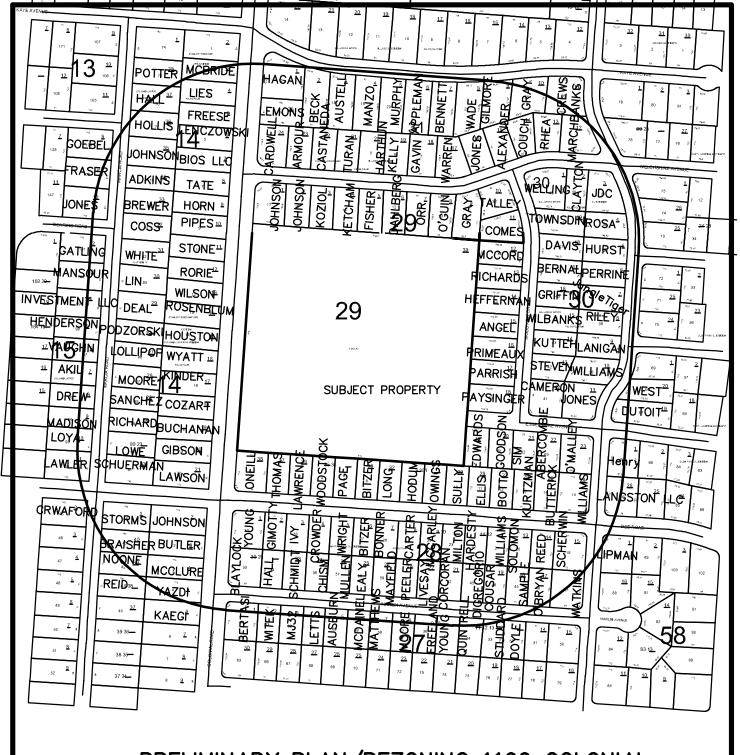
PREPARED BY THE BRAY FIRM

LAND DEVELOPMENT SERVICES 2950 STAGE PLAZA NORTH BARTLETT, TENNESSEE MAY 25, 2023

TELEPHONE 901-383-8668 E-MAIL dgbray@comcast.net SCALE 1"=200' Legal Description
of

The Church of Christ at White Station, Inc. Property
as recroded in
Quit claim deed #08135908
in the
Shelby County Registers Office
in
Memphis, Shelby County, Tennessee
and being more particularly described as follows:

Beginning at a point in the east line of the said Church of Christ at White Station, Inc. property (Instrument # 08135908), said point also being on the centerline of Essexshire Avenue (50-foot right-of-way) at its western terminus at the said Church of Christ property, said point also being 165.00 feet west of the point of intersection of Essexshire Avenue and Woodview Drive as measured along said Essexshire centerline; thence along the east line of said Church of Christ property and along the west line of Lot 60, Galloway Estates Subdivision S 6°17'45" W a distance of 152.22 feet to a point, said point being the southeast corner of said Church of Christ property; thence along the south line of said Church of Christ property and the north line of Mayfair Park Subdivision N 83°40'44" W a distance of 709.78 feet to a point in the east line of Colonial Road (80-foot right-of-way); thence along said east line of Colonial N 06°17'05" E a distance of 712.89 feet to a point in the south line of Colonial Woodland Village Subdivision (P.B. 22, Pg. 24); thence along the south line of said Colonial Woodland Village Subdivision S 83°32'36" E a distance of 709.92 feet to a point in the west line of said Galloway Estate Subdivision (P.B. 19, Pages 17 & 49) S 06°17'45" W a distance of 558.99 feet to the Point of Beginning and containing 11.604 acres of land, more or less.



PRELIMINARY PLAN/REZONING 1106 COLONIAL APPLICANT: CHURCH OF CHRIST @ WHITE STATION INC.

MEMPHIS, TENNESSEE

PREPARED BY THE BRAY FIRM

LAND DEVELOPMENT SERVICES 2950 STAGE PLAZA NORTH BARTLETT, TENNESSEE MAY 25, 2023

TELEPHONE 901-383-8668 E-MAIL dgbray@comcast.net SCALE 1"=300'

1106 Colonial Page 1 of 8

Church of Christ at White Station, Inc.

1106 Colonial Road Memphis, TN 38117 The Bray Firm

2950 Stage Plaza North Bartlett, TN 38134

Owner

Engineer

Scott M Elsholz & Angela B Oneill

4770 DEE RD

MEMPHIS TN 38117-6230

Resident 4780 Dee RD

Memphis, TN 38117-6230

Thomas Realty LLC 9820 SOUTHERN OAK WAY **OLIVE BRANCH MS 38654 1929**

Amy L Lawrence 4786 DEE RD

MEMPHIS TN 38117-6230

Woodstock69 LLC PO BOX 381501

GERMANTOWN TN 38183-1501

Resident 4792 DEE RD

MEMPHIS TN 38117-6230

Vincent H Page

4800 DEE RD

MEMPHIS TN 38117

Arthur Bitzer & Brenda Bitzer

4805 DEE RD

MEMPHIS TN 38117-6258

Sharon A Long 8530 FARLEY AVE

CORDOVA MS 38016-1462

Resident 4814 DEE RD

Memphis, TN 38117-6320

Thomas S Hodum 4820 DEE RD

MEMPHIS TN 38117

Jeffery L Owings 4828 DEE RD

MEMPHIS TN 38117-6258

Jinger L Sully 4834 DEE RD

MEMPHIS TN 38117

Abigail C Ellis 4840 DEE RD

MEMPHIS TN 38117-6258

Thomas J Botto 4850 DEE RD

MEMPHIS TN 38117-6258

Zachary Kurtzman & Jaemi A Guieb

4856 DEE RD

MEMPHIS TN 38117-6258

Richard M Butterick 4864 DEE RD

MEMPHIS TN 38117 6258

Martha R Williams & Adam R William

4870 DEE RD

MEMPHIS TN 38117-6258

Robert L Scherwin III 4871 DEE RD

MEMPHIS TN 38117-6257

Sara Reed 4863 DEE RD

MEMPHIS TN 38117-6257

Andrea W Solomon 4855 DEE RD

MEMPHIS TN 38117-6257

990 Faxon Page 2 of 8

John M & Shirley Williams 8684 SOUTHWIND DR MEMPHIS TN 38125 0749

Resident 4849 Dee Rd Memphis, TN 38117 Vicki L Hardesty 4841 DEE RD MEMPHIS TN 38117

William E & Jane B Milton 4833 DEE RD MEMPHIS TN 38117-6257 Carol A & Laura G Mccarley 4827 DEE RD MEMPHIS TN 38117-6257 Zachary O & Caurie M Carter 4821 DEE RD MEMPHIS TN 38117 6257

Brandon Bonner & Amber Shoffner 4815 DEE RD MEMPHIS TN 38117 6257

Arthur Bitzer & Brenda Bitzer 4805 DEE RD MEMPHIS TN 38117 6257 Daniel W Wright 4801 DEE RD MEMPHIS TN 38117 6257

Aaron Crowder 4791 DEE RD MEMPHIS TN 38117 6229 Ruth D Ivy 4785 DEE RD MEMPHIS TN 38117 6229 Lauren K Gimotty & Samuel H Farmer 4779 DEE RD MEMPHIS TN 38117 6229

Ryan & Shane Young and Grace Thibodeaux 4771 DEE RD MEMPHIS TN 38117 6229 James A & Betty A Blaylock 4770 MARLIN AVE MEMPHIS TN 38117 6212

Justin M Hall 1609 GRAFTON CV COLLIERVILLE TN 38017 7313

Resident 4778 MARLIN AVE MEMPHIS TN 38117 Evan S Schmidt 4784 MARLIN AVE MEMPHIS TN 38117 6212 Stephen Chism 4202 DUNN RD MEMPHIS TN 38111 7914

Resident 4792 MARLIN AVE Memphis, TN 38117 Joseph T & Christine M Mullen 4798 MARLIN AVE MEMPHIS TN 38117 6212 Garrick Ealy 4806 MARLIN AVE MEMPHIS TN 38117 6205

Dennis Mayfield 4814 MARLIN AVE MEMPHIS TN 38117 6205 Jordan R Peeler 4820 MARLIN AVE MEMPHIS TN 38117 6205 Richard E Livesay 4828 MARLIN AVE MEMPHIS TN 38117 6205

Patrick A & Gayle S Corcoran 4834 MARLIN AVE MEMPHIS TN 38117 6205 Anastasio D Digregorio 4840 MARLIN AVE MEMPHIS TN 38117 6205 Cousar Revocable Living Trust 4850 MARLIN AVE MEMPHIS TN 38117 6205 990 Faxon Page 3 of 8 James H & Jensen R Sample 4856 MARLIN AVE MEMPHIS TN 38117 6205 Bennett S O'Bryan 4862 MARLIN AVE MEMPHIS TN 38117 6205

Ronald C Watkins 4870 MARLIN AVE MEMPHIS TN 38117 6205

Ellen F Doyle 4855 MARLIN AVE MEMPHIS TN 38117 6211 Anna E Studdard 4849 MARLIN AVE MEMPHIS TN 38117 6211

Joyce A Quintrell 4839 MARLIN AVE MEMPHIS TN 38117 6211

Amanda J Young 4833 MARLIN AVE MEMPHIS TN 38117 6211 Anne M Freeland 4827 MARLIN AVE MEMPHIS TN 38117 6211

Sandra B Moore 4819 MARLIN AVE MEMPHIS TN 38117 6211 Larry & Sherry Matthews 4815 MARLIN AVE MEMPHIS TN 38117 6211 Stephen E Mcdaniel 4807 MARLIN AVE MEMPHIS TN 38117

Gracie M Ausburn 4797 MARLIN AVE MEMPHIS TN 38117 6211 Michael Letts & Hanan Daoudi 4791 MARLIN AVE MEMPHIS TN 38117 6211 MJ32 Real Estate Holdings GP 5099 OLD SUMMER RD MEMPHIS TN 38122 4429

Paula B Witek 4777 MARLIN AVE MEMPHIS TN 38117 6211 Teresa Bertasi & Diana Marie 1270 CHERRY RD EADS TN 38028 Resident 4771 Marlin Ave Memphis TN 38117

Anna R Kaegi & Samuel T Riker JR. 1177 COLONIAL RD MEMPHIS TN 38117 6145 Fatemeh B Yazdi 8504 MYSEN CV CORDOVA TN 38018 7391 Resident 1171 Colonial RD Memphis, TN 38117

Derrick L Mcclure & Julie C Perkins 1163 COLONIAL RD MEMPHIS TN 38117 6143

Bailey E Butler 1157 COLONIAL RD MEMPHIS TN 38117 6143 Gid & Mitzi Johnson 2455 DOGWOOD TRL GERMANTOWN TN 38139 6434

Resident 1149 Colonial Rd Memphis, TN 38117 Lawson Investments LLC 275 S WALNUT BEND RD STE 100 CORDOVA TN 38018 7279 Resident 1133 Colonial Rd Memphis, TN 38117

Jeffery C Gibson 1125 COLONIAL RD MEMPHIS TN 38117 5539 Brian E & Amy C Buchanan 1119 COLONIAL RD MEMPHIS TN 38117 5539 Lynn A Cozart 1113 COLONIAL RD MEMPHIS TN 38117 5539 990 Faxon Page 4 of 8 Donald M & Vicki L Kinder 1105 COLONIAL RD MEMPHIS TN 38117 5539 Bradley & Janice R Wyatt 1097 COLONIAL RD MEMPHIS TN 38117 5539

Jared L & Rachel Houston 9995 BENTWOOD TREE CV COLLIERVILLE TN 38017 9013 Resident 1091 Colonial Rd Memphis, TN 38117 Eric F Rosenblum 1083 COLONIAL RD MEMPHIS TN 38117 5539

Robert & Roxanna Wilson 1077 COLONIAL RD MEMPHIS TN 38117 5539 Robert L & Melba R Rorie 1069 COLONIAL RD MEMPHIS TN 38117 5539

Tyler R Stone & Moreau M Delaini 1063 COLONIAL RD MEMPHIS TN 38117 5539

Sally M Pipes 1055 COLONIAL RD MEMPHIS TN 38117 5539 Laura B & Bryan S Horn 1049 COLONIAL RD MEMPHIS TN 38117 5539 Mary H Tate 1041 COLONIAL RD MEMPHIS TN 38117 5539

BIOS LLC 1689 CEDARCREST CV GERMANTOWN TN 38138 2703 Resident 1033 Colonial Rd Memphis, TN 38117 Christy M Lenczowski 6976 WESLEY CT MEMPHIS TN 38119

Resident 1027 Colonial Rd Memphis, TN 38117 Timothy P Freese 1021 COLONIAL RD MEMPHIS TN 38117 5536 Micah J & Rachel Lies 1015 COLONIAL RD MEMPHIS TN 38117 5536

Colby T Mcbride & Jenna A Montgomery 1007 COLONIAL RD MEMPHIS TN 38117 5536

Jeffrey M & Leslie S Potter 1008 MARCIA RD MEMPHIS TN 38117 5512 Judith L Hall 1016 MARCIA RD MEMPHIS TN 38117 5512

James W & Alison F Hollis 1024 MARCIA RD MEMPHIS TN 38117 5512 Daniel P Johnson 1032 MARCIA RD MEMPHIS TN 38117 5512

Jimmy R & Kimberly Adkins 8948 KEIGHLY CV CORDOVA TN 38016

Resident 1042 Marcia Rd Memphis TN 38117 Suzanne Brewer 1050 MARCIA RD MEMPHIS TN 38117 5512 Matthew R & Natalie E Coss 1058 MARCIA RD MEMPHIS TN 38117 5516

Joseph C White 1066 MARCIA RD MEMPHIS TN 38117 5516 Lin and Kang Revocable Living Trust 3476 WINDGARDEN CV MEMPHIS TN 38125 1732

Resident 1074 Marcia Rd Memphis, TN 38117 990 Faxon Page 5 of 8 Nancy Deal 1082 MARCIA RD MEMPHIS TN 38117 Patricia V Podzorski 1090 MARCIA RD MEMPHIS TN 38117

Lollipop Holdings LLC 5465 SHADY GROVE RD MEMPHIS TN 38120 2407 Resident 1096 Marcia Rd Memphis, TN 38117 David A Moore 1104 MARCIA RD MEMPHIS TN 38117 5516

Jazmin L Sanchez & Daniel Tapia 1112 MARCIA RD MEMPHIS TN 38117 5516 Jennifer & Morgan E Richard 201 SW 17TH RD PH 811 MIAMI FL 33129 1365

Philip A & Mary L Lowe 1126 MARCIA RD MEMPHIS TN 38117 5516

John S Schuerman 1132 MARICA RD MEMPHIS TN 38117 John E & Catherine C Storms 1148 MARCIA RD MEMPHIS TN 38117 6150 Ashley E & Nicholas A Brashier 1156 MARCIA RD MEMPHIS TN 38117 6150

John J & Doris E Noone 1164 MARCIA RD MEMPHIS TN 38117 6150 Caroline B Reid 1170 MARCIA RD MEMPHIS TN 38117 Thomas H & Joanna Goebel 1031 MARCIA RD MEMPHIS TN 38117 5513

Margaret A Fraser 1041 MARCIA RD MEMPHIS TN 38117 5513

Karen D Jones & Pamela L Drew 1051 MARCIA RD MEMPHIS TN 38117 5513 Luke Gatling & Ashley Moody 1619 EVELYN AVE MEMPHIS TN 38114 1610

Micheal G & Kyra K Mansour 1075 MARCIA RD MEMPHIS TN 38117 5515 Investment Properties Management Group LLC 1271 BRAYSTORE DR COLLIERVILLE TN 38017 3923

Resident 1083 MARCIA RD MEMPHIS TN 38117

Mary K Henderson & Cody O Costa 1089 MARCIA RD MEMPHIS TN 38117 5515 Stephanie M Vaughn 1097 MARCIA RD MEMPHIS TN 38117 5515 Fred A Akil PO BOX 381501 GERMANTOWN TN 38183 1501

Resident 1103 Marcia Rd Memphis TN 38117 Margaret Drew 1111 MARCIA RD MEMPHIS TN 38117 5515 David Madison 1117 MARCIA RD MEMPHIS TN 38117 5515

Adriana E Loya Dan & Meghan Lawler 990 Faxon 1125 MARCIA RD 1131 MARCIA RD Page 6 of 8 MEMPHIS TN 38117 5515 MEMPHIS TN 38117 5515 Ashley K Crawford Jack R Hagan James T & Liesl G Beck 1149 MARCIA RD 4775 KAYE RD 4789 KAYE RD MEMPHIS TN 38117 MEMPHIS TN 38117 5610 MEMPHIS TN 38117 5610 Stephen J & Michael E Manzo and Drew L Austell Stephen & Margaret A Murphy Roxanne Sanford 4797 KAYE RD 4813 KAYE RD 3015 WOODLAND PINE DR MEMPHIS TN 38117 5610 MEMPHIS TN 38117 **LAKELAND TN 38002 3808** David K & Renne E Appleman Alicia V Bennett William D & Lottie N Wade 4821 KAYE RD 4829 KAYE RD 4837 KAYE RD MEMPHIS TN 38117 5610 MEMPHIS TN 38117 5610 MEMPHIS TN 38117 5610 Wesley & Melissa Gray Haley N Gilmore Samuel L & Marcy C Crews 4847 KAYE RD 4857 KAYE RD 4867 KAYE RD MEMPHIS TN 38117 5610 MEMPHIS TN 38117 5610 MEMPHIS TN 38117 5610 Thomas & Darla Marchbanks Resident Benjamin C Rhea 520 CHERRY RD 4868 Welchshire Ave 4860 WELCHSHIRE AVE MEMPHIS TN 38117 3641 MEMPHIS TN 38117 MEMPHIS TN 38117 5643 Joseph T Couch Victoria L Alexander Michael C & Barbara W Jones 4852 WELCHSHIRE AVE 4844 WELCHSHIRE AVE 4838 WELCHSHIRE AVE MEMPHIS TN 38117 MEMPHIS TN 38117 5643 MEMPHIS TN 38117 5643 Matthew T Warren & Kimberly M Edward O & Shannon N Gavin Caroline H Kelly Kirkland **4824 WELCHSHIRE AVE** 8112 CAIRN DR 4834 WELCHSHIRE AVE MEMPHIS TN 38117 5643 CORDOVA TN 38018 6717 MEMPHIS TN 38117 5643

Resident Mark T Harthun Thomas W Turan JR.
4816 Welchshire Ave 4808 WELCHSHIRE AVE 4800 WELCHSHIRE AVE
Memphis TN 38117 MEMPHIS TN 38117 5643 MEMPHIS TN 38117 5643

Gerardo Castaneda & Irma S Banuelos Maggie L Armour Melissa & Ling Cardwell 4792 WELCHSHIRE AVE 4784 WELCHSHIRE AVE MEMPHIS TN 38117 5643 MEMPHIS TN 38117 5643 MEMPHIS TN 38117 5643

990 Faxon Page 7 of 8	Hugh C & Suzanna P Johnson 4775 WELCHSHIRE AVE MEMPHIS TN 38117 5642	Johnson Properties of Memphis LLC 1910 MADISON AVE #92 MEMPHIS TN 38104 2620
Resident	Craig & James Koziol	Mark T Ketcham
4783 Welchshire Ave	4791 WELCHSHIRE AVE	4799 WELCHSHIRE AVE
Memphis TN 38117	MEMPHIS TN 38117 5642	MEMPHIS TN 38117 5642
Tammy D Fisher	Christopher H & Kelly W Dahlberg	Barbara L Orr
4807 WELCHSHIRE AVE	4815 WELCHSHIRE AVE	4823 WELCHSHIRE AVE
MEMPHIS TN 38117 5642	MEMPHIS TN 38117 5642	MEMPHIS TN 38117 5642
Sally B O'guin & Jacquelyn B Gardener & Stephen L Belote 4829 WELCHSHIRE AVE MEMPHIS TN 38117 5642	Emily A Gray 1467 TUSCANY WAY GERMANTOWN TN 38138 1823	Timothy & Hillary Talley 1045 WOODVIEW DR MEMPHIS TN 38117 5648
Resident	Laura C Comes	Forrest C & Ann A Mccord
4837 Welchshire Ave	1055 WOODVIEW DR	1063 WOODVIEW DR
Memphis TN 38117	MEMPHIS TN 38117 5648	MEMPHIS TN 38117 5648
Andrew Richards	Randy L & Maryelaine C Angel	William W Primeaux
1071 WOODVIEW DR	1087 WOODVIEW DR	P O BOX 771295
MEMPHIS TN 38117 5648	MEMPHIS TN 38117 5648	MEMPHIS TN 38177 1295
Resident	Mark W Parrish	Deborah Edwards
1093 Woodview Dr.	1101 WOODVIEW DR	4839 ESSEXSHIRE AVE
MEMPHIS TN 38117	MEMPHIS TN 38117 5648	MEMPHIS TN 38117 5626
James C Goodson	Lee H Sim	Alissa G Abercrombie
4849 ESSEXSHIRE AVE	4855 ESSEXSHIRE AVE	4863 ESSEXSHIRE AVE
MEMPHIS TN 38117 5626	MEMPHIS TN 38117 5626	MEMPHIS TN 38117 5626
Phillip J & Nicole S O'Malley	Ann P Cameron	James A & Pamela White-Stevens
4869 ESSEXSHIRE AVE	1106 WOODVIEW DR	1096 WOODVIEW DR
MEMPHIS TN 38117 5626	MEMPHIS TN 38117 5649	MEMPHIS TN 38117
John T & Elizabeth H Kutten 1088 WOODVIEW DR	Bennan & Lydia Wilbanks 1080 WOODVIEW DR	Kenneth A & Wanda B Griffin 1072 WOODVIEW DR

MEMPHIS TN 38117 5649

MEMPHIS TN 38117 5649

MEMPHIS TN 38117 5649

990 Faxon Page 8 of 8 Dave M & Jennifer R Bernal 1064 WOODVIEW DR MEMPHIS TN 38117 5649 Susan L Davis 1056 WOODVIEW DR MEMPHIS TN 38117 5649

Steven D & Danetta M Townsdin 1050 WOODVIEW DR MEMPHIS TN 38117 5649 Carolyn E Welling 1042 WOODVIEW DR MEMPHIS TN 38117 5649 Debra P Clayton 4867 WELCHSHIRE AVE MEMPHIS TN 38117 5644

J D C Properties LLC 55 RALPOP LN E ROSSVILLE TN 38066 2504

Resident 1041 Ivy Rd MEMPHIS TN 38117 Hermes & Katrina L Rosa 1049 IVY RD MEMPHIS TN 38117 5638

James E Hurst 1057 IVY RD MEMPHIS TN 38117 5638 William Perrine & Megan Palik 1065 IVY RD MEMPHIS TN 38117 5638 Jungle Tiger Enterprises LLC 441 PARKWAY DR NE ATLANTA GA 30308 2609

Resident 1073 Ivy Rd Memphis TN 38117 Osby B & Martha M Riley 1081 IVY RD MEMPHIS TN 38117 5638 Nash C Lanigan 1089 IVY RD MEMPHIS TN 38117 5638

Christopher M & Sarah P Williams 1097 IVY RD MEMPHIS TN 38117 5638 William A Jones IV & Bailey E Petrey 1107 IVY RD MEMPHIS TN 38117 5638

Nora L West 1098 IVY RD MEMPHIS TN 38117 5653

Michael Dutoit & Jamie Walker 4890 ESSEXSHIRE AVE MEMPHIS TN 38117 5629 Eric & Brittany Henry 4885 ESSEXSHIRE AVE MEMPHIS TN 38117 5628 Langston LLC 4888 DEE RD MEMPHIS TN 38117 6232


Shirley Lipman 4887 DEE RD MEMPHIS TN 38117



Tom Leatherwood

Shelby County Register

As evidenced by the instrument number shown below, this document has been recorded as a permanent record in the archives of the Office of the Shelby County Register.



THIS INSTRUMENT PREPARED BY AND RETURN TO: H. LEE SHAW, P.C. 6075 POPLAR AVENUE, SUITE 420 MEMPHIS, TN 38119

QUIT CLAIM DEED

KNOW ALL MEN BY THESE PRESENTS, that LYLE B. HENDRIX, JAMES W. HUBBARD, JR., C. E. MANNING, AND R. GORDON LAWRENCE II, AS TRUSTEES OF THE CHURCH OF CHRIST OF WHITE STATION (MEMPHIS, TENNESSEE), for and in consideration of the sum of One Dollar (\$1.00) cash in hand paid, the receipt of which is hereby acknowledged, does hereby convey and quit claim unto CHURCH OF CHRIST AT WHITE STATION, INC., a Tennessee nonprofit corporation, all their right, title and interest in and to the following described real estate located in Shelby County, Tennessee, to-wit:

SEE EXHIBIT "A" ATTACHED HERETO AND MADE A PART HEREOF BY THIS REFERENCE.

Being all or part of the same property conveyed to Party of the First Part by Warranty Deed of record in Book 3395, Page 628, in said Register's Office. IN TESTIMONY WHEREOF, the undersigned have hereunto executed this instrument this day of October, 2008.

MILLED Daphne a Bundett Legan

STATE OF TENNESSEE COUNTY OF SHELBY

Personally appeared before me, a Notary Public for said County and State, Lyle B. Hendrix, the within named bargainor, with whom I am personally acquainted (or proved to me on the basis of satisfactory evidence), and who acknowledged that he executed the within instrument for the purposes therein contained.

WITNESS my hand, at office, this No day of Oct Bul

Commission Expires:

MY COMMISSION EXPIRES: MAY 31, 2010

STATE OF TENNESSEE COUNTY OF SHELBY

OF TENNESSEE
'Y OF SHELBY

Personally appeared before me, a Notary Public for said County and State, James W. Hubbard, Jr., the within named bargainor, with whom I am personally acquainted (or proved to me on the basis of satisfactory evidence), and who acknowledged that he executed the within instrument for the purposes therein contained.

WITNESS my hand, at office, this 2 day of Oct., 2008.

Commission Expires: MY COMMISSION EXPIRES:

STATE OF TENNESSEE COUNTY OF SHELBY

Personally appeared before me, a Notary Public for said County, and State, C. E. Manning, the within named bargainor, with am personally acquainted (or proved to me on the basis of satisfactory evidence), and who acknowledged that he executed the whom I am personally acquainted (or proved to me on the basis of satisfactory evidence), and who acknowledged that he executed the within instrument for the purposes therein contained.

WITNESS my hand, at office, this 2 day of let , 2008.

My Commission Expires:

MY COMMISSION EXPIRES: MAY 31, 2010

BURDININ Notary Public

STATE OF BURDITA TENNESSEE

e 7 STATE OF TENNESSEE COUNTY OF SHELBY

Personally appeared before me, a Notary Public for said County and State, R. Gordon Lawrence II, the within named bargainor, with whom I am personally acquainted (or proved to me on the basis of satisfactory evidence), and who acknowledged that he executed the within instrument for the purposes therein contained.

WITNESS my hand, at office, this 2 day of 0tt, 2008.

My Commission Expires:

MY COMMISSION EXPIRES:

MAY 31, 2010 ___

YELBY CON

Daphne a Burdit Logn Notary Public

I, or we, hereby swear or affirm that to the best of affiant's knowledge, information, and belief, the actual consideration for this transfer X Belinda M. Lynn Affiant is \$1.00.

FILLING HELBY COMMUNICATION

Subscribed and sworn to before me this 2 day of War Rotal 2008. MY COMMISSION EXPIRES:

Tax Parcel ID No. 065029 00039 Property Known As: 1106 Colonial Road Memphis, TN 38117 Mail Tax Notices to: Church of Christ At White Station, Inc. 1106 Colonial Road Memphis, TN 38117 Name & Address of Property Owner: Church of Christ At White Station, Inc. 1106 Colonial Road Memphis, TN 38117

Church.of.Christ.White.Station.QC2

EXHIBIT "A" TO QUIT CLAIM DEED BY AND BETWEEN

LYLE B. HENDRIX, JAMES W. HUBBARD, JR., C. E. MANNING, AND R. GORDON LAWRENCE II, AS TRUSTEES OF THE CHURCH OF CHRIST OF WHITE STATION (MEMPHIS, TENNESSEE)

AND

CHURCH OF CHRIST AT WHITE STATION, INC.

EXHIBIT A

Legal Description

Description of part of the Board of Trustees of Church of Christ of White Station property recorded in Book 3395, Page 628 in Memphis, Shelby County, Tennessee:

Beginning at a set 1/2" rebar with plastic cap in the east line of Colonial Road (80' R.O.W.), said point being the southwest corner of Jack Erb's, Colonial Woodland Village Subdivision recorded in Plat Book 22, Page 24; thence south 83 degrees 32 minutes 36 seconds east along the south line of said Subdivision recorded in Plat Book 22, Page 24, 709.92 feet to a found iron pin at the southeast corner of said Subdivision recorded in Plat Book 22, Page 24, said point being in the east line of said property recorded in Book 3395, Page 628 and in a west line of Galloway Estate Subdivision recorded in Plat Book 19, Page 49, thence south 06 degrees 17 minutes 45 seconds west along the east line of said property recorded in Book 3395, Page 628, a west line of said Subdivision recorded in Plat Book 19, Page 49 and along the west terminus of Essexshire Avenue (50' R.O.W.), 711.21 feet to a found pinched top pipe at the southeast corner of said property recorded in Book 3395, Page 628, a southwest corner of said Subdivision recorded in Plat Book 19, Page 49 and in the north line of Mayfair Park Subdivision recorded in Plat Book 18, Page 49; thence north 83 degrees 40 minutes 44 seconds west along the south line of said property recorded in Book 3395, Page 628 and the north line of said Subdivision recorded in Book 18, Page 49, 709.78 feet to a set 1/2" rebar with plastic cap in the east line of said Colonial Road; thence north 06 degrees 17 minutes 05 seconds east along the east line of said Colonial Road, 712.89 feet to the POINT OF BEGINNING and containing 505,452 square feet or 11.604 acres of land.

FOR JU CEM PART

NOTICE OF PUBLIC HEARING ON PROPOSED AMENDMENT TO THE ZONING MAP OF THE CITY OF MEMPHIS

Notice is hereby given that a Public Hearing will be held by the City Council of the City of Memphis in the Council Chambers, First Floor, City Hall, 125 North Main Street, Memphis, Tennessee 38103 on Tuesday, <u>December 5</u>, 2023, at 3:30 P.M., in the matter of amending the Zoning Map of the City of Memphis, being Chapter 28, Article IV of the Code of Ordinances, City of Memphis, Tennessee, as amended, as follows:

CASE NUMBER: Z 23-09

LOCATION: 1106 Colonial Road

COUNCIL DISTRICTS: District 5 and Super District 9 – Positions 1, 2, and 3

OWNER/APPLICANT: Church of Christ at White Stations, Inc.

REPRESENTATIVE: David G. Bray / The Bray Firm

REQUEST: Rezoning of +/-11.604 acres from Residential Single Family – 10 (R-10) to Residential

Single Family -8 (R-8)

RECOMMENDATIONS:

Memphis and Shelby County Division of Planning and Development: Approval

Memphis and Shelby County Land Use Control Board: Approval

THIS THE _______, ______

NOW, THEREFORE, you will take notice that on Tuesday, <u>December 5, 2023</u>, at 3:30 P.M. the City Council of the City of Memphis, Tennessee will be in session at the City Hall, Council Chambers, 125 North Main Street, Memphis, Tennessee 38103 to hear remonstrance's or protests against the making of such changes; such remonstrance's or protests must be by personal appearances, or by attorneys, or by petition, and then and there you will be present if you wish to remonstrate or protest against the same.

This case will also be heard at the Planning and Zoning Committee on the same day with the specific time to be determined prior to the meeting date and posted on the City of Memphis' website.

	<u>MARTAVIUS JONES</u> CHAIRMAN OF COUNCIL
ATTEST:	
JOEL PHILHOURS	
CITY COMPTROLLER	
TO RE PURI ISHED:	