CITY OF MEMPHIS COUNCIL AGENDA CHECK OFF SHEET

Planning & Development ONE ORIGINAL DIVISION ONLY STAPLED Planning & Zoning COMMITTEE: 08/20/2024 **TO DOCUMENTS** DATE 09/10/2024 **PUBLIC SESSION:** DATE ITEM (CHECK ONE) **ORDINANCE** REQUEST FOR PUBLIC HEARING X RESOLUTION Resolution pursuant to Chapter 9.6 of the Memphis and Shelby County Unified Development Code approving ITEM DESCRIPTION: a special use permit at the subject property located 5050 Summer Avenue, known as case number SUP 2024 -012 SUP 2024 - 012 **CASE NUMBER:** 5050 Summer Avenue LOCATION: District 2 and Super District 9 - Positions 1, 2, and 3 **COUNCIL DISTRICTS:** Cesar Flores, Flores Auto Sales and Repair, LLC OWNER/APPLICANT: REPRESENTATIVE: Ray West, Ray West Designs Special Use Permit to allow used vehicle sales REQUEST: +/- 42, 253 Square Feet AREA: The Division of Planning and Development recommended rejection **RECOMMENDATION:** The Land Use Control Board recommended rejection RECOMMENDED COUNCIL ACTION: Public Hearing Not Required Hearing - September 10, 2024 PRIOR ACTION ON ITEM: APPROVAL - (1) APPROVED (2) DENIED (1)DATE 08/08/2024 ORGANIZATION - (1) BOARD / COMMISSION (1) Land Use Control Board (2) GOV'T. ENTITY (3) COUNCIL COMMITTEE FUNDING: REQUIRES CITY EXPENDITURE - (1) YES (2) NO AMOUNT OF EXPENDITURE REVENUE TO BE RECEIVED SOURCE AND AMOUNT OF FUNDS **OPERATING BUDGET** CIP PROJECT # FEDERAL/STATE/OTHER **POSITION** ADMINISTRATIVE APPROVAL: PLANNER I DEPUTY ADMINISTRATOR ADMINISTRATOR DIRECTOR (JOINT APPROVAL) COMPTROLLER FINANCE DIRECTOR CITY ATTORNEY

CHIEF ADMINISTRATIVE OFFICER

COMMITTEE CHAIRMAN



Memphis City Council Summary Sheet

SUP 2024 - 012

RESOLUTION PURSUANT TO CHAPTER 9.6 OF THE MEMPHIS AND SHELBY COUNTY UNIFIED DEVELOPMENT CODE APPROVING A SPECIAL USE PERMIT AT THE SUBJECT PROPERTY LOCATED AT 5050 SUMMER AVENUE, KNOWN AS CASE NUMBER SUP 2024 – 012

- This item is a resolution with conditions for a special use permit to allow used vehicle sales; and
- The item may require future public improvement contracts.

LAND USE CONTROL BOARD RECOMMENDATION

At its regular meeting on *Thursday, August 8, 2024*, the Memphis and Shelby County Land Use Control Board held a public hearing on the following application:

CASE NUMBER: SUP 2024 – 012

LOCATION: 5050 Summer Avenue

COUNCIL DISTRICT(S): District 2 and Super District 9 – Positions 1, 2, and 3

OWNER/APPLICANT: Cesar Flores, Flores Auto Sales and Repair, LLC

REPRESENTATIVE: Ray West, Ray West Designs

REQUEST: Special use permit to allow vehicle sales (used)

EXISTING ZONING: Commercial Mixed Use – 3 (CMU-3)

AREA: +/- 42, 253 Square Feet

The following spoke in support of the application: Ray West

The following spoke in opposition the application: None

The Land Use Control Board reviewed the application and the staff report. A motion was made and seconded to recommend approval.

The motion passes by a vote of 9 - 0 on the regular agenda.

Respectfully,

Alexis Longstreet

Planner I

Land Use and Development Services
Division of Planning and Development

Cc: Committee Members

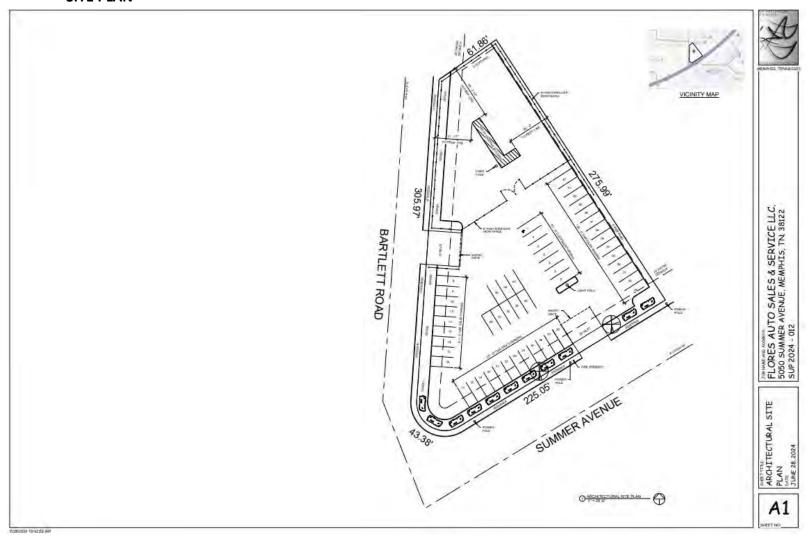
Alexis Longstreet

File

SUP 2024 – 012 CONDITIONS

- 1. The applicant shall provide landscaping to the site, in addition to what is identified by the UDC, and all landscaping shall be in compliance with the UDC Section 4.6.9.
- 2. In compliance with Paragraph 2.6.3P(1), Class III landscaping buffers shall be implemented along the rear and side property lines along Bartlett Road.
- 3. The applicant shall identify the dimensions of all signage to the site and signage shall be in compliance with the CMU-3 Zoning District; however, detached signs shall be designed as monument signs only.
- 4. The applicant shall maintain the existing six (6) foot-height wrought iron fence at the perimeter of the site.
- 5. A building permit shall be filed and issued for the proposed +/- 480 square foot office space.
- 6. In compliance with Paragraph 2.6.3P(3), functioning restrooms, in accordance with Building Code, shall be provided.
- 7. The proposed office space shall be place on a foundation of solid material.
- 8. Vehicles shall not be parked or stored in planting areas and storage of any material or item shall be prohibited in any outdoor parking stall.
- 9. Any road testing shall be restricted to nonresidential areas.
- 10. The repair and/or servicing of vehicles are prohibited onsite.
- 11. Outdoor speaker systems are a prohibited use for this property.
- 12. In compliance with Paragraph 2.6.3P(3)(e), all outdoor lighting shall be directed downward and not glare into residential properties and shall be in compliance with the UDC Chapter 4.7.
- 13. A "0" foot-candle rating shall be provided where the site is adjacent to single-family zoning.
- 14. The applicant shall submit a final plan for the site and building elevations, to include building material to DPD prior to case being heard at the Memphis City Council.

SITE PLAN



RESOLUTION PURSUANT TO CHAPTER 9.6 OF THE MEMPHIS AND SHELBY COUNTY UNIFIED DEVELOPMENT CODE APPROVING A SPECIAL USE PERMIT AT THE SUBJECT PROPERTY LOCATED AT 5050 SUMMER AVENUE, KNOWN AS CASE NUMBER SUP 2024 – 012

WHEREAS, Chapter 9.6 of the Memphis and Shelby County Unified Development Code, being a section of the Joint Ordinance Resolution No. 5367, dated August 10, 2010, authorizes the Council of the City of Memphis to grant a special use permit for certain stated purposes in the various zoning districts; and

WHEREAS, Cesar Flores, Flores Auto Sales and Repair, LLC filed an application with the Memphis and Shelby County Division of Planning and Development to allow used vehicle sales; and

WHEREAS, the Division of Planning and Development has received and reviewed the application in accordance with procedures, objectives, and standards for special use permits as set forth in Chapter 9.6 with regard to the proposed development's impacts upon surrounding properties, availability of public facilities, both external and internal circulation, land use compatibility, and that the design and amenities are consistent with the public interest; and has submitted its findings and recommendation concerning the above considerations to the Land Use Control Board; and

WHEREAS, a public hearing in relation thereto was held before the Memphis and Shelby County Land Use Control Board on August 8, 2024, and said Board has submitted its findings and recommendation concerning the above considerations to the Council of the City of Memphis; and

WHEREAS, the Council of the City of Memphis has reviewed the aforementioned application pursuant to Tennessee Code Annotated Section 13-4-202(B)(2)(B)(iii) and has determined that said development is consistent with the Memphis 3.0 General Plan; and

WHEREAS, the Council of the City of Memphis has reviewed the recommendation of the Land Use Control Board and the report and recommendation of the Division of Planning and Development and has determined that said development meets the objectives, standards and criteria for a special use permit, and said development is consistent with the public interests.

NOW, THEREFORE, BE IT RESOLVED, BY THE COUNCIL OF THE CITY OF MEMPHIS, that, pursuant to Chapter 9.6 of the Memphis and Shelby County Unified Development Code, a special use permit is hereby granted for the request use in accordance with the attached conditions.

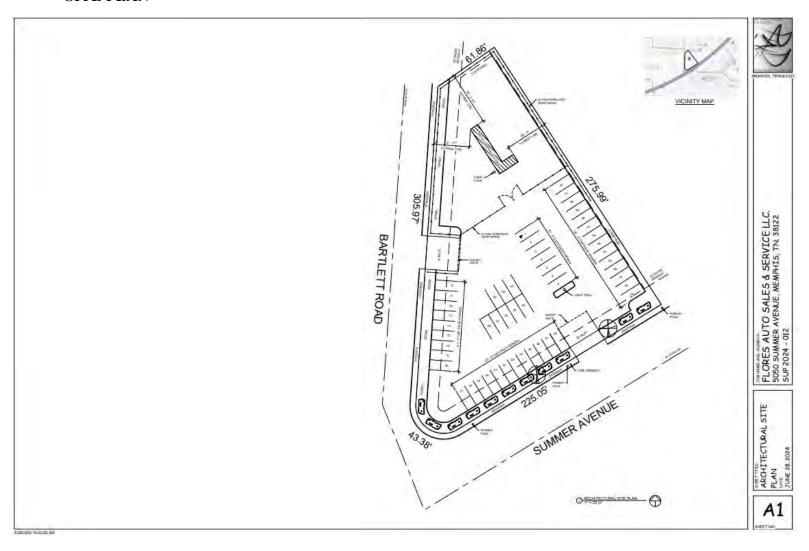
BE IT FURTHER RESOLVED, that this permit merely authorizes the filing of applications to acquire a Certificate of Use and Occupancy, or a Building Permit, and other required permits and approvals, provided that no such Certificate of Use and Occupancy shall be granted until all conditions imposed by the Council of the City of Memphis have been met.

BE IT FURTHER RESOLVED, that this Resolution take effect from and after the date it shall have been passed by this Council of the City of Memphis, and become effective as otherwise provided by law, and thereafter shall be treated as in full force and effect by virtue of passage thereof by the Council of the City of Memphis, the public welfare requiring same.

CONDITIONS

- 1. The applicant shall provide landscaping to the site, in addition to what is identified by the UDC, and all landscaping shall be in compliance with the UDC Section 4.6.9.
- 2. In compliance with Paragraph 2.6.3P(1), Class III landscaping buffers shall be implemented along the rear and side property lines along Bartlett Road.
- 3. The applicant shall identify the dimensions of all signage to the site and signage shall be in compliance with the CMU-3 Zoning District; however, detached signs shall be designed as monument signs only.
- 4. The applicant shall maintain the existing six (6) foot-height wrought iron fence at the perimeter of the site.
- 5. A building permit shall be filed and issued for the proposed +/- 480 square foot office space.
- 6. In compliance with Paragraph 2.6.3P(3), functioning restrooms, in accordance with Building Code, shall be provided.
- 7. The proposed office space shall be place on a foundation of solid material.
- 8. Vehicles shall not be parked or stored in planting areas and storage of any material or item shall be prohibited in any outdoor parking stall.
- 9. Any road testing shall be restricted to nonresidential areas.
- 10. The repair and/or servicing of vehicles are prohibited onsite.
- 11. Outdoor speaker systems are a prohibited use for this property.
- 12. In compliance with Paragraph 2.6.3P(3)(e), all outdoor lighting shall be directed downward and not glare into residential properties and shall be in compliance with the UDC Chapter 4.7.
- 13. A "0" foot-candle rating shall be provided where the site is adjacent to single-family zoning.
- 14. The applicant shall submit a final plan for the site and building elevations, to include building material to DPD prior to case being heard at the Memphis City Council.

SITE PLAN



ATTEST:

CC: Division of Planning and Development
- Land Use and Development Services
- Office of Construction Enforcement

dpd STAFF REPORT

AGENDA ITEM: 14 L.U.C.B. MEETING: August 8, 2024

CASE NUMBER: SUP 2024-012

LOCATION: 5050 Summer Avenue

COUNCIL DISTRICT: District 2 and Super District 9 – Positions 1, 2, and 3

OWNER/APPLICANT: Cesar Flores, Flores Auto Sales and Repair, LLC

REPRESENTATIVE: Ray West, Ray West Designs

REQUEST: Special use permit to allow vehicle sales (used)

EXISTING ZONING: Commercial Mixed Use – 3 (CMU-3)

CONCLUSIONS

- 1. The subject property is currently vacant.
- 2. A Special Use Permit (SUP 2015 208) was previously approved at Land Use Control Board with conditions 'to allow used auto sales within the CMU-3 zoning'.
- 3. SUP 2015 208 was approved by City Council July 07, 2015.
- 4. The project will have a substantial or undue adverse effect upon adjacent property, the character of the neighborhood, traffic conditions, parking, utility facilities and other matters affecting the public health, safety, and general welfare.

CONSISTENCY WITH MEMPHIS 3.0

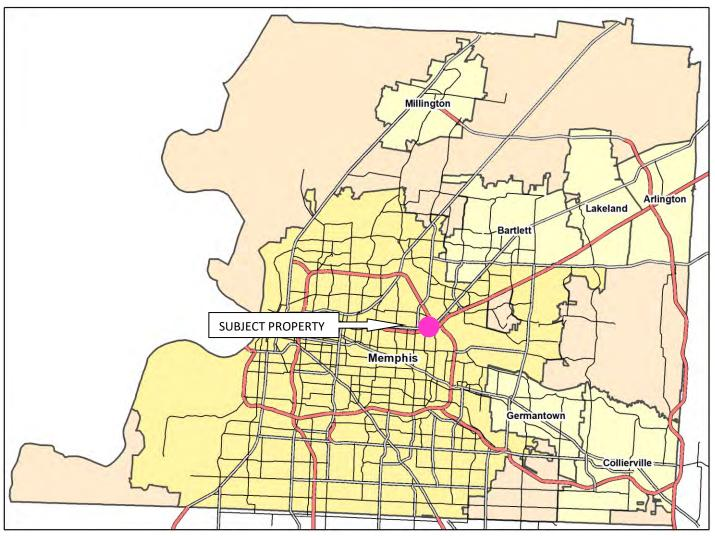
This proposal is inconsistent with the Memphis 3.0 General Plan per the land use decision criteria. See further analysis on pages 18 - 20 of this report.

RECOMMENDATION:

Rejection

Staff Writer: Alexis Longstreet E-mail: Alexis.longstreet@memphistn.gov

LOCATION MAP



Subject property located within the pink circle

PUBLIC NOTICE VICINITY MAP



Subject property highlighted in yellow

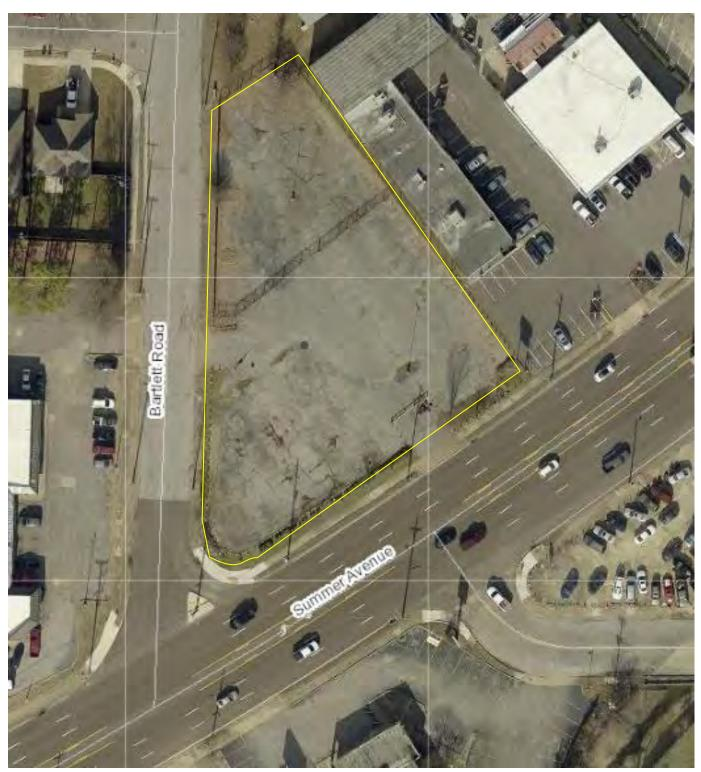
PUBLIC NOTICE DETAILS

In accordance with Sub-Section 9.3.4A of the Unified Development Code, a notice of public hearing is required to be mailed and signage posted. A total of 57 notices were mailed on July 11, 2024, see pages 21 - 22 of this report for a copy of said notice. Additionally, one sign was posted at the subject property, see page 23 of this report for a copy of the sign affidavit.

NEIGHBORHOOD MEETING

The meeting was held at 12: 00 PM on Thursday, July 11, 2024, at La Guadalupana, 4818 Summer Avenue.

AERIAL



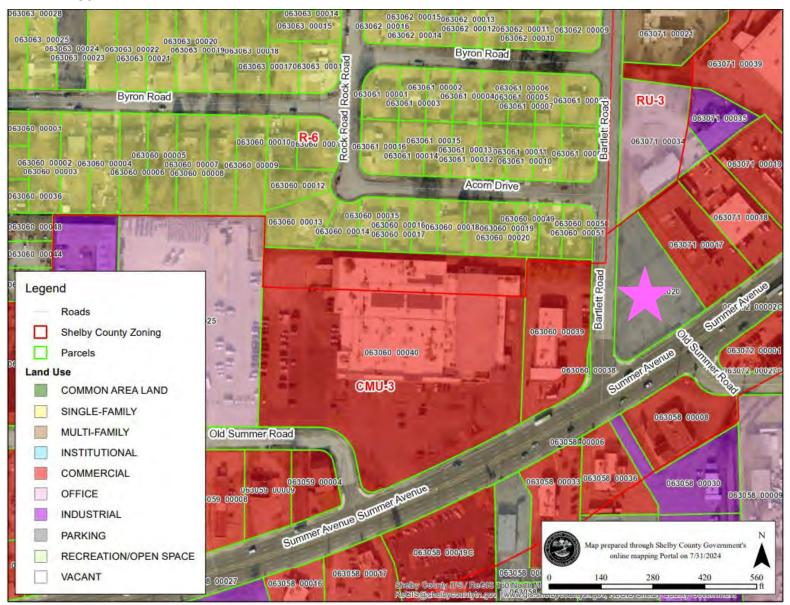
Subject property outlined in yellow

ZONING MAP



Subject property highlighted in yellow

LAND USE MAP



Subject property indicated by a pink star

SITE PHOTOS




View of subject property from Summer Avenue.



View of subject property from Summer Avenue looking South.

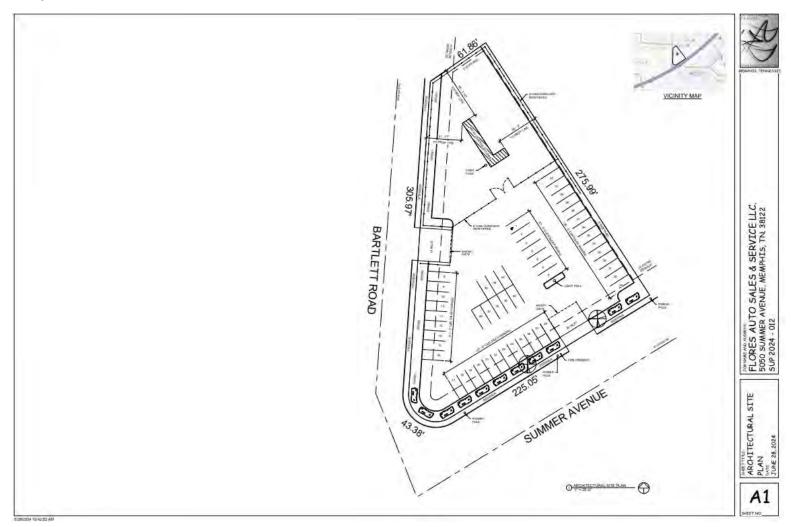


View of subject property from Bartlett Road.

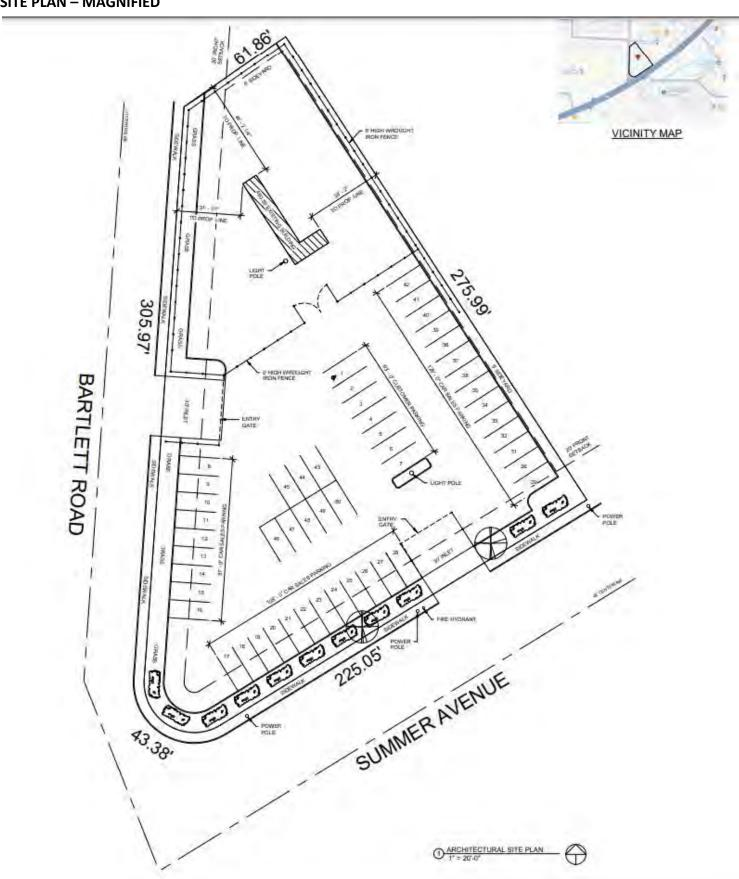


View of subject property from corner of Bartlett Road.

SITE PLAN



SITE PLAN – MAGNIFIED



EXISTING BUILDING ON PROPERTY TO REMAIN



CASE REVIEW

Request

The request is a special use permit to allow vehicle sales (used).

Approval Criteria

Staff disagrees the approval criteria in regard special use permits as set out in Section 9.6.9 of the Unified Development Code are met.

9.6.9 Approval Criteria

No special use permit or planned development shall be approved unless the following findings are made concerning the application:

- 9.6.9A The project will not have a substantial or undue adverse effect upon adjacent property, the character of the neighborhood, traffic conditions, parking, utility facilities and other matters affecting the public health, safety, and general welfare.
- 9.6.9B The project will be constructed, arranged and operated so as to be compatible with the immediate vicinity and not interfere with the development and use of adjacent property in accordance with the applicable district regulations.
- 9.6.9C The project will be served adequately by essential public facilities and services such as streets, parking, drainage, refuse disposal, fire protection and emergency services, water and sewers; or that the applicant will provide adequately for such services.
- 9.6.9D The project will not result in the destruction, loss or damage of any feature determined by the governing bodies to be of significant natural, scenic or historic importance.
- 9.6.9E The project complies with all additional standards imposed on it by any particular provisions authorizing such use.
- 9.6.9F The request will not adversely affect any plans to be considered (see Chapter 1.9), or violate the character of existing standards for development of the adjacent properties.
- 9.6.9G The governing bodies may impose conditions to minimize adverse effects on the neighborhood or on public facilities, and to ensure compatibility of the proposed development with surrounding properties, uses, and the purpose and intent of this development code.
- 9.6.9H Any decision to deny a special use permit request to place, construct, or modify personal wireless service facilities shall be in writing and supported by substantial evidence contained in a written record, per the Telecommunications Act of 1996, 47 USC 332(c)(7)(B)(iii). The review body may not take into account any environmental or health concerns.

Staff Report SUP 2024-012 August 8, 2024 Page 14

Site Details

Address:

5050 Summer Avenue

Parcel ID:

063071 00020

Area:

+/-42, 253 square feet

Description:

The subject property is zoned Commercial Mixed Use – 3 (CMU-3). The lot has two street frontages: one along Bartlett Road and the other along Summer Avenue. There is currently a 6-foot wrought iron fence along majority of Bartlett Road frontage starting at the beginning of the Bartlett Road curb cut that is set to remain. There is a +/- 480 square foot trailer pod type structure on the property that is intended for office space on the property, see page 12 for reference.

Site Plan Review

- The applicant is proposing to utilize a +/- 480 square foot building for office space that will be located +/- 48 feet from the rear property line and +/- 31 feet from side property line along Bartlett Road.
- The office space will be located within the boundaries of the existing wrought iron fence.
- There are no designated parking spaces shown to be located within the boundaries of the wrought iron fence
- There are seven (7) designated parking spaces for customers and forty-three (43) parking spaces designated for car sales.
- Landscaping stops at the corner of Bartlett Road and needs to be implemented along Bartlett Road.
- There is proposed landscaping along the Summer Avenue frontage that shall be extended along the Bartlett Road frontage.
- The applicant is proposing to utilize the existing curb cuts having two points of access, a +/- 30-foot inlet along Summer Avenue and Bartlett Road.

Analysis

The subject property is located within the CMU-3 zoning district and abuts a residential zoning district to the north. There are residential zoned properties adjacent located to the west across Bartlett Road. The land use designation is identified as parking. The subject property is surrounded by a mix of commercial, office and single-family land designations. The proposed use for this property was deemed inconsistent with Memphis 3.0 given that the intended use does not meet the Low Intensity Commercial future land use designation. Staff's recommendation is to remain in keeping with anticipated future land use of the property regarding intensity and density of the proposed use. Therefore, staff will be recommending rejection.

The granting of this special use permit will cause substantial detriment to the public good, it will substantially impair the intent and purpose of an adopted plan or the Unified Development Code (UDC), it will be injurious to the neighborhood and the general welfare, and it will not be in harmony with the purpose and intent of the UDC.

RECOMMENDATION

Staff recommends rejection; however, if approved, staff recommends the following conditions:

Conditions

- 1. The applicant shall provide landscaping to the site, in addition to what is identified by the UDC, and all landscaping shall be in compliance with the UDC Section 4.6.9.
- 2. In compliance with Paragraph 2.6.3P(1), Class III landscaping buffers shall be implemented along the rear and side property lines along Bartlett Road.
- 3. The applicant shall identify the dimensions of all signage to the site and signage shall be in compliance with the CMU-3 Zoning District; however, detached signs shall be designed as monument signs only.
- 4. The applicant shall maintain the existing six (6) foot-height wrought iron fence at the perimeter of the site.
- 5. A building permit shall be filed and issued for the proposed +/- 480 square foot office space.
- 6. In compliance with Paragraph 2.6.3P(3), functioning restrooms, in accordance with Building Code, shall be provided.
- 7. The proposed office space shall be place on a foundation of solid material.
- 8. Vehicles shall not be parked or stored in planting areas and storage of any material or item shall be prohibited in any outdoor parking stall.
- 9. Any road testing shall be restricted to nonresidential areas.
- 10. The repair and/or servicing of vehicles are prohibited onsite.
- 11. Outdoor speaker systems are a prohibited use for this property.
- 12. In compliance with Paragraph 2.6.3P(3)(e), all outdoor lighting shall be directed downward and not glare into residential properties and shall be in compliance with the UDC Chapter 4.7.
- 13. A "0" foot-candle rating shall be provided where the site is adjacent to single-family zoning.
- 14. The applicant shall submit a final plan for the site and building elevations, to include building material to DPD prior to case being heard at the Memphis City Council.

Staff Report SUP 2024-012 August 8, 2024 Page 16

DEPARTMENTAL COMMENTS

The following comments were provided by agencies to which this application was referred:

City Engineer:

1. Standard Public Improvement Contract or Right-Of-Way Permit as required in Section 5.5.5 of the Unified Development Code.

Sewers:

- 2. The availability of City sanitary sewer will not be determined until the developer has submitted proposed sewer discharge rates to the City's Sewer Design Dept then, a determination can be made as to available sewer capacity.
- 3. A sanitary sewer service connection plan is required to be submitted (via 901 portal) to the City Land Development Office for review and approval.
- 4. All required design plans and potential traffic control plan must be prepared in accordance with the City's Standard Requirements and must be stamped by a Professional Engineer registered in the State of Tennessee.
- 5. A Sewer Development fee may be required per the City of Memphis Sewer Use Ordinance.

Roads:

- 6. The Developer shall be responsible for the repair and/or replacement of all existing curb and gutter along the frontage of this site as necessary.
- 7. All existing sidewalks and curb openings along the frontage of this site shall be inspected for ADA compliance. The developer shall be responsible for any reconstruction or repair necessary to meet City standards.

Traffic Control Provisions:

- 8. The developer shall provide a traffic control plan to the city engineer that shows the phasing for each street frontage during demolition and construction of curb gutter and sidewalk. Upon completion of sidewalk and curb and gutter improvements, a minimum 5-foot-wide pedestrian pathway shall be provided throughout the remainder of the project. In the event that the existing right of way width does not allow for a 5-foot clear pedestrian path, an exception may be considered.
- 9. Any closure of the right of way shall be time limited to the active demolition and construction of sidewalks and curb and gutter. Continuous unwarranted closure of the right of way shall not be allowed for the duration of the project. The developer shall provide on the traffic control plan, the time needed per phase to complete that portion of the work. Time limits will begin on the day of closure and will be monitored by the Engineering construction inspectors on the job.
- 10. The developer's engineer shall submit a Trip Generation Report that documents the proposed land use, scope and anticipated traffic demand associated with the proposed development. A detailed Traffic Impact Study will be required when the accepted Trip Generation Report indicates that the number for projected trips meets or exceeds the criteria listed in Section 210-Traffic Impact Policy for Land Development of the City of Memphis Division of Engineering Design and

Policy Review Manual. Any required Traffic Impact Study will need to be formally approved by the City of Memphis, Traffic Engineering Department.

Curb Cuts/Access:

- 11. The City Engineer shall approve the design, number, and location of curb cuts.
- 12. Any existing nonconforming curb cuts shall be modified to meet current City Standards or closed with curb, gutter, and sidewalk.
- 13. Will require engineering ASPR.

General Notes:

- 14. Development is located within a sensitive drainage basin and detention is required.
- 15. No other utilities or services may occupy sanitary sewer easements in private drives and yards except for

Staff Report August 8, 2024 SUP 2024-012 Page 17

crossings.

16. All connections to the sewer shall be at manholes only.

17. All commons, open areas, lakes, drainage detention facilities, private streets, private sewers and private drainage systems shall be owned and maintained by a Property Owner's Association. A statement to this effect shall appear on the final plat.

18. Required landscaping shall not be placed on sewer or drainage easements

City Fire Division:

All design and construction shall comply with the 2021 edition of the International Fire Code (as locally amended) and referenced standards.

- · Fire apparatus access shall comply with section 503.
- · Where security gates are installed that affect required fire apparatus access roads, they shall comply with section 503.6 (as amended).
- · Fire protection water supplies (including fire hydrants) shall comply with section 507.
- · Where fire apparatus access roads or a water supply for fire protection are required to be installed, such protection shall be installed and made serviceable prior to and during the time of construction except when approved alternate methods of protection are provided.
- · IFC 510 In-building two-way emergency responder communication coverage shall be provided in all new and existing buildings. Buildings and structures that cannot support the required level of coverage shall be equipped with systems and components to enhance signals and achieve the required level of communication coverage.
- · A detailed plans review will be conducted by the Memphis Fire Prevention Bureau upon receipt of complete construction documents. Plans shall be submitted to the Shelby County Office of Code Enforcement.

City Real Estate: No comments received.

County Health Department: No comments received.

Shelby County Schools: No comments received.

Construction Code Enforcement: No comments received.

Memphis Light, Gas and Water: No comments received.

Office of Sustainability and Resilience: No comments received.

Office of Comprehensive Planning: See pages 18 – 20.

Comprehensive Planning Review of Memphis 3.0 Consistency

This summary is being produced in response to the following application to support the Land Use and Development Services department in their recommendation: <u>SUP 2024-012</u>: <u>Jackson.</u>

Site Address/Location: 5050 SUMMER AVE

Overlay District/Historic District/Flood Zone: Not in an Overlay District, Historic District, or Flood Zone

Future Land Use Designation: Low Intensity Commercial and Services (CSL)

Street Type: Parkway

The applicant is requesting a Special Use Permit to build a used car dealership on Summer Ave. The following information about the land use designation can be found on pages 76 - 122:



Red polygon indicates the application site on the Future Land Use Map.

2. Land Use Description/Intent

Low Intensity Commercial and Service (CSL) areas are typically not associated with anchors. These areas may include neighborhood supporting commercial uses such as retail sales and services, offices, restaurants, funeral services, small-scale recreation, social service institutions, and occasional upper-story residential. Graphic portrayal of CSL is to the right.



"CSL" Form & Location Characteristics

Commercial and services uses, 1-4 stories height.

"CSL" Zoning Notes

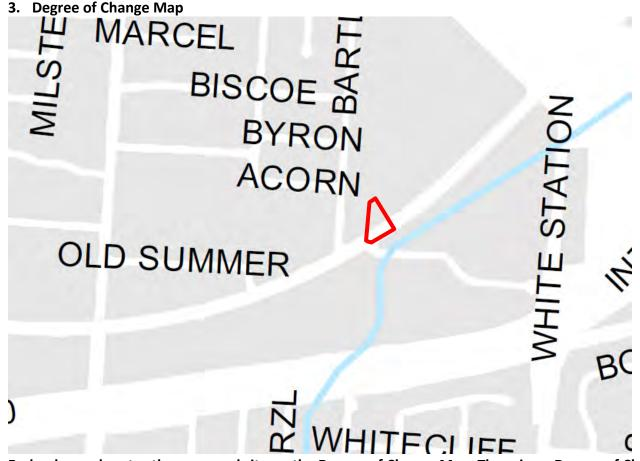
Generally compatible with the following zone districts: CMU-1 without frontage requirements, OG, SDBP in accordance with Form and characteristics listed above.

Existing, Adjacent Land Use and Zoning

Existing Land Use and Zoning: Vacant, CMU-1

Adjacent Land Use and Zoning: Single-family and Vacant Land; R-6 and R-8

Overall Compatibility: This requested use is not compatible with the land use description/intent, form & location characteristics, zoning notes, and existing, adjacent land use and zoning as a proposed used car dealership is too intense for low-intensity commercial and is incompatible with the neighboring residential.



Red polygon denotes the proposed site on the Degree of Change Map. There is no Degree of Change.

- 4. Degree of Change Description: N/A
- 5. Objectives/Actions Consistent with Goal 1, Complete, Cohesive, Communities: N/A
- 6. Pertinent Sections of Memphis 3.0 that Address Land Use Recommendations: N/A

Consistency Analysis Summary

The applicant is requesting a Special Use Permit to build a used car dealership on Summer Ave.

This requested use is not compatible with the land use description/intent, form & location characteristics, zoning notes, and existing, adjacent land use and zoning as a proposed used car dealership is too intense for low-intensity commercial and is incompatible with the neighboring residential.

Based on the information provided, the proposal is <u>NOT CONSISTENT</u> with the Memphis 3.0 Comprehensive Plan.

Summary Compiled by: Romana Haque Suravi, Comprehensive Planning.

MAILED PUBLIC NOTICE

57 featines Marted on 07/11/2024



City Hall - 125 N. Main Street, Suite 468 - Memphis, Tennessee 38103

NOTICE OF PUBLIC HEARING

You have received this notice because you own or reside on a property that is near the site of a land use application filed with the Division of Planning and Development. The **MEMPHIS & SHELBY COUNTY LAND USE CONTROL BOARD** will hold a Public Hearing on the following application, pursuant to Sub-Section 9.3.4A of the Memphis & Shelby County Unified Development Code:

CASE NUMBER: SUP 2024 - 012

LOCATION: 5050 Summer Avenue

(SEE SITE PLAN ON REVERSE SIDE)

APPLICANT: Cesar Flores

REQUEST: Special use permit to allow vehicle sales (used) in the Commercials Mixed Use - 3 (CMU-3) District.

THE LAND USE CONTROL BOARD PUBLIC MEETING WILL BE HELD:

DATE: Thursday, August 8, 2024

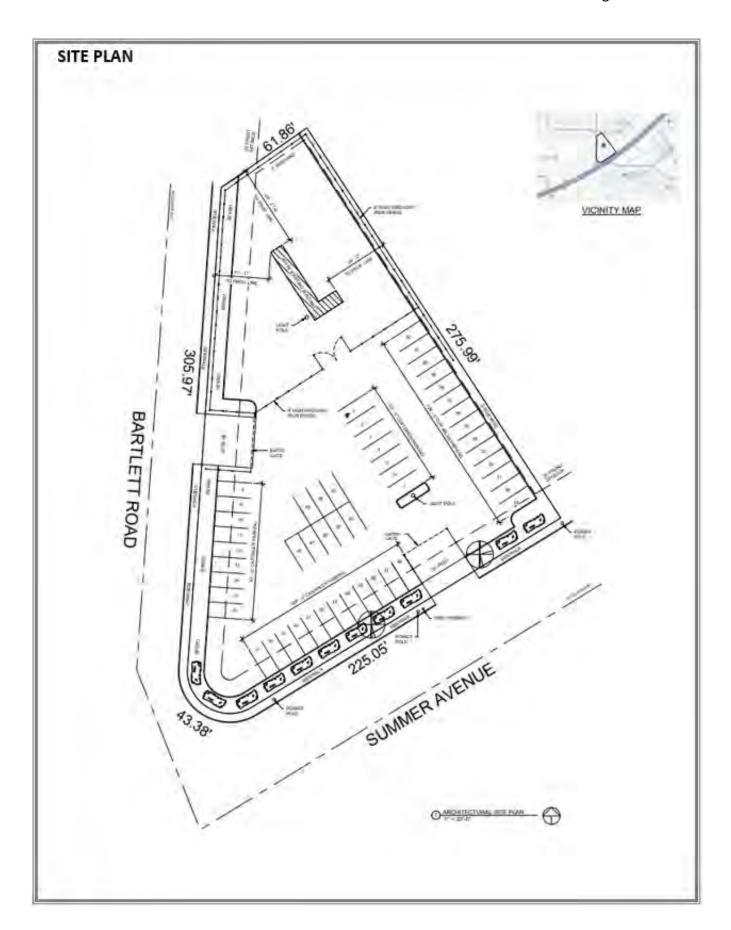
TIME: 9:00 AM

LOCATION: Council Chambers on the First Floor of City Hall, 125 N. Main Street

During the public hearing, the Board may recommend the approval or rejection of this item or hold the item for a public hearing at a subsequent Board meeting. For this case, the Board will make a recommendation to the legislative body; the legislative body will take final action at a later date.

Please note the Board may place this item on the <u>Consent Agenda</u>, which is considered at the beginning of the Board meeting. No individual public hearing will be held, nor will the Board debate items on the Consent Agenda unless a member of the audience, staff or Board requests that the item be removed from the Consent Agenda.

You are not required to attend this hearing, although you are welcome to do so if you wish to speak for or against this application. You may also contact Alexis Longstreet via e-mail at alexis.longstreet@memphistn.gov or call (901) 636-7120 to learn more about the proposal and/or to submit a letter of support or opposition no later than Wednesday, July 31, 2024 at 8 AM. Note, comments sent to anyone other than the staff planner will not be recognized or included in the staff report.



SIGN AFFIDAVIT

AFFIDAVIT

Shelby County State of Tennessee

I, Ray West, being duly sworn, depose and say that at 12:35 pm on the 15th day of June, 2024 I posted one Public Notice Sign pertaining to Case No. SUP 2024-012 to the fence in front of the property located at 5050 Summer Avenue, Memphis, Tn. 38122, providing notice of a Public Hearing before the JULY 17, 2024 Land Use Control Board for consideration of a proposed Land Use Action (Special Use Permit), a photograph of said sign being attached hereon and a copy of the sign purchase receipt is also attached with this affidavit.

Owner, Applicant or Representative

Date

Subscribed and sworn to before me this 28 day of June 2024

Notary Public

My Commission expires: February 7, 2027

APPLICATION



Record Summary for Special Use Permit

Record Detail Information

Record Type: Special Use Permit Record Status: Processing

Opened Date: February 29, 2024

Record Number: SUP 2024-012 Expiration Date:

Record Name: FLORES AUTO SALES &REPAIR LLC

Description of Work: USed car dealer

Parent Record Number:

Address:

5050 SUMMER AVE, MEMPHIS 38122

Owner Information

Primary Owner Name

Y KHMOUS RAFAT AND TALAAT KHMOUS

Owner Address Owner Phone

5050 SUMMER AVE, MEMPHIS, TN 38122

Parcel Information

063071 00020

Data Fields

PREAPPLICATION MEETING

Name of DPD Planner cesar flores

Date of Meeting

Pre-application Meeting Type

GENERAL PROJECT INFORMATION

Application Type New Special Use Permit (SUP)

Page 1 of 3 SUP 2024-012

GENERAL PROJECT INFORMATION

List any relevant former Docket / Case Number(s) related to previous applications on this site

Is this application in response to a citation, stop work order, or zoning letter

If yes, please provide a copy of the citation, stop work order, and/or zoning letter along with any other relevant information APPROVAL CRITERIA

A) The project will not have a substantial or undue adverse effect upon adjacent property, the character of the neighborhood, traffic conditions, parking, utility facilities and other matters affecting the public health, safety, and general welfare

B) The project will be constructed, arranged and operated so as to be compatible with the immediate vicinity and not interfere with the development and use of adjacent property in accordance with the applicable district regulations

 UDC Sub-Section 9.6.9C
 yes

 UDC Sub-Section 9.6.9D
 no

 UDC Sub-Section 9.6.9E
 yes

 UDC Sub-Section 9.6.9F
 no

GIS INFORMATION

Case Layer BOA1938-054-CO, SUP15-208, SUP2020-009

No

no

yes

Central Business Improvement District No
Class C
Downtown Fire District No
Historic District Land Use -

Municipality MEMPHIS

Overlay/Special Purpose District -

Zoning CMU-3 State Route -

Lot -

Subdivision SUMMER-WHITE STATION

Planned Development District Wellhead Protection Overlay District No

Page 2 of 3 SUP 2024-012

Fee Information							
Invoice #	Fee Item	Quantity	Fees	Status	Balance	Date Assessed	
1542029	Special Use Permit Fee - 5 acres or less (Base Fee)	1	500.00	INVOICED	0.00	02/29/2024	
1542029	Credit Card Use Fee (.026 x fee)	1	13.00	INVOICED	0.00	02/29/2024	
	-	Total For Investoral (FE42 00		Total Balancas 60.00			

Total Fee Invoiced: \$513.00 Total Balance: \$0.00

Payment Information

Payment Amount Method of Payment \$513.00 Credit Card

Page 3 of 3 SUP 2024-012

OWNER AFFIDAVIT



City Hall - 125 N. Main Street, Suite 468 - Memphis, Tennessee 38103 - (901) 636-6619

Property Owner's Affidavit

Memphis and Shelby County Unified Development Code Section 12.3.1

OWNER: Includes the holder of legal title as well as holders of any equitable interest, such as trust beneficiaries, contract purchasers, option holders, lessees under leases having an unexpired term of at least ten years, and the like. Whenever a statement of ownership is required by the Memphis and Shelby County Unified Development Code, full disclosure of all legal and equitable interest in the property is required. Memphis and Shelby County Unified Development Code Section 12.3.1.

Section 12.3.1.
read the definition of (Print Name) (Sign Name)
"Owner" as outlined in the Memphis and Shelby County Unified Development Code Section
12.3.1 and hereby state that (select applicable box):
I am the owner of record as shown on the current tax rolls of the county Assessor of Property; the mortgage holder of record as shown in the mortgage records of the county Register of Deeds; purchaser under a land contract; a mortgagee or vendee in possession or I have a freehold or lesser estate in the premises
I have charge, care or control of the premises as trustee, agent, executor, administrator, assignee, receiver, guardian or lessee (and have included documentation with this affidav
of the property located at 6050 Summer Aug.
and further identified by Assessor's Parcel Number 063071 000 20
for which an application is being made to the Division of Planning and Development.

LETTER OF INTENT

Flores Auto Sales & Service LLC. 5050 Summer Ave Memphis, Tn. 38122

02/27/2024

Dear all members of the board:

We are writing this letter with the intent to improve the commercial property and permission to gain a SUP for the location at 5050 Summer Ave Memphis TN. 38122 to be used as a Used car dealer. We will keep up the maintenance on the site. Also, we will have affordable vehicles for customers throughout the surrounding area.

Respectfully.

Flores Auto Sales & repair LLC

LETTERS RECEIVED

No letters received at the time of completion of this report.



Record Summary for Special Use Permit

Record Detail Information

Record Type: Special Use Permit Record Status: Processing

Opened Date: February 29, 2024

Record Number: SUP 2024-012 Expiration Date:

Record Name: FLORES AUTO SALES & REPAIR LLC

Description of Work: used car dealer

Parent Record Number:

Address:

5050 SUMMER AVE, MEMPHIS 38122

Owner Information

Primary Owner Name

Y KHMOUS RAFAT AND TALAAT KHMOUS

Owner Address Owner Phone

5050 SUMMER AVE, MEMPHIS, TN 38122

Parcel Information

063071 00020

Data Fields

PREAPPLICATION MEETING

Name of DPD Planner cesar flores

Date of Meeting

Pre-application Meeting Type -

GENERAL PROJECT INFORMATION

Application Type New Special Use Permit (SUP)

Page 1 of 3 SUP 2024-012

GENERAL PROJECT INFORMATION List any relevant former Docket / Case Number(s) related to previous applications on this site Is this application in response to a citation, stop No work order, or zoning letter If yes, please provide a copy of the citation, stop work order, and/or zoning letter along with any other relevant information APPROVAL CRITERIA A) The project will not have a substantial or no undue adverse effect upon adjacent property, the character of the neighborhood, traffic conditions, parking, utility facilities and other matters affecting the public health, safety, and general welfare B) The project will be constructed, arranged and yes operated so as to be compatible with the immediate vicinity and not interfere with the development and use of adjacent property in accordance with the applicable district regulations UDC Sub-Section 9.6.9C ves UDC Sub-Section 9.6.9D no UDC Sub-Section 9.6.9E ves UDC Sub-Section 9.6.9F no GIS INFORMATION Case Layer BOA1938-054-CO, SUP15-208, SUP2020-009 Central Business Improvement District No C Class Downtown Fire District No **Historic District** Land Use **MEMPHIS** Municipality Overlay/Special Purpose District CMU-3 Zoning

State Route

Lot

SUMMER-WHITE STATION Subdivision

Planned Development District Wellhead Protection Overlay District No

SUP 2024-012 Page 2 of 3

Fee Information						
Invoice #	Fee Item	Quantity	Fees	Status	Balance	Date Assessed
1542029	Special Use Permit Fee - 5 acres or less (Base Fee)	1	500.00	INVOICED	0.00	02/29/2024
1542029	Credit Card Use Fee (.026 x fee)	1	13.00	INVOICED	0.00	02/29/2024

Total Fee Invoiced: \$513.00 Total Balance: \$0.00

Payment Information

Payment Amount Method of Payment \$513.00 Credit Card

Page 3 of 3 SUP 2024-012

Flores Auto Sales & Service LLC.

5050 Summer Ave

Memphis, Tn. 38122

02/27/2024

Dear all members of the board:

We are writing this letter with the intent to improve the commercial property and permission to gain a SUP for the location at 5050 Summer Ave Memphis TN. 38122 to be used as a Used car dealer. We will keep up the maintenance on the site. Also, we will have affordable vehicles for customers throughout the surrounding area.

Respectfully,

Flores Auto Sales & repair LLC


<u>SITE PLAN</u>

5050 Summer Ave

Memphis, TN 38122

Parcel ID: 063-071- - -00020

Lot area: 0.98 Acres Paper Size: 11"x17"



VICINITY MAP




<u>SITE PLAN</u>

5050 Summer Ave

Memphis, TN 38122

Parcel ID: 063-071- - -00020

Lot area: 0.98 Acres Paper Size: 11"x17"



VICINITY MAP







ZV 2024-002

January 4, 2024

Jorge Flores maureenvaldez72@gmail.com

RE:

Certificate of Zoning

5050 Summer Avenue

Parcel ID No. 063071 00020

Dear Applicant,

The Tennessee Motor Vehicle Commission requires that in order to obtain a new or used motor vehicle dealer (new recreational vehicles, franchise motor vehicle or motorcycle dealer), used motor vehicle dealer, motor vehicle auction, dismantler or recycler's license or to change the address of an existing firm (relocation) that you must obtain "written approval from the local zoning/land-use authority indicating local zoning compliance for the firm's business address."

We have examined the City of Memphis and Shelby County zoning atlas (Panel #2045) and the Unified Development Code (zoning ordinance) and make the following findings:

. The current zoning classification for the subject property is:

Commercial Mixed-Use - 3 (CMU-3) District.

Is the subject property located within an Overlay District?

No, it is not within an Overlay District.

Information regarding variances, special permits/exceptions, ordinances or conditions.

There do not appear to be any special zoning dispensations that apply to the subject property.

 The current / proposed use of the subject property for "motor vehicle sales, leasing and rental except for tractor-trailer, heavy trucks and manufactured housing" is a:

Non-permitted use.

It appears there was a Special Use Permit applied for and obtained in 2015 (SUP 2015-208) for the sale of used motor vehicles. However, it does not appear this Special Use Permit was ever acted upon, and therefore has expired.

Therefore, the sale of motor vehicles requires a Special Use Permit at this location, subject to the approval of the Land Use Control Board and subsequently the Memphis City Council.

ZV 2024-002 January 4, 2024

In those instances where a Certificate of Occupancy is to be obtained (UDC Section 9.19.3) the property is subject to the following additional use standards in accordance with the provisions of UDC Sub-Section 2.6.3.P unless over-ridden by the approved Special Use Permit conditions:

P. Vehicle Sales, Service, and Repair

1. General Provisions

- a. A Class III buffer (see Section 4.6.5) shall be established along any side yard and rear yard of the property adjacent to a residential use, provided such barrier or screen shall not restrict clear sight at any intersection or driveway.
- b. The outdoor overnight storage of vehicles may be permitted in accordance with Chapter 4.8, Outdoor Storage and Display. Operable vehicles may be parked on-site during business hours. All vehicle parking shall be accomplished on the site, and in no case shall a parked vehicle encroach into the right-of-way.
- c. There shall be no dismantling of vehicles for salvage.
- d. The storage of impounded vehicles shall not be permitted.
- e. All outdoor lighting shall be directed downward to the extent possible and shall not glare onto residential property. Outdoor lighting must meet the requirements of Chapter 4.7, Outdoor Site Lighting.
- f. The maximum foot-candle for outdoor lighting shall be 60.
- g. No banners, flags, steamers, balloons or similar advertising devices, temporary or portable signs, reader board signs, roof-mounted signs or tents shall be permitted.
- When located within 300 feet of a residential district, no outside speaker system shall be permitted and automobile service doors shall be closed except for entry and exit of automobiles.

2. CBD, Designated Frontage

- a. The sales and leasing of motor vehicles shall be conducted within a fully-enclosed building. The outdoor display and storage of vehicles for sale or rental shall not be permitted.
- b. All repair or service operations shall be conducted entirely within a fully-enclosed building. The term fully-enclosed building shall not be construed to limit open bay doors during hours of operation. Service and repair activity may be conducted outside to the rear the building provided activity shall be fully screened from view from adjacent property and public right-of-way.
- c. A maximum of two service bay doors no more than 24 feet in width each shall be permitted. No more than one bay door shall be permitted on each side of the building.

3. Provisions Related Specifically to Vehicle Sales and Leasing

- Road testing of vehicles may be restricted to non-residential areas.
- New car display shall not be artificially elevated above the general topography of the site.
- c. If the automobile dealership ceases to operate, all attached and detached signs depicting the dealership shall be removed from the property.
- d. Any vehicle sales, rental or leasing facility located in the CMU-3 zoning established after February 10, 2015, or reactivated after one year of discontinuance, shall require the issuance of a Special Use Permit.
- e. A minimum of 288 square feet of office space shall be provided.
- f. Functioning restroom facilities, in accordance with the Building Code, shall be provided.

ZV 2024-002 January 4, 2024

g. For sites utilized for vehicle sales, there shall be room for 15 spaces for overnight service or repair storage, or on-going vehicle sales display and three dedicated spaces for customer parking. All spaces shall be clearly delineated.

h. Any vehicle sales facility that both requires the issuance of a Special Use Permit under this Code and is primarily or solely engaged in the sales of used vehicles shall require a major modification if the controlling interest of its ownership changes. During its review of the major modification request, the Land Use Control Board shall review whether the original conditions of approval, as well as the use standards contained in this Code, are being met. Furthermore, the Land Use Control Board may amend the conditions to ensure the approval criteria for special use permits contained in Section 9.6.9 of this Code are met. For the purpose of this section, the term "primarily or solely engaged in the sales of used vehicles" shall be defined as any car sales facility where the sales of used vehicles constitute 50% or more of its annual sales, measured by the most recent calendar year available.

The above information contained herein was researched on January 4, 2024. It is believed to be accurate and is based upon, or relates to, the information supplied by the requestor. No guarantees as to the accuracy of the data and information provided above are expressed or implied. This office is not responsible for any loss of profit, indirect, incidental, special, or consequential damages arising out of the use of the information provided above and assumes no liability for error and/or omission associated with this determination. All of the information contained herein was obtained from public records, which may be inspected during regular business hours.

Further information pertaining to the Unified Development Code may be obtained by visiting https://www.develop901.com/landuse-developmentservices or by contacting staff in the Land Use and Development Services Section of the Memphis and Shelby County Division of Planning and Development.

If you have questions regarding this matter, please feel free to contact me at (901) 636-6619 or via email at lucas.skinner@memphistn.gov.


Respectfully,

Lucas Skinner Planner III

Land Use & Development Services

Lucas Shin.

Zoning Atlas



COMMERCIAL LEASE AGREEMENT

JAN	THIS LEASE AGREEMENT (hereinafter referred to as the "A , 2024 , by and between KHMOUS I	
	address is 5050 SUMMER AVE MEMPHIS TN 38122	(hereinafter referred to as "Lessor")
and JO	RGE FLORES AND CESAR FLORES	(hereinafter referred to as "Lessee").
WIT	NESSETH:	
TN	WHEREAS, Lessor is the fee owner of certain real proper, such real property having a street address of 5050 S	ty being, lying and situate in SHELBY County, SUMMER AVE MEMPHIS TN 38122
	WHEREAS, Lessor is desirous of leasing the Premises to Lessee	e upon the terms and conditions as contained herein; and
	WHEREAS, Lessee is desirous of leasing the Premises from Les	sor on the terms and conditions as contained herein;
contain hereto l	NOW, THEREFORE , for and in consideration of the sum of ed herein and other good and valuable consideration, the receipt a hereby agree as follows:	TEN DOLLARS (\$10.00), the covenants and obligations and sufficiency of which is hereby acknowledged, the parties
1.	TERM . Lessor leases to Lessee and Lessee leases from Less appurtenances thereto, for a term of $\underline{1}$ year(s), such term be midnight on $\underline{1/01/2025}$	or the above described Premises together with any and all eginning on 1/01/2024, and ending at 12 o'clock
2.	(\$ 2000.00) payable on the <u>1ST</u> day of eac 2000.00 DOLLARS (\$ 2000	th month of the term, in equal installments of
	this Agreement, the second installment to be paid on <u>1ST JAN</u> Lessor at Lessor's address as set forth in the preamble to this Agreement.	All such payments shall be seed to
3.	USE OF PREMISES. The Premises shall be used and occuping JORGE FLORES AND CESAR FLORES	ed by Lessee
	USED CAR SALES AND SERVICE	

- CONDITION OF PREMISES. Lessee stipulates, represents and warrants that Lessee has examined the Premises, and that
 they are at the time of this Lease in good order, repair, and in a safe, clean and tenantable condition.
- 5. ASSIGNMENT AND SUB-LETTING. Lessee shall not assign this Agreement, or sub-let or grant any license to use the Premises or any part thereof without the prior written consent of Lessor. A consent by Lessor to one such assignment, sub-letting or license shall not be deemed to be a consent to any subsequent assignment, sub-letting or license without the prior written consent of Lessor or an assignment or sub-letting by operation of law shall be absolutely null and void and shall, at Lessor's option, terminate this Agreement.
- 6. ALTERATIONS AND IMPROVEMENTS. Lessee shall make no alterations to the buildings or improvements on the Premises or construct any building or make any other improvements on the Premises without the prior written consent of Lessor. Any and all alterations, changes, and/or improvements built, constructed or placed on the Premises by Lessee shall, unless otherwise provided by written agreement between Lessor and Lessee, be and become the property of Lessor and remain on the Premises at the expiration or earlier termination of this Agreement.
- 7. NON-DELIVERY OF POSSESSION. In the event Lessor cannot deliver possession of the Premises to Lessee upon the commencement of the Lease term, through no fault of Lessor or its agents, then Lessor or its agents shall have no liability, but the rental herein provided shall abate until possession is given. Lessor or its agents shall have thirty (30) days in which to

give possession, and if possession is tendered within such time, Lessee agrees to accept the demised Premises and pay the rental herein provided from that date. In the event possession cannot be delivered within such time, through no fault of Lessor or its agents, then this Agreement and all rights hereunder shall terminate.

- 8. HAZARDOUS MATERIALS. Lessee shall not keep on the Premises any item of a dangerous, flammable or explosive character that might unreasonably increase the danger of fire or explosion on the Premises or that might be considered hazardous or extra hazardous by any responsible insurance company.
- 9. UTILITIES. Lessee shall be responsible for arranging for and paying for all utility services required on the Premises.
- 10. MAINTENANCE AND REPAIR; RULES AND REGULATIONS. Lessee will, at its sole expense, keep and maintain the Premises and appurtenances in good and sanitary condition and repair during the term of this Agreement and any renewal thereof. Without limiting the generality of the foregoing, Lessee shall:
 - (a) Not obstruct the driveways, sidewalks, courts, entry ways, stairs and/or halls, which shall be used for the purposes of ingress and egress only;
 - (b) Keep all windows, glass, window coverings, doors, locks and hardware in good, clean order and repair;
 - (c) Not obstruct or cover the windows or doors;
 - (d) Not leave windows or doors in an open position during any inclement weather;
 - (e) Not hang any laundry, clothing, sheets, etc. from any window, rail, porch or balcony nor air or dry any of same within any yard area or space;
 - (f) Not cause or permit any locks or hooks to be placed upon any door or window without the prior written consent of Lessor;
 - (g) Keep all air conditioning filters clean and free from dirt;
 - (h) Keep all lavatories, sinks, toilets, and all other water and plumbing apparatus in good order and repair and shall use same only for the purposes for which they were constructed. Lessee shall not allow any sweepings, rubbish, sand, rags, ashes or other substances to be thrown or deposited therein. Any damage to any such apparatus and the cost of clearing stopped plumbing resulting from misuse shall be borne by Lessee;
 - (i) And Lessee's family and guests shall at all times maintain order in the Premises and at all places on the Premises, and shall not make or permit any loud or improper noises, or otherwise disturb other residents;
 - (j) Keep all radios, television sets, stereos, phonographs, etc., turned down to a level of sound that does not annoy or interfere with other residents;
 - (k) Deposit all trash, garbage, rubbish or refuse in the locations provided therefor and shall not allow any trash, garbage, rubbish or refuse to be deposited or permitted to stand on the exterior of any building or within the common elements;
 - (l) Lost keys shall be the full responsibility of the Lessee(s). Any cost incurred because of lost keys shall be borne by Lessee(s). All keys must be returned upon move-out or there will be a charge deducted from the security deposit to replace the key/lock.
 - (m) No furniture filled with a liquid or semi-liquid such as waterbeds shall be permitted on the premises without the Lessor's written consent.
 - (n) The Lessee agrees to get Lessor's written consent and approval before having cable, satellite or telecommunication cables or devices installed on the premises.
 - (o) The Lessee is prohibited from adding locks to, changing or in any way altering locks installed on the doors of the premises without written consent of the Lessor.
 - (p) No goods or materials of any kind which are combustible or would increase fire risk shall be taken or placed on the Premises. Storage shall be Tenants risk and Landlord or its agent shall not be responsible for any loss or damage.
 - (q) No nails, screws or adhesive hangers except standard picture hooks, shade brackets and curtain rod brackets may be placed in walls, woodwork or any part of Premises.
- 11. DAMAGE TO PREMISES. In the event the Premises are destroyed or rendered wholly untenantable by fire, storm, earthquake, or other casualty not caused by the negligence of Lessee, this Agreement shall terminate from such time except for the purpose of enforcing rights that may have then accrued hereunder. The rental provided for herein shall then be accounted for by and between Lessor and Lessee up to the time of such injury or destruction of the Premises, Lessee paying rentals up to such date and Lessor refunding rentals collected beyond such date. Should a portion of the Premises thereby be rendered untenantable, the Lessor shall have the option of either repairing such injured or damaged portion or terminating this Lease. In the event that Lessor exercises its right to repair such untenantable portion, the rental shall abate in the proportion that the injured parts bears to the whole Premises, and such part so injured shall be restored by Lessor as speedily as practicable, after which the full rent shall recommence and the Agreement continue according to its terms.

- 12. **SECURITY DEPOSIT**. Lessee agrees that upon execution of this lease they shall pay 1 months security deposit DOLLARS (\$ 2000.00) Lessor agrees that subject to conditions listed herein, the security deposit will be returned in full. The release of security deposit is subject to the following provisions: A. No damage to any part of apartment or fixtures. Entire apartment, including but not limited to, range, oven, refrigerator, bathroom, closets and kitchen B. cabinets must be cleaned when Lessee vacates the apartment. C. No indentations or scratches in wood or resilient floor caused by furniture or other objects. Carpet cleaned professionally. Floor is to be restored to its original condition if wall-to-wall carpeting is installed by D. No stickers, tapes, adhesives or other material affixed to walls, appliances, sink or bathtub. E. No scratches or holes in walls, ceiling, woodwork, cabinets, appliances, etc. F. No delinquent rents. G. All debris, rubbish and discards to be placed in proper trash containers in designated area outside building. H. Forwarding address left with Lessor. I. The following charges against the security deposit will be made if the prerequisite conditions are not complied with: I. All costs of labor and materials for cleaning, repairs, etc. Re-rental fees, if apartment is vacated before the lease expires, including advertising and sublet II. III. Any unpaid rent during lease period. All collection fees and costs related to delinquent or unpaid rents. Security deposit will be returned by a check mailed to the forwarding address left with Lessor. The check J. will be made payable jointly to all Lessee(s) regardless of who actually placed the money on deposit. 13. INSPECTION OF PREMISES. Lessor and Lessor's agents shall have the right at all reasonable times during the term of this Agreement and any renewal thereof to enter the Premises for the purpose of inspecting the Premises and all buildings and improvements thereon. And for the purposes of making any repairs, additions or alterations as may be deemed appropriate by Lessor for the preservation of the Premises or the building. Lessor and its agents shall further have the right to exhibit the Premises and to display the usual "for sale", "for rent" or "vacancy" signs on the Premises at any time within forty-five (45) days before the expiration of this Lease. The right of entry shall likewise exist for the purpose of removing placards, signs, fixtures, alterations or additions, but do not conform to this Agreement or to any restrictions, rules or regulations affecting the Premises. 14. SUBORDINATION OF LEASE. This Agreement and Lessee's interest hereunder are and shall be subordinate, junior and inferior to any and all mortgages, liens or encumbrances now or hereafter placed on the Premises by Lessor, all advances made under any such mortgages, liens or encumbrances (including, but not limited to, future advances), the interest payable on such mortgages, liens or encumbrances and any and all renewals, extensions or modifications of such mortgages, liens or encumbrances. 15. LESSEE'S HOLD OVER. If Lessee remains in possession of the Premises with the consent of Lessor after the natural expiration of this Agreement, a new tenancy from month-to-month shall be created between Lessor and Lessee which shall be subject to all of the terms and conditions hereof except that rent shall then be due and owing at 2000.00 DOLLARS (\$ 2000.00) per month and except that such tenancy shall be terminable upon fifteen (15) days written notice served by either party. 16. SURRENDER OF PREMISES. Upon the expiration of the term hereof, Lessee shall surrender the Premises in as good a state and condition as they were at the commencement of this Agreement, reasonable use and wear and tear thereof and damages by the elements excepted.
 - than 0 (0) domestic dogs, cats or birds; however, at such time as Lessee shall actually keep any such animal on the Premises, Lessee shall pay to Lessor a pet deposit of 500.00 DOLLARS (\$_500.00), 500.00 DOLLARS (\$_500.00) of which shall be non-refundable and shall be used upon the termination or expiration of this Agreement for the purposes of cleaning the carpets of the building.

17. ANIMALS. At Lessor's discretion and depending upon size and type of animal, Lessee shall be entitled to keep no more

18. QUIET ENJOYMENT. Lessee, upon payment of all of the sums referred to herein as being payable by Lessee and Lessee's performance of all Lessee's agreements contained herein and Lessee's observance of all rules and regulations, shall and may peacefully and quietly have, hold and enjoy said Premises for the term hereof.

- 19. INDEMNIFICATION. Lessor shall not be liable for any damage or injury of or to the Lessee, Lessee's family, guests, invitees, agents or employees or to any person entering the Premises or the building of which the Premises are a part or to goods or equipment, or in the structure or equipment of the structure of which the Premises are a part, and Lessee hereby agrees to indemnify, defend and hold Lessor harmless from any and all claims or assertions of every kind and nature.
- 20. **DEFAULT**. If Lessee fails to comply with any of the material provisions of this Agreement, other than the covenant to pay rent, or of any present rules and regulations or any that may be hereafter prescribed by Lessor, or materially fails to comply with any duties imposed on Lessee by statute, within seven (7) days after delivery of written notice by Lessor specifying the non-compliance and indicating the intention of Lessor to terminate the Lease by reason thereof, Lessor may terminate this Agreement. If Lessee fails to pay rent when due and the default continues for seven (7) days thereafter, Lessor may, at Lessor's option, declare the entire balance of rent payable hereunder to be immediately due and payable and may exercise any and all rights and remedies available to Lessor at law or in equity or may immediately terminate this Agreement.
- 21. LATE FEES, NSF CHECKS AND STOP PAYMENTS. The monthly rent set forth shall be increased \$2,00 per day if paid the 1st of the month not to exceed \$10.00 per month for the first \$500 in monthly rent plus 5% per month for any amount in excess of \$500 in monthly rent for the late payment of rent. Rent mailed shall be deemed paid on the date of postmark. All late fees are to be paid by separate check. All late fees not paid shall be deducted from security deposit. Any rent money not received by the 5th day of any given month will result in the tenant receiving a 5 day notice. The cost of issuing each 5 day notice is \$22.50 per occurrence. All checks returned NSF or Stop Payment shall be charged a penalty of \$50.00 plus the appropriate late charge as stated above.
- 22. ABANDONMENT. If at any time during the term of this Agreement Lessee abandons the Premises or any part thereof, Lessor may, at Lessor's option, obtain possession of the Premises in the manner provided by law, and without becoming liable to Lessee for damages or for any payment of any kind whatever. Lessor may, at Lessor's discretion, as agent for Lessee, re-let the Premises, or any part thereof, for the whole or any part thereof, for the whole or any part of the then unexpired term, and may receive and collect all rent payable by virtue of such re-letting, and, at Lessor's option, hold Lessee liable for any difference between the rent that would have been payable under this Agreement during the balance of the unexpired term, if this Agreement had continued in force, and the net rent for such period realized by Lessor by means of such re-letting. If Lessor's right of reentry is exercised following abandonment of the Premises by Lessee, then Lessor shall consider any personal property belonging to Lessee and left on the Premises to also have been abandoned, in which case Lessor may dispose of all such personal property in any manner Lessor shall deem proper and Lessor is hereby relieved of all liability for doing so.
- 23. ATTORNEYS' FEES. Should it become necessary for Lessor to employ an attorney to enforce any of the conditions or covenants hereof, including the collection of rentals or gaining possession of the Premises, Lessee agrees to pay all expenses so incurred, including a reasonable attorneys' fee.
- 24. RECORDING OF AGREEMENT. Lessee shall not record this Agreement on the Public Records of any public office. In the event that Lessee shall record this Agreement, this Agreement shall, at Lessor's option, terminate immediately and Lessor shall be entitled to all rights and remedies that it has at law or in equity.
- GOVERNING LAW. This Agreement shall be governed, construed and interpreted by, through and under the Laws of the State of Illinois.
- 26. SEVERABILITY. If any provision of this Agreement or the application thereof shall, for any reason and to any extent, be invalid or unenforceable, neither the remainder of this Agreement nor the application of the provision to other persons, entities or circumstances shall be affected thereby, but instead shall be enforced to the maximum extent permitted by law.
- 27. BINDING EFFECT. The covenants, obligations and conditions herein contained shall be binding on and inure to the benefit of the heirs, legal representatives, and assigns of the parties hereto.
- 28. DESCRIPTIVE HEADINGS. The descriptive headings used herein are for convenience of reference only and they are not intended to have any effect whatsoever in determining the rights or obligations of the Lessor or Lessee.
- 29. CONSTRUCTION. The pronouns used herein shall include, where appropriate, either gender or both, singular and plural.
- 30. NON-WAIVER. No indulgence, waiver, election or non-election by Lessor under this Agreement shall affect Lessee's duties and liabilities hereunder.

- 31. **MODIFICATION**. The parties hereby agree that this document contains the entire agreement between the parties and this Agreement shall not be modified, changed, altered or amended in any way except through a written amendment signed by all of the parties hereto.
- 32. PERSONAL GUARANTY: FOR VALUE RECEIVED, and in consideration of Landlord entering into the above Lease with Tenant, the undersigned hereby unconditionally guarantees the prompt and full payment of rent and other amounts due thereunder, and the performance by Tenant of all other obligations, terms and conditions of the Lease. The undersigned waives notice of acceptance of this Guaranty, demand, notice of Tenant's default, and suretyship defenses of all kinds. Landlord may extend the time of payment or performance, or release or grant any indulgence to Tenant without releasing the liability of the undersigned. Landlord need not proceed against Tenant prior to proceeding against the undersigned. The undersigned agrees to pay all costs, expenses and attorney's fees incurred by Landlord in enforcing the Lease and this Guaranty.

As to Lessor this 1 day o	f JAN	, 20 <u>24</u>	
Executed in the presence of:			
Witness: (Signature of witness)	(date)	Lessor: (Signature of Lessor)	1/01_/2024 (date)
Witness:		Lessee:	
	1 1		1_/01_/2024
(Signature of witness)	(date)	(Signature of Lessee)	(date)
			/ /
(Signature of witness)	(date)	(Signature of Lessee)	(date)



ZV 2024-002

January 4, 2024

Jorge Flores maureenvaldez72@gmail.com

RE:

Certificate of Zoning

5050 Summer Avenue

Parcel ID No.

063071 00020

Dear Applicant,

The Tennessee Motor Vehicle Commission requires that in order to obtain a new or used motor vehicle dealer (new recreational vehicles, franchise motor vehicle or motorcycle dealer), used motor vehicle dealer, motor vehicle auction, dismantler or recycler's license or to change the address of an existing firm (relocation) that you must obtain "written approval from the local zoning/land-use authority indicating local zoning compliance for the firm's business address."

We have examined the City of Memphis and Shelby County zoning atlas (Panel #2045) and the Unified Development Code (zoning ordinance) and make the following findings:

The current zoning classification for the subject property is:

Commercial Mixed-Use - 3 (CMU-3) District.

Is the subject property located within an Overlay District?

No, it is not within an Overlay District.

Information regarding variances, special permits/exceptions, ordinances or conditions.

There do not appear to be any special zoning dispensations that apply to the subject property.

 The current / proposed use of the subject property for "motor vehicle sales, leasing and rental except for tractor-trailer, heavy trucks and manufactured housing" is a:

Non-permitted use.

It appears there was a Special Use Permit applied for and obtained in 2015 (SUP 2015-208) for the sale of used motor vehicles. However, it does not appear this Special Use Permit was ever acted upon, and therefore has expired.

Therefore, the sale of motor vehicles requires a Special Use Permit at this location, subject to the approval of the Land Use Control Board and subsequently the Memphis City Council.

ZV 2024-002 January 4, 2024

In those instances where a Certificate of Occupancy is to be obtained (UDC Section 9.19.3) the property is subject to the following additional use standards in accordance with the provisions of UDC Sub-Section 2.6.3.P unless over-ridden by the approved Special Use Permit conditions:

P. Vehicle Sales, Service, and Repair

1. General Provisions

- a. A Class III buffer (see Section 4.6.5) shall be established along any side yard and rear yard of the property adjacent to a residential use, provided such barrier or screen shall not restrict clear sight at any intersection or driveway.
- b. The outdoor overnight storage of vehicles may be permitted in accordance with Chapter 4.8, Outdoor Storage and Display. Operable vehicles may be parked on-site during business hours. All vehicle parking shall be accomplished on the site, and in no case shall a parked vehicle encroach into the right-of-way.
- c. There shall be no dismantling of vehicles for salvage.
- d. The storage of impounded vehicles shall not be permitted.
- e. All outdoor lighting shall be directed downward to the extent possible and shall not glare onto residential property. Outdoor lighting must meet the requirements of Chapter 4.7, Outdoor Site Lighting.
- f. The maximum foot-candle for outdoor lighting shall be 60.
- g. No banners, flags, steamers, balloons or similar advertising devices, temporary or portable signs, reader board signs, roof-mounted signs or tents shall be permitted.
- When located within 300 feet of a residential district, no outside speaker system shall be permitted and automobile service doors shall be closed except for entry and exit of automobiles.

2. CBD, Designated Frontage

- a. The sales and leasing of motor vehicles shall be conducted within a fully-enclosed building. The outdoor display and storage of vehicles for sale or rental shall not be permitted.
- b. All repair or service operations shall be conducted entirely within a fully-enclosed building. The term fully-enclosed building shall not be construed to limit open bay doors during hours of operation. Service and repair activity may be conducted outside to the rear the building provided activity shall be fully screened from view from adjacent property and public right-of-way.
- c. A maximum of two service bay doors no more than 24 feet in width each shall be permitted. No more than one bay door shall be permitted on each side of the building.

3. Provisions Related Specifically to Vehicle Sales and Leasing

- Road testing of vehicles may be restricted to non-residential areas.
- New car display shall not be artificially elevated above the general topography of the site.
- c. If the automobile dealership ceases to operate, all attached and detached signs depicting the dealership shall be removed from the property.
- d. Any vehicle sales, rental or leasing facility located in the CMU-3 zoning established after February 10, 2015, or reactivated after one year of discontinuance, shall require the issuance of a Special Use Permit.
- e. A minimum of 288 square feet of office space shall be provided.
- f. Functioning restroom facilities, in accordance with the Building Code, shall be provided.

ZV 2024-002 January 4, 2024

g. For sites utilized for vehicle sales, there shall be room for 15 spaces for overnight service or repair storage, or on-going vehicle sales display and three dedicated spaces for customer parking. All spaces shall be clearly delineated.

h. Any vehicle sales facility that both requires the issuance of a Special Use Permit under this Code and is primarily or solely engaged in the sales of used vehicles shall require a major modification if the controlling interest of its ownership changes. During its review of the major modification request, the Land Use Control Board shall review whether the original conditions of approval, as well as the use standards contained in this Code, are being met. Furthermore, the Land Use Control Board may amend the conditions to ensure the approval criteria for special use permits contained in Section 9.6.9 of this Code are met. For the purpose of this section, the term "primarily or solely engaged in the sales of used vehicles" shall be defined as any car sales facility where the sales of used vehicles constitute 50% or more of its annual sales, measured by the most recent calendar year available.

The above information contained herein was researched on January 4, 2024. It is believed to be accurate and is based upon, or relates to, the information supplied by the requestor. No guarantees as to the accuracy of the data and information provided above are expressed or implied. This office is not responsible for any loss of profit, indirect, incidental, special, or consequential damages arising out of the use of the information provided above and assumes no liability for error and/or omission associated with this determination. All of the information contained herein was obtained from public records, which may be inspected during regular business hours.

Further information pertaining to the Unified Development Code may be obtained by visiting https://www.develop901.com/landuse-developmentservices or by contacting staff in the Land Use and Development Services Section of the Memphis and Shelby County Division of Planning and Development.

If you have questions regarding this matter, please feel free to contact me at (901) 636-6619 or via email at lucas.skinner@memphistn.gov.


Respectfully,

Lucas Skinner Planner III

Land Use & Development Services

Lucas Shin.

Zoning Atlas



City Hall - 125 N. Main Street, Suite 468 - Memphis, Tennessee 38103 - (901) 636-6619

Property Owner's Affidavit

Memphis and Shelby County Unified Development Code Section 12.3.1
OWNER: Includes the holder of legal title as well as holders of any equitable interest, such as
trust beneficiaries, contract purchasers, option holders, lessees under leases having an unexpired
term of at least ten years, and the like. Whenever a statement of ownership is required by the
Memphis and Shelby County Unified Development Code, full disclosure of all legal and equitable
interest in the property is required. Memphis and Shelby County Unified Development Code
Section 12.3.1. I, KH MUS RAFAT Mull state that I have read the definition of (Print Name) (Sign Name)
"Owner" as outlined in the Memphis and Shelby County Unified Development Code Section
12.3.1 and hereby state that (select applicable box):
I am the owner of record as shown on the current tax rolls of the county Assessor of Property; the mortgage holder of record as shown in the mortgage records of the county Register of Deeds; purchaser under a land contract; a mortgagee or vendee in possession; or I have a freehold or lesser estate in the premises
☐ I have charge, care or control of the premises as trustee, agent, executor, administrator, assignee, receiver, guardian or lessee (and have included documentation with this affidavit)
of the property located at 5050 Summer Ave.
and further identified by Assessor's Parcel Number

for which an application is being made to the Division of Planning and Development.

Subscribed and sworn to (or affirmed) before me this _ the year of	day ofin
Signature of Notary Public	STATE OF My Commission Expires PUBLIC
	SHELBY COUNTY

- 063058 00006 LANDSHOF ROBERT
- 063058 00008 LEMONADE MM MEMPHIS CLOVERLEAF LLC
- 063058 00009 TIMELY TRANSPORT LLC
- 063058 00019C ABESI MEHDI
- 063058 00025 WHITAKER REAL ESTATE HOLDINGS GP
- 063058 00030 ROWLAND BETTY J AND C R ROBINSON
- 063058 00031 ROWLAND BETTY J AND C R ROBINSON
- 063058 00033 WINNY OSCAR LLC
- 063058 00034 CIENEGA ALMA D
- 063058 00035 CIENEGA ALMA D
- 063058 00036 GIANG JENNY
- 063058 00037 GIANG JENNY
- 063060 00016 TUBBS JANICE W
- 063060 00017 CRESTCORE III LLC
- 063060 00018 MCCULLOUGH SANDRA F
- 063060 00019 CARRANZA SANDRA
- 063060 00020 ROM'AN GERARDO
- 063060 00038 GCI PARTNERSHIP (PSO)
- 063060 00039 LINDER PROPERTIES (DBA)
- 063060 00040 GCI PARTNERSHIP (PSO)
- 063060 00049 VANDALAY IMAGING PC DEFINED BENEFIT
- 063060 00050 TADIKONDA LALITA
- 063060 00051 PYLES JEREMY & BRITTNEY
- 063061 00002 SPOON CHARLES B & SHIRLEY B
- 063061 00003 STEWART EDDIE L & BETTY J

```
063061 00004 - BROOKS JOHNNIE E
063061 00005 - ACKER SANDRA
063061 00006 - BC REALTY
063061 00007 - WEAVER THOMAS A
063061 00008 - SPENCER GARRY P
063061 00009 - THREE GENERATIONS RE LLC
063061 00010 - BELL DANI C
063061 00011 - SAVERN TRUST
063061 00012 - MANLEY GOERGE W
063061 00013 - PORTER R ALLEN
063061 00014 - THOMAS MICHAEL A & SHERRY D
063061 00015 - CGW ENTERPRISES LLC
063062 00007 - WARREN JEDEDIAH AND KRISTINA WARREN (RS)
063062 00008 - PRIOLA MARVIN H FAMILY TRUST
063062 00009 - STRAIGHT LINE INVESTMENTS LLC
063062 00010 - BUTLER PROPERTIES LLC
063062 00011 - J & B RENTAL HOMES LLC
063062 00012 - DANIEL CHARLES L & RHONDA T
063062 00013 - CURRIN JUDITH B
063071 00017 - PRIVETTE RONNIE LIVING TRUST
063071 00018 - ALL RITE PLUMBING PARTS INC
063071 00019 - GOLDEN ARCH REALTY CORP
063071 00020 - KHMOUS RAFAT AND TALAAT KHMOUS
```

063071 00021 - SUMMEREAST APARTMENTS LLC

063071 00034 - ELISE ALLSTAR ACADEMY LLC

063071 00035 - HEAVENLY POOLS INC

063071 00039 - SUMMER COMMONS INVESTORS LLC

063072 00001 - WS SUMMER LLC

063072 00002C - WS SUMMER LLC

063072 00007C - WS SUMMER LLC

063072 00027C - WS SUMMER LLC

LINDER PROPERTIES (DBA) WEAVER THOMAS A
6310 MASSEY WOOD CV # 5023 BYRON RD #
MEMPHIS TN 38120 MEMPHIS TN 38122

PRIOLA MARVIN H FAMILY TRUST 3879 MINDEN RD # MEMPHIS TN 38111

GCI PARTNERSHIP (PSO) SPENCER GARRY P 5000 SUMMER AVE # 5027 BYRON RD # MEMPHIS TN 38122

MEMPHIS TN 38122

STRAIGHT LINE INVESTMENTS LLC 5865 RIDGEWAY CENTER PKWY # MEMPHIS TN 38120

VANDALAY IMAGING PC DEFINED BENEFIT THREE GENERATIONS RE LLC BUTLER PROPERTIES LLC

VANDALAY IMAGING FOR DELITION 1 3265 WEITHERD 1 OV 1.

SOURCE DEL JOYA DR # GERMANTOWN TN 38139 3265 WETHERBY CV #

1027 S YATES RD # MEMPHIS TN 38119

TADIKONDA LALITA 4705 CHEENEY ST # SANTA CLARA CA 95054 BELL DANI C 5022 ACORN DR # MEMPHIS TN 38122

J & B RENTAL HOMES LLC 4501 PRINCETON RD # MEMPHIS TN 38117

PYLES JEREMY & BRITTNEY 14249 W SIERRA ST # SURPRISE AZ 85379

SAVERN TRUST 4220 WREN HILL CV # ARLINGTON TN 38002

DANIEL CHARLES L & RHONDA T 5010 BYRON RD # MEMPHIS TN 38122

SPOON CHARLES B & SHIRLEY B MANLEY GOERGE W 4991 BYRON RD # 5008 ACORN DR # MEMPHIS TN 38122

MEMPHIS TN 38122

CURRIN JUDITH B 5004 BYRON RD # MEMPHIS TN 38122

STEWART EDDIE L & BETTY J PORTER R ALLEN 4997 BYRON RD # MEMPHIS TN 38122

73 S FENWICK ST # MEMPHIS TN 38111

BROOKS JOHNNIE E 5003 BYRON RD # MEMPHIS TN 38122

THOMAS MICHAEL A & SHERRY D 4996 ACORN DR # MEMPHIS TN 38122

ACKER SANDRA 5009 BYRON RD # MEMPHIS TN 38122

CGW ENTERPRISES LLC 3464 EVENING LIGHT DR # MEMPHIS TN 38135

BC REALTY 9618 SPRING LOOP DR # GERMANTOWN TN 38139

WARREN JEDEDIAH AND KRISTINA WARREN (RS) 5023 BISCOE AVE # MEMPHIS TN 38122



City Hall - 125 N. Main Street, Suite 468 - Memphis, Tennessee 38103 - (901) 636-6619

August 08, 2024

Flores Auto Sales and Repair, LLC Cesar Flores

Sent via electronic mail to: raywesthomes@aol.com

Case Number: SUP 2024 – 012 LUCB Recommendation: Approval

Dear applicant,

On Thursday, August 08, 2024, the Memphis and Shelby County Land Use Control Board recommended *approval* of your special use permit application to allow used vehicle sales located at 5050 Summer Avenue, subject to the following conditions:

- 1. The applicant shall provide landscaping to the site, in addition to what is identified by the UDC, and all landscaping shall be in compliance with the UDC Section 4.6.9.
- 2. In compliance with Paragraph 2.6.3P(1), Class III landscaping buffers shall be implemented along the rear and side property lines along Bartlett Road.
- 3. The applicant shall identify the dimensions of all signage to the site and signage shall be in compliance with the CMU-3 Zoning District; however, detached signs shall be designed as monument signs only.
- 4. The applicant shall maintain the existing six (6) foot-height wrought iron fence at the perimeter of the site.
- 5. A building permit shall be filed and issued for the proposed +/- 480 square foot office space.
- 6. In compliance with Paragraph 2.6.3P(3), functioning restrooms, in accordance with Building Code, shall be provided.
- 7. The proposed office space shall be place on a foundation of solid material.
- 8. Vehicles shall not be parked or stored in planting areas and storage of any material or item shall be prohibited in any outdoor parking stall.
- 9. Any road testing shall be restricted to nonresidential areas.
- 10. The repair and/or servicing of vehicles are prohibited onsite.
- 11. Outdoor speaker systems are a prohibited use for this property.
- 12. In compliance with Paragraph 2.6.3P(3)(e), all outdoor lighting shall be directed downward and not glare into residential properties and shall be in compliance with the UDC Chapter 4.7.
- 13. A "0" foot-candle rating shall be provided where the site is adjacent to single-family zoning.

Letter to Applicant SUP 2024 – 012

14. The applicant shall submit a final plan for the site and building elevations, to include building material to DPD prior to case being heard at the Memphis City Council.

This application will be forwarded, for final action, to the Council of the City of Memphis. The Council will review your application in a committee meeting prior to voting on it in a public hearing. The applicant or the applicant's representative(s) shall be in attendance at all meetings and hearings.

It is the applicant's responsibility to contact the City Council Records Office to determine when the application is scheduled to be heard at committee and in public session. The City Council Records Office may be reached at (901) 636-6792.

If for some reason you choose to withdraw your application, a letter should be mailed to the Land Use and Development Services Department of the Division of Planning and Development at the address provided above or emailed to the address provided below.

If you have questions regarding this matter, please feel free to contact me at (901) 636-6619 or via email at alexis.longstreet@memphistn.gov.

Respectfully,

Alexis Longstreet

Alexis Longstreet

Planner I

Land Use and Development Services
Division of Planning and Development

Cc: Ray West, Ray West Design

File

CITY OF MEMPHIS COUNCIL AGENDA CHECK OFF SHEET

ONE ORIGINAL ONLY STAPLED | TO DOCUMENTS Planning & Development DIVISION

Planning & Zoning COMMITTEE: 08/20/2024

DATE

PUBLIC SESSION:

09/10/2024

	DATE				
ITEM (CHECK ONE)ORDINANCE	X RESOLUTION	REQUEST FOR	PUBLIC HEARING		
ITEM DESCRIPTION:	Resolution pursuant to Chapter 9.6 of the Memphis and Shelby County Unified Development Code approving a special use permit at the subject property located at the 4471 S Third Street, known as case number SUP 2024-015				
CASE NUMBER:	SUP 2024-015				
LOCATION:	4471 S Third Stree	t			
COUNCIL DISTRICTS:	District 6 and Supe	r District 8 – Positions 1, 2	, and 3		
OWNER/APPLICANT:	Fayez 3rd Inc.				
REPRESENTATIVE:	The Bray Firm				
REQUEST:	Special Use Permit	to allow a convenience sto	re with gas pumps		
AREA:	+/- 22,084square feet				
RECOMMENDATION:		anning and Development Ro trol Board Recommended I			
RECOMMENDED COUN	CIL ACTION: Pub	olic Hearing Not Required			
PRIOR ACTION ON ITEM: (2) 07/11/2024 (1) Land Use Control Board		APPROVAL - (1) APPROVED (2) DENIED DATE ORGANIZATION - (1) BOARD / COMMISSION (2) GOV'T. ENTITY (3) COUNCIL COMMITTEE			
FUNDING: (2) \$ \$ SOURCE AND AMOUNT OF FUNDS \$ \$		REQUIRES CITY EXPENDITURE - (1) YES (2) NO AMOUNT OF EXPENDITURE REVENUE TO BE RECEIVED OPERATING BUDGET CIP PROJECT # FEDERAL/STATE/OTHER			
ADMINISTRATIVE APPRO	OVAL:	<u>DATE</u>	<u>POSITION</u>		
maker Shale		819/24	STAFF PLANNER		
			DEPUTY ADMINISTRATOR		
Butt an		8/9/2	ADMINISTRATOR		
			DIRECTOR (JOINT APPROVAL)		
			COMPTROLLER		
			FINANCE DIRECTOR		
			CITY ATTORNEY		
* F C = = = = = = = = = = = = = = = = = =	× « × • • • • • • • • • • • • • • • • •		CITATIONEL		
			CHIEF ADMINISTRATIVE OFFICER		
			COMMITTEE CHAIRMAN		



Memphis City Council Summary Sheet

SUP 2024-015

RESOLUTION PURSUANT TO CHAPTER 9.6 OF THE MEMPHIS AND SHELBY COUNTY UNIFIED DEVELOPMENT CODE APPROVING A SPECIAL USE PERMIT AT THE SUBJECT PROPERTY LOCATED AT 4471 S THIRD STREET, KNOWN AS CASE NUMBER SUP 2024-015

- This item is a resolution with conditions for a special use permit to allow a convenience store with gas pumps; and
- The item may require future public improvement contracts.

LAND USE CONTROL BOARD RECOMMENDATION

At its regular meeting on *Thursday, July 11, 2024*, the Memphis and Shelby County Land Use Control Board held a public hearing on the following application:

CASE NUMBER: SUP 2024-015

LOCATION: 4471 S Third Street

COUNCIL DISTRICT(S): District 6 and Super District 8 – Positions 1, 2, and 3

OWNER/APPLICANT: Fayez 3rd Inc.

REPRESENTATIVE: The Bray Firm

REQUEST: Special Use Permit to allow a convenience store with gas pumps

EXISTING ZONING: Commercial Mixed-Use-1 (CMU-1)

AREA: +/-22,084square feet

The following spoke in support of the application: David Bray and Peggy Robinson

The following spoke in opposition the application: None

The Land Use Control Board reviewed the application and the staff report. A motion was made and seconded to recommend approval with conditions.

The motion failed by a vote of 1-7-0 on the regular agenda.

Respectfully,

Planner II

Land Use & Development Services

Cc: Committee Members

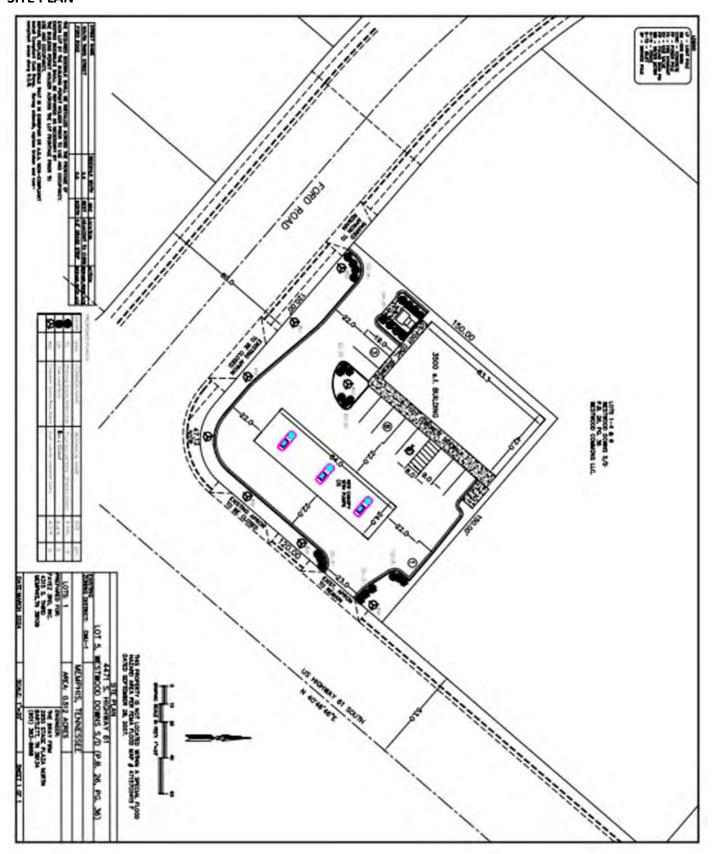
Mahsan Ostadnia

File

SUP 2024-015 CONDITIONS

- 1. Canopy lighting shall not extend beyond the area beneath the canopy and all fixtures shall be recessed, including any fixture or lens.
- 2. The fuel canopy must be either: rear-loaded and located behind or beside a principal building located no further than 20 feet from the right-of-way that adheres to the provisions of Paragraph 3.10.2B(1) of this Code; or structurally integrated with and located in front of the principal building. The fuel canopy shall be located no further than 20 feet from the right-of-way.
- 3. One of the curb cuts to Ford Road and one of the curb cuts to South Third Street shall be closed and sidewalk with a streetscape added behind the sidewalk at least 8 feet in width such as a Type S-10 Streetscape Plate modified with no shrubs.
- 4. The convenience store building facing Ford Road and South Third Street shall be a minimum of 60% transparency.
- 5. The fuel canopy height shall not exceed 20 feet.
- 6. The fuel canopy shall be architecturally compatible with the c-store building and include brick and/or stone cladding of the canopy support columns matching the stone and/or brick used on the c-store elevations.
- 7. A minimum of three Level 3 DC fast charging stations shall be installed on site.
- 8. The applicant shall be required to file a Revised Final Plat that will include a site plan, building elevations, landscaping plan, a list of the SUP conditions, and graphic compliance with the conditions. This will include the Memo of Conformance Process to assure City Engineering review and approval of the Final Plat.

SITE PLAN



RESOLUTION PURSUANT TO CHAPTER 9.6 OF THE MEMPHIS AND SHELBY COUNTY UNIFIED DEVELOPMENT CODE APPROVING A SPECIAL USE PERMIT AT THE SUBJECT PROPERTY LOCATED AT 4471 S THIRD STREET, KNOWN AS CASE NUMBER SUP 2024-015

WHEREAS, Chapter 9.6 of the Memphis and Shelby County Unified Development Code, being a section of the Joint Ordinance Resolution No. 5367, dated August 10, 2010, authorizes the Council of the City of Memphis to grant a special use permit for certain stated purposes in the various zoning districts; and

WHEREAS, Fayez 3rd Inc. filed an application with the Memphis and Shelby County Division of Planning and Development to allow a a convenience store with gas pumps; and

WHEREAS, the Division of Planning and Development has received and reviewed the application in accordance with procedures, objectives, and standards for special use permits as set forth in Chapter 9.6 with regard to the proposed development's impacts upon surrounding properties, availability of public facilities, both external and internal circulation, land use compatibility, and that the design and amenities are consistent with the public interest; and has submitted its findings and recommendation concerning the above considerations to the Land Use Control Board; and

WHEREAS, a public hearing in relation thereto was held before the Memphis and Shelby County Land Use Control Board on July 11, 2024, and said Board has submitted its findings and recommendation concerning the above considerations to the Council of the City of Memphis; and

WHEREAS, the Council of the City of Memphis has reviewed the aforementioned application pursuant to Tennessee Code Annotated Section 13-4-202(B)(2)(B)(iii) and has determined that said development is consistent with the Memphis 3.0 General Plan; and

WHEREAS, the Council of the City of Memphis has reviewed the recommendation of the Land Use Control Board and the report and recommendation of the Division of Planning and Development and has determined that said development meets the objectives, standards and criteria for a special use permit, and said development is consistent with the public interests.

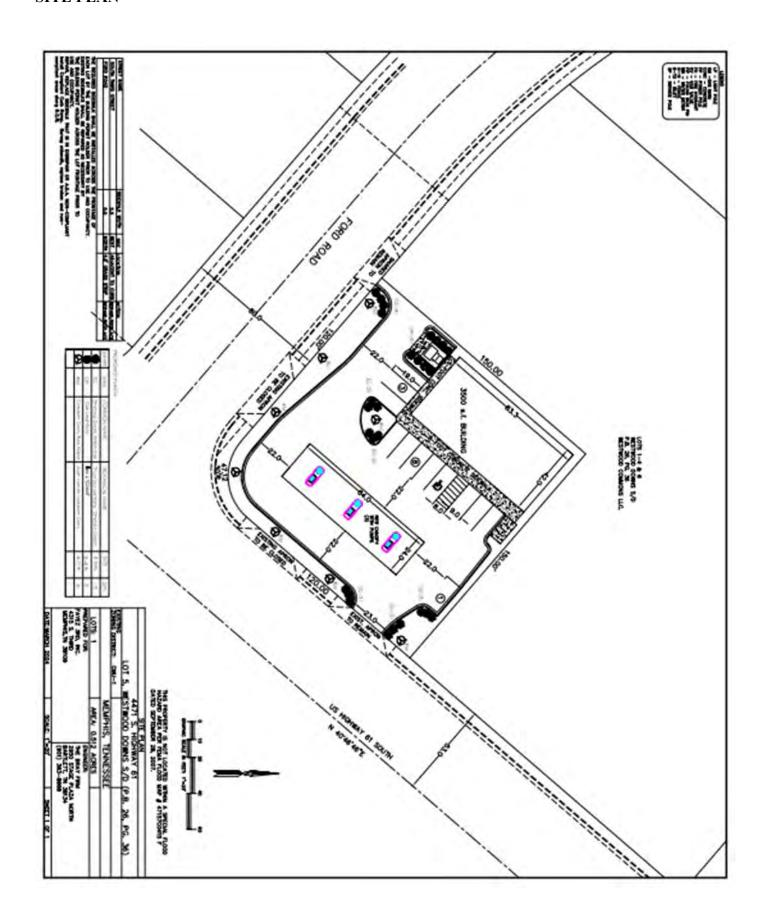
NOW, THEREFORE, BE IT RESOLVED, BY THE COUNCIL OF THE CITY OF MEMPHIS, that, pursuant to Chapter 9.6 of the Memphis and Shelby County Unified Development Code, a special use permit is hereby granted for the request use in accordance with the attached conditions.

BE IT FURTHER RESOLVED, that this permit merely authorizes the filing of applications to acquire a Certificate of Use and Occupancy, or a Building Permit, and other required permits and approvals, provided that no such Certificate of Use and Occupancy shall be granted until all conditions imposed by the Council of the City of Memphis have been met.

BE IT FURTHER RESOLVED, that this Resolution take effect from and after the date it shall have been passed by this Council of the City of Memphis, and become effective as otherwise provided by law, and thereafter shall be treated as in full force and effect by virtue of passage thereof by the Council of the City of Memphis, the public welfare requiring same.

CONDITIONS

- 1. Canopy lighting shall not extend beyond the area beneath the canopy and all fixtures shall be recessed, including any fixture or lens.
- 2. The fuel canopy must be either: rear-loaded and located behind or beside a principal building located no further than 20 feet from the right-of-way that adheres to the provisions of Paragraph 3.10.2B(1) of this Code; or structurally integrated with and located in front of the principal building. The fuel canopy shall be located no further than 20 feet from the right-of-way.
- 3. One of the curb cuts to Ford Road and one of the curb cuts to South Third Street shall be closed and sidewalk with a streetscape added behind the sidewalk at least 8 feet in width such as a Type S-10 Streetscape Plate modified with no shrubs.
- 4. The convenience store building facing Ford Road and South Third Street shall be a minimum of 60% transparency.
- 5. The fuel canopy height shall not exceed 20 feet.
- 6. The fuel canopy shall be architecturally compatible with the c-store building and include brick and/or stone cladding of the canopy support columns matching the stone and/or brick used on the c-store elevations.
- 7. A minimum of three Level 3 DC fast charging stations shall be installed on site.
- 8. The applicant shall be required to file a Revised Final Plat that will include a site plan, building elevations, landscaping plan, a list of the SUP conditions, and graphic compliance with the conditions. This will include the Memo of Conformance Process to assure City Engineering review and approval of the Final Plat.



ATTEST:

CC: Division of Planning and Development
- Land Use and Development Services
- Office of Construction Enforcement



AGENDA ITEM: 1 L.U.C.B. MEETING: July 11, 2024

CASE NUMBER: SUP 2024-0015

LOCATION: 4471 S Third Street

COUNCIL DISTRICT: District 6 and Super District 8 – Positions 1, 2, and 3

OWNER/APPLICANT: Fayez 3rd Inc.

REPRESENTATIVE: The Bray Firm

REQUEST: Special Use Permit to allow a convenience store with gas pumps

EXISTING ZONING: Commercial Mixed-Use-1 (CMU-1)

CONCLUSIONS

- 1. The applicant is requesting a special use permit to allow a convenience store with gas pumps in the CMU-1 zoning district where there was previously a self-service car wash, and the proposed use will utilize existing infrastructure in place for the current development.
- 2. This property would include a 3,500 square foot building as the convenience store and three pump islands and canopy.
- 3. It is recommended that the front elevation of the building contain at least 60% transparency. Ground floor transparency is measured at a point between 2 feet and 12 feet above the adjacent sidewalk. The goal here is to eliminate blank walls facing public streets.
- 4. The curb cuts closest to Ford Road and South Third Street needs to be closed with curb gutter, and sidewalk with a streetscape added behind the sidewalk at least 8 feet in width such as a Type S-10 Streetscape Plate modified with no shrubs.
- 5. The granting of this special use permit will cause substantial detriment to the public good, it will substantially impair the intent and purpose of an adopted plan or the Unified Development Code (UDC), it will be injurious to the neighborhood and the general welfare, and it will not be in harmony with the purpose and intent of the UDC.

CONSISTENCY WITH MEMPHIS 3.0

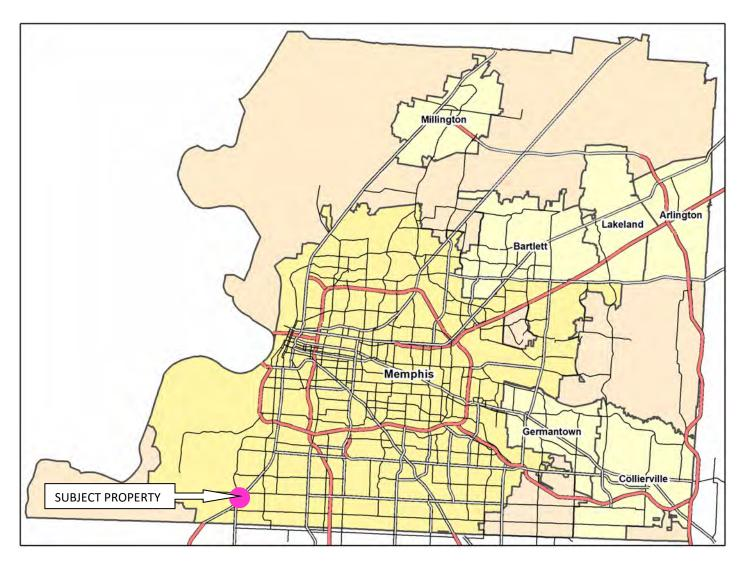
This proposal is inconsistent with the Memphis 3.0 General Plan per the land use decision criteria. See further analysis on pages 15-18 of this report.

RECOMMENDATION:

Rejection

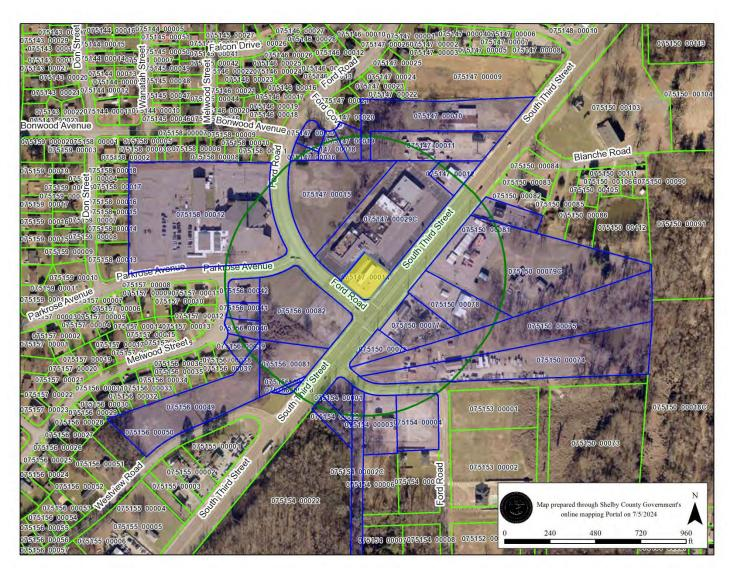
Staff Writer: Mahsan Ostadnia E-mail: mahsan.ostadnia@memphistn.gov

LOCATION MAP



Subject property located within the pink circle.

PUBLIC NOTICE VICINITY MAP



Subject property highlighted in yellow.

PUBLIC NOTICE DETAILS

In accordance with Sub-Section 9.3.4A of the Unified Development Code, a notice of public hearing is required to be mailed and signage posted. A total of 32 notices were mailed on March 14, 2024, see pages 19-20 of this report for a copy of said notice. Additionally, one sign was posted at the subject property, see pages 21-22 of this report for a copy of the sign affidavit.

NEIGHBORHOOD MEETING

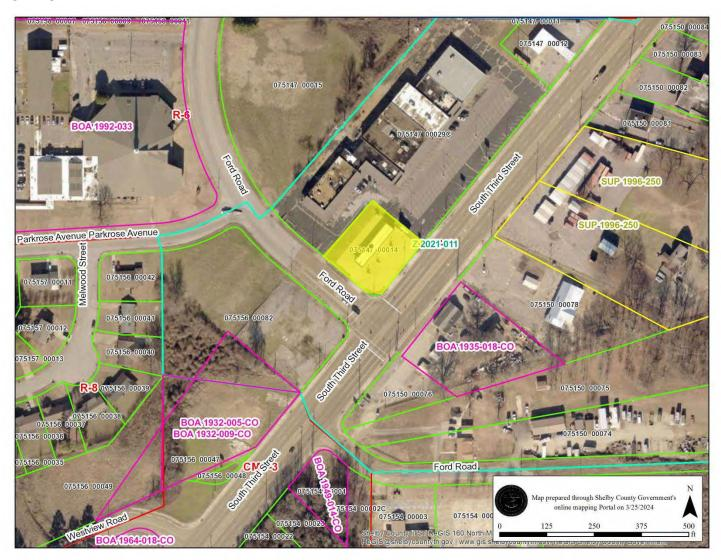
The meeting was held at 6:00 PM on Tuesday, April 02, 2024, at the Whitehaven Library, 4120 Mill Branch Road.

AERIAL



Subject property outlined in yellow.

ZONING MAP



Subject property highlighted in yellow.

LAND USE MAP



Subject property indicated by a pink star.

SITE PHOTOS



View of subject property from South Third Street.



View of subject property from the corner of South Third Street and Ford Road.



View of subject property from Ford Road.

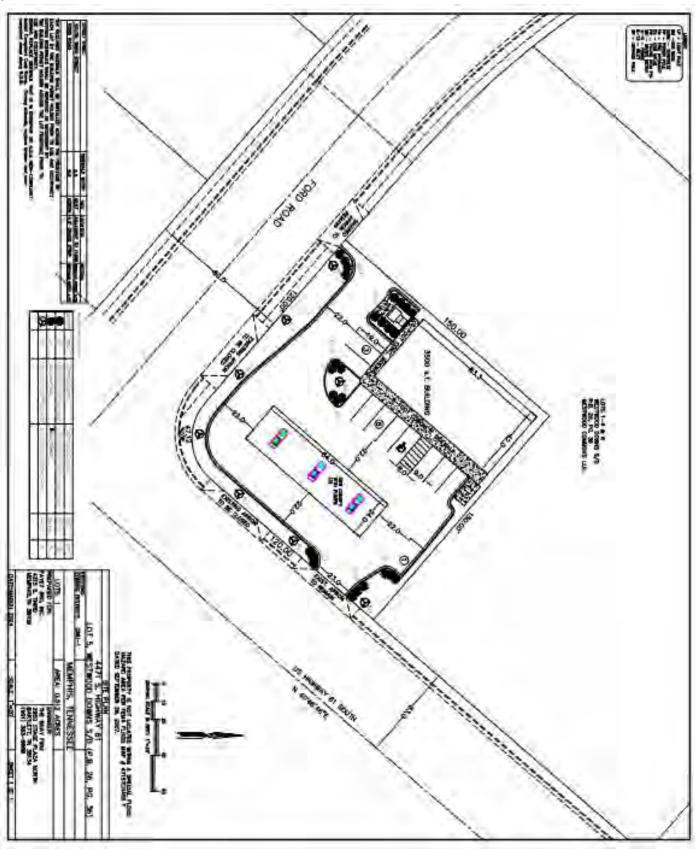


View of subject property from Ford Road.



View of subject property from above.

SITE PLAN



July 11, 2024 Page 11

CASE REVIEW

Request

The request is a special use permit to allow a convenience store with gas pumps.

Approval Criteria

Staff disagrees the approval criteria in regard special use permits as set out in Section 9.6.9 of the Unified Development Code are met.

9.6.9 Approval Criteria

No special use permit or planned development shall be approved unless the following findings are made concerning the application:

9.6.9A	The project will not have a substantial or undue adverse effect upon adjacent property, the character of the neighborhood, traffic conditions, parking, utility facilities and other matters
	affecting the public health, safety, and general welfare.
9.6.9B	The project will be constructed, arranged and operated so as to be compatible with the immediate vicinity and not interfere with the development and use of adjacent property in
	accordance with the applicable district regulations.
9.6.9C	The project will be served adequately by essential public facilities and services such as streets, parking, drainage, refuse disposal, fire protection and emergency services, water and sewers; or
	that the applicant will provide adequately for such services.
9.6.9D	The project will not result in the destruction, loss or damage of any feature determined by the governing bodies to be of significant natural, scenic or historic importance.

- 9.6.9E The project complies with all additional standards imposed on it by any particular provisions authorizing such use.
- 9.6.9F The request will not adversely affect any plans to be considered (see Chapter 1.9), or violate the character of existing standards for development of the adjacent properties.
- 9.6.9G The governing bodies may impose conditions to minimize adverse effects on the neighborhood or on public facilities, and to ensure compatibility of the proposed development with surrounding properties, uses, and the purpose and intent of this development code.
- Any decision to deny a special use permit request to place, construct, or modify personal wireless 9.6.9H service facilities shall be in writing and supported by substantial evidence contained in a written record, per the Telecommunications Act of 1996, 47 USC 332(c)(7)(B)(iii). The review body may not take into account any environmental or health concerns.

Site Details

Address:

4471 s Third Street

Parcel ID: 075147 00014

Area:

+/-22,084square feet

Staff Report SUP 2024-0015 July 11, 2024 Page 12

Description:

The subject property is 22,084 square feet, located in 4471 S Third street with an underlying zoning of Commercial Mixed-Use-1 (CMU-1). This property is part of Westwood Downs Subdivision (Lot 5). The site is currently developed as a self-service car wash. All existing infrastructure is in place to serve this proposed development.

Site Zoning History

The current zoning is Commercial Mixed Use-1 (CMU-1).

On November 16, 2021, the Council of the City of Memphis approved the comprehensive rezoning of certain areas throughout Memphis, including this property that was downzoned from Commercial Mixed-Use-3 (CMU-3) to Commercial Mixed-Use-1 (CMU-1). See ordinance No. 5797 for verification.

Site Plan Review

Three canopy gas pumps have been proposed on the site where the car wash facility was located previously. A 22-foot set back has been applied to both of street frontages at South Third Street and Ford Road. The site currently has 3 curb cuts.

There is an existing sidewalk both on Ford Road and South Third Street.

Analysis

The applicant is requesting a special use permit to allow a convenience store with gas pumps in the CMU-1 zoning district where there was previously a self-service car wash, and the proposed use will utilize existing infrastructure in place for the current development.

This property would include a 3,500 square foot building as the convenience store and three pump islands and canopy.

It is recommended that the front elevation of the building contain at least 60% transparency. Ground floor transparency is measured at a point between 2 feet and 12 feet above the adjacent sidewalk. The goal here is to eliminate blank walls facing public streets.

The curb cuts closest to Ford Road and South Third Street needs to be closed with curb gutter, and sidewalk with a streetscape added behind the sidewalk at least 8 feet in width such as a Type S-10 Streetscape Plate modified with no shrubs.

RECOMMENDATION

Staff recommends rejection; however, if approved, staff recommends the following conditions:

Conditions

- 1. Canopy lighting shall not extend beyond the area beneath the canopy and all fixtures shall be recessed, including any fixture or lens.
- 2. The fuel canopy must be either: rear-loaded and located behind or beside a principal building located no further than 20 feet from the right-of-way that adheres to the provisions of Paragraph 3.10.2B(1) of this Code; or structurally integrated with and located in front of the principal building. The fuel canopy shall be located no further than 20 feet from the right-of-way.
- 3. One of the curb cuts to Ford Road and one of the curb cuts to South Third Street shall be closed and sidewalk with a streetscape added behind the sidewalk at least 8 feet in width such as a Type S-10 Streetscape Plate modified with no shrubs.
- 4. The convenience store building facing Ford Road and South Third Street shall be a minimum of 60% transparency.
- 5. The fuel canopy height shall not exceed 20 feet.
- 6. The fuel canopy shall be architecturally compatible with the c-store building and include brick and/or stone cladding of the canopy support columns matching the stone and/or brick used on the c-store elevations.
- 7. A minimum of three Level 3 DC fast charging stations shall be installed on site.
- 8. The applicant shall be required to file a Revised Final Plat that will include a site plan, building elevations, landscaping plan, a list of the SUP conditions, and graphic compliance with the conditions. This will include the Memo of Conformance Process to assure City Engineering review and approval of the Final Plat.

Page 14

DEPARTMENTAL COMMENTS

The following comments were provided by agencies to which this application was referred:

City Engineer:

1. Standard Public Improvement Contract or Right-Of-Way Permit as required in Section 5.5.5 of the Unified Development Code.

Sewers:

- 2. City sanitary sewers are available to serve this development.
- 3. A sanitary sewer service connection plan is required to be submitted (via 901 portal) to the City Land Development Office for review and approval.
- 4. All required design plans and potential traffic control plan must be prepared in accordance with the City's Standard Requirements and must be stamped by a Professional Engineer registered in the State of Tennessee.
- 5. A Sewer Development fee may be required per the City of Memphis Sewer Use Ordinance.

Roads:

- 6. The Developer shall be responsible for the repair and/or replacement of all existing curb and gutter along the frontage of this site as necessary.
- All existing sidewalks and curb openings along the frontage of this site shall be inspected for ADA
 compliance. The developer shall be responsible for any reconstruction or repair necessary to meet City
 standards.

Traffic Control Provisions:

- 8. The developer shall provide a traffic control plan to the city engineer that shows the phasing for each street frontage during demolition and construction of curb gutter and sidewalk. Upon completion of sidewalk and curb and gutter improvements, a minimum 5-foot-wide pedestrian pathway shall be provided throughout the remainder of the project. In the event that the existing right of way width does not allow for a 5-foot clear pedestrian path, an exception may be considered.
- 9. Any closure of the right of way shall be time limited to the active demolition and construction of sidewalks and curb and gutter. Continuous unwarranted closure of the right of way shall not be allowed for the duration of the project. The developer shall provide on the traffic control plan, the time needed per phase to complete that portion of the work. Time limits will begin on the day of closure and will be monitored by the Engineering construction inspectors on the job.
- 10. The developer's engineer shall submit a <u>Trip Generation Report</u> that documents the proposed land use, scope and anticipated traffic demand associated with the proposed development. A detailed Traffic Impact Study will be required when the accepted Trip Generation Report indicates that the number for projected trips meets or exceeds the criteria listed in Section 210-Traffic Impact Policy for Land Development of the

 Staff Report
 July 11, 2024

 SUP 2024-0015
 Page 15

City of Memphis Division of Engineering Design and Policy Review Manual. Any required Traffic Impact Study will need to be formally approved by the City of Memphis, Traffic Engineering Department.

Curb Cuts/Access:

- 11. The City Engineer shall approve the design, number, and location of curb cuts.
- 12. Any existing nonconforming curb cuts shall be modified to meet current City Standards or closed with curb, gutter, and sidewalk.
- 13. Will require engineering ASPR.

City Fire Division: No comments received.

City Real Estate: No comments received.

County Health Department: No comments received.

Shelby County Schools: No comments received.

Construction Code Enforcement: No comments received.

Memphis Light, Gas and Water: No comments received.

Office of Sustainability and Resilience: No comments received.

Office of Comprehensive Planning:

This summary is being produced in response to the following application to support the Land Use and Development Services department in their recommendation: SUP 2024-015: Westwood

Site Address/Location: 4471 S THIRD ST

Overlay District/Historic District/Flood Zone: Not in an Overlay District, Historic District or Flood Zone

Future Land Use Designation: Anchor Neighborhood Main Street (A-NMS)

Street Type: Avenue & Parkway

The applicant is seeking a variance to allow convenience store with gas sales in CMU-1 zoning district.

The following information about the land use designation can be found on pages 76 – 122:

1. Future Land Use Planning Map



Red polygon indicates the application site on the Future Land Use Map.

2. Land Use Description/Intent

Anchor Neighborhood Main Street (A-NMS) are walkable, mixed-use centers comprised of house-scale buildings, some of which may be attached, lining two facing blocks, sometimes extending for several adjacent blocks. Graphic portrayal of A-NMS is to the right.



"A-NMS" Form & Location Characteristics

ACCELERATE - Detached and attached single family, duplexes, triplexes, quadplexes, large homes and apartments, including those with active ground floor commercial uses (including live/work) along sidewalk, as well as commercial and institutional uses. Height: 1-5 stories. Scales: house-scale and block-scale.

"A-NMS" Zoning Notes

Generally compatible with the following zone districts: MU, NC, CMU-1, CMU-2 with frontage requirements (MO District) in accordance with Form and characteristics listed above.

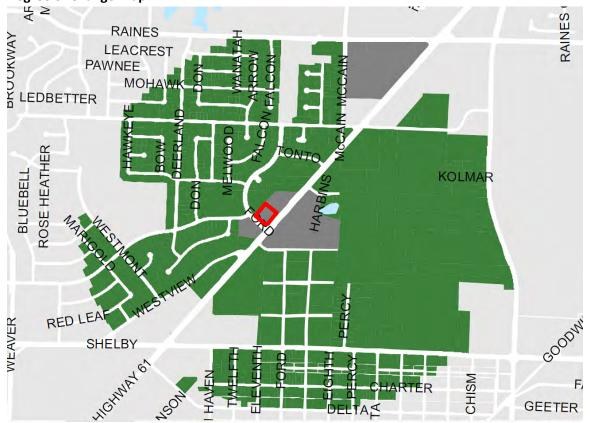
Existing, Adjacent Land Use and Zoning

Existing Land Use and Zoning: Commercial, CMU-1

Adjacent Land Use and Zoning: Commercial and Single-Family, CMU-3 and R-6

Overall Compatibility: This requested use is not compatible with the future land use description/intent, form & location characteristics, zoning notes, and existing, adjacent land use and zoning.

3. Degree of Change Map



Red polygon denotes the proposed site in Degree of Change area. The Degree of Change is Accelerate.

4. Degree of Change Description

Accelerate areas rely on a mix of primarily private and philanthropic resources along with some public resources to intensify the existing pattern of a place.

The proposed application is a private investment. The new development will be an impedement to promoting pedestrainoriented infill development.

- 5. Objectives/Actions Consistent with Goal 1, Complete, Cohesive, Communities: N/A
- 6. Pertinent Sections of Memphis 3.0 that Address Land Use Recommendations: N/A Consistency Analysis Summary

The applicant is seeking a variance to allow convenience store with gas sales in CMU-1 zoning district.

This requested use is not compatible with the future land use description/intent, form & location characteristics, zoning notes, and existing, adjacent land use and zoning.

Staff Report SUP 2024-0015 July 11, 2024 Page 18

The proposed application is a private investment. The new development will be an impedement to promoting pedestrainoriented infill development.

Based on the information provided, the proposal is $\underline{\mathsf{NOT}\ \mathsf{CONSISTENT}}$ with the Memphis 3.0 Comprehensive Plan.

MAILED PUBLIC NOTICE

32 Notices Mailed on 03/14/2024.



City Hall - 125 N. Main Street, Suite 468 - Memphis, Tennessee 38103

NOTICE OF PUBLIC HEARING

You have received this notice because you own or reside on a property that is near the site of a land use application filed with the Division of Planning and Development. The **MEMPHIS & SHELBY COUNTY LAND USE CONTROL BOARD** will hold a Public Hearing on the following application, pursuant to Sub-Section 9.3.4A of the Memphis & Shelby County Unified Development Code:

CASE NUMBER: SUP 2024-015

LOCATION: 4471 s Third Street

(SEE SITE PLAN ON REVERSE SIDE)

APPLICANT: Fayez 3rd Inc.

REQUEST: Special Use Permit to allow a convenience store with gas pumps in the Commercial Mixed Used-1

(CMU-1) District.

THE LAND USE CONTROL BOARD PUBLIC MEETING WILL BE HELD:

DATE: Thursday, Aprill 11, 2024

TIME: 9:00 AM

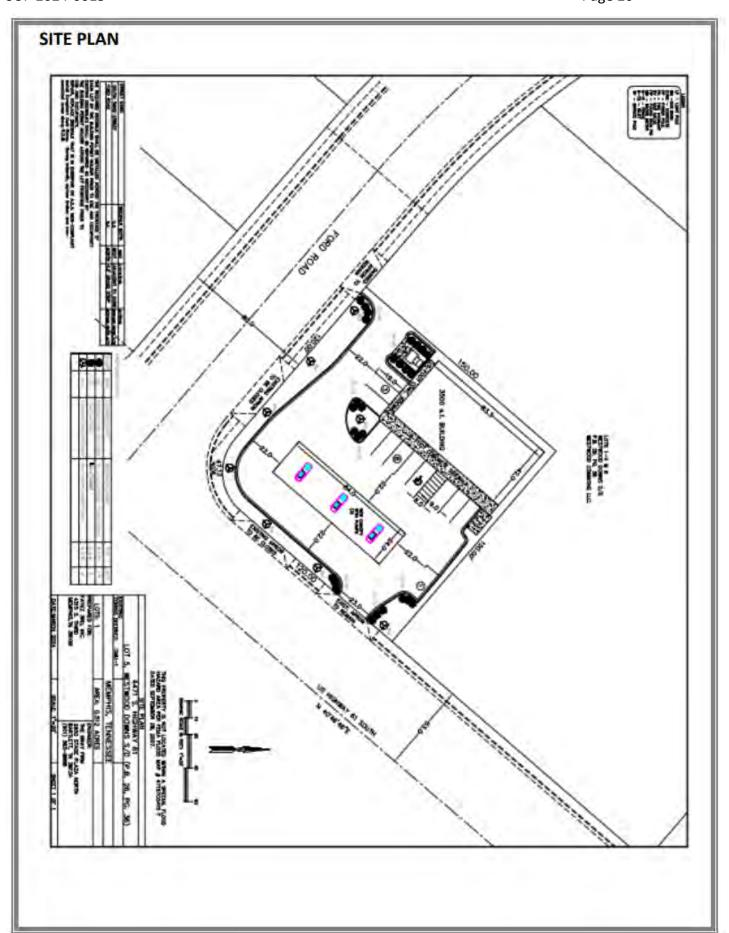
LOCATION: Council Chambers on the First Floor of City Hall, 125 N. Main Street

During the public hearing, the Board may approve or reject this item or hold the item for a public hearing at a subsequent Board meeting.

During the public hearing, the Board may recommend the approval or rejection of this item or hold the item for a public hearing at a subsequent Board meeting. For this case, the Board will make a **recommendation** to the legislative body; the legislative body will take final action at a later date.

Please note the Board may place this item on the <u>Consent Agenda</u>, which is considered at the beginning of the Board meeting. No individual public hearing will be held, nor will the Board debate items on the Consent Agenda unless a member of the audience, staff or Board requests that the item be removed from the Consent Agenda.

You are not required to attend this hearing, although you are welcome to do so if you wish to speak for or against this application. You may also contact Mahsan Ostadnia at mahsan.ostadnia@memphistn.gov or (901) 636-7181 to learn more about the proposal and/or to submit a letter of support or opposition no later than **Wednesday**, **April 03**, **2024**, at **8** AM.




SIGN AFFIDAVIT

AFFIDAVIT

Shelby County State of Tennessee

I, HEF DhALLAH MUSIC being duly sw		
on the _/5_ day of	20_4_, I posted Public N	otice Sign(s)
pertaining to Case No. Suf 2024-015 at _	4471 H16HWOJ 61	
providing notice of a Public Hearing before to		
Land Use Control Board		
Board of Adjustment		
Memphis City Council		
Shelby County Board of Commission	ners	
for consideration of a proposed land use	action, a photograph of said s	ign(s) being
attached hereon and a copy of the sign po	urchase receipt or rental contri	act attached
hereto.		
1		
1	07-02.	- 24
Owner, Applicant or Representative		- 24
Owner, Applicant or Representative State of Mississippi Courty for Subscribed and sworn to before me this		, 2024
State of Mississippin Courty of		_, 20 <u>24</u>
State of Mississippin Courty of		_, 20 <u>24</u>
State of Mississippin Courty of Subscribed and sworn to before me this 2		_, 20 <u>24</u>
State of Missingriphi Courty - 2 Subscribed and sworn to before me this _2 Notary Public		



APPLICATION



Record Summary for Special Use Permit

Record Detail Information

Record Type: Special Use Permit

Record Status: Processing

Opened Date: March 6, 2024

Record Number: SUP 2024-015

Expiration Date:

Record Name: Lot 5, Westwood Downs Subdivision. 4471 S. Third

Description of Work: SUP for Convenience store with gas sales in CMU-1 zoning district

Parent Record Number:

Address:

4471 S THIRD ST, MEMPHIS 38109

Owner Information

Primary

Owner Name

FAYEZ 3RD INC

Owner Address

Owner Phone

4315 3RD ST, MEMPHIS, TN 38109

Parcel Information

075147 00014

Data Fields

PREAPPLICATION MEETING

Name of DPD Planner Date of Meeting

Pre-application Meeting Type

GENERAL PROJECT INFORMATION

Application Type

Chip Saliba 01/10/2024

Phone

New Special Use Permit (SUP)

Page 1 of 3

SUP 2024-015

GENERAL PROJECT INFORMATION

List any relevant former Docket / Case Number(s) related to previous applications on this site

Is this application in response to a citation, stop work order, or zoning letter

If yes, please provide a copy of the citation, stop work order, and/or zoning letter along with any other relevant information

APPROVAL CRITERIA

A) The project will not have a substantial or undue adverse effect upon adjacent property, the character of the neighborhood, traffic conditions, parking, utility facilities and other matters affecting the public health, safety, and general welfare

B) The project will be constructed, arranged and operated so as to be compatible with the immediate vicinity and not interfere with the development and use of adjacent property in accordance with the applicable district regulations

UDC Sub-Section 9.6.9C

UDC Sub-Section 9.6.9D UDC Sub-Section 9.6.9E

UDC Sub-Section 9.6.9F GIS INFORMATION

Case Layer

Central Business Improvement District

Class

Downtown Fire District Historic District Land Use

Municipality

Overlay/Special Purpose District

Zoning State Route

Lot Subdivision

Planned Development District Wellhead Protection Overlay District n/a

No

n/a

The site is currently developed as a self service car wash. The proposed use will utilize existing infrastructure in place for the current development.

This corner location will be compatible with surrounding uses and represent a more appropriate use for the location than the current self service car wash.

All existing infrastructure is in place to serve this proposed development.

Agreed.

This project will be in conformance with all

applicable UDC standards.

Agreed.

No

No

MEMPHIS

CMU-3

No

SUP 2024-015 Page 2 of 3

44

tion					
e Item	Quantity	Fees	Status	Balance	Date Assessed
	1	500.00	INVOICED	0.00	03/06/2024
	1	13.00	INVOICED	0.00	03/06/2024
	pecial Use Permit Fee - acres or less (Base Fee) credit Card Use Fee (.026	pecial Use Permit Fee - 1 acres or less (Base Fee) credit Card Use Fee (.026 1	pecial Use Permit Fee - 1 500.00 acres or less (Base Fee) credit Card Use Fee (.026 1 13.00	ee Item Quantity Fees Status pecial Use Permit Fee - 1 500.00 INVOICED acres or less (Base Fee)	pecial Use Permit Fee - 1 500.00 INVOICED 0.00 acres or less (Base Fee) credit Card Use Fee (.026 1 13.00 INVOICED 0.00

Total Fee Invoiced: \$513.00 Total Balance: \$0.00

Payment Information

Payment Amount Method of Payment \$513.00 Credit Card

Page 3 of 3 SUP 2024-015

OWNER AFFIDAVIT



City Hall - 125 N. Main Street, Suite 468 - Memphis, Tennessee 38103 - (901) 636-6619

Property Owner's Affidavit

Memphis and Shelby County Unified Development Code Section 12.3.1

OWNER: Includes the holder of legal title as well as holders of any equitable interest, such as trust beneficiaries, contract purchasers, option holders, lessees under leases having an unexpired term of at least ten years, and the like. Whenever a statement of ownership is required by the Memphis and Shelby County Unified Development Code, full disclosure of all legal and equitable interest in the property is required. Memphis and Shelby County Unified Development Code Section 12.3.1.

1. <u>H</u>	(Print Name) (Sign Name), state that I have read the definition of
"Ow	ner" as outlined in the Memphis and Shelby County Unified Development Code Section 12.3.1 and hereby state
that	(select applicable box):
	I am the owner of record as shown on the current tax rolls of the county Assessor of Property; the mortgage
	holder of record as shown in the mortgage records of the county Register of Deeds; purchaser under a land
	contract; a mortgagee or vendee in possession; or I have a freehold or lesser estate in the premises
	I have charge, care or control of the premises as trustee, agent, executor, administrator, assignee, receiver, guardian or lessee (and have included documentation with this affidavit)
of th	e property located at 4H7153Rd ST MEMPHis TN 38107
and	further identified by Assessor's Parcel Number
for v	hich an application is being made to the Division of Planning and Development.
11	In the year of 2005 NOTARY PUBLIC NOTO COUNTY

LETTER OF INTENT

The Bray Firm

Telephone 901-383-8668 2950 Stage Plaza North Bartlett, Tennessee 38134

March 6, 2024

Brett Ragsdale Memphis and Shelby County Division of Planning and Development 125 North Main Street Memphis, Tennessee 38103

RE: Special Use Permit for C-store with gasoline sales in the CMU-1 zoning district 4471 S. Highway 61 Memphis, Shelby County, Tennessee

Mr. Ragsdale:

Please find attached an application to permit a C-store with gasoline sales in the CMU-1 zoning district on the above captioned property at the northwest corner of Highway 61 and Ford Road. The site is currently developed as a self service car wash but the owner will replace the existing improvement and develop the site per the attached site plan. The site will comply with all regulations of the current UDC. The two aprons closest to the intersection will be closed with curb, gutter, and sidewalk.

Thank you for considering this request. If you have any questions or need any additional information, please feel free to call.

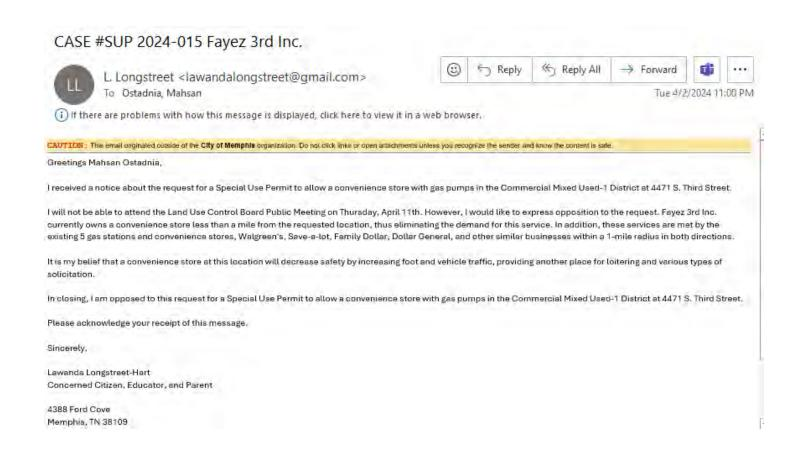
Sincerely,

David Gean Bray, P.E.

LETTERS RECEIVED

Twelve letters of opposition were received at the time of completion of this report and have subsequently been attached.





Neighborhood Opposition List to the special permit No. at the corner of FORD D And S THIRD ST



Good morning everyone

I have here a petition

From some of the residents

Showing a big concern and opposition against the special permit for the corner and ford d and third st for the new gas station to come And this is some that I was able to gather on short notice and I'm sure if I have more time I'll be able to prove more residents that will oppose this permit.

We have gas station all over the street more then 20 gas stations and we want a change something that would help the community In the long haul.

We don't want another gas station selling our kids vape products and alcohol. We are fed up with them making money on from selling our kids alcohol and cigarettes and the products.

Also our church is right by the land

And we would like to be heard and we are not against that would improve our community not drag it down.

Thank you so much and we hope

You help keep our community safe and prosperous.

LUCB: Opposed to Approval of SUP 2024-014 AND SUP 2024-015



I am contacting you to express my opposition to two (2) proposed projects that are coming before the Land Use Control Board on Thursday April 11: SUP 2024-014 AND SUP 2024-015. Both projects, within blocks of each other on South Third Street in Westwood, 38109, would cause irreparable harm to the neighborhood if approved, because both projects propose installing and operating gas pumps.

These proposals, if approved, would overburden the Westwood community with gas stations within an extremely small 2 mile radius, and would join these gas stations: 1) 4041 S Third, 2) 4126 Horn Lake Road, 3) 4124 S Third, 4) 4355 S Third, 5) 4670 S. Third, 6) 4675 S. Third, 4691 Horn Lake Road. For a community with an aging demographic that is already wrestling with environmental, economic, and equity disparities, approving these projects with additional adverse levels of benzene and ozone damaging emissions would only benefit the proprietors and provide no health, safety or economic value to the community it is proposed to reside in, not to mention heightened possibilities of trespassing and loitering, noise, Cypress Creek groundwater runoff impact, loss of property value, and traffic concerns.

If needed, I welcome the opportunity to discuss these concerns and my opposition with you in greater detail.

Thank you for your attention.

OPPOSE SUP 2024-014 AND SUP 2024-015 TODAY!



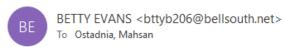


CAUTION: This email originated outside of the City of Memphis organization. Do not click links or open attachments unless you recognize the sender and know the content is safe.

I vote NO! Randall Wordlaw

Thank you! Sent from my iPhone

Gas Station Permits





Wed 4/10/2024 1:24 PM

i) If there are problems with how this message is displayed, click here to view it in a web browser.

CAUTION: This email originated outside of the City of Memphis organization. Do not click links or open attachments unless you recognize the sender and know the content is safe.

I am a member of The Westwood Neighborhood Assn. I am sending this message to oppose permits SUP 2024-014 and SUP 2024-015 in our community! from AT&T Yahoo Mail for iPhone

Expansion of gas station in Westwood

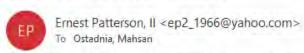




CAUTION: This email originated outside of the City of Memphis organization. Do not click links or open attachments unless you recognize the sender and know the content is safe.

I have been a resident in Westwood since 1971. I have seen Westwood go through many changes but a gas station we DO NOT NEED. How about putting a police sub station at the corner of Ford Road and Third Street or at the corner of Western Park and Third Street. Let our community know that help is just around the corner.

Concerned Westwood Resident





if there are problems with how this message is displayed, click here to view it in a web browser.

CAUTION: This email originated outside of the City of Memphis organization. Do not click links or open attachments unless you recognize the sender and know the content is safe.

I want to voice my opinion on NOT allowing proposed (2) new gas stations being built. We have enough convenience/gas stations in our area. *(1)The carwash current owner needs to sell it, to a potential buyer, if their not going to maintain it. (2) The 3rd/Western Park location shouldn't be populated with another corner store as well.*

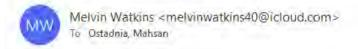
My family have been a residents since 1972; I myself purchased a home in Westwood in 2003. I asking YOU to not allow these locations to convert to gas stations and convenience stores.

Thanking you in advance,

Ernest M Patterson II 4455 Deerland St Memphis TN 38109

Yahoo Mail: Search, Organize, Conquer

Gas Station In Westwood





CAUTION: This email originated outside of the City of Memphis organization. Do not click links or open attachments unless you recognize the sender and know the content is safe.

My name is Melvin Watkins. I am the pastor of Mt. Vernon Baptist Church-Westwood, Board Chair of Uplift Westwood CDC, and President/CEO of Westwood Manor senior affordable apartments in Westwood.

I join my voice with the community and say NO to more gas stations/convenient stores in Westwood.

The current are not clean, they attract ongoing commotion, no community members are represented in the hiring practices, the restrooms are usually disgusting, vulgar music is often played over the speaker systems within these stores. In addition to this, my understanding is that these stores have made no contributions to any schools or positive activities in the community. We say NO!

Grateful,
Pastor Melvin Watkins

SUP 2024-014 2024 015





i If there are problems with how this message is displayed, click here to view it in a web browser.

CAUTION: This email originated outside of the City of Memphis organization. Do not click links or open attachments unless you recognize the sender and know the content is safe.

Good afternoon,

Please let me know if I can pull up an agenda for the Land Use Control Boad's meeting on tomorrow.

Thank you, Olor W. Hughes, President Westwood Neighborhood Association, Inc.

Oppose new Westwood gas station



CAUTION: This email originated outside of the City of Memphis organization. Do not click links or open attachments unless you recognize the sender and know the content is safe.

Good morning Ostadnia,

This is to inform you that I am in opposition to ANY and ALL permits to place additional service/gas stations in the Westwood area, most specifically along Third Street.

These stations have the potential to become areas of concern for illicit activity, loitering, and etc.

They do not add value to our community, nor do the owners of these businesses participate in any vital or substantial way in our community.

Please let the record show that I vehemently oppose the permit to add this or any other service/gas station in the Westwood area.

Thank you in advance for your time.

Kind regards,

PjLee

Westwood gas stations





CAUTION: This email originated outside of the City of Memphis organization. Do not click links or open attachments unless you recognize the sender and know the content is safe.

Hello,

My name is Jody Callahan, and I'm working on a story for the Daily Memphis about the proposed gas stations in the Westwood area (SUP 2024-014 and 015). I understand these may be held for a month, but I wondered if I could give you a call Wednesday morning to chat about these? Many thanks...



Record Summary for Special Use Permit

Record Detail Information

Record Type: Special Use Permit Record Status: Processing

Opened Date: March 6, 2024

Record Number: SUP 2024-015 Expiration Date:

Record Name: Lot 5, Westwood Downs Subdivision. 4471 S. Third

Description of Work: SUP for Convenience store with gas sales in CMU-1 zoning district

Parent Record Number:

Address:

4471 S THIRD ST, MEMPHIS 38109

Owner Information

Primary Owner Name

Y FAYEZ 3RD INC

Owner Address Owner Phone

4315 3RD ST, MEMPHIS, TN 38109

Parcel Information

075147 00014

Data Fields

PREAPPLICATION MEETING

Name of DPD Planner

Date of Meeting

Pre-application Meeting Type

Chip Saliba
01/10/2024

Pre-application Meeting Type

Phone

GENERAL PROJECT INFORMATION

Application Type New Special Use Permit (SUP)

Page 1 of 3 SUP 2024-015

GENERAL PROJECT INFORMATION

List any relevant former Docket / Case Number(s) related to previous applications on this site

Is this application in response to a citation, stop work order, or zoning letter

If yes, please provide a copy of the citation, stop work order, and/or zoning letter along with any other relevant information

APPROVAL CRITERIA

A) The project will not have a substantial or undue adverse effect upon adjacent property, the character of the neighborhood, traffic conditions, parking, utility facilities and other matters affecting the public health, safety, and general welfare

B) The project will be constructed, arranged and operated so as to be compatible with the immediate vicinity and not interfere with the development and use of adjacent property in accordance with the applicable district regulations

UDC Sub-Section 9.6.9C

UDC Sub-Section 9.6.9D UDC Sub-Section 9.6.9E

UDC Sub-Section 9.6.9F

GIS INFORMATION

Case Layer
Central Business Improvement District

Class

Downtown Fire District

Historic District Land Use

Overlay/Special Purpose District

Zoning State Route

Municipality

I of

Subdivision

Planned Development District

Wellhead Protection Overlay District

n/a

No

n/a

The site is currently developed as a self service car wash. The proposed use will utilize existing infrastructure in place for the current development.

This corner location will be compatible with surrounding uses and represent a more appropriate use for the location than the current self service car wash.

All existing infrastructure is in place to serve this proposed development.

Agreed.

This project will be in conformance with all applicable UDC standards.

Agreed.

No -No -

MEMPHIS

-

CMU-3

---No

Page 2 of 3 SUP 2024-015

Fee Information						
Invoice #	Fee Item	Quantity	Fees	Status	Balance	Date Assessed
1543464	Special Use Permit Fee - 5 acres or less (Base Fee)	1	500.00	INVOICED	0.00	03/06/2024
1543464	Credit Card Use Fee (.026 x fee)	1	13.00	INVOICED	0.00	03/06/2024

Total Fee Invoiced: \$513.00 Total Balance: \$0.00

Payment Information

Payment Amount Method of Payment \$513.00 Credit Card

Page 3 of 3 SUP 2024-015

City Hall - 125 N. Main Street, Suite 468 - Memphis, Tennessee 38103 - (901) 636-6619

Property Owner's Affidavit

Memphis and Shelby County Unified Development Code Section 12.3.1

OWNER: Includes the holder of legal title as well as holders of any equitable interest, such as trust beneficiaries, contract purchasers, option holders, lessees under leases having an unexpired term of at least ten years, and the like. Whenever a statement of ownership is required by the Memphis and Shelby County Unified Development Code, full disclosure of all legal and equitable interest in the property is required. Memphis and Shelby County Unified Development Code Section 12.3.1.

Deve	ophien Code Section 12.5.1.
I, <u>H</u> ¿	(Print Name) (Sign Name), state that I have read the definition of
"Own	er" as outlined in the Memphis and Shelby County Unified Development Code Section 12.3.1 and hereby state
that (select applicable box):
	I am the owner of record as shown on the current tax rolls of the county Assessor of Property; the mortgage holder of record as shown in the mortgage records of the county Register of Deeds; purchaser under a land contract; a mortgagee or vendee in possession; or I have a freehold or lesser estate in the premises
	I have charge, care or control of the premises as trustee, agent, executor, administrator, assignee, receiver, guardian or lessee (and have included documentation with this affidavit)
	e property located at <u>UM 71 5 3 Rd 5 T</u> <u>MEMP h is TW 38 10 9</u> urther identified by Assessor's Parcel Number,
	hich an application is being made to the Division of Planning and Development.
Subs	cribed and swom to (or affirmed) before me this OF MSS is day of March in the year of 3034 NOTARY PUBLIC ID No. 291644 Commission Expires June 24, 2025 My Commission Expires

The Bray Firm

Telephone 901-383-8668 2950 Stage Plaza North Bartlett, Tennessee 38134

March 6, 2024

Brett Ragsdale Memphis and Shelby County Division of Planning and Development 125 North Main Street Memphis, Tennessee 38103

RE: Special Use Permit for C-store with gasoline sales in the CMU-1 zoning district 4471 S. Highway 61
Memphis, Shelby County, Tennessee

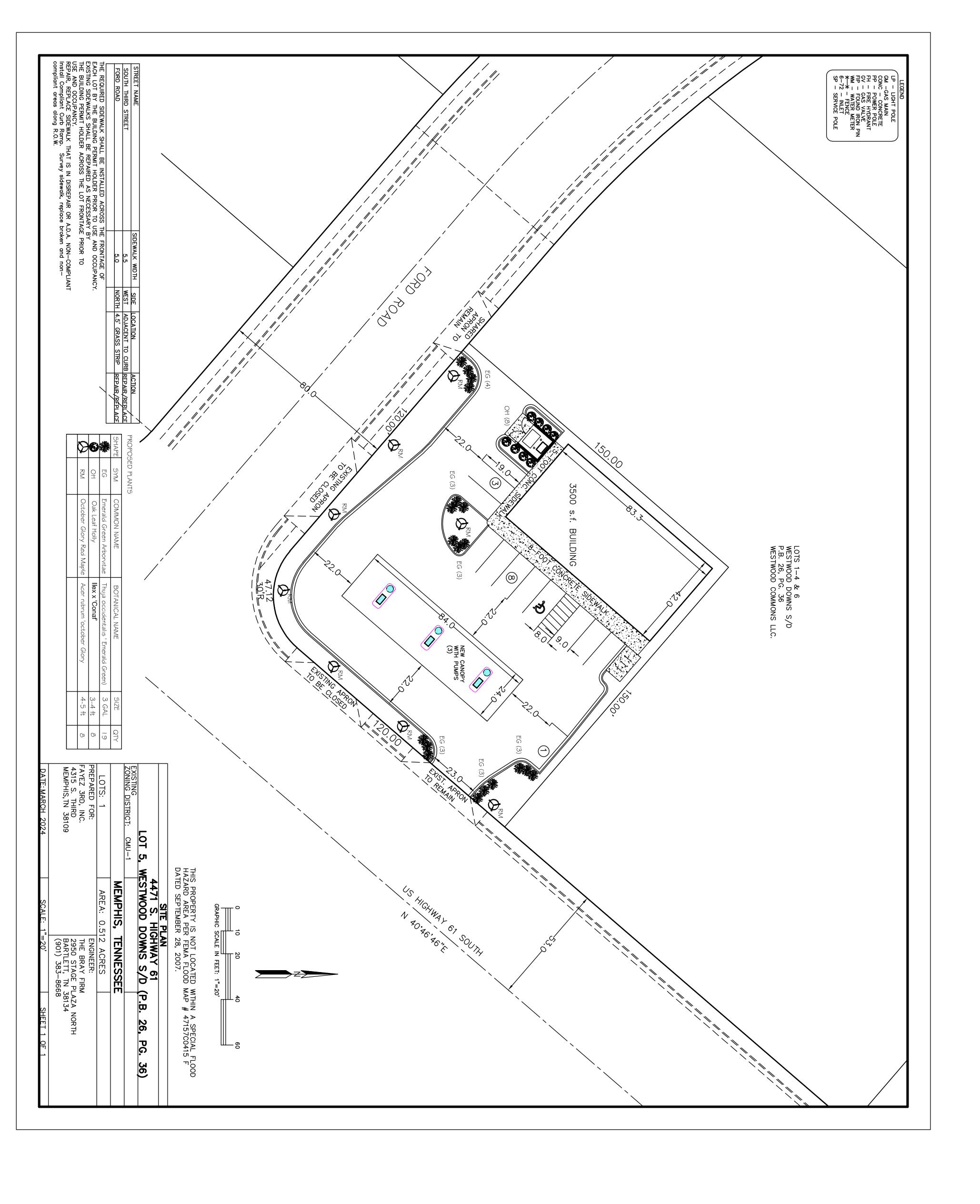
Mr. Ragsdale:

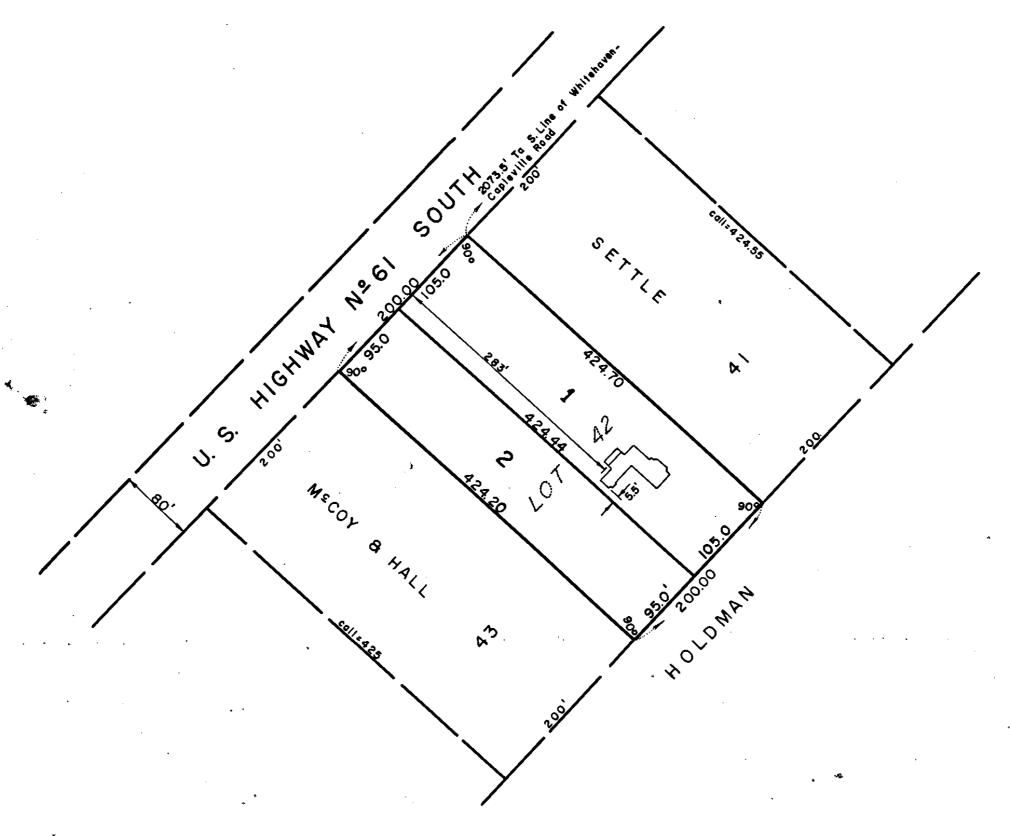
Please find attached an application to permit a C-store with gasoline sales in the CMU-1 zoning district on the above captioned property at the northwest corner of Highway 61 and Ford Road. The site is currently developed as a self service car wash but the owner will replace the existing improvement and develop the site per the attached site plan. The site will comply with all regulations of the current UDC. The two aprons closest to the intersection will be closed with curb, gutter, and sidewalk.

Thank you for considering this request. If you have any questions or need any additional information, please feel free to call.

Sincerely,

David Gean Bray, P.E.





STATE OF TENNESSEE COUNTY OF SHELBY

We, the undersigned, Meal Holdman and wife, Mae Holdman, owners of the property shown hereon, hereby adopt this as our plan of subdivision and dedicate the streets as shown to the public use forever. We hereby certify that we are the cumers, duly authorized so to act, and that said property is not encumbered by any taxes which have become due and payable.

STATE OF TRIBUESSEE COUNTY OF SHELBY

Before me, the undersigned, a Netary Public in and for the said State and County at Memphis, duly commissioned and qualified personally appeared Neal Holdman and wife, Mae Holdman, the within named bargainors with whom I am personally acquainted and who upon their cathe acknewledged that they executed the foregoing instrument for the purpose therein contained. in witness whereof, I have hereunte set my hand and affixed my hotarial Seal at my office in . 1%2. Mamphis, this the

Notary Public. sempiasion expires

CERTIFICATE OF SURVEY:

This is to certify that we have surveyed the property shown hereon designated Brenda Kay Subdivision; that this plan correctly represents the survey thereof; and, that we have designed all storm water drainage therein to assure that neither said subdivision nor adjoining property will be damaged by flood water by reason of change in topography or character of land use affecting the velocity and volume of water entering or leaving same.

Tennessee Certificate No. 2026

The minimum setback from street to building line shall meet the approval of the Shelby County building department.

STATE OF TENNESSEE COUNTY OF SHELBY

We, the undersigned, Matienal Burial Insurance Company, mortgages of the property shown hereon, hereby adopt this as our plan of subdivision and dedicate the streets as shown to the public use forever. We hereby certify that we are the mortgages, duly authorized so to act, and that said property is not encumbered by any taxes which have become due and payable.

NATIONAL BURLAL INSURANCE COMPANY

* Panol B Maxwell

STATE OF TENNESSEE

COUNTY OF SHELBY

Before me, the undereigned, a Notary Public in and for the said State and County at Memphis, duly commissioned and qualified, personally appeared Cort 6. Marcuell , with whom I am personally acquainted and who upon his eath acknowledged himself to be Vice President of National Burial Engagest being authorized so to executed the foregoing instrument for the purpose therein contained by subscribing the name of National and American to the purpose therein contained by subscribing the name of National and American therein the purpose therein contained by subscribing the name of National and American therein the purpose therein contained by subscribing the name of National and American therein the purpose therein contained by subscribing the name of National and American therein the purpose the purpose the purpose the purpose the purpose therein the purpose the , with whom I am personally acquainted of National Burial Insurance being authorized so to-Burial insurance Company by himself as Vice President. In set my hand and affixed my Motarial Seal at my office in Memphis, this the . In witness whereof, I have becaunts 1%2.

Notary Public. My commission expires 124 APPROVED OF MEMPHIS AND SHELBY COUNTY PLANNING COMMISSION

APPROVED BY SHELBY COUNTY COMMISSIONERS

STATE OF TENNESSEE COUNTY OF SHELHY

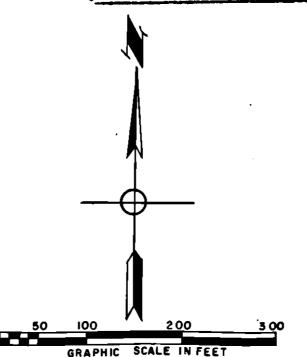
Filed for registration

in Note Book No. Record Book No.

and was recorded

e clock . M. and noted 1962 in

Register.



KAY SUBDIVISION BRENDA

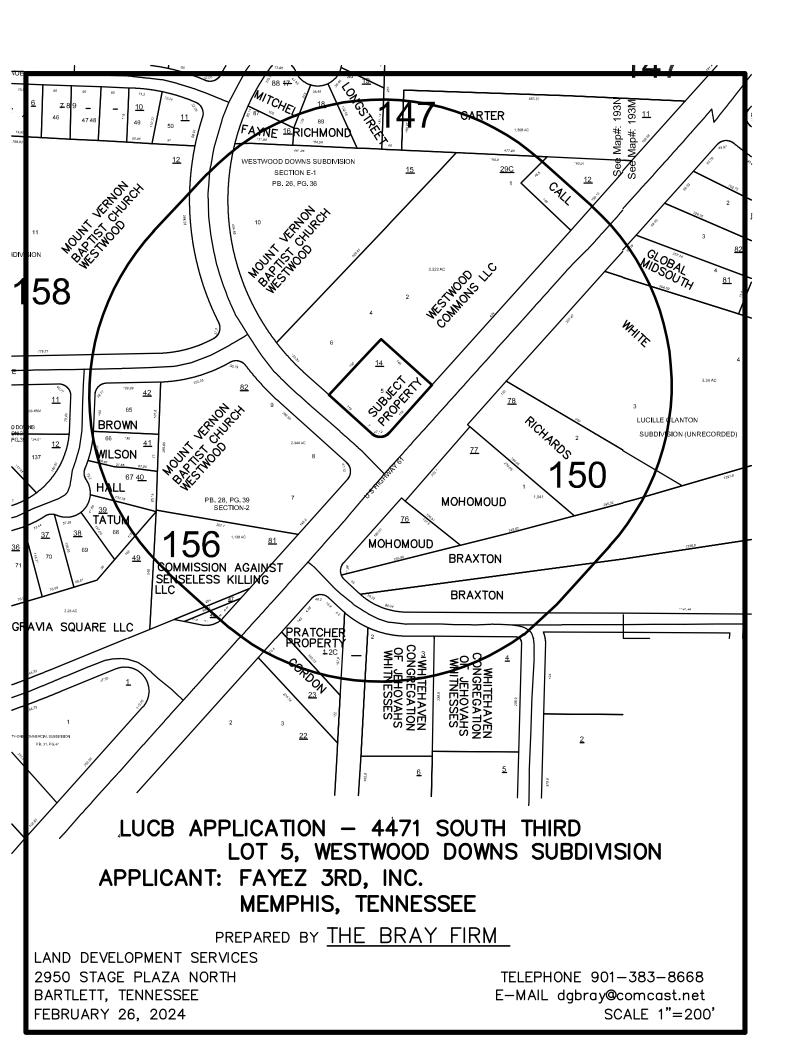
(A RE-SUBDIVISION OF LOT 42 - ADDITION TO WESTWOOD SUBDIVISION)

SHELBY COUNTY, TENNESSEE JULY, 1962 SCALE: |" =100

RICHARDSON ENGINEERING COMPANY

SECOND ADDITION			the first the second of the se
	STEPHEN L. WELSH	STATE OF TENNESSEE	
CHICKASAW) TO THE LAGE SUBDIVISION	WELSH	COUNTY OF SHELBY	rtgage Company, mortgages of the property shown hereon, ubdivision and dedicate the streets as shown to the public
391.54 S89°-01'-39"E	519.82 \$880-41'-13"E	/#: 64 /	TO THE DESCRIPTION OF THE PROPERTY OF THE PROP
310.12 5 89° 01'-39"E	131,22 388.60	use forever. We hereby certify the that said property is not encumber	ed by any taxes which have become due and payable.
WE STATE OF THE SET OF	WENT ST.	SCHUMACHER MORTGAGE COMPANY	
60 (33 (5.0 (5.0 (5.0 (7.0 (7.0		By arnold with	ortgages Attest Tul . Aucov
		STATE OF TENNESSEE	
		COUNTY OF SHELBY	for the said State and County at Memphis, duly occurrissioned
1 - T- 12 1 1 1 1 1 1 1 1 1 1 1 1 1 1 1 1 1 1		and amalified Dersonally appeared //k//0//////	of Schumacher Mortgage Company, the
EN PORTER TO THE PROPERTY OF T	Yes See / / / /	mon his oath admortedged nimself	President being authorized so to do, executed
	\ \\ \\ \\ \\ \\ \\ \\ \\ \\ \\ \\ \\ \	Company by himself as Vice Resident affixed my Notarial Seal at my office in Memphis,	
THE DATE OF THE BEAT OF THE PARTY OF THE PAR			(. 12 ic/2 ! !
Д 10 10 00 00 00 00 00 00 00 00 00 00 00		Juant Factibell Noter	Public. My commission expires Upuil 8, 1962
	STATE OF TENE	VISSIE U	
			roperty shown hereon, hereby adopt this as our plan of
PARKROSE TO STATE TO STATE OF THE PARKET OF	We the under subdivision a	and dedicate the streets as shown hereon to the public used so to act, and that said property is not encumbered	se forever. We hereby certify that we are the mortgages, by any taxes which have become due and payable.
AVENUE	900		
152.35 AL 0 300 OF REPORT OF THE PROPERTY OF T		RS NATIONAL BANK	Attoot Stoweaks.
	30 John Co		· ·
	STATE OF TENUESSEE COUNTY OF SHELEY		
			th acknowledged bimself to be the total secured being authorized so to do, executed
S S S S S S S S S S S S S S S S S S S		the within memod bargainer, and that we should the next	se of said bank by himself as Vice President
	In witness whereof, I have hereum	20 804 Wh Burnt Give man-	
	/ / D.P. Ranse	Hotary Public. Hy commission	* expires 15/9/4
167.07	STATE OF TENNESSEE COUNTY OF SHELET	, A	
167.93 162.87 69.06 330.80 \$ 89 °- 05'-29' E 52.12		toalf Jr., Harry E. Schadt Jr., and George H. Priddy, ex	mers of the property shown hereon, hereby adopt this as
L VELMA THOMPSON	LOT 10 ZONED R-4A our plan of subdivision and dedic	party is not enounbered by any tames which have become	be and payable.
NOTE:	BEARINGS AS SHOWN	owner. Han E. School & V. Over	er. George H. Friddy omer.
ARE R	ELATIVE ONLY.		. 0
],	COUNTY OF SHELET		Dehent E Hetaelf Ir. Repry E. Schadt &
	Before me, the undersigned, a Note	ary Public, in and for said State and County at Memphis, thin named bargainors with whom I am personally acquaint	personally appeared Robert M. Metcalf Jr., Harry E. Schadt of and who upon their caths acknowledged that they executed because set my hand and Noterial Seal at my office in
· · ·	the foregoing instrument for the Mamphis, this the	purpose share in committee in the same in	SLOUBED SOL MA DEDG SEG BRANCHES SART OF MA AND MA
		$m{A}$	
	Wathing as I. Di	Sololi Botary Public. My commission cupir	July 7 1964
	Sathanne U. De	STATE OF TENNESSEE	July 7, 1767
STATE OF TENNESSEE COUNTY OF SHELDY	Sathanne V. De	STATE OF TENNESSEE COUNTY OF SHELBY	rs of the property shows hereon, hereby adopt this as our
COUNTY OF SHELDY ' We, the undersigned, Guaranty Mortgage and Trust Compa	y, senere of the property about hereon, hereby edopt this shown hereon to the public use forever. We hereby	STATE OF TENNESSEE COUNTY OF SHELBY We, the undersigned, The Downtowner Corporation, came plan of subdivision and dedicate the streets as shown	
COUNTY OF SHELDY ' We, the undersigned, Guaranty Mortgage and Trust Compassas our plan of subdivision and dedicate the streets as certify that we are the emers, duly authorized as to	MA. SHIRES OF SEA AND ADDRESS	STATE OF TENNESSEE COUNTY OF SHELBY	rs of the property shows hereon, hereby adopt this as our hereon to the public use forever. We hereby certify that
COUNTY OF SHELDY ' We, the undersigned, Guaranty Mortgage and Trust Compage as our plan of subdivision and dedicate the streets as	shows hereon to the public use forever. We hereby not, and that said property is not ensumbared by any taxes	STATE OF TENNESSEE COUNTY OF SHELBY Be, the undersigned, The Downtowner Corporation, came plan of subdivision and dedicate the streets as shown we are the emers, duly authorized so to ast, and the become due and payable. THE DOWNTOWNER CORPORATION	rs of the property shows hereon, hereby adopt this as our hereon to the public use forever. We hereby certify that a said property is not encumbered by any taxes which have
'We, the undersigned, Guaranty Mortgage and Trust Comparas our plan of subdivision and dedicate the streets as certify that we are the empers, duly authorized as to which have become due and payable.	MA. SHIRES OF SEA AND ADDRESS	STATE OF TENNESSEE COUNTY OF SHELBY So, the undersigned, The Downtowner Corporation, came plan of subdivision and dedicate the streets as shown we are the owners, duly authorized so to ast, and the become due and payable. THE DOWNTOWNER CORPORATION Atte	rs of the property shows hereon, hereby adopt this as our hereon to the public use forever. We hereby certify that
We, the undersigned, Guaranty Mortgage and Trust Compass our plan of subdivision and dedicate the streets as certify that we are the emers, duly authorized as to which have become due and payable. GUARANTI MORTGAGE AND THEST COMPANY By STATE OF TENNESSEE	shows hereon to the public use forever. We hereby not, and that said property is not ensumbared by any taxes	STATE OF TENNESSEE COUNTY OF SHELBY Be, the undersigned, The Downtowner Corporation, came plan of subdivision and dedicate the streets as shown we are the emers, duly authorized so to ast, and the become due and payable. THE DOWNTOWNER CORPORATION	rs of the property shows hereon, hereby adopt this as our hereon to the public use forever. We hereby certify that a said property is not encumbered by any taxes which have
We, the undersigned, Guaranty Mortgage and Trust Competes as our plan of subdivision and dedicate the streets as certify that we are the emers, duly authorized as to which have become due and payable. GUARANTE MORTGAGE AND THESE COMPANY STATE OF TENNESSEE COUNTY OF SHELLEY	shows hereon to the public use forever. We hereby est, and that said property is not encumbered by any tames acres. Hatharine U. Bigelow.	STATE OF TENNESSEE COUNTY OF SHELBY So, the undersigned, The Downtowner Corporation, came plan of subdivision and dedicate the streets as shown we are the owners, duly authorized so to ast, and the become due and payable. THE DOWNTOWNER CORPORATION Atte O. F. Mathews, President. STATE OF TENNESSEE COUNTY OF SHELBY	rs of the property shows hereon, hereby adopt this as our hereon to the public use forever. We hereby certify that said property is not encumbered by any taxes which have Local Holder, Secretary.
We, the undersigned, Guaranty Mortgage and Trust Compass our plan of subdivision and dedicate the streets as certify that we are the emers, duly authorized as to which have become due and payable. GUARANTI MORTGAGE AND THEST COMPANY By STATE OF TENNESSEE COUNTY OF SHELEY Before me, the undersigned, a Motory Public, in and for	shows hereon to the public use forever. We hereby est, and that said property is not encumbered by any tames attest. Hatharine U. Bigelow. The said State and County at Hamphia, only commissioned by with whom I am personally acquainted, and who upon	STATE OF TENNESSEE COUNTY OF SHELBY So, the undersigned, The Downtowner Corporation, came plan of subdivision and dedicate the streets as shown we are the emerc, duly entherized so to ast, and the become due and payable. THE DOWNTOWNER CORPORATION Atta Of TENNESSEE COUNTY OF SHELBY Before me, the undersigned, a Notary Public in and for	rs of the property shows hereon, hereby adopt this as our hereon to the public use forever. We hereby certify that said property is not encumbered by any taxes which have Loel Holder, Secretary. The said State and County at Mamphis, buly commissioned when I am personally acquainted, and who upon his cath
We, the undersigned, Guaranty Mortgage and Trust Compass our plan of subdivision and dedicate the streets as certify that we are the emers, duly authorized as to which have become due and payable. GUARANTY MORTGAGE AND THEST COMPANY By Outh Mortgage and payable. STATE OF TENNESSEE COUNTY OF SHELEY Before me, the undersigned, a Metery Public, in and found qualified, personally appeared Robert M. Metealf J his outh asknowledged himself to be These President of	shows hereon to the public use forever. We hereby est, and that said property is not encumbered by any tames of the said State and County of Hemphie, only commissioned re, with whom I am personally acquainted, and who upon Guaranty Mortgage and Trust Company, the within named therized so to do, executed the foregoing instrument for	STATE OF TENNESSEE COUNTY OF SHELBY We, the undersigned, The Downtowner Corporation, came plan of subdivision and dedicate the streets as shown we are the essert, duly authorized so to ast, and the become due and payable. THE DOWNTOWNER CORPORATION Atte O. F. Mathews, President. STATE OF TENNESSEE COUNTY OF SHELBY Refere me, the undersigned, a Metary Public in and for and qualified, personally appeared L.F. Mathews, with acknowledged himself to be President of The Downtowner.	rs of the property shown hereon, hereby adopt this as our hereon to the public use forever. We hereby certify that a said property is not encumbered by any taxes which have Local Holder, Secretary. The said State and County at Mamphia, buly commissioned whom I am personally acquainted, and who upon his active Corporation, the within mamed bargainer, and that he are forecoing instrument for the purpose therein contained by
We, the undersigned, Guaranty Nortgage and Trust Compass our plan of subdivision and dedicate the streets as certify that we are the empere, duly authorized as to which have become due and payable. GUARANTE MORTGAGE AND THEST COMPANY By Data Mortgage and Thest Company STATE OF TENNESSEE COUNTY OF SHELEY Before me, the undersigned, a Metery Public, in and for end qualified, personally appeared Robert M. Metealf J his outh asknowledged himself to be When President of bargainath, And that he as such himself being on the purpose therein contained by subscribing therete to	shows hereon to the public use forever. We hereby est, and that said property is not encumbered by any tames of the said State and County at Homphia, fully commissioned re, with whom I am personally sequainted, and who upon Guaranty Hertgage and Trust Company, the within named therized so to do, executed the foregoing instrument for the name of Guaranty Hortgage and States and attested by its Secretary.	STATE OF TENNESSEE COUNTY OF SHELBY So, the undersigned, The Downtowner Corporation, came plan of subdivision and dedicate the streets as shown we are the emers, duly authorized so to ast, and the become due and payable. THE DOWNTOWNER CORPORATION Attack. F. Mathews, President. STATE OF TENNESSEE GOUNTY OF SHELBY Refere me, the undersigned, a Notary Public in and for and qualified, personally appeared L.F. Mathews, with acknowledged himself to be President of The Downtowner such President being authorized so to do, excepted the subscribing thereto the Base of The Downtowner Corporate to be a serious thereto, and attented by its Seerious at the seerious and attented by its Seerious attentions at the seerious attentions	rs of the property shows hereon, hereby adopt this as our hereon to the public use forever. We hereby certify that a said property is not encumbered by any taxes which have to local Holder, Secretary. I the said State and County at Mamphis, buly commissioned whom I am personally acquainted, and who upon his said or Corporation, the within mamed bargainer, and that he are foregoing instrument for the purpose therein contained by pation by himself as President, and counting the perpendict. In witness whereof, I have because set at hand and
We, the undersigned, Guaranty Mortgage and Trust Compass as our plan of subdivision and dedicate the streets as certify that we are the emers, duly authorized as to which have become due and payable. GUARANT MORTGAGE AND THEST COMPANY By GUARANT MORTGAGE AND THEST COMPANY STATE OF TENNESSEE COUNTY OF SHELEY Before me, the undersigned, a Metary Public, in and fo and qualified, personally appeared Robert M. Metalf J his outh asknowledged himself to be these President of bargaings, And that he as such these President being on the purpose therein contained by subscribing therete to self as these Resident, and consing the comporate seal in witness whereof. A have becomes see my hand and af	shows hereon to the public use forever. We hereby est, and that said property is not encumbered by any tames of the said State and County at Homphia, fully commissioned re, with whom I am personally sequainted, and who upon Guaranty Hertgage and Trust Company, the within named therized so to do, executed the foregoing instrument for the name of Guaranty Hortgage and States and attested by its Secretary.	STATE OF TENNESSEE COUNTY OF SHELBY We, the undersigned, The Downtowner Corporation, come plan of subdivision and dedicate the streets as shown we are the owners, duly authorized so to ast, and the become due and payable. THE DOWNTOWNER CORPORATION Atte O. F. Mathews, President. STATE OF TENNESSEE COUNTY OF SHELBY Refere me, the undersigned, a Notary Public in and for and qualified, personally appeared L.F. Mathews, with ecknowledged himself to be President of The Downtowns such President being authorized so to do, exceuted the subscribing thereto the mass of The Downtowner Corpor seel to be affixed thereto, and attested by its Seere affixed my notarial Seal at my effice in Mamphis, Tel	rs of the property shown hereon, hereby adopt this as our hereon to the public use forever. We hereby certify that and property is not encumbered by any taxes which have local Holder, Secretary. The said State and County et Hemphia, duly commissioned whom I am personally acquainted, and who upon his said or Corporation, the within memod bargainer, and that he are softwared by himself as President, and comming the perpendicular. In witness whereof, I have become set in hand and there are the purpose, this the PP and all Mary of
We, the understaned, Guaranty Mortgage and Trust Compares our plan of subdivision and dedicate the streets as certify that we are the emers, duly authorized as to which have become due and payable. GUARANTI MORTGAGE AND THEST COMPANY By HILLY Before me, the understaned, a Metery Public, in and found qualified, personally appeared Robert M. Metealf J his outh asknowledged himself to be When President of bargainsh, and that he as such Misse President being set the purpose therein contained by subscribing therete to self as Name Resident, and causing the corporate seal in witness whereout, a have because as my hand and after the day of	show hereon to the public use forever. We hereby est, and that said property is not ensumbered by any tames or the said State and County at Hamphis, only countssioned re, with whom I am personally sequainted, and who upon Guaranty Mertgage and Trust Gampany, the within named therized so to do, executed the foregoing instrument for the name of Guaranty Mortgage and Trust Gampany by himte he affixed therete, and attested by its Secretary. Tixed my Motarial Seal at my office in Mamphia, this	STATE OF TENNESSEE COUNTY OF SHELBY Be, the undersigned, The Downtowner Corporation, came plan of subdivision and dedicate the streets as shown we are the emerc, duly authorized so to ast, and the bocome due and payable. THE DOWNTOWNER CORPORATION THE DOWNTOWNER CORPORATION STATE OF TENNESSEE COUNTY OF SHELBY Before me, the undersigned, a Notary Public in and found qualified, personally appeared L.F. Mathews, with acknowledged himself to be President of The Downtowns such President being authorized so to do, emecated the subscribing thereto the mass of The Downtowner Corporation by notarial Scale of my office in Hemphia, Telegraphy and actioned by its Scare affixed my notarial Scale of my office in Hemphia, Telegraphy	rs of the property shows hereon, hereby adopt this as our hereon to the public use forever. We hereby certify that it said property is not encumbered by any takes which have local Holder, Secretary. It is said State and County at Hemphia, duly commissioned when I am personally acquainted, and who upon his says or Corporation, the within mend bargainer, and that he are foregoing instrument for the purpose therein contained by attent. In witness whereof, I have becoming the perpendicular whereof, it have become and in hand and measure, this the Top day of Mary 1962. By commission expires April 14 1964.
We, the undersigned, Guaranty Mortgage and Trust Compares our plan of subdivision and dedicate the streets as certify that we are the emers, duly authorized as to which have become due and payable. GUARANYI MORTGAGE AND THEST COMPANY By STATE OF TENNESSEE GOUNTY OF SHELEY Before me, the undersigned, a Metary Public, in and for end qualified, personally appeared Robert M. Metaalf J his outh asknowledged himself to be West President of bargainan, and there is contained by subscribing thereto the purpose therein contained by subscribing thereto the with the purpose therein contained by subscribing thereto the with the purpose therein contained by subscribing thereto the withings whereout, and causing the corporate seal in withness whereout, is have hereento set my hand and after the STATE OF TENNESSEE	show hereon to the public use forever. We hereby est, and that said property is not ensumbered by any tames of the said State and County of Hemphis, duly commissioned re, with whom I am personally sequeinted, and who upon Guaranty Mertgage and Trust Company, the within named therized so to do, executed the foregoing instrument for the name of Guaranty Mortgage and Trust Company by himto be affixed thereto, and attested by its Secretary. Timed my Motarial Seal at my office in Memphis, this	STATE OF TERNESSEE COUNTY OF SHELEY So, the undersigned, The Downtowner Corporation, came plan of subdivision and dedicate the streets as shown we are the owners, duly authorized so to ast, and the become due and payable. THE DOWNTOWNER CORPORATION Atte V. F. Mathews, President. STATE OF TERNESSEE COUNTY OF SHELEY Defere me, the undersigned, a Notary Public in and found qualified, personally appeared L.F. Mathews, with acknowledged himself to be President of The Downtowns such President being authorized so to do, excepted the subscribing thereto the mane of The Downtowner Corporate to be affixed thereto, and attested by its Secretized my notarial Scal at my effice in Mamphia, Telegraphy Public. APPROVED MY MEMORIES AND SHELEY COUNTY PLANNING COMMISSIONED STATES AND SHELEY COUNTY PLANNING COMMISSIONED STATE	rs of the property shows hereon, hereby adopt this as our hereon to the public use forever. We hereby certify that a said property is not encumbered by any taxes which have led Local Holder, Secretary. In the said State and County at Mamphis, buly commissioned whom I am personally acquainted, and who upon his action of Comporation, the within maned bargainer, and that he are foregoing instrument for the purpose therein contained by action by himself as President, and causing the perpendicular. In witness whereof, I have hereunte set my hand and measure, this the 12 day of May 1962. My commission empires April 14,1964.
We, the undersigned, Guaranty Nortgage and Trust Compass our plan of subdivision and dedicate the streets as certify that we are the emers, duly authorized as to which have become due and payable. GUARANTI MORTGAGE AND THEST COMPANY By STATE OF TERRESSEE COUNTY OF SHELEY Refere me, the undersigned, a Netary Public, in and found qualified, personally appeared Robert M. Netsaif J his outh asknowledged himself to be these President of bargains, and that he as such himself therefore the purposs therein contained by subscribing thereto the military of the witness whereout, and causing the comparts seal in witness whereout, have hereentee and my hand and of the County of Terressee.	shown hereon to the public use forever. We hereby each, and that said property is not ensumbared by any tames of the said State and County at Hemphis, only commissioned re, with whom I am personally acquainted, and who upon Guaranty Mertgage and Trust Company, the within named therised so to do, executed the foregoing instrument for the name of Guaranty Mortgage and Trust Company by him- te be affixed therete, and attested by its Secretary. Timed my Motarial Seal at my office in Memphis, this 1962. Betary Public. My commission expires January 1965	STATE OF TENNESSEE COUNTY OF SHELBY Be, the undersigned, The Downtowner Corporation, came plan of subdivision and dedicate the streets as shown we are the emerc, duly authorized so to ast, and the bocome due and payable. THE DOWNTOWNER CORPORATION THE DOWNTOWNER CORPORATION STATE OF TENNESSEE COUNTY OF SHELBY Before me, the undersigned, a Notary Public in and found qualified, personally appeared L.F. Mathews, with acknowledged himself to be President of The Downtowns such President being authorized so to do, emecated the subscribing thereto the mass of The Downtowner Corporation by notarial Scale of my office in Hemphia, Telegraphy and actioned by its Scare affixed my notarial Scale of my office in Hemphia, Telegraphy	rs of the property shows hereon, hereby adopt this as our hereon to the public use forever. We hereby certify that it said property is not encumbered by any takes which have local Holder, Secretary. It is said State and County at Hemphia, duly commissioned when I am personally acquainted, and who upon his says or Corporation, the within mend bargainer, and that he are foregoing instrument for the purpose therein contained by attent. In witness whereof, I have becoming the perpendicular whereof, it have become and in hand and measure, this the Top day of Mary 1962. By commission expires April 14 1964.
We, the undersigned, Guaranty Nortgage and Trust Compass our plan of subdivision and dedicate the streets as certify that we are the emers, duly authorized as to which have become due and payable. GUARANY MORTGAGE AND THESE COMPANY By STATE OF TENNESSEE COUNTY OF SHELHY Before me, the undersigned, a Metery Public, in and fo and qualified, personally appeared Robert M. Metealf J his outh meknowledged himself to be Wese President of bargaings, And that he as such Miss President being on the purpose therein contained by subscribing therete to self as News Resident, and causing the corporate seal in witness whereof, I have hereantee set my hand and af the STATE OF TENNESSEE GOUNTY OF SHELHY I, the undersigned, mortgages of the property shows here	shows hereon to the public use forever. We hereby est, and that said property is not encumbered by any tames of the said State and County of Hemphis, duly commissioned re, with whom I am personally sequainted, and who upon Guaranty Mortgage and Trust Company, the within named therined so to do, executed the foregoing instrument for the name of Guaranty Mortgage and Trust Company by himto he affired therete, and attested by its Secretary. Timed my Motarial Seal at my office in Hemphis, this 1962. Betany Public. My commission expires Muse. 1965 From, hereby adopt this as our plan of subdivision and hereby eartify that I on the mortgagee, duly	STATE OF TERNESSEE COUNTY OF SHELEY So, the undersigned, The Downtowner Corporation, came plan of subdivision and dedicate the streets as shown we are the owners, duly authorized so to ast, and the become due and payable. THE DOWNTOWNER CORPORATION Atte V. F. Mathews, President. STATE OF TERNESSEE COUNTY OF SHELEY Defere me, the undersigned, a Notary Public in and found qualified, personally appeared L.F. Mathews, with acknowledged himself to be President of The Downtowns such President being authorized so to do, excepted the subscribing thereto the mane of The Downtowner Corporate to be affixed thereto, and attested by its Secretized my notarial Scal at my effice in Mamphia, Telegraphy Public. APPROVED MY MEMORIES AND SHELEY COUNTY PLANNING COMMISSIONED STATES AND SHELEY COUNTY PLANNING COMMISSIONED STATE	re of the property shows hereon, hereby adopt this as our hereon to the public use forever. We hereby certify that a said property is not encumbered by any taxes which have less the said State and County at Hemphia, the commissioned to whom I am personally acquainted, and who upon his said or Corporation, the within maned bargainer, and that he are so foregoing instrument for the purpose therein contained by action by himself as President, and causing the perparate very. In witness whereof, I have hereunte set by himself as great the purpose this the August 1962. My commission copiess August 1962. By commission copiess August 1962. Director.
We, the undersigned, Conventy Mortgage and Trust Competes as our plan of subdivision and dedicate the streets as certify that we are the emests, duly authorized as to which have become due and payable. GUARANY MORTGAGE AND THEST COMPANY By GULT OF TENNESSEE COUNTY OF SHELEY Before me, the undersigned, a Metary Public, in and for end qualified, personally appeared Robert M. Metenis J his outh asknowledged himself to be these President of bargainqt, and that he as such Mass President being on the purpose therein contained by subscribing therete the purpose therein contained by subscribing therete the withness whereout, a have hereaute set my hand and after the first president, and eausing the comporate seel in witness whereout, a have hereaute set my hand and after of Tennessee County of Sheley I, the undersigned, mortgages of the property sheem he dedicate the streets as shown hereon to the public mean authorized so to not, and that said property is not an authorized so to not, and that said property is not an authorized so to not, and that said property is not an authorized so to not, and that said property is not an authorized so to not, and that said property is not an authorized so to not, and that said property is not an authorized so to the public mean authorized so to not, and that said property is not an authorized so to not.	shown hereon to the public use forever. We hereby each, and that said property is not ensumbered by any tames of the said State and County of Hemphie, duly commissioned re, with whom I am personally acquainted, and who upon Guaranty Mertgage and Trust Company, the within named therised so to do, ensumed the foregoing instrument for the name of Guaranty Mortgage and Trust Company by himten are fixed thereto, and attested by its Secretary. Timed my Motarial Seal at my office in Mamphia, this 1962s. Motary Public. My commission expires January 1965 are on, hereby shopt this as our plan of subdivision and forever. I hereby certify that I am the mertgages, duly numbered by any tames which have become one and payable.	STATE OF TENNESSEE COUNTY OF SHELBY Be, the undersigned, The Downtenmer Corporation, came plan of subdivision and dedicate the streets as shown we are the owners, duly anthorized so to ast, and the become due and payable. THE DOWNTWINER CORPORATION BY O THE DOWNTWINER CORPORATION Atte O. I. Hathews, Fresident. STATE OF TENNESSEE COUNTY OF SHELBY Before me, the undersigned, a Notary Public in and fo and qualified, personally appeared L.F. Mathews, with asknowledged himself to be President of The Downtowner curpor such President being authorized so to do, exceeted to subscribing therete the same of The Downtowner Corpor seel to be affired therete, and attented by its Secre affixed my notarial Seel at my effice in Mamphia, Tel APPROVED MY MEMORIES AND SHELMY COUNTY PLANNING COMMIN	rs of the property shows hereon, hereby adopt this as our hereon to the public use forever. We hereby certify that a said property is not encumbered by any taxes which have led Local Holder, Secretary. In the said State and County at Mamphis, buly commissioned whom I am personally acquainted, and who upon his action of Comporation, the within maned bargainer, and that he are foregoing instrument for the purpose therein contained by action by himself as President, and causing the perpendicular. In witness whereof, I have hereunte set my hand and measure, this the 12 day of May 1962. My commission empires April 14,1964.
We, the undersigned, Conventy Mortgage and Trust Competes as our plan of subdivision and dedicate the streets as certify that we are the emests, duly authorized as to which have become due and payable. GUARANY MORTGAGE AND THEST COMPANY By GULT OF TENNESSEE COUNTY OF SHKLEY Before me, the undersigned, a Metary Public, in and for end qualified, personally appeared Robert M. Metenis J his outh asknowledged himself to be these President of bargainque, and that he as such Many President being on the purpose therein contained by subscribing therete the purpose therein contained by subscribing therete the withness whereout, a have hereaute set my hand and after the first of Tennessee County of Sheley I, the undersigned, mortgages of the property sheem he dedicate the streets as shown hereon to the public means authorized so to not, and that said property is not an authorized so to not, and that said property is not an authorized so to not, and that said property is not an authorized so to not, and that said property is not an authorized so to sot, and that said property is not an authorized so to sot, and that said property is not an authorized so to sot, and that said property is not an authorized so to sot, and that said property is not an authorized so to sot, and that said property is not an authorized so to so the public second so to so the public second so to so the said property is not an authorized so to so the said so to so the said so to so the said so to the said so the said so to the said said so to the said so the said so the said said so the said said said said said said said said	shows hereon to the public use forever. We hereby est, and that said property is not encumbered by any tames of the said State and County of Hemphis, duly commissioned re, with whom I am personally sequainted, and who upon Guaranty Mortgage and Trust Company, the within named therined so to do, executed the foregoing instrument for the name of Guaranty Mortgage and Trust Company by himto he affired therete, and attested by its Secretary. Timed my Motarial Seal at my office in Hemphis, this 1962. Betany Public. My commission expires Muse. 1965 From, hereby adopt this as our plan of subdivision and hereby eartify that I on the mortgagee, duly	STATE OF TENNESSEE COUNTY OF SHELBY Be, the undersigned, The Downtenmer Corporation, came plan of subdivision and dedicate the streets as shown we are the owners, duly anthorized so to ast, and the become due and payable. THE DOWNTWINER CORPORATION BY O THE DOWNTWINER CORPORATION Atte O. I. Hathews, Fresident. STATE OF TENNESSEE COUNTY OF SHELBY Before me, the undersigned, a Notary Public in and fo and qualified, personally appeared L.F. Mathews, with asknowledged himself to be President of The Downtowner curpor such President being authorized so to do, exceeted to subscribing therete the same of The Downtowner Corpor seel to be affired therete, and attented by its Secre affixed my notarial Seel at my effice in Mamphia, Tel APPROVED MY MEMORIES AND SHELMY COUNTY PLANNING COMMIN	re of the property shows hereon, hereby adopt this as our hereon to the public use forever. We hereby certify that a said property is not encumbered by any taxes which have less the said State and County at Hemphia, the commissioned to whom I am personally acquainted, and who upon his said or Corporation, the within maned bargainer, and that he are so foregoing instrument for the purpose therein contained by action by himself as President, and causing the perparate very. In witness whereof, I have hereunte set by himself as great the purpose this the August 1962. My commission copiess August 1962. By commission copiess August 1962. Director.
We, the undersigned, Guaranty Mortgage and Trust Compass as our plan of subdivision and dedicate the streets as certify that we are the emean, duly authorized as to which have become due and psyable. GUARANYT MORTGAGE AND THEST COMPANY By CHALLER Before me, the undersigned, a Metary Public, in and found qualified, personally appeared Robert M. Hetcalf J his buth asknowledged himself to be there President of bargainan, And that he as such hims President being and the purpose therein contained by subscribing therete the purpose therein contained by subscribing therete the purpose therein and and and and any of the property of Shelm I, the undersigned, mortgages of the property shows he dedicate the streets as shown harvon to the public meanthorized so to sot, and that said property is not entered to Tankers who have and that said property is not entered to the streets as shown harvon to the public meanthorized so to sot, and that said property is not entered to the streets as shown harvon to the public meanthorized so to sot, and that said property is not entered to the streets as shown harvon to the public meanthorized so to sot, and that said property is not entered to the streets as shown harvon to the public meanthorized so to sot, and that said property is not entered to the streets as shown harvon to the public meanthorized so to sot, and that said property is not entered to the streets as shown harvon to the public meanthorized to the streets as shown harvon to the public meanthorized to the streets as shown harvon to the public meanthorized to the streets as shown harvon to the public meanthorized to the streets as shown harvon to the public meanthorized to the streets as shown harvon to the public meanthorized to the streets as shown harvon to the public meanthorized to the streets as shown harvon to the public meanthorized to the streets as shown harvon to the public meanthorized to the streets as shown harvon to the streets as shown harvon to the streets as shown harvon to the streets as shown harv	shown hereon to the public use forever. We hereby each, and that said property is not ensumbered by any tames of the said State and County of Hemphie, duly commissioned re, with whom I am personally acquainted, and who upon Guaranty Mertgage and Trust Company, the within named therised so to do, ensumed the foregoing instrument for the name of Guaranty Mortgage and Trust Company by himten are fixed thereto, and attested by its Secretary. Timed my Motarial Seal at my office in Mamphia, this 1962s. Motary Public. My commission expires January 1965 are on, hereby shopt this as our plan of subdivision and forever. I hereby certify that I am the mertgages, duly numbered by any tames which have become one and payable.	STATE OF TENNESSEE COUNTY OF SHELBY Be, the undersigned, The Downtenmer Corporation, came plan of subdivision and dedicate the streets as shown we are the owners, duly anthorized so to ast, and the become due and payable. THE DOWNTWINER CORPORATION BY O THE DOWNTWINER CORPORATION Atte O. I. Hathews, Fresident. STATE OF TENNESSEE COUNTY OF SHELBY Before me, the undersigned, a Notary Public in and fo and qualified, personally appeared L.F. Mathews, with asknowledged himself to be President of The Downtowner curpor such President being authorized so to do, exceeted to subscribing therete the same of The Downtowner Corpor seel to be affired therete, and attented by its Secre affixed my notarial Seel at my effice in Mamphia, Tel APPROVED MY MEMORIES AND SHELMY COUNTY PLANNING COMMIN	re of the property shows hereon, hereby adopt this as our hereon to the public use forever. We hereby certify that a said property is not encumbered by any taxes which have less the said State and County at Hemphia, the commissioned to whom I am personally acquainted, and who upon his said or Corporation, the within maned bargainer, and that he are so foregoing instrument for the purpose therein contained by action by himself as President, and causing the perparate very. In witness whereof, I have hereunte set by himself as great the purpose this the August 1962. My commission copires August 14 1864. SSION My Director.
We, the undereigned, Guaranty Mortgage and Trust Compass of our plan of subdivision and dedicate the structs as certify that we are the emers, duly authorized as to which have beene due and payable. GUARANTY MORTGAGE AND THEST COMPANY By Hard And The STATE OF TENNESSEE GOUNTY OF SHELEY Before me, the undereigned, a Metary Public, in and fo end qualified, personally appeared Robert M. Metaelf J his Jath asknowledged himself to be Ware President of bargaingh, and that he as such Bias President being on the purpose therein contained by subscribing therete to self as Name President, and causing the corporate seal in witness whereof, I have become as my hand and af the Tankers whereof, I have become as my hand and af the Tankers where the structs as shown harvon to the public meanthorized so to cot, and that said property is not expected to the structs as shown harvon to the public meanthorized so to cot, and that said property is not expected to the structs as shown harvon to the public meanthorized so to set, and that said property is not expected to the structs as shown harvon to the public meanthorized so to set, and that said property is not expected to the structs as shown harvon to the public meanthorized so to set, and that said property is not expected to the structs as shown harvon to the public meanthorized so to set, and that said property is not expected to the structs as shown harvon to the public, in and for the property of shelley there me, the undereigned, a Metary Public, in and for the property of shelley there me, the undereigned, a Metary Public, in and for the property of shelley there me, the undereigned, a Metary Public, in and for the property of shelley the undereigned, a Metary Public, in and for the property of shelley the property of shelley the property of shelley the property of the property the property of t	shows hereon to the public use forever. We isreby not, and thee said property is not encumbered by any terms of the said State and County of Hemphis, only commissioned re, with whom I am personally sequainted, and who upon Guaranty Merigage and Trust Company, the within named therized so to do, executed the foregoing instrument for the name of Guaranty Mortgage and Trust Company by himbe name of Guaranty Mortgage and Trust Company by himbe name of Guaranty Mortgage and Trust Company by himbe name of Guaranty Mortgage and Attested by its Secretary. Timed my Motarial Seal at my effice in Memphis, this 1962s. Hotary Public. My commission expires Anna 1965. From, hereby adopt this as our plan of subdivision and ferover. I hereby certify that I am the mertgages, duly semihered by any tames which have become one and payable.	STATE OF TENNESSEE COUNTY OF SHELBY We, the undersigned, The Downtowner Corporation, come plan of subdivision and coddente the streete as shown we are the owners, duly enthorized so to ast, and the become due and payable. THE DOWNTOWNER CORPORATION We are the undersigned, a Notary Public in and for and qualified, personally appeared L.F. Mathews, it and qualified, personally appeared L.F. Mathews, it acknowledged himself to be President of the Downtowner such President being enthorized so to do, exceeded the subscribing thereto the mans of the Downtowner Corporation to be affixed thereto, and attested by its Secretized by Motorial Scal at my office in Mamphia, Tellar, and the provident of the Secretized by Motorial Scal at my office in Mamphia, Tellar, and the provident of the Secretized by Motorial Scal at my office in Mamphia, Tellar, and the secretized by Shelley County Planning Committee Applied by Shelley County Committees in Mamphia, Tellar, and the secretized by Shelley County Committees in Mamphia, Tellar, and the secretized by Shelley County Committees in Mamphia, Tellar, and the secretized by Shelley County Committees in Mamphia, Tellar, and the secretized by Shelley County Committees in Mamphia, Tellar, and the secretized by Shelley County Committees in Mamphia, Tellar, and the secretized by Shelley County Committees in Mamphia, Tellar, and the secretized by Shelley County Committees in Mamphia, Tellar, and the secretized by Shelley County Committees in Mamphia, Tellar, and the secretized by Shelley County Committees in Mamphia, Tellar, and the secretized by Shelley County Committees in Mamphia, Tellar, and the secretized by Shelley County Committees in Mamphia, Tellar, and the secretized by Shelley County Committees in Mamphia, Tellar, and the secretized by Shelley County Committees in Mamphia, Tellar, and the secretized by Shelley County Committees in Shelley County Committees in Shelley County Committees in Shelley County Cou	rs of the property shows hereon, hereby adopt this as our hereon to the public use forever. We hereby certify that a said property is not encumbered by any taxes which have lead property is not encumbered by any taxes which have lead to be a said State and County at Mamphia, duly commissioned when I am personally acquainted, and who upon his action of Corporation, the within mamed bargainer, and that he are foregoing instrument for the purpose therein contained by attack the processor, and causing the property. In witness whereof, I have hereunte set up hand and messes, this the 12 day of Many 1962. My commission copiess April 14,164 SION Director. Commissioner. Date 12 July 1962.
We, the undersigned, Guaranty Nortgage and Trust Compase as our plan of subdivision and dedicate the streets as eartify that we are the emers, duly anthorized as to which have become due and payable. GUARANTI MORTGAGE AND THEST COMPANY By MALL OF TENNESSEE COUNTY OF SHELIER Before me, the undersigned, a Netary Public, in and found qualified, personally appeared Robert M. Netcalf J his outh asknowledged himself to be the President toing and the purpose therein contained by subscribing therete the purpose therein contained by subscribing therete self as these President, and causing the compares seel in witness whereout, I have hereunts set my hand and after the streets as shown hereon to the public meanthorized so to sot, and that said property is not extend to the streets as shown hereon to the public meanthorized so to sot, and that said property is not expected to the streets as shown hereon to the public meanthorized so to sot, and that said property is not expected to the streets as shown hereon to the public meanthorized so to sot, and that said property is not expected to the streets as shown hereon to the public meanthorized so to sot, and that said property is not expected to the streets as shown hereon to the public meanthorized so to sot, and that said property is not expected to the streets as shown hereon to the public meanthorized so to sot, and that said property is not expected to the streets as shown hereon to the public meanthorized so to sot, and that said property is not expected to the streets as shown hereon to the public, in and for the public meanthorized to the streets as shown hereon to the public meanthorized to the streets as shown hereon to the public meanthorized to the streets as shown hereon to the property shown hereon to the public meanthorized to the streets as shown hereon to the public meanthorized to the streets as shown hereon to the public meanthorized to the streets as the streets	shown hereon to the public use forever. We hereby each, and these said property is not ensumbered by any tames of the said State and Country at Hemphis, duly commissioned re, with whom I am personally acquainted, and who upon Guaranty Mertgage and Trust Company, the within named therefore so to do, executed the foregoing instrument for the name of Guaranty Mortgage and Trust Company by himton and of the foreign and attested by its Secretary. Timed my Motarial Seal at my office in Hemphia, this 1962s. Hotany Public. My commission expires American and forever. I hereby certify that I am the mertgages, duly numbered by any tames which have become one and payable, rigages.	STATE OF TERNESSEE COUNTY OF SHELBY We, the underwigned, The Downtowner Corporation, come plan of subdivision and deddente the streets as shown we are the emerc, daly entherized so to ast, and the become due and payable. THE DOWNTOWNER CORPORATION W. F. Mathews, President. STATE OF TERNESSEE COUNTY OF SHELBY Before me, the underwigned, a Notary Public in and for and qualified, personally appeared L.F. Hathews, with acknowledged himself to be President of The Downtowner corporated by affixed thereto, and attested by its Secretary affixed my notarial Scal at my office in Hemphia, Texasisted my notarial Scal at my office in Hemphia, Texasisted my notarial Scal at my office in Hemphia, Texasisted my notarial Scal at my office in Hemphia, Texasisted my notarial Scal at my office in Hemphia, Texasisted my notarial Scal at my office in Hemphia, Texasisted my notarial Scal at my office in Hemphia. Approved my memphis and sheller county Planning commits By Markey Gounty Commissioners By Transparent of Ternessees COUNTY OF SHELBY COUNTY COMMISSIONERS By Transparent of Ternessees COUNTY OF SHELBY	rs of the property shown hereon, hereby adopt this as our hereon to the public use forever. We hereby certify that a said property is not encumbered by any taxes which have Local Holder, Secretary. The said State and County at Memphia, only commissioned when I am personally acquainted, and who upon his said or Corporation, the within maned bargainer, and that he say as foregoing instrument for the purpose therein contained by nation by himself as President, and emising the perpendicular. In witness whereof, I have hereunte set my hand and herease, this the Tax any of Many of
We, the undersigned, Guaranty Nortgage and Trust Compase as our plan of subdivision and dedicate the streets as certify that we are the emers, duly anthorized as to which have become due and payable. GUARANTI MORTGAGE AND THEST COMPANY By MALL COMPANY STATE OF TENNESSEE COUNTY OF SHELEY Refere me, the undersigned, a Netary Public, in and fo and qualified, personally appeared Robert M. Netsalf J his outh asknowledged himself to be the President of bargainan, And that he as such these President being on the purpose therein contained by subscribing therete the purpose therein contained by subscribing therete self as these Resident, and causing the corporate seel in witness whereof, I have hereunte set my hand and after the streets as shown hereon to the public meanthorized so to sot, and that said property is not extend the streets as shown hereon to the public meanthorized so to sot, and that said property is not extend the streets as shown hereon to the public meanthorized so to sot, and that said property is not extend the streets as shown hereon to the public meanthorized so to sot, and that said property is not extend the streets as shown hereon to the public meanthorized so to sot, and that said property is not extend the streets as shown hereon to the public meanthorized so to sot, and that said property is not extend the streets as shown hereon to the public meanthorized so to sot, and that said property is not extend the streets as shown hereon to the public, in and for any source of the property is not extend the streets as shown hereon to the public, in and for any source of the property is not extend the streets and supposed the streets as any source of the property is not extend the streets and supposed the streets as any supposed the streets as any supposed the streets as a shown hereon to the property shown hereon to the property shown hereon to the property shown hereon to the streets as a shown hereon to the property shown hereon to the streets as a shown hereon to the streets as a shown here	shown hereon to the public use forever. We invely not, and thee said property is not encumbered by any tames of the said State and County at Hemphis, only commissioned re, with when I am personally sequainted, and who upon Guaranty Mertgage and Trust Company, the within named therined so to do, executed the foregoing instrument for the name of Guaranty Mortgage and Trust Company by himte he affined therete, and attested by its Secretary. Timed my Hetarial Seal at my effice in Hemphia, this 1962s. Hetary Public. My commission expires Annal, 1965 recon, hereby adopt this as our plan of subdivision and ferever. A hereby certify that I am the mertgages, duly commerced by any tames which have become due and payable.	STATE OF TENNESSEE COUNTY OF SHELEY Be, the underwigned, The Downtowner Corporation, owner plan of subdivision and dedicate the streets as shown we are the emere, duly authorized so to ast, and the become due and payable. THE DOWNTOWNER CORPORATION BY O. F. Mathews, President. STATE OF TENNESSEE COUNTY OF SHELEY Before me, the underwigned, a Notary Public in and for and qualified, personally appeared L.F. Hathews, with subscribing therete the mass of The Downtowner such President being authorized so to do, assessed to subscribing therete the mass of The Downtowner Corpor seal to be affined therete, and attented by its Secret affined my notarial Seal at my effice in Memphia, Tel APPROVED MY MEMCHIS AND SHELEY COUNTY PLANNING COMMIS BY APPROVED MY SHELEY COUNTY COMMISSIONERS BY STATE OF TENNESSEE COUNTY OF SHELEY Filed for registration moted in Note Book No. 1 Page 1 Page 1 Page Page	re of the property shows hereon, hereby adopt this as our hereon to the public use forever. We hereby certify that it said property is not encumbered by any taxes which have the said State and County at Hamphin, buly commissioned whom I am personally acquainted, and who upon his cetter of corporation, the within maned hargainer, and that he is a foregoing instrument for the purpose therein to be put inself as Precident, and causing the perputation. In witness whereof, I have hereunte set at hand and meases, this the perputation of the set of th
We, the undersigned, Guaranty Nortgage and Trust Compase as our plan of subdivision and dedicate the streets as certify that we are the emers, duly anthorized as to which have become due and payable. GUARANT NORTGAGE AND TREST COMPANY By GULLY OF SHELEY Before me, the undersigned, a Notary Public, in and found qualified, personally appeared Robert M. Notaelf J his outh asknowledged himself to be Wese President being and the purposty therein contained by subscribing therete self as Northest Resident, and causing the companies seel in without whereout, I have hereunte set my hand and after the streets as shown hereon to the public use authorized so to set, and that said property is not an enthorized so to set, and that said property is not an enthorized so the materiagned, a Notary Public, in and found qualified, personally appeared F.A. Verver, with a seknowledged that he exceuted the foregoing instrument I have hereunto set my moderial Science and sunificed my moderial Science in here and sufficed my moderial Science in here where your personally appeared F.A. Verver, with a seknowledged that he exceuted the foregoing instrument I have hereunto set my hand and affirmed my moderial Science in the property and an affirmed my moderial Science in the property and an affirmed my moderial Science in the property and an affirmed my moderial Science in the property and and affirmed my moderial Science in the property is not an action of the property in the second of the property is not an action of the property and an affirmed my moderial Science in the property in the second of the property is not an action of the property and an affirmed my moderial Science in the property in the second of the property in the proper	shown hereon to the public use forever. We hereby each, and these said property is not ensumbered by any tames of the said State and Country at Hemphis, duly commissioned re, with whom I am personally acquainted, and who upon Guaranty Mertgage and Trust Company, the within named therefore so to do, executed the foregoing instrument for the name of Guaranty Mortgage and Trust Company by himton and of the foreign and attested by its Secretary. Timed my Motarial Seal at my office in Hemphia, this 1962s. Hotany Public. My commission expires American and forever. I hereby certify that I am the mertgages, duly numbered by any tames which have become one and payable, rigages.	STATE OF TENNESSEE COUNTY OF SHELEY Be, the underwigned, The Downtowner Corporation, owner plan of subdivision and dedicate the streets as shown we are the emere, duly authorized so to ast, and the become due and payable. THE DOWNTOWNER CORPORATION BY O. F. Mathews, President. STATE OF TENNESSEE COUNTY OF SHELEY Before me, the underwigned, a Notary Public in and for and qualified, personally appeared L.F. Hathews, with subscribing therete the mass of The Downtowner such President being authorized so to do, assessed to subscribing therete the mass of The Downtowner Corpor seal to be affined therete, and attented by its Secret affined my notarial Seal at my effice in Memphia, Tel APPROVED MY MEMCHIS AND SHELEY COUNTY PLANNING COMMIS BY APPROVED MY SHELEY COUNTY COMMISSIONERS BY STATE OF TENNESSEE COUNTY OF SHELEY Filed for registration moted in Note Book No. 1 Page 1 Page 1 Page Page	rs of the property shows hereon, hereby adopt this as our hereon to the public use forever. We hereby certify that it said property is not encumbered by any taxes which have lead property is not encumbered by any taxes which have local Holder, Secretary. The said State and County at Memphis, duly consists ones was a whom I am personally acquainted, and who upon his said as of Corporation, the within maned bargainer, and the lead in faction by himself as President, and counting the perparate what. In witness whereof, I have hereunte set my hand and measure, this the The any of Mary 1962. Hy commission empires And Mary Director. Commissioner. Date 12 Toly 1962.
We, the undersigned, Guaranty Mortgage and Trust Compass as our plan of subdivision and dedicate the streets as certify that we are the emers, duly anthorized as to which have become due and payable. GUARANT MORTGAGE AND THEST COMPANY By GULLY OF TENNESSEE COUNTY OF SHELEY Before me, the undersigned, a Metary Public, in and found qualified, personally appeared Robert M. Metalif J his outh asknowledged himself to be the President being and the purposty therein contained by subscribing therete self as the purposty therein contained by subscribing therete self as the purposty therein and causing the companies self as the streets as shown hereon to the public use at the streets as shown hereon to the public use at the streets as shown hereon to the public use at the streets as shown hereon to the public use at the foregoing instruments as an appeared F.A. Weaver with the foreyon me, the undersigned, a Metary Public, in and from qualified, personally appeared F.A. Weaver, with the context dispersion of the foregoing instruments I have become out and antitude my motarial Selective the recently set up hand and affirmed my motarial Selective the recently set up hand and affirmed my motarial Selective the property as an active the property as a selective the foregoing instruments.	shown hereon to the public use forever. We hereby each, and that said property is not encumbered by any tames or the said State and County at Hemphia, fully counissioned re, with when I am personally sequainted, and who upon Guaranty Mertgage and Tract Company, the within named therined so to do, executed the foregoing instrument for the name of Guaranty Mortgage and Trust Gampany by himte he affired therete, and attested by its Secretary. Timed my Motarial Seel at my office in Mamphia, this 1862. Betany Public. My commission expires March 1965. Secon, hereby edopt this as our plan of subdivision and a ferover. I hereby certify that I am the mortgages, duly nembered by any tames which have become due and payable, rigages. The said State and Gaunty at Hemphia, duly commissioned than I am personally acquainted and who upon his outh the for the purpose therein contained. In witness whereof, and et my office in Hemphia, Tennessee, this the Said at my office in Hemphia, Tennessee, this the Said.	STATE OF TENNESSEE COUNTY OF SHELEY Be, the underwigned, The Downtowner Corporation, owner plan of subdivision and dedicate the streets as shown we are the emere, duly authorized so to ast, and the become due and payable. THE DOWNTOWNER CORPORATION BY O. F. Mathews, President. STATE OF TENNESSEE COUNTY OF SHELEY Before me, the underwigned, a Notary Public in and for and qualified, personally appeared L.F. Hathews, with subscribing therete the mass of The Downtowner such President being authorized so to do, assessed to subscribing therete the mass of The Downtowner Corpor seal to be affined therete, and attented by its Secret affined my notarial Seal at my effice in Memphia, Tel APPROVED MY MEMCHIS AND SHELEY COUNTY PLANNING COMMIS BY APPROVED MY SHELEY COUNTY COMMISSIONERS BY STATE OF TENNESSEE COUNTY OF SHELEY Filed for registration moted in Note Book No. 1 Page 1 Page 1 Page Page	rs of the property shows hereon, hereby adopt this as our hereon to the public use forever. We hereby certify that it said property is not encumbered by any taxes which have lead property is not encumbered by any taxes which have local Holder, Secretary. The said State and County at Memphis, duly consists ones was a whom I am personally acquainted, and who upon his said as of Corporation, the within maned bargainer, and the lead in faction by himself as President, and counting the perparate what. In witness whereof, I have hereunte set my hand and measure, this the The any of Mary 1962. Hy commission empires And Mary Director. Commissioner. Date 12 Toly 1962.
We, the undersigned, Guaranty Mortgage and Trust Compase as our plan of subdivision and dedicate the streets as certify that we are the owners, dily authorized as to which have become due and payable. GUARANY MORTGAGE AND THEST COMPANY By MILLY COMPANY By GUARANY MORTGAGE AND THEST COMPANY By GUARANY MORTGAGE AND THEST COMPANY STATE OF TENNESSEE GOUNTY OF SHELEY I, the undersigned, have been have President being on the purpose there is contained by subcribing therete the purpose therein contained by subcribing therete and in witness whereoft, I have become not my hand and after the streets as shown harvon to the public mentioned no to cot, and that said property shows he dedicate the streets as shown harvon to the public mentioned no to cot, and that said property is not exactly and contained and after the public and qualified, personally appeared F.A. Weaver, with y acknowledged that he excepted the foregoing instrument is now hereunic net my hand and aftimed my solutional states are hereunic net my hand and aftimed my solutional states here hereunic net my hand and aftimed my solutional states here hereunic net my hand and aftimed my solutional states are here here my hand and aftimed my solutional states here here my hand and aftimed my solutional states here we would not a state of the property of the property is not and any officer my that and aftimed my solutional states are my hand and aftimed my solutional states are my solutional states and my solutional states are my solutional states and my solutional states are my solutional s	shown hereon to the public use forever. We hereby each, and that said property is not encumbered by any tames or the said State and County at Hemphia, fully counissioned re, with when I am personally sequainted, and who upon Guaranty Mertgage and Tract Company, the within named therined so to do, executed the foregoing instrument for the name of Guaranty Mortgage and Trust Gampany by himte he affired therete, and attested by its Secretary. Timed my Motarial Seel at my office in Mamphia, this 1862. Betany Public. My commission expires March 1965. Secon, hereby edopt this as our plan of subdivision and a ferover. I hereby certify that I am the mortgages, duly nembered by any tames which have become due and payable, rigages. The said State and Gaunty at Hemphia, duly commissioned than I am personally acquainted and who upon his outh the for the purpose therein contained. In witness whereof, and et my office in Hemphia, Tennessee, this the Said at my office in Hemphia, Tennessee, this the Said.	STATE OF TENNESSEE COUNTY OF SHELEY Be, the underwigned, The Downtowner Corporation, owner plan of subdivision and dedicate the streets as shown we are the emere, duly authorized so to ast, and the become due and payable. THE DOWNTOWNER CORPORATION BY O. F. Mathews, President. STATE OF TENNESSEE COUNTY OF SHELEY Before me, the underwigned, a Notary Public in and for and qualified, personally appeared L.F. Hathews, with subscribing therete the mass of The Downtowner such President being authorized so to do, assessed to subscribing therete the mass of The Downtowner Corpor seal to be affined therete, and attented by its Secret affined my notarial Seal at my effice in Memphia, Tel APPROVED MY MEMCHIS AND SHELEY COUNTY PLANNING COMMIS BY APPROVED MY SHELEY COUNTY COMMISSIONERS BY STATE OF TENNESSEE COUNTY OF SHELEY Filed for registration moted in Note Book No. 1 Page 1 Page 1 Page Page	rs of the property shows hereon, hereby adopt this as our hereon to the public use forever. We hereby certify that it said property is not encumbered by any taxes which have lead property is not encumbered by any taxes which have local Holder, Secretary. The said State and County at Memphis, duly consists ones was a whom I am personally acquainted, and who upon his said as of Corporation, the within maned bargainer, and the lead in faction by himself as President, and counting the perparate what. In witness whereof, I have hereunte set my hand and measure, this the The any of Mary 1962. Hy commission empires And Mary Director. Commissioner. Date 12 Toly 1962.
We, the universigned, Guaranty Mortgage and Trust Compass as our plan of subdivision and dedicate the structs as certify that we are the emers, duly authorized as to which have become due and payable. GUARANT MORTGAGE AND THEST COMPANY By Butt West and the substance of the structs of and qualified, personally appeared Robert M. Hetcair J his outh asknowledged himself to be there President de barquings, and that he as such himself where the purpose there is continued by subscribing therete the purpose there is a shown harvon to the public use at the structs as shown harvon to the public use at the structs as a shown harvon to the public use at the structs of the structs as shown harvon to the public use at the structs of the structs as shown harvon to the public use at the structs of the structs as shown harvon to the public use at the structs of the structs as shown harvon to the public use at the structs of the structs as a shown harvon to the public use at the structs of the structs as a shown harvon to the public use at the structs as a shown harvon to the public use at the structs as a shown harvon to the public use at the structs of the structs as a shown harvon to the public use at the structs as a shown harvon to the public, in and for any structs are the structs as a shown harvon to the public use at the structs as a shown harvon to the public use at the structs as a shown harvon to the public use at the structs as a shown harvon to the public use at the structs as a shown harvon to the public use at the structs as a shown harvon to the public use at the structs as a shown harvon to the public of the structs as a shown harvon to the public of the structs as a shown harvon to the public of the structs as a shown harvon to the structs as a shown harvon to the structs as a shown harvon to be structs as a shown harvon to the structs as a shown ha	shown hereon to the public use forever. We hereby set, and thes said property is not ensumbered by any tames at the said State and County at Hemphis, only commissioned re, with whom I am personally sequeinted, and who upon Guaranty Heregase and Trust Company, the within maned therized so to do, executed the foregoing instrument for the name of Guaranty Hortgase and Trust Company by himto to be affined therete, and attented by its Secretary. Timed my Hotarial Seal at my office in Hemphia, this 1962s. Hotary Public. Hy commission expires January 1965. Second, hereby adopt this as our plan of subdivision and prevent. A hereby cartify that I am the nortgages, duly semihered by any tames which have become one and payable. Figures. The said State and County at Hemphis, only commissioned than I am personally acquainted and who upon his cath is for the purpose therein contained. In witness whereof, and at my office in Hemphis, Tonnessee, this the State Public.	STATE OF TENNESSEE COUNTY OF SHELEY Be, the underwigned, The Downtowner Corporation, owner plan of subdivision and dedicate the streets as shown we are the emere, duly authorized so to ast, and the become due and payable. THE DOWNTOWNER CORPORATION BY O. F. Mathews, President. STATE OF TENNESSEE COUNTY OF SHELEY Before me, the underwigned, a Notary Public in and for and qualified, personally appeared L.F. Hathews, with subscribing therete the mass of The Downtowner such President being authorized so to do, assessed to subscribing therete the mass of The Downtowner Corpor seal to be affined therete, and attented by its Secret affined my notarial Seal at my effice in Memphia, Tel APPROVED MY MEMCHIS AND SHELEY COUNTY PLANNING COMMIS BY APPROVED MY SHELEY COUNTY COMMISSIONERS BY STATE OF TENNESSEE COUNTY OF SHELEY Filed for registration moted in Note Book No. 1 Page 1 Page 1 Page Page	rs of the property shows hereon, hereby adopt this as our hereon to the public use forever. We hereby certify that it said property is not encumbered by any taxes which have lead property is not encumbered by any taxes which have local Holder, Secretary. The said State and County at Memphis, duly consists ones was a whom I am personally acquainted, and who upon his said as of Corporation, the within maned bargainer, and the lead in faction by himself as President, and counting the perparate what. In witness whereof, I have hereunte set my hand and measure, this the The any of Mary 1962. Hy commission empires And Mary Director. Commissioner. Date 12 Toly 1962.
We, the universigned, Guaranty Mortgage and Trust Compass as our plan of subdivision and dedicate the streets as certify that we are the owners, duly authorized as to which have become due and payable. GUARANY MORTGAGE RED THEST COMPANY By MILLY STATE OF TERNESSEE COUNTY OF SHELEY Before me, the undersigned, a Metary Public, in and found qualified, personally appeared Robert M. Metcalf J his Josh asknowledged himself to be then President being so the purposity therein contained by subscribing therete test as witness whoreout, I have hearentee each in witness whoreout, I have hearentee each in witness whoreout, I have hearentee each the witness whoreout, I have hearentee each the witness whoreout, I have hearentee each and that said property shows he dedicate the streets as shown hereon to the public menthorized so to sot, and that said property is not expected the streets as shown hereon to the public was activated to the streets as shown hereon to the public was activated to the streets as shown hereon to the public was activated to the streets as shown hereon to the public was activated to the streets as shown hereon to the public was activated to the streets as shown hereon to the public was activated to the streets as shown hereon to the public was activated to the streets as shown hereon to the public was activated to the streets as shown hereon to the public was activated to the streets as shown hereon to the public was activated to the streets as shown hereon to the public was activated that he excepted the foregoing instrument is hard hereon of any here was all the streets as shown here as a shown hereon to the public was also as a street of the property when he can are street to the streets as a shown here as a show	shown hereon to the public use forever. We hereby not, and that said property is not ensumbered by any tames at the said State and County at Hemphia, Saily commissioned re, with whom I am personally sequainted, and who upon Guaranty Hertgage and Trust Company, the within named therised so to do, executed the foregoing instrument for the name of Guaranty Hortgage and Trust Company by himto he affined therete, and attested by its Secretary. Timed my Hotarial Seal at my office in Hemphia, this 1962. Hetany Public. Hy commission expires Amer. A 1965 process, hereby adopt this as our plan of subdivision and a ferever. I hereby cartify that I am the nortgages, duly nembered by any tames which have because the and payable, rigages. For said State and County at Hemphia, Saily commissioned than I am personally acquainted and who upon his outh is for the purpose therein contained. In witness whereof, and et my office in Hemphia, Teamoscoe, this the STL. Notary Public.	STATE OF TENNESSEE COUNTY OF SHELEY Be, the underwigned, The Downtowner Corporation, owner plan of subdivision and dedicate the streets as shown we are the emere, duly authorized so to ast, and the become due and payable. THE DOWNTOWNER CORPORATION BY O. F. Mathews, President. STATE OF TENNESSEE COUNTY OF SHELEY Before me, the underwigned, a Notary Public in and for and qualified, personally appeared L.F. Hathews, with subscribing therete the mass of The Downtowner such President being authorized so to do, assessed to subscribing therete the mass of The Downtowner Corpor seal to be affined therete, and attented by its Secret affined my notarial Seal at my effice in Memphia, Tel APPROVED MY MEMCHIS AND SHELEY COUNTY PLANNING COMMIS BY APPROVED MY SHELEY COUNTY COMMISSIONERS BY STATE OF TENNESSEE COUNTY OF SHELEY Filed for registration moted in Note Book No. 1 Page 1 Page 1 Page Page	rs of the property shows hereon, hereby adopt this as our hereon to the public use forever. We hereby certify that it said property is not encumbered by any taxes which have lead property is not encumbered by any taxes which have local Holder, Secretary. The said State and County at Memphis, duly consists ones was a whom I am personally acquainted, and who upon his said as of Corporation, the within maned bargainer, and the lead in faction by himself as President, and counting the perparate what. In witness whereof, I have hereunte set my hand and measure, this the The any of Mary 1962. Hy commission empires And Mary Director. Commissioner. Date 12 Toly 1962.
We, the underwigned, Guaranty Mortgage and Trust Compase our plan of subdivision and dedicate the streets as eartify that we are the emears, duly enthorized as to which have become due and payable. GUARANY MORTGAGE AND THEST COMPANY By Hith Mark Board and Thest COMPANY By Hith Mark Board and Thest COMPANY By Hith Mark Board and Robert M. Metcalf J his Just selectly and the purpose therein contained by subscribing therete the purpose therein contained by subscribing therete the self or What President being an witness, whereof, A have hereunto ask my hand and after the War President and and the STATE OF TERMESSEE GOUNTY OF SHELEY J. The underwigned, mortgages of the property shows he dedicate the streets as shown hereon to the public me anthorized so to opt, and that said property is not expected to the street, parsonally appeared F.A. Neaver, with a schrowledged that he expected the foregoing instrument is have hereunto set my hand and affixed my motarial Schrowledged that he expected the foregoing instrument is have hereunto set my hand and affixed my motarial Schrowledged that the accounted the foregoing instrument is have hereunto set my hand and affixed my motarial Schrowledge there is a constant the server of land the street and subdivision; that this plan correctly represents the drainings therein to assure that mither said subdivision years change in topography or character of land drainings therein to assure that mither said subdivision; by reason of change in topography or character of land draining the server of land the server of the property of the property of character of land the server of the property of character of land the server of the property of character of land the property of the property of character of land the property of the property of character of land the property of the property of character of land the property of the property of character of land the property of the property of character of land the property of the property of character of land the property of the property	shown hereon to the public use forever. We hereby set, and that said property is not ensumbered by any terms of the said State and County of Resphis, daily commissioned respectively Merigage and Trust Company, the within mend tharised so to do, executed the foregoing instrument for the name of Genranty Hortques and Trust Company by himbe mene of Genranty Hortques and Trust Company by himbe be affined therete, and attested by its Secretary. Timed my Hotarial Seal at my office in Homphia, this 1962a. Heterry Public. My commission expires January 1965. Heterry Public. My commission of mandal and the mortgages, duly nembered by any tenses which have become due and payable. Heterry Public. My expensional and who upon his oath is for the purpose therein contained. In vitaces whereof, and of my office in Hemphia, Tennesses, this the State Mortary Public. Hotary Public.	STATE OF TENNESSEE COUNTY OF SHELEY Be, the underwigned, The Downtowner Corporation, owner plan of subdivision and dedicate the streets as shown we are the emere, duly authorized so to ast, and the become due and payable. THE DOWNTOWNER CORPORATION BY O. F. Mathews, President. STATE OF TENNESSEE COUNTY OF SHELEY Before me, the underwigned, a Notary Public in and for and qualified, personally appeared L.F. Hathews, with subscribing therete the mass of The Downtowner such President being authorized so to do, assessed to subscribing therete the mass of The Downtowner Corpor seal to be affined therete, and attented by its Secret affined my notarial Seal at my effice in Memphia, Tel APPROVED MY MEMCHIS AND SHELEY COUNTY PLANNING COMMIS BY APPROVED MY SHELEY COUNTY COMMISSIONERS BY STATE OF TENNESSEE COUNTY OF SHELEY Filed for registration moted in Note Book No. 1 Page 1 Page 1 Page Page	rs of the property shows hereon, hereby adopt this as our hereon to the public use forever. We hereby certify that it said property is not encumbered by any taxes which have lead property is not encumbered by any taxes which have local Holder, Secretary. The said State and County at Memphis, duly consists ones was a whom I am personally acquainted, and who upon his said as of Corporation, the within maned bargainer, and the lead in faction by himself as President, and counting the perparate what. In witness whereof, I have hereunte set my hand and measure, this the The any of Mary 1962. Hy commission empires And Mary Director. Commissioner. Date 12 Toly 1962.
We, the universigned, Guaranty Hortgage and Trust Compass as our plan of subdivision and dedicate the streets as eartify that we are the emeans, duly authorized as to which have become due and payable. GUARANTE MORTGAGE AND THEST COMPANY By HALL STATE OF TENNESSEE GOUNTY OF SHELEK Before me, the undersigned, a Hetery Public, in and found qualified, personally appeared Roberts M. Netwalf J his onth asknowledged himself to be there President being and the purpose therein contained by subscribing therete to self as witness whereout, and causing the compared seel in witness whereout, investments as it may have and and after the streets as shown hereon to the public assessment of the streets as shown hereon to the streets of	shown hereon to the public use forever. We hereby not, and that said property is not ensumbered by any tames at the said State and County at Hemphia, Saily commissioned re, with whom I am personally sequainted, and who upon Guaranty Hertgage and Trust Company, the within named therised so to do, executed the foregoing instrument for the name of Guaranty Hortgage and Trust Company by himto he affined therete, and attested by its Secretary. Timed my Hotarial Seal at my office in Hemphia, this 1962. Hetany Public. Hy commission expires Amer. A 1965 process, hereby adopt this as our plan of subdivision and a ferever. I hereby cartify that I am the nortgages, duly nembered by any tames which have because the and payable, rigages. For said State and County at Hemphia, Saily commissioned than I am personally acquainted and who upon his outh is for the purpose therein contained. In witness whereof, and et my office in Hemphia, Teamoscoe, this the STL. Notary Public.	STATE OF TENNESSEE COUNTY OF SHELEY Be, the underwigned, The Downtowner Corporation, owner plan of subdivision and dedicate the streets as shown we are the emere, duly authorized so to ast, and the become due and payable. THE DOWNTOWNER CORPORATION BY O. F. Mathews, President. STATE OF TENNESSEE COUNTY OF SHELEY Before me, the underwigned, a Notary Public in and for and qualified, personally appeared L.F. Hathews, with subscribing therete the mass of The Downtowner such President being authorized so to do, assessed to subscribing therete the mass of The Downtowner Corpor seal to be affined therete, and attented by its Secret affined my notarial Seal at my effice in Memphia, Tel APPROVED MY MEMCHIS AND SHELEY COUNTY PLANNING COMMIS BY APPROVED MY SHELEY COUNTY COMMISSIONERS BY STATE OF TENNESSEE COUNTY OF SHELEY Filed for registration moted in Note Book No. 1 Page 1 Page 1 Page Page	rs of the property shows hereon, hereby adopt this as our hereon to the public use forever. We hereby certify that it said property is not encumbered by any taxes which have lead property is not encumbered by any taxes which have local Holder, Secretary. The said State and County at Memphis, duly consists ones was a whom I am personally acquainted, and who upon his said as of Corporation, the within maned bargainer, and the lead in faction by himself as President, and counting the perparate what. In witness whereof, I have hereunte set my hand and measure, this the The any of Mary 1962. Hy commission empires And Mary Director. Commissioner. Date 12 Toly 1962.
We, the undersigned, Guaranty Mortgage and Trust Compass as our plan of subdivision and dedicate the structs as certify that we are the owners, fully anthorized as to which have become due and payable. GUARANTY MORTGAGE AND THESE COMPANY By MILLY CONTROLS AND THESE COMPANY By GUARANTY OF SHELEY Refure me, the undersigned, a Netary Public, in and found qualified, personally appeared Robert M. Metealf J his outh asknowledged himself to be these President of bargained, And Ahat he as such lims President being with purposey therein contained by subscribing therete self as New President, and causing the corporate coal in withness whereout, I have presume set my hand and aff the structs as shown harvon to the public assentance of the structure as an analysis of the structure as a shown harvon to the public assentance of the structure as an analysis of the structure as a shown harvon to the public assentance of Tennessee Gourty Of Sheling STATE OF TENNESSEE GOURTY OF SHELEY By Tennessee Courty and that anid property is not as an analysis of the structure of the foregoing instrument is have heavenly as an and affined my Motarial Scheme of the structure of the str	shown hereon to the public use forever. We hereby set, and that said property is not ensumbered by any terms of the said State and County of Resphis, daily commissioned respectively Merigage and Trust Company, the within mend tharised so to do, executed the foregoing instrument for the name of Genranty Hortques and Trust Company by himbe mene of Genranty Hortques and Trust Company by himbe be affined therete, and attested by its Secretary. Timed my Hotarial Seal at my office in Homphia, this 1962a. Heterry Public. My commission expires January 1965. Heterry Public. My commission of mandal and the mortgages, duly nembered by any tenses which have become due and payable. Heterry Public. My expensional and who upon his oath is for the purpose therein contained. In vitaces whereof, and of my office in Hemphia, Tennesses, this the State Mortary Public. Hotary Public.	STATE OF TENNESSEE COUNTY OF SHELEY We, the undersigned, The Downtesseer Corporation, came plan of subdivision and dedicate the streets as shown we are the emerge, duly authorized so to ast, and the became due and payable. THE DOWNTHINES CORPORATION THE DOWNTHINES CORPORATION STATE OF TENNESSEE COUNTY OF SHELEY Defere me, the undersigned, a Motary Public in and function qualified, personally appeared L.T. Enthews, with asknowledged himself to be President of The Downtowns such President being authorized so to to, exceeted the subscribing thereto the mass of the Downtowns cape well to be affired thereto, and attested by its Secretized by Motarial Scal at my office in Hemphia, Telegraphy of the Secretized Marketing and Secretized Secretized Marketing COUNTY PLANNING COMMITS APPROVED BY SHELEY GOUNTY COMMISSIONERS BY APPROVED BY SHELEY GOUNTY COMMISSIONERS BY APPROVED BY SHELEY GOUNTY COMMISSIONERS BY APPROVED BY SHELEY GOUNTY OF SHELEY Filed for registration moted in Mote Book Me. In Record Book Me. Page The Sheley Commission of the Secretized Secretiz	rs of the property shows hereon, hereby adopt this as our hereon to the public use forever. We hereby certify that it said property is not encumbered by any taxes which have lead property is not encumbered by any taxes which have local Holder, Secretary. The said State and County at Memphis, duly consists ones was a whom I am personally acquainted, and who upon his said as of Corporation, the within maned bargainer, and the lead in faction by himself as President, and counting the perparate what. In witness whereof, I have hereunte set my hand and measure, this the The any of Mary 1962. Hy commission empires And Mary Director. Commissioner. Date 12 Toly 1962.
We, the unicareigned, Guaranty Mortgage and Trust Compass our plan of subdivision and dedicate the streets as certify that we are the emears, duly enthorized as to which have become due and payable. GUARANT MORTGAGE AND THEST COMPANY By Hith And THEST COMPANY By Hith And THEST COMPANY By Hith And The STATE OF TERRIESEE COUNTY OF SHELEY Before me, the undersigned, a Metary Public, in and for end qualified, personally appeared Robert M. Metcalf J his Just selectly death of bargaines, and that he as such lines President being an the purpost therein contained by subscribing therete the self or William President being an withings whereof, A inventorized set my hand and after the Territory of SHELEY I, the undersigned, mortgages of the property shows he dedicate the streets as shown hereon to the public was anthorized so to not, and that said property is not entitled the streets as shown hereon to the public was acknowledged that he expected the foregoing instrument is have hereunly set my hand and affixed my notarial Scharge of the property shows in the undersigned, a Metary Public, in and for each qualified, personally appeared F.A. Neaver, with a schrawfedged that he expected the foregoing instrument is have hereunly set my hand and affixed my notarial Scharge of the property of the pro	shown hereon to the public use forever. We hereby not, and that said property is not encumbered by any terms of the said State and County of Homphia, the commissioned re, with when I am personally sequainted, and who upon Guaranty Hortgage and Trust Company, the within manuel therined so to do, executed the foregoing instrument for the name of Guaranty Hortgage and Trust Gampany by himbe to be affined thereto, and attended by its Secretary. Timed my Hotarial Seal at my effice in Homphia, this 1962. Hotany Public. Hy commission expires found, 1965. Hotany Public. Hy commission expires found, 1965. Hotany Public and County that I am the nortgages, duly sembored by any tames which have become due and payable. Tigages. For said State and Gounty at Homphia, this witness whereof, and of or the purpose therein contained. In witness whereof, and at my office in Homphia, Tanascoo, this the State Public. Hotany Public. Hotany Public. Shown hereon designated Section Therefore the food water of use affection the velocity and volume of water entering of use affection the velocity and volume of water entering of use affection the velocity and volume of water entering	STATE OF TENNESSEE COUNTY OF SEELEY We, the undersigned, The Downtesseer Corporation, came plan of subdivision and dedicate the streets as shown we are the emers, duly authorized so to ast, and the became due and payable. THE DOWNTHINES CORPORATION BY A. P. Mathews, President. STATE OF TENNESSEE COUNTY OF SHELEY Defere me, the undersigned, a Notary Public in and furnity of SHELEY Defere me, the undersigned, a Notary Public in and furnity of SHELEY Defere me, the undersigned, a Notary Public in and furnity of SHELEY Defere me, the undersigned, a Notary Public in and furnity of SHELEY Defere me, the undersigned, a Notary Public in and furnity of SHELEY Defere me, the undersigned, a Notary Public in and furnity of SHELEY Defere me, the undersigned, a Notary Public in and furnity of SHELEY APPROVED MY NEWFILE SHELEY COUNTY PLANNING COMMITS By APPROVED MY SHELEY GOUNTY COMMISSIONERS By APPROVED MY SHELEY GOUNTY COMMISSIONERS BY APPROVED MY SHELEY Filed for registration moted in Note Book No. Page In Record Book No. Page	rs of the property shows hereon, hereby adopt this as our hereon to the public use forever. We hereby certify that it said property is not encumbered by any taxes which have lead property is not encumbered by any taxes which have local Holder, Secretary. The said State and County at Memphis, duly consists ones was a whom I am personally acquainted, and who upon his said as of Corporation, the within maned bargainer, and the lead in faction by himself as President, and counting the perparate what. In witness whereof, I have hereunte set my hand and measure, this the The any of Mary 1962. Hy commission empires And Mary Director. Commissioner. Date 12 Toly 1962.
We, the undersigned, Guaranty Mortgage and Trust Compass as our plan of subdivision and dedicate the structs as certify that we are the owners, fully anthorized as to which have become due and payable. GUARANTY MORTGAGE AND THESE COMPANY By MILLY CONTROLS AND THESE COMPANY By GUARANTY OF SHELEY Refure me, the undersigned, a Netary Public, in and found qualified, personally appeared Robert M. Metealf J his outh asknowledged himself to be these President of bargained, And Ahat he as such lims President being with purposey therein contained by subscribing therete self as New President, and causing the corporate coal in withness whereout, I have presume set my hand and aff the structs as shown harvon to the public assentance of the structure as an analysis of the structure as a shown harvon to the public assentance of the structure as an analysis of the structure as a shown harvon to the public assentance of Tennessee Gourty Of Sheling STATE OF TENNESSEE GOURTY OF SHELEY By Tennessee Courty and that anid property is not as an analysis of the structure of the foregoing instrument is have heavenly as an and affined my Motarial Scheme of the structure of the str	shown hereon to the public use forever. We hereby not, and that said property is not encumbered by any terms of the said State and County of Homphia, the commissioned re, with when I am personally sequainted, and who upon Guaranty Hortgage and Trust Company, the within manuel therined so to do, executed the foregoing instrument for the name of Guaranty Hortgage and Trust Gampany by himbe to be affined thereto, and attended by its Secretary. Timed my Hotarial Seal at my effice in Homphia, this 1962. Hotany Public. Hy commission expires found, 1965. Hotany Public. Hy commission expires found, 1965. Hotany Public and County that I am the nortgages, duly sembored by any tames which have become due and payable. Tigages. For said State and Gounty at Homphia, this witness whereof, and of or the purpose therein contained. In witness whereof, and at my office in Homphia, Tanascoo, this the State Public. Hotany Public. Hotany Public. Shown hereon designated Section Therefore the food water of use affection the velocity and volume of water entering of use affection the velocity and volume of water entering of use affection the velocity and volume of water entering	STATE OF TENNESSEE COUNTY OF SHELEY We, the undersigned, The Downtesseer Corporation, came plan of subdivision and dedicate the streets as shown we are the emerge, duly authorized so to ast, and the became due and payable. THE DOWNTHINES CORPORATION THE DOWNTHINES CORPORATION STATE OF TENNESSEE COUNTY OF SHELEY Defere me, the undersigned, a Motary Public in and function qualified, personally appeared L.T. Enthews, with asknowledged himself to be President of The Downtowns such President being authorized so to to, exceeted the subscribing thereto the mass of the Downtowns cape well to be affired thereto, and attested by its Secretized by Motarial Scal at my office in Hemphia, Telegraphy of the Secretized Marketing and Secretized Secretized Marketing COUNTY PLANNING COMMITS APPROVED BY SHELEY GOUNTY COMMISSIONERS BY APPROVED BY SHELEY GOUNTY COMMISSIONERS BY APPROVED BY SHELEY GOUNTY COMMISSIONERS BY APPROVED BY SHELEY GOUNTY OF SHELEY Filed for registration moted in Mote Book Me. In Record Book Me. Page The Sheley Commission of the Secretized Secretiz	rs of the property shows hereon, hereby adopt this as our hereon to the public use forever. We hereby certify that it said property is not encumbered by any taxes which have lead property is not encumbered by any taxes which have local Holder, Secretary. The said State and County at Memphis, duly consists ones was a whom I am personally acquainted, and who upon his said as of Corporation, the within maned bargainer, and the lead in faction by himself as President, and counting the perparate what. In witness whereof, I have hereunte set my hand and measure, this the The any of Mary 1962. Hy commission empires And Mary Director. Commissioner. Date 12 Toly 1962.
We, the undersigned, Guaranty Mortgage and Trust Compass as our plan of subdivision and dedicate the structs as certify that we are the owners, fully anthorized as to which have become due and payable. GUARANTY MORTGAGE AND THESE COMPANY By MILLY CONTROLS AND THESE COMPANY By GUARANTY OF SHELEY Refure me, the undersigned, a Netary Public, in and found qualified, personally appeared Robert M. Metealf J his outh asknowledged himself to be these President of bargained, And Ahat he as such lims President being with purposey therein contained by subscribing therete self as New President, and causing the corporate coal in withness whereout, I have presume set my hand and aff the structs as shown harvon to the public assentance of the structure as an analysis of the structure as a shown harvon to the public assentance of the structure as an analysis of the structure as a shown harvon to the public assentance of Tennessee Gourty Of Sheling STATE OF TENNESSEE GOURTY OF SHELEY By Tennessee Courty and that anid property is not as an analysis of the structure of the foregoing instrument is have heavenly as an and affined my Motarial Scheme of the structure of the str	shown hereon to the public use forever. We hereby not, and that said property is not encumbered by any terms of the said State and County of Homphia, the commissioned re, with when I am personally sequainted, and who upon Guaranty Hortgage and Trust Company, the within manuel therined so to do, executed the foregoing instrument for the name of Guaranty Hortgage and Trust Gampany by himbe to be affined thereto, and attended by its Secretary. Timed my Hotarial Seal at my effice in Homphia, this 1962. Hotany Public. Hy commission expires found, 1965. Hotany Public. Hy commission expires found, 1965. Hotany Public and County that I am the nortgages, duly sembored by any tames which have become due and payable. Tigages. For said State and Gounty at Homphia, this witness whereof, and of or the purpose therein contained. In witness whereof, and at my office in Homphia, Tanascoo, this the State Public. Hotany Public. Hotany Public. Shown hereon designated Section Therefore the food water of use affection the velocity and volume of water entering of use affection the velocity and volume of water entering of use affection the velocity and volume of water entering	STATE OF TENNESSEE COUNTY OF SHELEY We, the undersigned, The Downtowner Corporation, came plan of subdivision and seddence the streets as shown we are the emers, duly anthorized so to ast, and the become due and payable. THE DOWNTOWNER CORPORATION W. F. Mathews, Fresident. STATE OF TENNESSEE COUNTY OF SHELEY Defere me, the undersigned, a Notary Public in and for and qualified, personally appeared L.F. Enthews, with acknowledged himself to be President of The Downtowns such President being entherized so to do, assessed himself to be actioned at the Downtowns Corpons seel to be affired therete, and attented by its Seery affixed my notarial Seal at my office in Mamphia, Tenders and Mamphia, Tenders and Manual Seal at my office in Mamphia, Tenders and Manual Se	rs of the property shows hereon, hereby adopt this as our hereon to the public use forever. We hereby certify that it said property is not encumbered by any taxes which have lead property is not encumbered by any taxes which have local Holder, Secretary. The said State and County at Memphis, duly consists ones was a whom I am personally acquainted, and who upon his said as of Corporation, the within maned bargainer, and the lead in faction by himself as President, and counting the perparate what. In witness whereof, I have hereunte set my hand and measure, this the The any of Mary 1962. Hy commission empires And Mary Director. Commissioner. Date 12 Toly 1962.

SHELBY COUNTY, TENNESSEE
APRIL 1962 SCALE: 1"= 100"



4471 SOUTH THIRD Page 1 of 2

Fayez 3rd, Inc. 4315 S 3RD STREET Memphis, TN 38109-5222 The Bray Firm 2950 Stage Plaza North Bartlett, TN 38134

Owner

Engineer

Westwood Common LLC PO Box 1509 Collierville, TN 38027 Resident 4465 US Highway 61 Memphis, TN 38109 Wilson Call PO Box 2071 Southaven, MS 38671

Resident 4425 Highway 61 Memphis, TN 38109 Mount Vernon Baptist Church Westwood 620 Parkrose Rd Memphis, TN 38109

Kirby Carter 796 Ledbetter Ave Memphis, TN 38109

Resident 4405 Highway 61 Memphis, TN 38109 Shelby County Tax Sale 18.03 PO Box 2751 Memphis, TN 38101

Resident 4389 Highway 61 Memphis, TN 38109

Marzie, Sandra, & Anna Fayne & Cora Rhynes 4408 Ford Rd Memphis, TN 38109

Ardentria & Michael Richmond 4392 Ford Cv Memphis, TN 38109 Lawanda Longstreet 4388 Ford Cv Memphis, TN 38109

Commission Against Senseless Killing LLC

PO Box 1894 Memphis, TN 38101 Belgravia Square LLC 11 S Orleans St Memphis, TN 38103 Bobbie Brown 601 Parkrose Ave Memphis, TN 38109

Voris Wilson 4474 Melwood St Memphis, TN 38109

Annie Hall 4480 Melwood St Memphis, TN 38109 Regina Tatum & Terris King 6739 Olivia Forest Rd Memphis, TN 38141

Resident 4484 Melwood St Memphis, TN 38109 Pratcher Property LLC 20165 N 67th Ave # 122A Glendale, AZ 85308

Lindsey Gordon 815 Rolling Brook Dr Sommerville, TN 38068

4471 SOUTH THIRD

Page 2 of 2

Whitehaven Congregation of Jehovah's

Witnesses 4053 Spiegel Dr Memphis, TN 38116 Resident 4545 Ford Rd Memphis, TN 38109 Issac & Grace Braxton 4506 S 3rd St Memphis, TN 38109

Resident 4506 Ford Rd Memphis, TN 38109 Husam Mahomoud 5201 Brook Hollow Pkwy Ste K

Resident 4474 S highway 61 Memphis, TN 381409

Kathy & Stacy Richards 1274 Hickory Ridge Rd Memphis, TN 38116 Resident 4460 Highway 61 Memphis, TN 38109

Norcross, GA 30071

Rayford White & Vera Lewis 4311 Whisper Trail Olive Branch, MS 38654

Resident 4444 S Highway 61 Memphis, TN 38109 Global Midsouth Corp 4432 S 3rd St Memphis, TN 38109



Shelby County Tennessee Shelandra Y. Ford

Shelby County Register

As evidenced by the instrument number shown below, this document has been recorded as a permanent record in the archives of the Office of the Shelby County Register.

18095055

09/18/2018 - 09:09 AM

05/ 10/ L	010 03.03 IMA
4 PGS	
TAMMY 1784735-18	095055
VALUE	195000.00
MORTGAGE TAX	0.00
TRANSFER TAX	721.50
RECORDING FEE	20.00
DP FEE	2.00
REGISTER'S FEE	1.00
WALK THRU FEE	0.00
TOTAL AMOUNT	744.50

SHELANDRA Y FORD

REGISTER OF DEEDS SHELBY COUNTY TENNESSEE

SPECIAL WARRANTY DEED

THIS INSTRUMENT WAS PREPARED BY
The Waddell Law Firm
9056 Stone Walk Place
Germantown, TN 38138

THIS INDENTURE, made and entered into as of the 17th day of September, 2018 by and between

John K. Walton,

hereinafter referred to as Grantor,

and

FAYEZ 3RD INC, a Tennessee corporation

hereinafter referred to as Grantee.

WITNESSETH: That for and in consideration of Ten Dollars (\$10.00), cash in hand paid, and other good and valuable considerations, the receipt of all of which is hereby acknowledged, the said Grantor has bargained and sold and does hereby bargain, sell, convey and confirm unto the said Grantee the following described real estate, situated and being in the County of Shelby, State of Tennessee:

Lot 5, Section E-1, Westwood Downs Subdivision, as shown on plat of record in Plat Book 26, Page 36, in the Register's Office of Shelby County, Tennessee, to which plat reference is hereby made for a more particular description of said Land.

Less and Except that portion conveyed to the State of Tennessee by deed of record at Instrument Number AK 1139 being more particularly described as follows:

Beginning at a point on the existing west right of way line of U.S. Highway 61 (53' CL-R.O.W.), said point being 150 feet north of the intersection of the west line of U.S. Highway 61 and the north line of Ford Road (40' CL-R.O.W.); thence S41°50'54" W, 120 feet to a point along the existing west right of way line to a point of curvature; thence along a curve to the right having a radius of 30 feet an arc distance of 47.12 feet to a point on the existing north right of way line of Ford Road; thence N 48°09'06" W, 1 foot to a point; thence N 41°50'54" E, 2 feet to a point of curvature; thence along a curve to the left having a radius of 30 feet an arc distance of 47.12 feet to a point of tangency; thence N 41°50'54" E, 118 feet to a point; thence S 48°09'06" E, 1 foot to the Point of Beginning.

Tax Parcel 075147 00014

Being part of the same property conveyed to John K. Walton by Warranty Deed of record at Instrument No. JX 7787, dated 12/20/1999 and recorded 12/28/1999, in the Register's Office of Shelby, Tennessee.

Grantor covenants and warrants this property is commercial in nature and is not part of Grantor's homestead.

Shelandra Y Ford Shelby County Register of Deeds: Instr. # 18095055

TO HAVE AND TO HOLD The aforesaid real estate, together with all the appurtenances and hereditaments thereunto belonging or in any wise appertaining unto the said Grantee, its heirs, successors and assigns in fee simple forever.

The said Grantor does hereby covenant with the Grantee that the Grantor is lawfully seized in fee of the aforedescribed real estate; that the Grantor has a good right to sell and convey the same; that the same is unencumbered except,

8.Shelby County Taxes for the year 2018, City of Memphis Taxes for the year 2019, Subdivision restrictions, building lines and easements of record in Plat Book 26, Page 36, Easements of record at Book 4869, Page 298; and Instrument Nos. M8 5359 and KW 5167, in the Register's Office of Shelby County, Tennessee

and that the title and quiet possession thereto Grantor will warrant and forever defend against the lawful claims of all persons claiming by, through, or under grantor, but against none other.

Whenever used, the singular number shall include the plural, the plural the singular, and the use of any gender shall be applicable to all genders.

WITNESS the signature of the Grantor (or caused its corporate name to be signed hereto by and through its proper officers duly authorized so to do) the day and year first above written.

John K. Walton

STATE OF TENNESSEE COUNTY OF SHELBY

Personally appeared before me, the undersigned Notary Public of the aforesaid County and State, John K. Walton, the within named bargainor, with whom I am personally acquainted (or proved to me on the basis of satisfactory evidence), and who acknowledged that he/she executed the within instrument for the purposes therein contained.

Witness my hand, at office, this 17th day of September, 2018.

Commission Expiration:

Notary Public

COMMISSION EXPIRES

STATE OF TENNESSEE COUNTY OF SHELBY

VALUATION AFFIDAVIT

I, or we, hereby swear or affirm that, to the best of affiant's knowledge, information, and belief, the actual consideration for this transfer or value of the property transferred, whichever is greater is \$195,000.00, which

Shelandra Y Ford Shelby County Register of Deeds: Instr. # 18095055

amount is equal to or greater than the amount which the property transferred would command at a fair and voluntary sale.

Subscribed and sworn to before me this 17th day of September, 2018.

Notary Public

Covenant Escrow Services, Inc. St. E. By COUNTING BY C

901-759-0409

STATE OF TENNESSEE Commission Expiration:
NOTARY PUBLIC
SELBY COMMISSION EXPIRES 9.28 FATTER SOLUTION FATTER S

PROPERTY ADDRESS:

4471 Highway 61, Memphis, TN 38109

NAME AND ADDRESS OF PROPERTY OWNER:

FAYEZ 3RD INC; 4315 Highway 61, Memphis, TN 38109

File No. 18-00357; Covenant Escrow Services, Inc. Title Co. T.G. No. I, J. Seth Waddell, do hereby make oath that I am a licensed attorney and/or the custodian of the electronic version of the attached document tendered for registration herewith and that this is a true and correct copy of the original document executed and authenticated according to law.

J. Seth Waddell

State of Tennessee

County of Shelby

Personally appeared before me, Joshua D. Asplund, a notary public for this county and state, (name of person making certification) who acknowledges that this certification of an electronic document is true and correct, and whose signature I have witnessed.

Notary's Signature

MY COMMISSION EXPIRES: 12-14-19



CITY OF MEMPHIS COUNCIL AGENDA CHECK OFF SHEET

Planning & Development ONE ORIGINAL DIVISION ONLY STAPLED TO DOCUMENTS Planning & Zoning COMMITTEE: 08/20/2024 DATE PUBLIC SESSION: 09/10/2024 DATE ITEM (CHECK ONE) X REQUEST FOR PUBLIC HEARING X RESOLUTION ORDINANCE Resolution pursuant to Chapter 9.6 of the Memphis and Shelby County Unified Development Code approving ITEM DESCRIPTION: a special use permit at the subject property located at 3306 Overton Crossing Street, known as case number SUP 2024-016 SUP 2024-016 CASE NUMBER: 3306 Overton Crossing Street LOCATION: COUNCIL DISTRICTS: District 7 and Super District 8 Memphis Business Academy OWNER/APPLICANT: Self + Tucker Architects REPRESENTATIVE: Special use permit to allow lighted athletic fields REQUEST: +/-19.5 AREA: The Division of Planning and Development recommended Approval with conditions RECOMMENDATION: The Land Use Control Board recommended Approval with conditions RECOMMENDED COUNCIL ACTION: Public Hearing Not Required Hearing - September 10, 2024 PRIOR ACTION ON ITEM: APPROVAL - (1) APPROVED (2) DENIED (1)DATE 05/09/2024 ORGANIZATION - (1) BOARD / COMMISSION (1) Land Use Control Board (2) GOV'T. ENTITY (3) COUNCIL COMMITTEE FUNDING: REQUIRES CITY EXPENDITURE - (1) YES (2) NO AMOUNT OF EXPENDITURE REVENUE TO BE RECEIVED SOURCE AND AMOUNT OF FUNDS **OPERATING BUDGET** CIP PROJECT # FEDERAL/STATE/OTHER POSITION PLANNER I DEPUTY ADMINISTRATOR ADMINISTRATOR DIRECTOR (JOINT APPROVAL) COMPTROLLER FINANCE DIRECTOR CITY ATTORNEY CHIEF ADMINISTRATIVE OFFICER

COMMITTEE CHAIRMAN



Memphis City Council Summary Sheet

SUP 2024-016

RESOLUTION PURSUANT TO CHAPTER 9.6 OF THE MEMPHIS AND SHELBY COUNTY UNIFIED DEVELOPMENT CODE APPROVING A SPECIAL USE PERMIT AT THE SUBJECT PROPERTY LOCATED AT 3306 OVERTON CROSSING, KNOWN AS CASE NUMBER SUP 2024-016

- This item is a resolution with conditions for a special use permit to allow lighted athletic fields; and
- The item may require future public improvement contracts.

LAND USE CONTROL BOARD RECOMMENDATION

At its regular meeting on *Thursday, May 9, 2024* the Memphis and Shelby County Land Use Control Board held a public hearing on the following application:

CASE NUMBER: SUP 2024-016

LOCATION: 3306 Overton Crossing Street

COUNCIL DISTRICT(S): District 7 and Super District 8

OWNER/APPLICANT: Memphis Business Academy

REPRESENTATIVE: Self + Tucker Architects

REQUEST: Special use permit to allow lighted athletic fields

EXISTING ZONING: Single-Family Residential – 6 (R-6)

AREA: +/-19.5 acres

The following spoke in support of the application: None

The following spoke in opposition the application: None

The Land Use Control Board reviewed the application and the staff report. A motion was made and seconded to recommend approval with conditions.

The motion passed by a vote of 8-0 on the consent agenda.

Respectfully,

Chloe Christion

Planner I

Land Use and Development Services
Division of Planning and Development

Chlor Christian

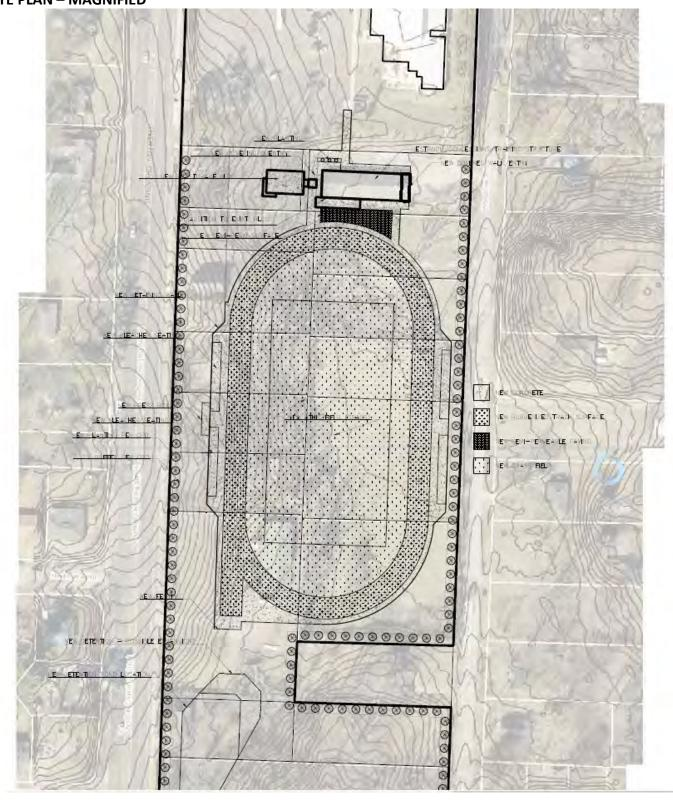
Cc: Committee Members

File

SUP 2024-016 CONDITIONS

- 1. The site lighting shall be turned off no later than 10PM.
- 2. Music should not be played, nor public address system announcements later than 9:30PM.
- 3. No athletic field lighting poles shall exceed 80 feet in height.
- 4. A detailed photometric lighting plan and landscaping plan shall be provided o the Division of Planning and Development as a part of the Administrative Site Plan Review process prior to permit issuance.

SITE PLAN – MAGNIFIED



RESOLUTION PURSUANT TO CHAPTER 9.6 OF THE MEMPHIS AND SHELBY COUNTY UNIFIED DEVELOPMENT CODE APPROVING A SPECIAL USE PERMIT AT THE SUBJECT PROPERTY LOCATED AT 3306 OVERTON CROSSING, KNOWN AS CASE NUMBER SUP 2024-016

WHEREAS, Chapter 9.6 of the Memphis and Shelby County Unified Development Code, being a section of the Joint Ordinance Resolution No. 5367, dated August 10, 2010, authorizes the Council of the City of Memphis to grant a special use permit for certain stated purposes in the various zoning districts; and

WHEREAS, Memphis Business Academy filed an application with the Memphis and Shelby County Division of Planning and Development to allow lighted athletic fields; and

WHEREAS, the Division of Planning and Development has received and reviewed the application in accordance with procedures, objectives, and standards for special use permits as set forth in Chapter 9.6 with regard to the proposed development's impacts upon surrounding properties, availability of public facilities, both external and internal circulation, land use compatibility, and that the design and amenities are consistent with the public interest; and has submitted its findings and recommendation concerning the above considerations to the Land Use Control Board; and

WHEREAS, a public hearing in relation thereto was held before the Memphis and Shelby County Land Use Control Board on May 9, 2018, and said Board has submitted its findings and recommendation concerning the above considerations to the Council of the City of Memphis; and

WHEREAS, the Council of the City of Memphis has reviewed the aforementioned application pursuant to Tennessee Code Annotated Section 13-4-202(B)(2)(B)(iii) and has determined that said development is consistent with the Memphis 3.0 General Plan; and

WHEREAS, the Council of the City of Memphis has reviewed the recommendation of the Land Use Control Board and the report and recommendation of the Division of Planning and Development and has determined that said development meets the objectives, standards and criteria for a special use permit, and said development is consistent with the public interests.

NOW, THEREFORE, BE IT RESOLVED, BY THE COUNCIL OF THE CITY OF MEMPHIS, that, pursuant to Chapter 9.6 of the Memphis and Shelby County Unified Development Code, a special use permit is hereby granted for the request use in accordance with the attached conditions.

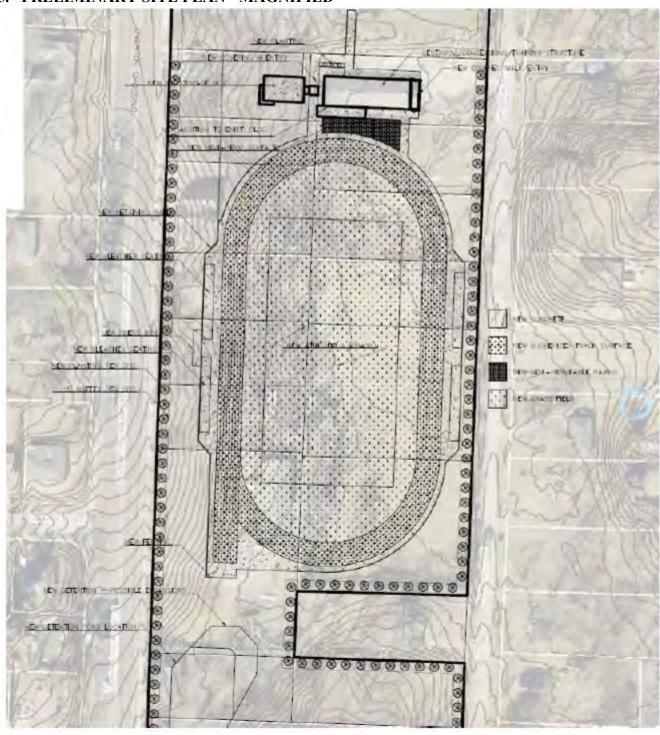
BE IT FURTHER RESOLVED, that this permit merely authorizes the filing of applications to acquire a Certificate of Use and Occupancy, or a Building Permit, and other required permits and approvals, provided that no such Certificate of Use and Occupancy shall be granted until all conditions imposed by the Council of the City of Memphis have been met.

BE IT FURTHER RESOLVED, that this Resolution take effect from and after the date it shall have been passed by this Council of the City of Memphis, and become effective as otherwise provided by law, and thereafter shall be treated as in full force and effect by virtue of passage thereof by the Council of the City of Memphis, the public welfare requiring same.

CONDITIONS

- 1. The site lighting shall be turned off no later than 10:00PM.
- 2. Music should not be played, nor public address system announcements later than 9:30PM.
- 3. No athletic field lighting poles shall exceed 80 feet in height.
- **4.** A detailed photometric lighting plan and landscaping plan shall be provided to the Division of Planning and Development as a part of the Administrative Site Plan Review process prior to permit issuance.

5. PRELIMINARY SITE PLAN - MAGNIFIED



ATTEST:

CC: Division of Planning and Development
- Land Use and Development Services
- Office of Construction Enforcement

dpd STAFF REPORT

AGENDA ITEM: 16 **L.U.C.B. MEETING:** May 9, 2024

CASE NUMBER: SUP 2024-016

LOCATION: 3306 Overton Crossing Street

COUNCIL DISTRICT: District 7 and Super District 8

OWNER/APPLICANT: Memphis Business Academy

REPRESENTATIVE: Self + Tucker Architects

REQUEST: Special use permit to allow lighted athletic fields

EXISTING ZONING: Single-Family Residential – 6 (R-6)

CONCLUSIONS

1. The request is a Special Use Permit to allow a lighted football field at Memphis Business Academy.

- 2. The athletic field and associated facilities (concession area, restrooms, and training areas) are permitted by right as accessory uses to the Memphis Business Academy as a private school; however, the proposed athletic lighting necessitates the filing of a Special Use Permit.
- 3. The applicant has provided a preliminary site plan and a final site plan with a photometrics plan and landscaping plan is in progress. Staff is requesting a detailed photometrics plan and lighting shut-off time of no later than 10:00pm and landscaping plan with adequate landscaping buffer of along property lines abutting residential uses be submitted as a part of the Administrative Site Plan Review Process.
- 4. The granting of this special use permit will not cause substantial detriment to the public good, nor will it substantially impair the intent and purpose of an adopted plan or the Unified Development Code (UDC), not will it be injurious to the neighborhood or the general welfare, and it will be in harmony with the purpose and intent of the UDC.

CONSISTENCY WITH MEMPHIS 3.0

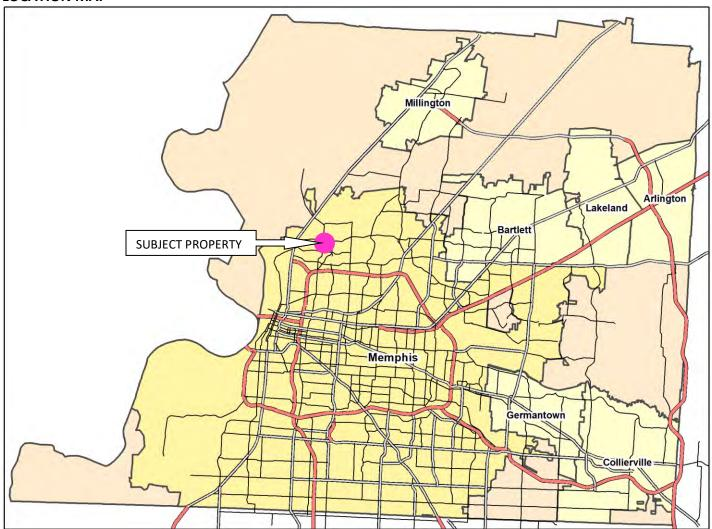
This proposal is consistent with the Memphis 3.0 General Plan per the land use decision criteria. See further analysis on page 18-21 of this report.

RECOMMENDATION:

Approval with conditions

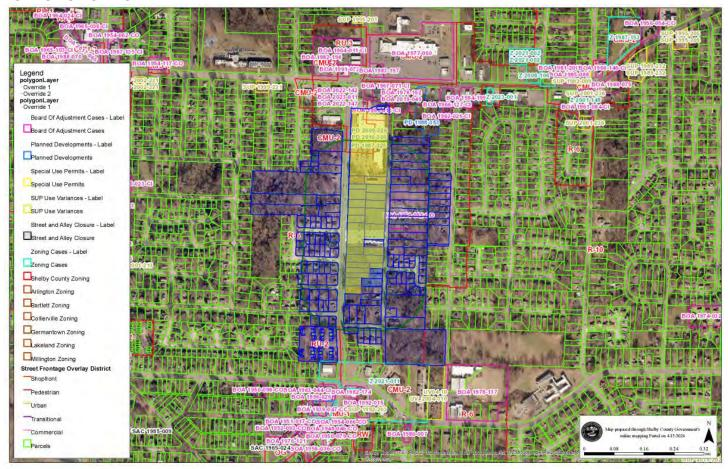
Staff Writer: Chloe Christion E-mail: chloe.christion@memphistn.gov

LOCATION MAP



Subject property located within the pink circle

PUBLIC NOTICE VICINITY MAP



Subject property highlighted in yellow

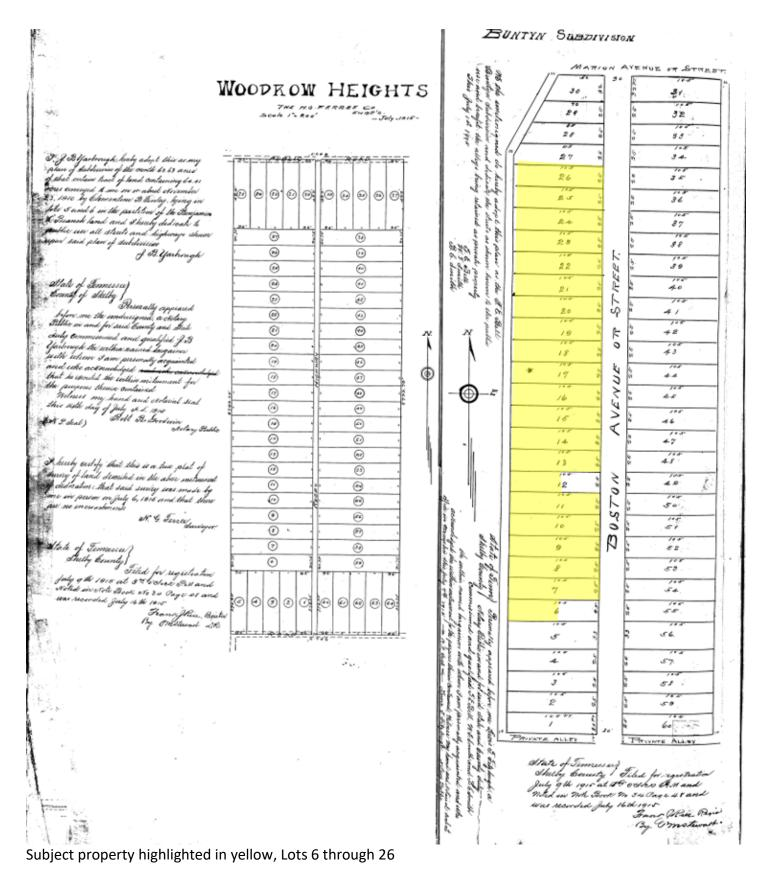
PUBLIC NOTICE DETAILS

In accordance with Sub-Section 9.3.4A of the Unified Development Code, a notice of public hearing is required to be mailed and signage posted. A total of 140 notices were mailed on April 10, 2024, see pages 21-22 of this report for a copy of said notice. Additionally, one sign was posted at the subject property, see page 24 of this report for a copy of the sign affidavit.

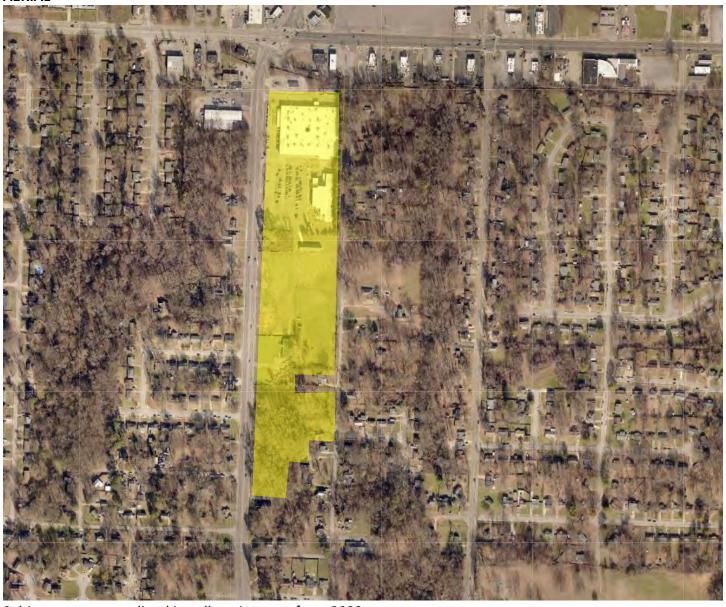
NEIGHBORHOOD MEETING

The meeting was held at 9:00 am on Monday, April 29, at Memphis Business Academy Auditorium at 3306 Overton Crossing Street.

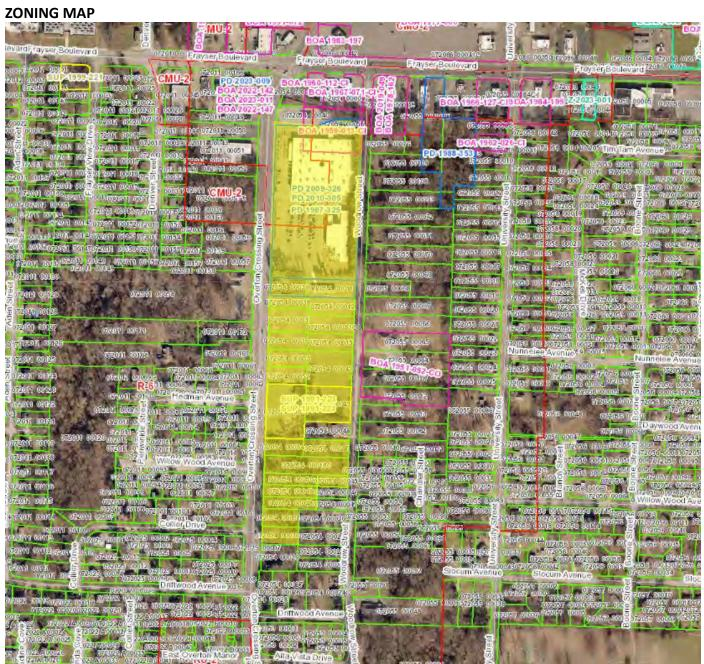
WOODROW HEIGHTS SUBDIVISION (PLAT BOOK 7 PAGE 45)



AERIAL




Subject property outlined in yellow, imagery from 2023



Subject property highlighted in yellow, imagery from 2023

LAND USE MAP





Subject properties indicated by a pink star

SITE PHOTOS



View of subject property from Overton Crossing Street looking east.



View of subject property from Overton Crossing Street looking east.




View of subject property from Woodrow Street looking west.



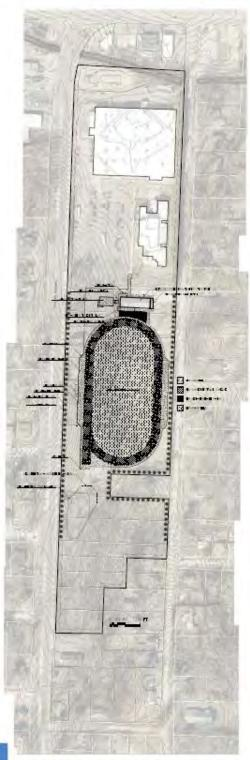
View of subject property from Woodrow Street looking west.

SURVEY



PRELIMINARY SITE PLAN

MBA Athletic Complex - Preliminary Site Plan - 2024.03.02

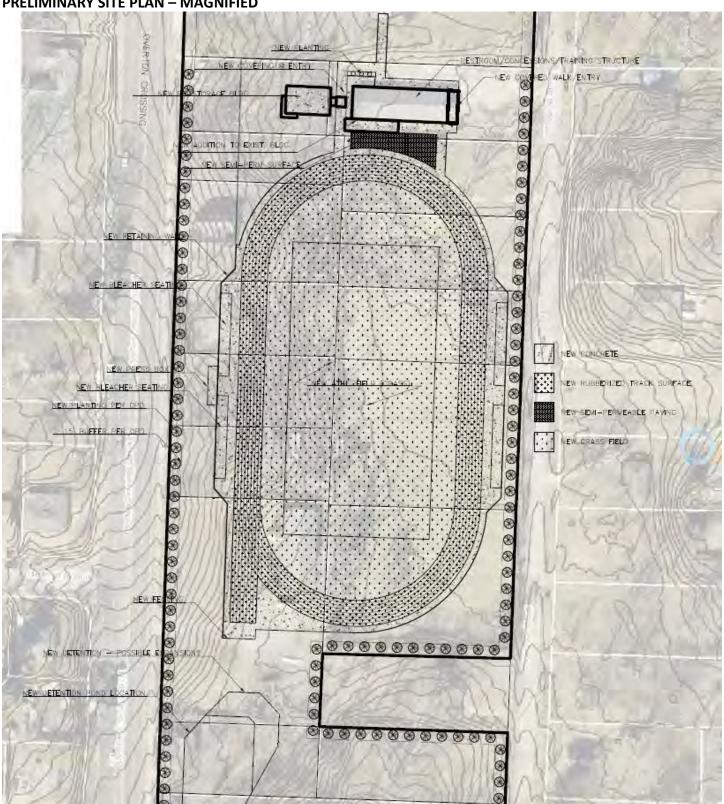




SELF+TUCKER ARCHITECTS

480 Dr. M. L. King, Jr. Ave | Suite 201| Memphis, TN | 38126 | O: 901-261-1505 | F: 901-261-1515 | E-Mail: info@selflucker.com | www.selflucker.com

PRELIMINARY SITE PLAN – MAGNIFIED



CASE REVIEW

Request

The request is a special use permit to allow lighted athletic fields for Memphis Business Academy.

Approval Criteria

Staff agrees the approval criteria in regard special use permits as set out in Section 9.6.9 of the Unified Development Code are met.

9.6.9 Approval Criteria

No special use permit or planned development shall be approved unless the following findings are made concerning the application:

9.6.9A	The project will not have a substantial or undue adverse effect upon adjacent property, the
	character of the neighborhood, traffic conditions, parking, utility facilities and other matters
	affecting the public health, safety, and general welfare.
0.60D	The project will be constructed arranged and energial so as to be compatible with the

- 9.6.9B The project will be constructed, arranged and operated so as to be compatible with the immediate vicinity and not interfere with the development and use of adjacent property in accordance with the applicable district regulations.
- 9.6.9C The project will be served adequately by essential public facilities and services such as streets, parking, drainage, refuse disposal, fire protection and emergency services, water and sewers; or that the applicant will provide adequately for such services.
- 9.6.9D The project will not result in the destruction, loss or damage of any feature determined by the governing bodies to be of significant natural, scenic or historic importance.
- 9.6.9E The project complies with all additional standards imposed on it by any particular provisions authorizing such use.
- 9.6.9F The request will not adversely affect any plans to be considered (see Chapter 1.9), or violate the character of existing standards for development of the adjacent properties.
- 9.6.9G The governing bodies may impose conditions to minimize adverse effects on the neighborhood or on public facilities, and to ensure compatibility of the proposed development with surrounding properties, uses, and the purpose and intent of this development code.
- 9.6.9H Any decision to deny a special use permit request to place, construct, or modify personal wireless service facilities shall be in writing and supported by substantial evidence contained in a written record, per the Telecommunications Act of 1996, 47 USC 332(c)(7)(B)(iii). The review body may not take into account any environmental or health concerns.

Site Details

Address:

3306 Overton Crossing Street

Parcel IDs:

072054 00048, 072054 00049, 072054 00050, 072054 00018C, 072054 00034, 072054 00017, 072054 00051, 072054 00043, 072054 00052, 072054 00042, 072054 00053, 072054 00015, 072054 00036, 072054 00013C, 072054 00037, 072054 00012, 072054 00038, 072054 00011, 072054 00039, 072054 00054

Area:

Staff Report SUP 2024-016 May 9, 2024 Page 14

+/- 19.5 acres

Description:

The subject property is known as Lots 6 through 26 of Woodrow Heights subdivision and Memphis Business Academy Planned Development (PD 10-305). The lots are zoned Residential Single-Family – 6 (R-6). Lots are designated multifamily, single family, institutional and vacant with a sprinkling of mature trees along the southwestern portion. The total area of the subject properties is 11.5 acres. Memphis Business Academy Planned Development (PD 10-305) is located directly north of the lots. The properties have two street frontages along Overton Crossing Street and Woodrow Street.

Relevant Unified Development Code Clauses

UDC Sub-Section 2.5.2B: Special Use Review

Indicates a use may be permitted in the respective district only where approved by the governing bodies in accordance with Chapter 9.6, Special Use and Planned Development Review. Special uses are subject to all other applicable requirements of this development code, including all applicable use standards, except where such use standards are expressly modified by the governing bodies as part of the special use approval.

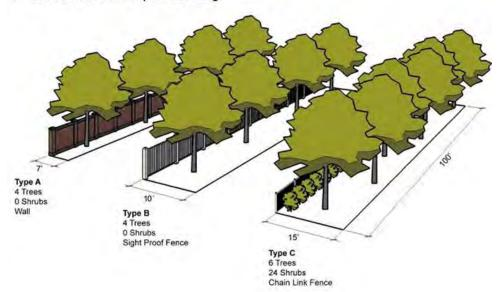
Analysis

The proposed athletic field and associated facilities are permitted by right as accessory uses to Memphis Business Academy per UDC Paragraph 2.9.1B(2), however the proposed site lighting necessitates the filing of a special use permit.

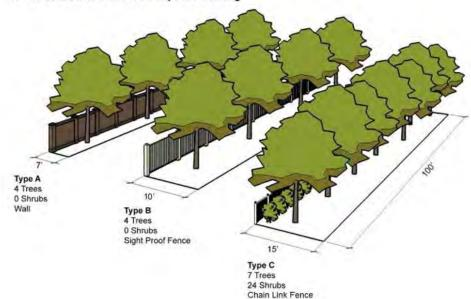
Site lighting will enhance the functionality of the proposed football field and increase safety. The applicant did not submit a detailed photometric lighting plan or landscaping plan for this special use permit. Staff has requested a photometric point-by-point lighting plan and landscaping plan be submitted as a part of the Administrative Site Plan Review (ASPR) process for review and approval by the Division of Planning and Development. As a part of the ASPR process, a Memorandum of Conformance (MOC) shall be issued to City Engineering for review of proposed grading and drainage plans and detention pond.

The landscaping plan should adhere to the requirements of UDC Paragraph 2.6.3E(1) and a Class III buffer shall be established along any side of the property within 400 feet of a residential use except as modified by UDC Paragraph 2.6.2C(1) which allows a minimum Class II, Type C landscaping buffer along the right-of-way since the proposed lighted field will be under the ownership of a school (see graphic below). The photometric plan shall indicate minimal foot candle spill light measurements along all property lines of the site and a lighting shut off time of no later than 10:00pm.

2. Class II Buffer - Low Impact Screening



3. Class III Buffer - Moderate Impact Screening



The granting of this special use permit will not cause substantial detriment to the public good, nor will it substantially impair the intent and purpose of an adopted plan or the Unified Development Code (UDC), nor will it be injurious to the neighborhood or the general welfare, and it will be in harmony with the purpose and intent of the UDC.

RECOMMENDATION

Staff recommends approval with conditions.

Conditions

- 1. The site lighting shall be turned off no later than 10:00pm.
- 2. Music should not be played, nor any public address system announced later than 9:30pm.
- 3. No athletic field lighting poles shall exceed 80 feet in height.

4. A detailed photometric lighting plan and landscaping plan shall be provided to the Division of Planning and Development as a part of the Administrative Site Plan Review Process prior to permit issuance.

DEPARTMENTAL COMMENTS

The following comments were provided by agencies to which this application was referred:

City Engineer: No comments received.

City Fire Division: No comments received.

City Real Estate: No comments received.

County Health Department: No comments received.

Shelby County Schools: No comments received.

Construction Code Enforcement: No comments received.

Memphis Light, Gas and Water: No comments received.

Office of Sustainability and Resilience: No comments received.

Office of Comprehensive Planning:

Comprehensive Planning Review of Memphis 3.0 Consistency

This summary is being produced in response to the following application to support the Land Use and Development Services department in their recommendation: SUP 2024-016: FRAYSER.

Site Address/Location: 3306 Overton Crossing St.

Overlay District/Historic District/Flood Zone: Not located in Overlay District, or Historic District, or Flood Zone

Future Land Use Designation: Anchor Neighborhood-Mix of Building Types (AN-M)

Street Type: Avenue

The applicant is seeking approval for a special use permit for installation of field and site-lighting.

The following information about the land use designation can be found on pages 76 - 122:

1. Future Land Use Planning Map



Red polygon indicates the application site on the Future Land Use Map

2. Land Use Description/Intent

Anchor Neighborhood-Mix of Building Types (AN-M) are walkable neighborhoods within a 5-10-minute walk of a Community Anchor. These neighborhoods are made up of a mix of single-unit and multi-unit housing. Graphic portrayal of AN-M is to the right.



"AN-M" Form & Location Characteristics

ACCELERATE: Primarily detached, single-family house-scale residences of 1-3 stories in height. Attached, house-scale single-family, duplexes, triplexes and quadplexes of 1-3 stories in height permitted on parcels within 200 feet of an anchor and at intersections where the presence of such housing type currently exists. Building-scale large homes and apartments of 2-4 stories in height permitted on parcels within 100 feet of an anchor; at intersections where the presence of such housing type currently exists at the intersection. Other housing and commercial types along avenues, boulevards and parkways as identified in the Street Types Map where same types exist on one or more adjacent parcels.

"AN-M" Zoning Notes

Generally compatible with the following zone districts: RU-2, RU-3, RU-4, R-SD, R-R, MDR, and CMU-1 when located along avenues, boulevards, and parkways as identified in the Street Types Map, in accordance with Form and characteristics listed above.

Existing, Adjacent Land Use and Zoning

Existing Land Use and Zoning: Institutional, Parking, Single-Family, and Vacant Adjacent Land Use and Zoning: Institutional, Multi-Family, Single-Family, and Commercial; R-6, CMU-1, CMU-2 **Overall Compatibility:** This requested use is compatible with the future land use description/intent, form & location characteristics, zoning notes, and existing, adjacent land use and zoning.

3. Degree of Change Map



Red polygon denotes the proposed site in Degree of Change area. The Degree of Change is Accelerate.

4. Degree of Change Description

Accelerate areas rely on a mix of primarily private and philanthropic resources along with some public resources to intensify the existing pattern of a place.

The proposed athletic field will speed up development activity.

5. Objectives/Actions Consistent with Goal 1, Complete, Cohesive, Communities

N/A

6. Pertinent Sections of Memphis 3.0 that Address Land Use Recommendations

N/A

Consistency Analysis Summary

The applicant is seeking approval for a special use permit with installation of field and site-lighting.

This requested use is compatible with the future land use description/intent, form & location characteristics, zoning notes, and existing, adjacent land use and zoning.

Accelerate areas rely on a mix of primarily private and philanthropic resources along with some public resources to intensify the existing pattern of a place.

The proposed athletic field will speed up development activity.

Based on the information provided, the proposal is **CONSISTENT** with the Memphis 3.0 Comprehensive Plan.

Summary Compiled by: Negin Hamidi, Comprehensive Planning.

140 Notices Mailed on 4/10/2024

MAILED PUBLIC NOTICE



City Half - 125 N. Main Street, Suite 468 - Memphis, Tennessee 38103

NOTICE OF PUBLIC HEARING

You have received this notice because you own or reside on a property that is near the site of a land use application filed with the Division of Planning and Development. The **MEMPHIS & SHELBY COUNTY LAND USE CONTROL BOARD** will hold a Public Hearing on the following application, pursuant to Sub-Section 9.3.4A of the Memphis & Shelby County Unified Development Code:

CASE NUMBER: SUP 2024-016

LOCATION: 3306 Overton Crossing Street

(SEE SITE PLAN ON REVERSE SIDE)

APPLICANT: Self + Tucker Architects

REQUEST: Special use permit to allow lighted athletic fields for the Memphis Business Academy.

THE LAND USE CONTROL BOARD PUBLIC MEETING WILL BE HELD:

DATE: Thursday, May 9, 2024

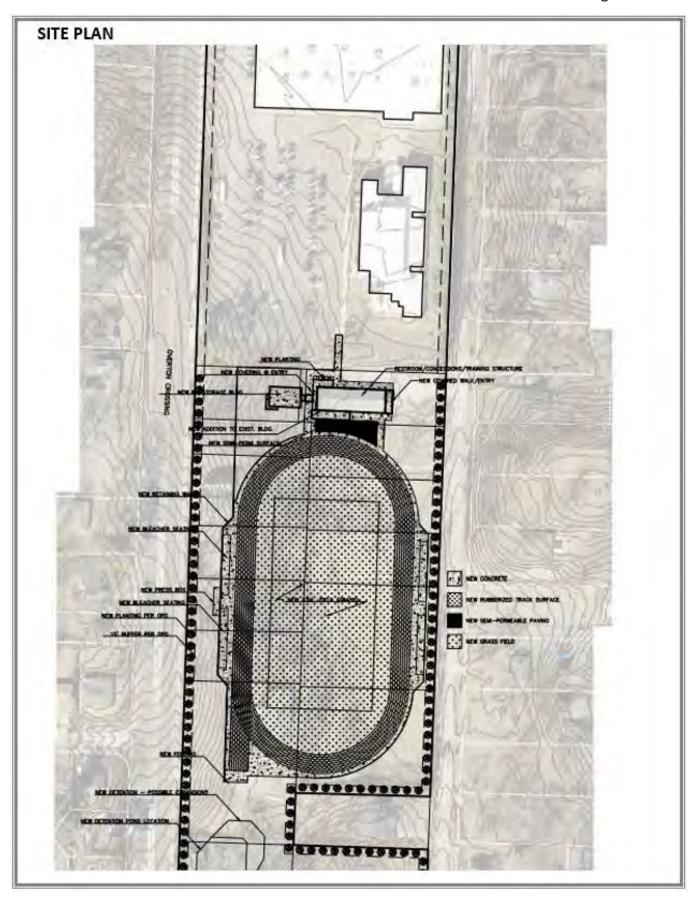
TIME: 9:00 AM

LOCATION: Council Chambers on the First Floor of City Hall, 125 N. Main Street

During the public hearing, the Board may recommend the approval or rejection of this item or hold the item for a public hearing at a subsequent Board meeting. For this case, the Board will make a recommendation to the legislative body; the legislative body will take final action at a later page.

Please note the Board may place this item on the <u>Consent Agenda</u>, which is considered at the beginning of the Board meeting. No individual public hearing will be held, nor will the Board debate items on the Consent Agenda unless a member of the audience, staff or Board requests that the item be removed from the Consent Agenda.

You are not required to attend this hearing, although you are welcome to do so if you wish to speak for or against this application. You may also contact Chloe Christion at chloe.christion@memphistn.gov or (901) 636-7494 to learn more about the proposal and/or to submit a letter of support or opposition no later than **Wednesday, May 1, 2024, at 8 AM**.



SIGN AFFIDAVIT

AFFIDAVIT

State of Tennessee / Steve Hallock	. being duly sworn, de	pose and say that at	11:00AM am/pm
on the 19th day of April	. 2024	, I posted 4 Public	Notice Sign(s)
pertaining to Case No. SUP 20			V 38127
providing notice of a Public H		ck one):	
X Land Use Control Bo	ard		
Board of Adjustment			
Memphis City Counc			
Shelby County Board			VV Subst
for consideration of a propo attached hereon and a cop hereto.	y of the sign purchase	e receipt or rental co	intract attached
5-1-5		04/19	2021
Owner, Applicant or Represe	entative	Date	
Subscribed and swom to bet	fore me this 19th da	ay of APRIL	, 20 <u>24</u> .
Notary Public		STATE OF	
My commission expires:	0.05/100/	TENNESSEE NOTARY PUBLIC	(%)

APPLICATION



Memphis and Shelby County Division of Planning and Development

East Service Center: 6465 Mullins Station Rd; Memphis, Tennessee 38134 Downtown Service Center: 125 N. Main Street; Memphis, Tennessee 38103

website: www.develop901.com

Record Summary for Special Use Permit

Record Detail Information

Record Type: Special Use Permit

Record Status: Processing

Opened Date: April 5, 2024

Record Number: SUP 2024-016

Expiration Date:

Record Name: MEMPHIS BUSINESS ACADEMY ATHLETIC COMPLEX

Description of Work: ATHLETIC FIELD AND ASSOCIATED FACILITIES, INCLUDING CONCESSION AREA, RESTROOMS, TRAINING AREAS - SPECIAL USE PERMIT SOUGHT SPECIFICALLY AS A REQUIREMENT FOR NECESSARY SITE LIGHTING - ALL OTHER ASPECTS OF THIS PROJECT

ARE ALREADY PERMITTED BY RIGHT

Parent Record Number:

Address:

3306 OVERTON CROSSING ST, MEMPHIS 38127

Owner Information

Primary

Owner Name

T MEM

MEMPHIS BUSINESS ACADEMY

Owner Address 2450 FRAYSER BLVD, MEMPHIS, TN 38127 Owner Phone

9013578680

Parcel Information

072054 00054

Data Fields

PREAPPLICATION MEETING

Name of DPD Planner Date of Meeting

Pre-application Meeting Type GENERAL PROJECT INFORMATION

Application Type

List any relevant former Docket / Case Number(s) related to previous applications on LATONYA HULL 02/27/2024 In Person

New Special Use Permit (SUP)

-2

Page 1 of 3 SUP 2024-016

GENERAL PROJECT INFORMATION

this site

Is this application in response to a citation, stop

work order, or zoning letter

If yes, please provide a copy of the citation, stop work order, and/or zoning letter along with any

other relevant information

APPROVAL CRITERIA

A) The project will not have a substantial or undue adverse effect upon adjacent property, the character of the neighborhood, traffic conditions, parking, utility facilities and other matters affecting the public health, safety, and general welfare

B) The project will be constructed, arranged and operated so as to be compatible with the immediate vicinity and not interfere with the development and use of adjacent property in accordance with the applicable district regulations

UDC Sub-Section 9.6.9C

UDC Sub-Section 9.6.9D

UDC Sub-Section 9.6.9E

UDC Sub-Section 9.6.9F

GIS INFORMATION

Case Layer

Central Business Improvement District Class

Downtown Fire District Historic District Land Use

Municipality

Overlay/Special Purpose District Zoning

State Route

Subdivision Planned Development District

Wellhead Protection Overlay District

No

-

PROJECT IS IN ACCORDANCE WITH THIS

STATEMENT

BOA1959-013-CI, PD09-326, PD10-305,

PD87-325

-No

No

-

MEMPHIS

-

--No

Page 2 of 3 SUP 2024-016

Contact Information

Name SELF + TUCKER ARCHITECTS Contact Type APPLICANT

Address

Phone (870)821-0569

Name STEVE M HALLOCK Contact Type

ARCHITECT / ENGINEER /

SURVEYOR Address

Phone (419)280-6223

Fee Information Invoice # Fee Item Quantity Status Balance Date Assessed Fees Special Use Permit Fee 1553508 6 285.00 INVOICED 0.00 04/05/2024 Per Acre (each acre or fraction thereof over 5 acre) 1553508 Credit Card Use Fee (.026 7.41 INVOICED 0.00 04/05/2024 1 x fee)

> Total Fee Invoiced: \$292.41 Total Balance: \$0.00

Payment Information

Payment Amount Method of Payment \$292.41 Credit Card

Page 3 of 3 SUP 2024-016

OWNER AFFIDAVIT



City Hall - 125 N. Main Street, Suite 468 - Memphis, Tennessee 38103 - (901) 636-6619

Property Owner's Affidavit

Memphis and Shelby County Unified Development Code Section 12.3.1

OWNER: Includes the holder of legal title as well as holders of any equitable interest, such as trust beneficiaries, contract purchasers, option holders, lessees under leases having an unexpired term of at least ten years, and the like. Whenever a statement of ownership is required by the Memphis and Shelby County Unified Development Code, full disclosure of all legal and equitable interest in the property is required. Memphis and Shelby County Unified Development Code Section 12.3.1.

I, April Bobo (Print Name) (S "Owner" as outlined in the Memphis and Shelby Count	gii Naile <i>j</i>	, state that I have read the definition of ode Section 12.3.1 and hereby state	of
that (select applicable box):			
I am the owner of record as shown on the currer holder of record as shown in the mortgage record contract; a mortgagee or vendee in possession;	ds of the county Register	of Deeds; purchaser under a land	
I have charge, care or control of the premises as guardian or lessee (and have included document		, administrator, assignee, receiver,	
of the property located at3306 OVERTON CROSSING STREET, MEMPHIS, TN 38127 and further identified by Assessor's Parcel Number072054 00054			
for which an application is being made to the Division of	of Planning and Develope	nent.	
Subscribed and sworn to (or affirmed) before me this	28 day of _May	in the year of 2024	_,
Signature of Notary Public		st 21, 2027 STATE state State	
		CONTROL STORY	

LETTER OF INTENT



Memphis Business Academy Athletic Complex - Special Use Permit | Letter of Intent

March 18, 2024

Memphis and Shelby County – Division of Planning and Development 125 N. Main Street Suite 468 Memphis, TN 38103 901.636.6619

The Memphis Business Academy Middle & High School (MBA) is in the design and planning stages to develop a new Athletic Field and Track with associated facilities, including a concession area, restrooms, and training areas. This Athletic Complex will allow the school to hold and host games and events for both MBA, as well as other schools on-site. No such facilities currently exist on the MBA campus.

While this Athletic Complex is permitted by-right, given existing zoning, this Special Use Permit is required for the installation of field and site-lighting, which will increase safety and security for the Complex and surrounding area.

MBA is prepared to move ahead with final design and construction pending approval.

Please feel free to reach out to us here at:

Self+Tucker Architects 480 Dr. M. L. King, Jr. Ave Suite 201 Memphis, TN 38126 C: 419.280.6223 O: 901.261.1505 F: 901.261.1515

E-Mail: steve.hallock@selftucker.com

Submitted by:

Steve Hallock, Project Manager

Date: 2023.08.02

480 Dr. M. L. King, Ir. Ave | Suize 201 | Memphis, TN | 38 | 26 | 0:901-261-1505 | F. 901-261-1515 | E-Mail. Info@selftucker.com | www.selftucker.com

Staff Report SUP 2024-016 May 9, 2024 Page 30

LETTERS RECEIVED

No letters received at the time of completion of this report.



Memphis and Shelby County Division of **Planning and Development**

East Service Center: 6465 Mullins Station Rd; Memphis, Tennessee 38134 Downtown Service Center: 125 N. Main Street:

Memphis, Tennessee 38103

website: www.develop901.com

Record Summary for Special Use Permit

Record Detail Information

Record Type: Special Use Permit Record Status: Processing

Opened Date: April 5, 2024

Expiration Date: Record Number: SUP 2024-016

Record Name: MEMPHIS BUSINESS ACADEMY ATHLETIC COMPLEX

Description of Work: ATHLETIC FIELD AND ASSOCIATED FACILITIES, INCLUDING CONCESSION AREA, RESTROOMS, TRAINING AREAS - SPECIAL USE PERMIT SOUGHT SPECIFICALLY AS A REQUIREMENT FOR NECESSARY SITE LIGHTING - ALL OTHER ASPECTS OF THIS PROJECT

ARE ALREADY PERMITTED BY RIGHT

Parent Record Number:

Address:

3306 OVERTON CROSSING ST, MEMPHIS 38127

Owner Information

Owner Name Primary

Υ MEMPHIS BUSINESS ACADEMY

Owner Address Owner Phone 9013578680 2450 FRAYSER BLVD, MEMPHIS, TN 38127

Parcel Information

072054 00054

Data Fields

PREAPPLICATION MEETING

Name of DPD Planner Date of Meeting Pre-application Meeting Type **GENERAL PROJECT INFORMATION**

Application Type

List any relevant former Docket / Case

Number(s) related to previous applications on

LATONYA HULL 02/27/2024 In Person

New Special Use Permit (SUP)

SUP 2024-016 Page 1 of 3

GENERAL PROJECT INFORMATION

this site

Is this application in response to a citation, stop

work order, or zoning letter

If yes, please provide a copy of the citation, stop work order, and/or zoning letter along with any

other relevant information

APPROVAL CRITERIA

A) The project will not have a substantial or undue adverse effect upon adjacent property, the character of the neighborhood, traffic conditions, parking, utility facilities and other matters affecting the public health, safety, and general

welfare

B) The project will be constructed, arranged and operated so as to be compatible with the

immediate vicinity and not interfere with the development and use of adjacent property in accordance with the applicable district

regulations

UDC Sub-Section 9.6.9C

UDC Sub-Section 9.6.9D

UDC Sub-Section 9.6.9E

UDC Sub-Section 9.6.9F

GIS INFORMATION

Case Layer

Central Business Improvement District

Class

Downtown Fire District

Historic District

Land Use

Municipality

Overlay/Special Purpose District

Zoning

State Route

Lot

Subdivision
Planned Development District

Wellhead Protection Overlay District

No

-

PROJECT IS IN ACCORDANCE WITH THIS

STATEMENT

PROJECT IS IN ACCORDANCE WITH THIS

STATEMENT

PROJECT IS IN ACCORDANCE WITH THIS

STATEMENT

PROJECT IS IN ACCORDANCE WITH THIS

STATEMENT

PROJECT IS IN ACCORDANCE WITH THIS

STATEMENT

PROJECT IS IN ACCORDANCE WITH THIS

STATEMENT

BOA1959-013-CI, PD09-326, PD10-305,

PD87-325

No

-

No

-

MEMPHIS

-

-

_

-

-

No

Page 2 of 3 SUP 2024-016

Contact Information

Name

SELF + TUCKER ARCHITECTS

Contact Type

APPLICANT

Address

Phone

(870)821-0569

Name

STEVE M HALLOCK

Contact Type

ARCHITECT / ENGINEER /

SURVEYOR

Phone

Address

(419)280-6223

Fee Information

Invoice # Fee Item Quantity Fees Status Balance **Date Assessed** 6 1553508 Special Use Permit Fee 285.00 **INVOICED** 0.00 04/05/2024 Per Acre (each acre or fraction thereof over 5 acre) 1553508 Credit Card Use Fee (.026 7.41 **INVOICED** 0.00 04/05/2024 1 x fee)

Total Fee Invoiced: \$292.41 Total Balance: \$0.00

Payment Information

Payment Amount

Method of Payment

\$292.41 Credit Card

Page 3 of 3 SUP 2024-016

City Hall - 125 N. Main Street, Suite 468 - Memphis, Tennessee 38103 - (901) 636-6619

Property Owner's Affidavit

Memphis and Shelby County Unified Development Code Section 12.3.1

Signature of Notary Public

OWNER: Includes the holder of legal title as well as holders of any equitable interest, such as trust beneficiaries, contract purchasers, option holders, lessees under leases having an unexpired term of at least ten years, and the like. Whenever a statement of ownership is required by the Memphis and Shelby County Unified Development Code, full disclosure of all legal and equitable interest in the property is required. Memphis and Shelby County Unified Development Code Section 12.3.1.

of

I, April Bobo	$\frac{\int n m n}{\int (Sinn Normal)}$	Sobv, state	that I have read the definition
(Print Name) "Owner" as outlined in the Mem	(Sign Name) nphis and Shelby County Unified D	evelopment Code Se	ction 12.3.1 and hereby state
that (select applicable box):			
holder of record as show	as shown on the current tax rolls on in the mortgage records of the convenience in possession; or I have a	ounty Register of Dee	eds; purchaser under a land
	ntrol of the premises as trustee, agnave included documentation with	_	istrator, assignee, receiver,
and further identified by Assess	306 OVERTON CROSSING STRE sor's Parcel Number072054 00 g made to the Division of Planning	0054	8127
Subscribed and sworn to (or aff	firmed) before me this 28	day of <u>May</u>	in the year of _2024

August 21, 2027

My Commission Expires



Memphis Business Academy Athletic Complex - Special Use Permit | Letter of Intent

March 18, 2024

Memphis and Shelby County – Division of Planning and Development 125 N. Main Street Suite 468 Memphis, TN 38103 901.636.6619

The Memphis Business Academy Middle & High School (MBA) is in the design and planning stages to develop a new Athletic Field and Track with associated facilities, including a concession area, restrooms, and training areas. This Athletic Complex will allow the school to hold and host games and events for both MBA, as well as other schools on-site. No such facilities currently exist on the MBA campus.

While this Athletic Complex is permitted by-right, given existing zoning, this Special Use Permit is required for the installation of field and site-lighting, which will increase safety and security for the Complex and surrounding area.

MBA is prepared to move ahead with final design and construction pending approval.

Please feel free to reach out to us here at:

Self+Tucker Architects 480 Dr. M. L. King, Jr. Ave Suite 201 Memphis, TN 38126 C: 419.280.6223 O: 901.261.1505

F: 901.261.1515

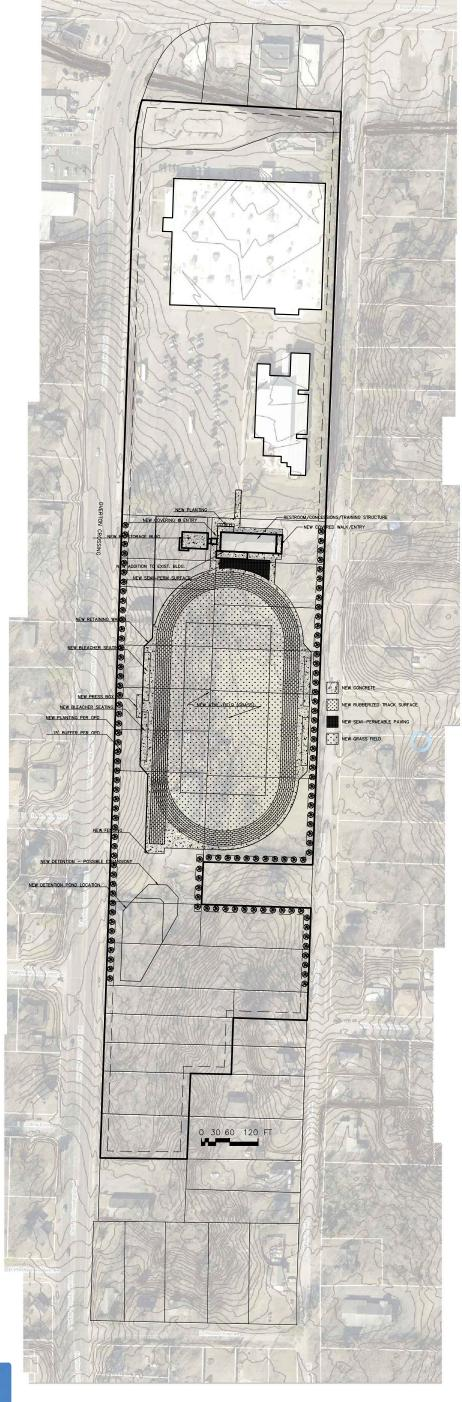
E-Mail: steve.hallock@selftucker.com

Submitted by:

Date: 2023.08.02

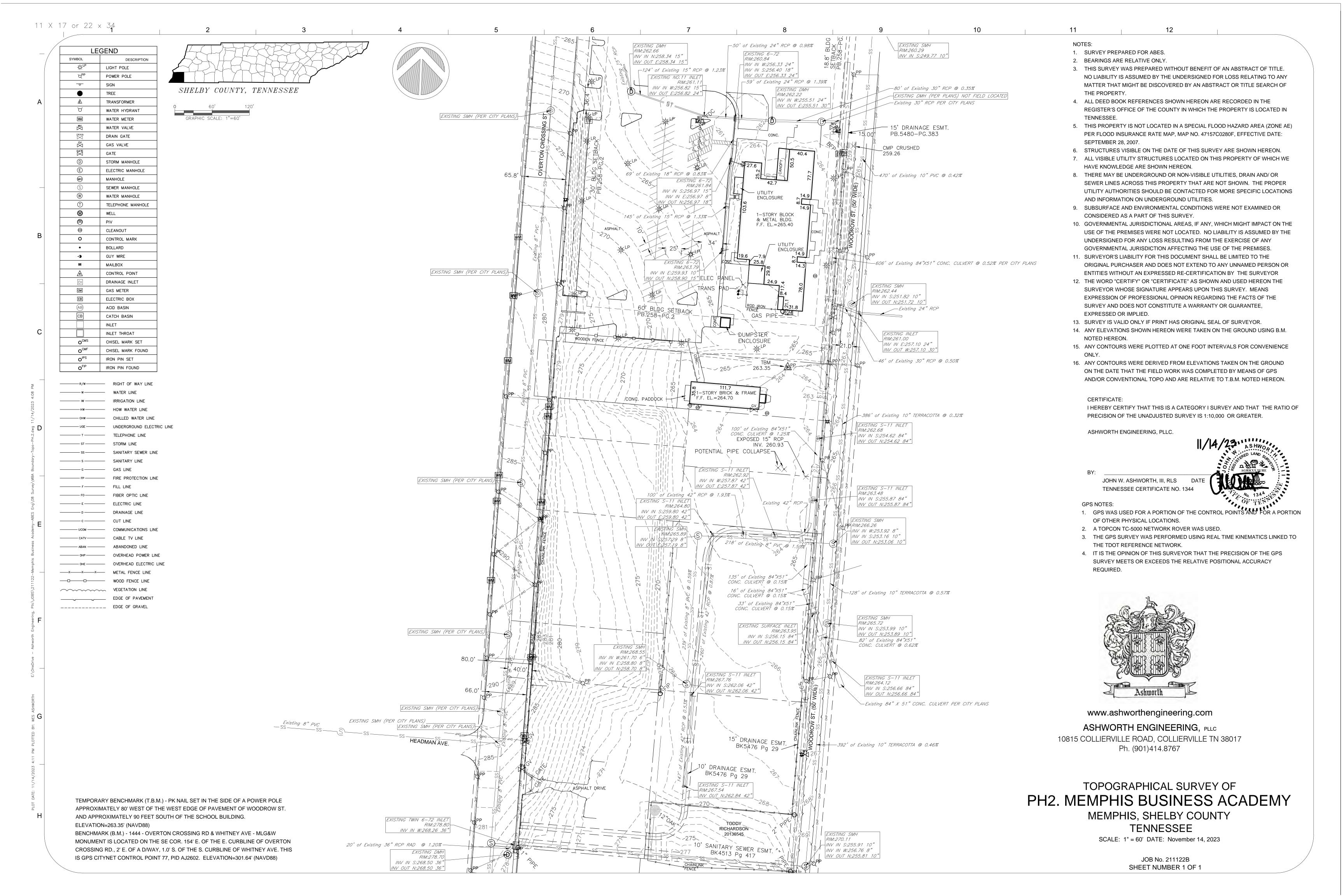
Steve Hallock, Project Manager

MBA Athletic Complex - Preliminary Site Plan - 2024.03.02





SELF+TUCKER ARCHITECTS



MEMPHIS BUSINESS ACADEMY, FETTHER SIDE OF PROPERTY LINE CURB FACE PARKING PER DEED BOOK 5480 PAGE 383 S 85.29'20" E FOUND 4.25" PIPE 02.20'19" N:344991.12 LOT 20 E:776177.64 38,837.9SF ± -END OF STORM 0.89AC Z N 85°29 20#3241 LOT 19 38,954.2SF ± JOP 263.0' FL 255.0' 0.89AC N 85°29'20" W CON 429.89 LOT 18 FL 261.3' 39,070.5SF ± 0.90AC DRAIN INLET (ASKEW) **J**OP 263.7' FL 256.0' N 85*29'20" W SEWER DISCHARGE LOT 17 UNKNOWN 431.17 ~39,186.8SF ± 0.90AC SEWER MANHOLE DRAIN INLET TOP 264.5 FL 259.6 TOP 266.1' FL OUT 257.6' WATER FLOWS FROM SOUTH 432.45 LOT 16 39,303.1SF ± ≠DRAIN INLET 0.90AC TOP 263.9' FL 257.0' N 85'29'20" N SEWER MANHOLE LOT 15 TOP 265.68' 433.73 39,419.4SF ± 2.65' FROM CORNER 9 4 0.90AC sewer manhole (dry N:344480.57 1.0 E:775707.13 1.72" REBAR SEWER MAINTE DRAIN INLET S 85°10'18" E S51°10'38/"W Z LOT 14 2.16' FRIOM CORNER 1 39,535.7SF ± 0.91AC N 85*****29'20" LOT 13 39,051.2SF ± DRAIN INLET 0.90AC TOP 267.7 FL 263.1 437.56 N 85*29*20" FOUND 1.25" PIPE WEST PART 12 240.00 17,967.7SF ± ROAD PAGE END OF STORM DRAIN RUN UNKNOWN WATER ONTO SITE 🚽 EAST PART 12 0.41AC 21,783.7SF ± N 85°29'20" W FOUND 1.25" PIPE 0.50AC \$ <u>85</u>°29'20" E CROSSII 6 — 6 — BOOK 197.56 LOT 11 $39,751.9SF \pm$ 0.91AC N 85°29'20" W 437.69 LOT 10 39,511.6SF ± N:343997.04 E:776109.01 0.91AC N 85'29'20" W 437.09 C&M 287.00 17,390.1SF ± 150.09 0.40AC_{85*29'20"} F WILLIAMS SUBDIVISION + 0.21 AC OF LOTS 8 & 9 OF THE WILLIAMS SUBDIVISION WOODROW HEIGHTS S/ID LOT 5 287.00 C&M S 85°29'20" E OF LOTS 8 & 9 OF THE RECORDED IN PB 86 PG 150.09 17,363.5SF-± WOODROW HEIGHTS S/ RECORDED IN PB 86 PG 46 -<u>/</u>-0.21 AC N 85.29'20" W LOT 4 287.00 C&M 150.09 3 0.21 AC 🕏 0.40AC LOT 7 IS OVERLAPPED N 85°29'20" W SEE NOTES TO SURVEY 196.45 150.09 90.55 WEST PART 7 PS 240.65 EAST PART 7 g 17,836.1SF ± 0.41AC 0.50AC N 85°29'20" W N 85°29'20" w 196.45 WEST PART 6_{PS} 17,809.9SF ± EAST PART 6 0.41AC 0.50AC N 85°29'20" W N 85°29'20" W 1**96.45** C 240' FOUND 1/2" REBAR INST 16082826 TRINITY BAPTIST CHURCH DB DY 9564 FARLEY SURVEYING, LLC

SURVEY OF LOTS 6 THROUGH 20 OF WOODROW HEIGHTS SUBDIVSION AS RECORDED IN PLAT BOOK 7 PAGE 45

NOTES TO SURVEY:

I CERTIFY THAT THIS SURVEY WAS DONE BY ME AND COMPLIES WITH THE TENNESSEE STANDARDS OF PRACTICE FOR A CATEGORY II SURVEY. THIS SURVEY DONE WITH A JAVAD TRIUMPH LS+ AND TR3 BASE GPS SYSTEM WITH A JAVAD DPOS SYSTEM SOLUTION FOR TENNESSEE STATE PLANE COORDINATES.

PREPARED FOR ODUM CONSTRUCTION SURVEYED IN FIELD 7/27/23, 7/28/23, 7/30/23, & 8/30/23

THIS SURVEY IS DONE OF LOTS 6 THROUGH 20 OF THE WOODROW HEIGHTS SUBDIVISION AS RECORDED IN PLAT BOOK 7 PAGE 45. THE WILLIAMS SUBDIVISION AS RECORDED IN PLAT BOOK 86 PAGE 46 IS A RESUBDIVISION OF LOTS 8 & 9 OF SAID WOODROW S/D INTO LOTS 1 THROUGH 6 SHOWN HEREON. PLEASE NOTE THAT OVERTON CROSSING ROAD IS NOT SHOWN ON THE WOODROW HEIGHTS PLAT, AND IS SET UP AT AN 80 FOOT RIGHT OF WAY PER THE WILLIAMS PLAT. WOODROW HEIGHTS PLAT ALSO SHOWS WOODROW STREET AS RUGBY AVENUE AND DEDICATES A 30 FOOT RIGHT OF WAY FOR IT. THE PLAT FOR THE MEMPHIS BUSINESS ACADEMY PLANNED DEVELOPMENT SHOWS OVERTON CROSSING ROAD TO HAVE A 106 FOOT RIGHT OF WAY, AND FOR WOODROW STREET TO HAVE A 50 FOOT RIGHT OF WAY. THERE WAS NO RECORDED RIGHT OF WAY ADDITIONS FOUND FOR THE SURVEYED PROPERTIES.

THERE WERE 1.25" PIPES FOUND ALONG WOODROW STREET THAT FIT THE WOODROW HEIGHTS PLAT AND THEY WERE USED TO SET UP THIS SURVEY. THERE WERE REBARS FOUND AROUND THE WEST PART OF LOT 15, BUT THEY WERE TOO FAR SOUTH AS SHOWN HEREON.

THERE IS A DRAINAGE EASEMENT LYING 7.5 FEET EITHER SIDE OF THE PROPERTY LINE ALONG WOODROW STREET RECORDED IN DEED BOOK 5480 PAGE 383, THAT APPLIES TO LOT 21. THERE WERE NO EASEMENTS PROVIDED PERTAINING TO THE SURVEYED PROPERTIES, BUT IT IS ASSUMED THAT THIS EASEMENT RUNS DOWN ONTO LOTS 17, 18, & 19.

DEEDS REFERENCE TABLE, RELATIVE TO WOODROW HEIGHTS PLAT UNLESS DENOTED EAST HALF LOT 6, ADULFO PEREZ, INSTRUMENT #21074272

WEST HALF LOT 6, MEMPHIS BUSINESS ACADEMY, INSTRUMENT #16015438
EAST HALF LOT 7, THOMAS & PHYLLIS SIMS, INSTRUMENT #22054506 NOTE THIS DEED CALLS FOR

ALL OF LOT 7 AND CREATES AN OVERLAP ON THE WEST HALF OF LOT 7

WEST HALF LOT 7, MEMPHIS BUSINESS ACADEMY, INSTRUMENT #16015439

THESE LOTS ARE RELATIVE TO THE WILLIAMS RESUBDIVISION PLAT

LOT 1, MEMPHIS BUSINESS ACADEMY, INSTRUMENT #15050606

LOT 2, JAVIER BAILEY CAPITAL GROUP, INSTRUMENT #14035048 LOT 3, WILLIANGAVA PROPERTIES, LLC INSTRUMENT #22060120

LOT 4, MEMPHIS BUSINESS ACADEMY, INSTRUMENT #16015437

LOT 5, MEMPHIS BUSINESS ACADEMY, INSTRUMENT #16015436

LOT 6, MEMPHIS BUSINESS ACADEMY, INSTRUMENT #TX-2014

RESUME DEED REFERENCES TO WOODROW HEIGHTS SUBDIVISION LOT 10, MEMPHIS BUSINESS ACADEMY, INSTRUMENT #18129231

EAST HALF LOT 11, MEMPHIS BUSINESS ACADEMY, INSTRUMENT #21079464

WEST HALF LOT 11, MEMPHIS BUSINESS ACADEMY, INSTRUMENT #17072671

EAST HALF LOT 12, TODDY RICHARDSON ESTATE, INSTRUMENT #20136545

WEST HALF LOT 12, MEMPHIS BUSINESS ACADEMY, INSTRUMENT #21013508

LOT 13, MEMPHIS BUSINESS ACADEMY, INSTRUMENT #21013508

LOT 14, MEMPHIS BUSINESS ACADEMY, INSTRUMENT #21013508

EAST HALF LOT 15, MEMPHIS BUSINESS ACADEMY, INSTRUMENT #21013508 WEST HALF LOT 15, MEMPHIS BUSINESS ACADEMY, INSTRUMENT #18115697

EAST HALF LOT 16, MEMPHIS BUSINESS ACADEMY, INSTRUMENT #21013508

WEST HALF LOT 16, MEMPHIS BUSINESS ACADEMY, INSTRUMENT #17044110

EAST HALF LOT 17, MEMPHIS BUSINESS ACADEMY, INSTRUMENT #21013508

WEST HALF LOT 17, MEMPHIS BUSINESS ACADEMY, INSTRUMENT #17044110 EAST PART LOT 18, MEMPHIS BUSINESS ACADEMY, INSTRUMENT #19091283

WEST PART LOT 18, MEMPHIS BUSINESS ACADEMY, INSTRUMENT #17044110

EAST PART LOT 19, MEMPHIS BUSINESS ACADEMY, INSTRUMENT #15059886

WEST PART LOT 19, MEMPHIS BUSINESS ACADEMY, INSTRUMENT #17044110

EAST PART LOT 20, MEMPHIS BUSINESS ACADEMY, INSTRUMENT #19102225 WEST PART LOT 20, MEMPHIS BUSINESS ACADEMY, INSTRUMENT #2303312

100 0 50 100 200 400

Drawing No

2023 - 7 - 8

Filename:

1"=100' MEMPHISBUSINESS.

ROBERT EDWARD FARLEY
235 WEST CHULAHOMA AVENUE
HOLLY SPRINGS, MS 38635
Phone: (662) 544-2050
bob@farleysurveying.com



Checked By:

BF

Date:

9-11-2023

Engineered By:	MEMPHIS BUSINESS ACADEMY
N/A	LOTS 6-20, WOODROW HEIGHTS
Drawn By:	OVERTON CROSSING ROAD
BF	MEMPHIS, TENNESSEE

Scale:

THIS DOCUMENT AND THE IDEAS AND DESIGNS INCORPORATED HEREIN, AS AN INSTRUMENT OF
PROFESSIONAL SERVICES IS THE PROPERTY OF FARLEY Surveying, llc and is not to be used in whole or in part for any other project without expressed
WRITTEN PERMISSION.

Sheet No.:

No.	Date	Revision	Ву



FILSINGER ROLAND S & JACKIE K HUNT ANDREE 3248 COLLIERVILLE ARLINGTON # 2555 WALNUT RD # EADS TN 38028

MEMPHIS TN 38128

SHELBY COUNTY TAX SALE 18.04 PO BOX 2751 # MEMPHIS TN 38101

COLEMAN XAVIERA Y 2056 DRIFTWOOD AVE # MEMPHIS TN 38127

HUNT ANDREE 2555 WALNUT RD # MEMPHIS TN 38128

HUNT ANDREE 2555 WALNUT RD # MEMPHIS TN 38128

2057 DRIFTWOOD AVE # MEMPHIS TN 38127

SHELBY COUNTY TAX SALE 18.02 PO BOX 2751 # MEMPHIS TN 38101 MEMPHIS TN 38101

PHILLIPS CARL G & ROSIE B 2885 SPRING VIEW DR # MEMPHIS TN 38127

SHELBY COUNTY TAX SALE 19.02 SHELBY COUNTY TAX SALE 18.02 PO BOX 2751 # MEMPHIS TN 38101

PO BOX 2751 # MEMPHIS TN 38101

HUNT ANDREE 2555 WALNUT RD # MEMPHIS TN 38128

POPOV PROPERTIES II LLC

17920 SW 87TH CT #

MEMPHIS TN 38128

SHELBY COUNTY TAX SALE 18.03 PO BOX 2751 # MEMPHIS TN 38101

STAMPHER MATTHEW J 1500 HUDSON ST # HOBOKEN NJ 7030

HUNT ANDREE 2555 WALNUT RD # MEMPHIS TN 38128

SHELBY COUNTY TAX SALE 18.02 PO BOX 2751 # MEMPHIS TN 38101

OVERTON MANOR EAST COUNCIL OF CO-OWNERS 2555 WALNUT RD # MEMPHIS TN 38128

WILKINS NICOLE 935 BRANDYWINE BLVD # MEMPHIS TN 38127

SHELBY COUNTY TAX SALE 18.02 PO BOX 2751 # MEMPHIS TN 38101

HUNT ANDREE 2555 WALNUT # MEMPHIS TN 38128 NELSON MINNIE M 3635 RALEIGH MILLINGTON RD # 2611 WHITNEY AVE # MEMPHIS TN 38128

SANCHEZ DELFINA MEMPHIS TN 38127

JOHNSON ERIC M & FELICIA C 4740 PELICAN BAY # MEMPHIS TN 38125 MEMPHIS TN 38125

HARRISON CARL E 3232 LAMMERMUIR RD # MEMPHIS TN 38128

HUNT ANDREE 2555 WALNUT RD # MEMPHIS TN 38128

SHELBY COUNTY TAX SALE 18.02 HUNT ANDREE PO BOX 2751 # MEMPHIS TN 38101

2555 WALNUT RD # MEMPHIS TN 38128 SHELBY COUNTY TAX SALE 18.03 PO BOX 2751 # MEMPHIS TN 38101

HUNT ANDREE 2555 WALNUT RD # MEMPHIS TN 38128

HUNT ANDREE 2555 WALNUT RD # MEMPHIS TN 38128

EQUITY TRUST CO CUST FBO 602 E GREYSTONE AVE # MONROVIA CA 91016

SHELBY COUNTY TAX SALE 18.01 MOORE ED N JR PO BOX 2751 # MEMPHIS TN 38101

1660 CASTLE ROCK DR # LEWISVILLE TX 75077

CLARK DORIS M AND CHARLES E CLARK JR 3288 DENVER ST # MEMPHIS TN 38127

REID MARK PO BOX 1182 # CORDOVA TN 38088 HUNT ANDREE 2555 WALNUT RD # MEMPHIS TN 38128

BRYCE & BROWN HOME BUILDERS LLC 5865 RIDGEWAY CENTER PKWY # MEMPHIS TN 38120

SHELBY COUNTY TAX SALE 18.03 SANCHEZ DELFINA PO BOX 2751 # MEMPHIS TN 38101

2611 WHITNEY AVE # MEMPHIS TN 38127

JACKSON NESBY E 3298 DENVER ST # MEMPHIS TN 38127

GILEAD ELITE GROUP LLC PO BOX 251 # NIAGARA FALLS NY 14302

SANCHEZ DELFINA 2611 WHITNEY AVE # MEMPHIS TN 38127

VB ONE LLC 5550 HUBER RD # HUBER HEIGHTS OH 45424

HUNT ANDREE 2555 WALNUT RD # MEMPHIS TN 38128

SANCHEZ DELFINA 2611 WHITNEY AVE # MEMPHIS TN 38127

FRAYSER COMMUNITY DEVELOPMENT 3684 N WATKINS ST # MEMPHIS TN 38127

SHELBY COUNTY TAX SALE 18.02 J AND R LIBERI LLC
16192 COASTAL HWY # MEMPHIS TN 38101

LEWES DE 19958

DMJL CORP 4535 W SAHARA AVE # LAS VEGAS NV 89102

GIORDANO JOSHUA 214 EDISON RD # TRUMBULL CT 6611

SHELLY DEBORAH 5769 SPRINGLAKE RD # BARTLETT TN 38135

ROYAL PALACE LLC 10449 VIA APOLINA # MORENO VALLEY CA 92557

WILKINS NICOLE 935 BRANDYWINE BLVD # MEMPHIS TN 38127

AUTOZONE INC PO BOX 2198 # MEMPHIS TN 38101

FULTHEIM GARY PO BOX 06116 # CHICAGO IL 60606

HUNT ANDREE 2555 WALNUT RD # MEMPHIS TN 38128

BHA INVESTMENT GROUP LLC 518 WINOKA CV # COLLIERVILLE TN 38017

JABER SAID A AND OSAMA ALHROUT A 9100 GROVELAWN CV # GERMANTOWN TN 38139

CASH AMERICA CENTRAL INC BRADFORD BERTHA J GUY LEWIS B 2082 HEDMAN AVE # 2063 HEDMAN AVE # 1600 W 7TH ST # FORT WORTH TX 76102 MEMPHIS TN 38127 MEMPHIS TN 38127 SIEGFRIED RUSSELL PERNELL WILLIAM III SMITH BERTHA L 8269 GLEN EDEN DR # 5764 RAYBEN CIR # 2069 HEDMAN AVE # MEMPHIS TN 38115 MEMPHIS TN 38125 MEMPHIS TN 38127 GALLAGHER FAMILY LEASING CO LLC RIDINGS KERRY G WRIGHT LISA 2070 HEDMAN AVE # 3315 OVERTON CROSSING ST # 2077 HEDMAN AVE # MEMPHIS TN 38127 MEMPHIS TN 38127 MEMPHIS TN 38127 GALLAGHER FAMILY LEASING CO LLC GOTSILL DAVID M MOORE YOUVONIA 3315 OVERTON CROSSING ST # 4526 WINEWOOD VILLAGE DR # 105 MAPLE WAY # MEMPHIS TN 38127 COLORADO SPRINGS CO 80917 **HENDERSONVILLE TN 37075** GALLAGHER FAMILY LEASING CO LLC DAVIS DONNA M BROWN GLORIA J H 2058 HEDMAN AVE # MEMPHIS TN 38127 3315 OVERTON CROSSING ST # 3165 OVERTON CROSSING ST # MEMPHIS TN 38127 MEMPHIS TN 38127 HUBBARD JANE PARKS IDA S AND TAMARIO D SMITH (RS) SHAPIRO FINANCIAL GROUP LLC 8607 LOXLEY FAIRWAY # 2052 HEDMAN AVE # 3159 OVERTON CROSSING ST # CORDOVA TN 38018 MEMPHIS TN 38127 BOULDER CO 80302 BAILEY DOROTHY L ELEVATION APARTMENTS LLC OLIVER BRANDON 3265 OVERTON CROSSING ST # 4356 MOUNTAIN TERRACE ST # 2076 WILLOW WOOD AVE # MEMPHIS TN 38127 MEMPHIS TN 38127 MEMPHIS TN 38127 BAILEY DOROTHY L AND DEREK L BAILEY AND ICEBERG PROPERTIES LLC E & S FUND LLC PO BOX 34368 # 3265 OVERTON XING # 1447 BALLCT # MEMPHIS TN 38127 MEMPHIS TN 38184 SAN JOSE CA 95122 TENNESSEE DISTRICT CHURCH OF THE DAVIS IRENE GRAY ANNITA B PO BOX 100873 # 2053 HEDMAN AVE # 2064 WILLOW WOOD AVE # NASHVILLE TN 37224 MEMPHIS TN 38127 MEMPHIS TN 38127

RECENDIZ KEILA AND CEILA RECENDIZ MORTON ELMA A HARRIS DARNELL & SUNDRA 3764 LUCY RD # 2057 HEDMAN AVE # 4198 DESTIN DR # MILLINGTON TN 38053 MEMPHIS TN 38127 OLIVE BRANCH MS 38654

VISIONARY HOMEBUYERS LLC 8266 POST CREEK CV # MEMPHIS TN 38125

BROTHERS INVESTORS LLC 47 PARKER AVE # BROCKTON MA 2302

SHELBY COUNTY TAX SALE 18.04 PO BOX 2751 # MEMPHIS TN 38101

MOORE MISTYE 3154 PERIWINKLE ST # MEMPHIS TN 38127

PARKER DWAYNE 1677 WINSTON AVE # MEMPHIS TN 38127

NATIONAL RETAIL PROPERTIES INC 450 S ORANGE AVE # ORLANDO FL 32801

HAUG MATTHEW 1507 STANFORD ST # SANTA MONICA CA 90404

WILSON DORIS 663 CREEKSTONE CIR # MEMPHIS TN 38127

ABDIRASHID EDRIS M 8274 BARTLETT GAP # BARTLETT TN 38133

STOKES SHIRLEY STOKES SHIRLEY 2049 WILLOW WOOD AVE # MEMPHIS TN 38127

LEJWA LLC 1585 TULANE RD # NESBIT MS 38651

VERDYAN VADIM 6125 HORNER ST # LOS ANGELES CA 90035

SORENSON TARA 15620 WILDWIND TER # PO BOX 2751 #
COLORADO SPRINGS CO 80908 MEMPHIS TN 38101

SHELBY COUNTY TAX SALE 18.03 PO BOX 2751 #

JARVIS JACK D & JANIE E 3204 PERIWINKLE ST # MEMPHIS TN 38127

SANDERS LOUISE L AND LARRY BRANCH 2063 WILLOW WOOD AVE # MEMPHIS TN 38127

COLEMAN CLARENCE E & GLORIA B 3264 DENVER ST # MEMPHIS TN 38127

JARVIS JACK D & JANIE E 3204 PERIWINKLE ST # MEMPHIS TN 38127

HICKMAN JOYCE A 2069 WILLOW WOOD AVE # MEMPHIS TN 38127

SHELBY COUNTY TAX SALE 18.03 TURNER G MONTRELL REVOCABLE TRUST PO BOX 2751 # MEMPHIS TN 38101

PO BOX 3205 # MEMPHIS TN 38173

RODAMA GROUP LLC 2077 WILLOW WOOD AVE # MEMPHIS TN 38127

JRC INVESTMENTS LLC 299 S WALNUT BEND RD # CORDOVA TN 38018

COOPER TALLEY HOLDINGS LLC 2070 WHITNEY AVE # MEMPHIS TN 38127

SUPERIOR CLEANERS INC 1783 LAMAR AVE # MEMPHIS TN 38114

SHELBY COUNTY TAX SALE 17.01 PO BOX 2751 # MEMPHIS TN 38101

SHELBY COUNTY TAX SALE 17.02 PO BOX 2751 # MEMPHIS TN 38101

CARPENTER CASSANDRA A 3607 ARSENAL ST # MEMPHIS TN 38128

VB TWO LLC 3500 PARK CENTER DR # DAYTON OH 45414 COLLIER TRUST 80 CORNELL ST # CRANSTON RI 2920

10438 INDEPENDENCE CIRCLE TRUST 6000 POPLAR AVE # MEMPHIS TN 38119		MEMPHIS BUSINESS ACADEMY 3306 OVERTON CROSSING ST # MEMPHIS TN 38127
SANTANA ANDREA G & CLOVIS A S 23257 STATE ROAD 7 # BOCA RATON FL 33428	TILLIE CLETUS R & HAZEL R 2104 ALTA VISTA AVE # MEMPHIS TN 38127	
ESTATES AT BLUE MOUNTAIN LLC 147 176TH ST # JAMAICA NY 11434	SUTTON DEVORAH N 2112 ALTA VISTA AVE # MEMPHIS TN 38127	
SHELBY COUNTY TAX SALE 18.03 PO BOX 2751 # MEMPHIS TN 38101	RANSOM FREDERICK SR 2118 ALTA VISTA AVE # MEMPHIS TN 38127	
LACKEY JOHN JR AND JACQUELYN L LACKEY	CONLEY VERNA M	MEMPHIS BUSINESS ACADEMY
6900 AUTUMN HILL LN #	2126 ALTA VISTA AVE #	3306 OVERTON CROSSING ST #
BARTLETT TN 38135	MEMPHIS TN 38127	MEMPHIS TN 38127
PERRY ODIE AND CRYSTAL G PERRY	S AND R OVERTON LLC	SIMS PHYLLIS & DAVIS THOMAS
1507 MERLIN AVE #	9375 OWL HILL DR #	3125 WOODROW #
MEMPHIS TN 38106	ARLINGTON TN 38002	MEMPHIS TN 38127
OSHIRO ROBERT	ALQIRM SALAH AND RAFAT M MASOUD	PEREZ ADULFO G J
5321 EMERALD ST #	9375 OWL HILL DR #	3117 WOODROW ST #
TORRANCE CA 90503	LAKELAND TN 38002	MEMPHIS TN 38127
MEMPHIS BUSINESS ACADEMY	AWWAD MAJDI	SEYMORE WALTER L
3306 OVERTON CROSSING ST #	2125 FRAYSER BLVD #	3109 WOODROW ST #
MEMPHIS TN 38127	MEMPHIS TN 38127	MEMPHIS TN 38127
MAPCO PETROLEUM INC	TRAN HAI X	SHELBY COUNTY TAX SALE 18.03
2424 RIDGE RD #	454 POLO CLUB DR #	PO BOX 2751 #
ROCKWALL TX 75087	GLENDALE HEIGHTS IL 60139	MEMPHIS TN 38101
WEBB JAMES E SR	MEMPHIS BUSINESS ACADEMY	JONES LEWIS L
1638 GEORGIAN DR #	3241 WOODROW ST #	3087 WOODROW ST #
MEMPHIS TN 38127	MEMPHIS TN 38127	MEMPHIS TN 38127

FABRIZIO JOSH	MEMPHIS BUSINESS ACADEMY	MEMPHIS BUSINESS ACADEMY
2322 W 510 #	2450 FRAYSER BLVD #	3306 OVERTON CROSSING ST #
PROVO UT 84601	MEMPHIS TN 38127	MEMPHIS TN 38127
WEBBER CARSETT 10391 LOBLOLLY VIEW LN # LAKELAND TN 38002	MEMPHIS BUSINESS ACADEMY 3306 OVERTON CROSSING # MEMPHIS TN 38127	
3082 OVERTON CROSSING STREET TRUST 2400 E CESAR CHAVEZ ST # AUSTIN TX 78702	MEMPHIS BUSINESS ACADEMY 3306 OVERTON CROSSING ST # MEMPHIS TN 38127	
TRINITY BIBLEWAY CHRISTIAN CHURCH (TRS) 3110 OVERTON CROSSING ST # MEMPHIS TN 38127	MEMPHIS BUSINESS ACADEMY 3306 OVERTON CROSSING ST # MEMPHIS TN 38127	
MEMPHIS BUSINESS ACADEMY	RICHARDSON TODDY	MEMPHIS BUSINESS ACADEMY
2450 FRAYSER BLVD #	3171 WOODROW #	2450 FRAYSER BLVD #
MEMPHIS TN 38127	MEMPHIS TN 38127	MEMPHIS TN 38127
MEMPHIS BUSINESS ACADEMY 2450 FRAYSER BLVD # MEMPHIS TN 38127		
MEMPHIS BUSINESS ACADEMY	JAVIER BAILEY CAPITAL GROUP INC	K AND L JOHNSONS LLC
2450 FRAYSER BLVD #	PO BOX 42031 #	775 CHESTNUT #
MEMPHIS TN 38127	MEMPHIS TN 38174	SAN CARLOS CA 94070
MEMPHIS BUSINESS ACADEMY	WILLANGAVA PROPERTIES LLC	2177 FRAYSER BLVD LLC
2450 FRAYSER BLVD #	6060 CASTLETON CV #	45 OTTAWA AVE #
MEMPHIS TN 38127	OLIVE BRANCH MS 38654	GRAND RAPIDS MI 49503
MEMPHIS BUSINESS ACADEMY	MEMPHIS BUSINESS ACADEMY	ABCD REALTY LLC
2450 FRAYSER BLVD #	2450 FRAYSER BLVD #	8255 MACON RD #
MEMPHIS TN 38127	MEMPHIS TN 38127	CORDOVA TN 38018
MEMPHIS BUSINESS ACADEMY	MEMPHIS BUSINESS ACADEMY	FRAYSER COMMUNITY DEVELOPMENT
3306 OVERTON CROSSING ST #	2450 FRAYSER BLVD #	3684 N WATKINS ST #
MEMPHIS TN 38127	MEMPHIS TN 38127	MEMPHIS TN 38127

MALLORY CURTISTINE JONES CYNTHIA NEW COVENANT SOUTH CHURCH 2617 SANDPIPER # 4100 HITCHCOCK DR # 3084 WOODROW ST # MEMPHIS TN 38128 MEMPHIS TN 38127 MEMPHIS TN 38127 HERNANDEZ CRISTINO S FRAYSER COMMUNITY DEVELOPMENT CORP INC HAMILTON JOE 3267 UNIVERSITY ST # 3684 N WATKINS ST # 1115 W 57TH ST # MEMPHIS TN 38127 LOS ANGELES CA 90037 MEMPHIS TN 38127 SAVREN TRUST SHELBY COUNTY TAX SALE #83.1 EXH #7057 RUPANI ERUM 4220 WREN HILL CV # 160 N MAIN ST # 4639 ELVIS PRESLEY BLVD # LAKELAND TN 38002 MEMPHIS TN 38103 MEMPHIS TN 38116 HJB TRUST ICJ REALTY LLC NEW HOPE CHRISTIAN ACADEMY 3000 UNIVERSITY ST # 9160 HWY 64 # 2208 BERMUDA DR # LAKELAND TN 38002 MEMPHIS TN 38127 SAN MATEO CA 94403 G & M PROPERTIES OF TN LLC NAILOR CHRISTINE CTK TENNESSEE I LLC 3038 OVERTON CROSSING ST # 3404 CLOVEN CT # 1589 HOPYARD RD # WAKE FOREST NC 27587 MEMPHIS TN 38127 PLEASANTON CA 94566 MID SOUTH HOME BUYERS GP HUNTER MONA L EL-TAYECH GHASSEN AND CURTIS DAMIEN 3048 OVERTON CROSSING ST # 46 FLICKER ST # 2145 LITTLEMORE PKWY # MEMPHIS TN 38104 MEMPHIS TN 38127 CORDOVA TN 38016 GAMRA MOHAMED C CALDWELL INVESTMENT SERVICES TRUST MOOREHEAD JAMES L & FREDA 156 CHANNING ST # 9005 GANDY CV # 2152 WILLOW WOOD AVE # REDLANDS CA 92373 MEMPHIS TN 38133 MEMPHIS TN 38127 STILLWATER LLC ZUNIGA ALEX WILKINS JERMAINE 2113 ALTA VISTA AVE # 1446 W JADE DR # 2146 WILLOW WOOD AVE # SAINT GEORGE UT 84770 MEMPHIS TN 38127 MEMPHIS TN 38127 PERRY ODIE AND CRYSTAL G PERRY NIX GAIL A & WAYNE MONCRIEF ARTIMIS 1507 MERLIN AVE # 3215 UNIVERSITY ST # 4830 BROOKSBRANCH RD # MEMPHIS TN 38127 MEMPHIS TN 38106 ARLINGTON TN 38002

FLEMING & HARDIN LLC PO BOX 282217 # NASHVILLE TN 37228 FORMICA TONY 4816 S TERRY LN # TEMPE AZ 85282 VINSON INVESTMENTS LLC 830 WILLOW TREE CIR # CORDOVA TN 38018

YOLO USA LLC BROWN ROBERT L & ELAINE M SKOVIRA KRISTIN 5865 RIDGEWAY CENTER PKWY # 3206 WOODROW ST # 403 ALLEGHENY DR # MEMPHIS TN 38127 MEMPHIS TN 38120 MECHANICSBURG PA 17055 TYSON JEREMIAH H 3220 WOODROW ST # TACO BELL OF AMERICA INC GOBRO MEMPHIS TWO LLC PO BOX 80615 # 1440 VETERAN AVE # MEMPHIS TN 38127 INDIANAPOLIS IN 46280 LOS ANGELES CA 90024 WADE HENRY TYSON JEREMIAH MACLIN PURVIS JR 3220 WOODROW ST # 3315 UNIVERSITY # 3134 CHANDLER ST # MEMPHIS TN 38127 MEMPHIS TN 38127 MEMPHIS TN 38127 TYSON JEREMIAH 3220 WOODROW ST # RICHARDSON MARY L ROSE PHYLANISE 3185 UNIVERSITY ST # 3140 CHANDLER ST # MEMPHIS TN 38127 MEMPHIS TN 38127 MEMPHIS TN 38127 TAYLOR JAMES W AND LARRY R TAYLOR LOVE VICTOR DURHAM CHARLES E SR & ROSALIND L 3242 WOODROW ST # 1248 NEPTUNE ST # MEMPHIS TN 38127 MEMPHIS TN 38106 3150 CHANDLER ST # MEMPHIS TN 38127 MSK LLC MERCER MARILYN L AND THOMAS E DAWSON AND SARIG IDO 46 FLICKER ST # 2977 RUSKIN RD # 3156 CHANDLER ST # MEMPHIS TN 38104 MEMPHIS TN 38127 BARTLETT TN 38134 WJD PROPERTIES LLC GOLDEN RICHARD AND DEBRA K GOLDEN MLM MANAGEMENT LLC 1305 WEXFORD DOWNS LN # 5760 BENJESTOWN RD # 4773 KENDALL PL # NASHVILLE TN 37211 MEMPHIS TN 38127 MEMPHIS TN 38128 VILLATOROS RONAL AND MARIA M VILLATOROS CORTES ESTELA A
12015 COUNTRY VALLEY DR # 600 N FAIRBANKS CT # SHINAULT REALTY 4368 ZACHARY ST # ARLINGTON TN 38002 CHICAGO IL 60611 MILLINGTON TN 38053 LEE WILLIAM H JR & MARSHA G BOWERMAN SCOTT E WEAR JAMES E 3129 CHANDLER ST # 3280 WOODROW ST #
MEMPHIS TN 38127 2164 WILLOW WOOD AVE # MEMPHIS TN 38127 MEMPHIS TN 38127 MEMPHIS TN 38127

PUGH EARNEST SAG MIR WIE LLC
9823 BRILLIANT LAKE DR # 6000 POPLAR AVE # HUMBLE TX 77396

MEMPHIS TN 38119

RHODERICK ANNETTE E 3196 WOODROW ST # MEMPHIS TN 38127

FRAYSER COMMUNITY DEVELOPMENT CORP 3684 N WATKINS ST # MEMPHIS TN 38127

SHELBY COUNTY TAX SALE 17.03 PO BOX 2751 # MEMPHIS TN 38101

JUDD STEVEN 9117 23RD AVE # SEATTLE WA 98117

SHELBY COUNTY TAX SALE 10.02 EXH #1589 PO BOX 2751 # MEMPHIS TN 38101

JONES DANIEL C 3188 WOODROW ST # MEMPHIS TN 38127

JONES DANIEL C 3188 WOODROW ST # MEMPHIS TN 38127

FRAYSER-MILLINGTON NORTH SHELBY MENTAL 2150 WHITNEY AVE # MEMPHIS TN 38127

FRAYSER-MILLINGTON NORTH SHELBY MENTAL 2150 WHITNEY AVE # MEMPHIS TN 38127

FRAYSER-MILLINGTON-NORTH SHELBY MENTAL 2150 WHITNEY AVE # MEMPHIS TN 38127

FRAYSER-MILLINGTON-NORTH SHELBY MENTAL 2150 WHITNEY AVE # MEMPHIS TN 38127

For Current Resident For Current Resident For Current Resident 2070 WHITNEY AVE # 3375 OVERTON CROSSING ST # 3318 DENVER ST # . TN 38127 . TN 38127 . TN 38127 For Current Resident For Current Resident For Current Resident 2045 COLLIER AVE # 2094 FRAYSER BLVD # 3324 DENVER ST # . TN 38127 . TN 38127 . TN 38127 For Current Resident For Current Resident For Current Resident 2057 COLLIER RD# 2076 FRAYSER BLVD # 2049 FRAYSER BLVD # . TN 38127 . TN 38127 . TN 38127 For Current Resident For Current Resident For Current Resident 2067 COLLIER RD# 2062 FRAYSER BLVD # 2083 FRAYSER BLVD # . TN 38127 . TN 38127 . TN 38127 For Current Resident For Current Resident For Current Resident 3117 OVERTON CROSSING ST # 3337 OVERTON CROSSING ST # 3282 DENVER ST# . TN 38127 . TN 38127 . TN 38127 For Current Resident For Current Resident For Current Resident 3331 OVERTON CROSSING ST # 3097 OVERTON CROSSING ST # 3288 DENVER ST# . TN 38127 . TN 38127 . TN 38127 For Current Resident For Current Resident For Current Resident 2056 DRIFTWOOD AVE # 3292 DENVER ST# 3323 OVERTON CROSSING ST # . TN 38127 . TN 38127 . TN 38127 For Current Resident For Current Resident For Current Resident 3315 OVERTON CROSSING ST # 2046 DRIFTWOOD AVE # 3298 DENVER ST# . TN 38127 . TN 38127 . TN 38127 For Current Resident For Current Resident For Current Resident DRIFTWOOD AVE # 3304 DENVER ST # OVERTON CROSSING RD# . TN 38127 . TN 38127 . TN 38127 For Current Resident For Current Resident For Current Resident 2068 DRIFTWOOD AVE # 3312 DENVER ST # OVERTON CROSSING RD#

. TN 38127

. TN 38127

. TN 38127

For Current Resident	For Current Resident	For Current Resident
3265 OVERTON CROSSING ST #	2044 HEDMAN AVE #	2076 WILLOW WOOD AVE #
, TN 38127	, TN 38127	, TN 38127
For Current Resident	For Current Resident	For Current Resident
3255 OVERTON CROSSING ST #	3174 PERIWINKLE ST #	2070 WILLOW WOOD AVE #
, TN 38127	, TN 38127	, TN 38127
For Current Resident	For Current Resident	For Current Resident
3239 OVERTON CROSSING ST #	2053 HEDMAN AVE #	2064 WILLOW WOOD AVE #
, TN 38127	, TN 38127	, TN 38127
For Current Resident	For Current Resident	For Current Resident
3203 OVERTON CROSSING ST #	2057 HEDMAN AVE #	2058 WILLOW WOOD AVE #
, TN 38127	, TN 38127	, TN 38127
For Current Resident	For Current Resident	For Current Resident
2082 HEDMAN AVE #	2063 HEDMAN AVE #	2052 WILLOW WOOD AVE #
, TN 38127	, TN 38127	, TN 38127
For Current Resident	For Current Resident	For Current Resident
2076 HEDMAN AVE #	2069 HEDMAN AVE #	3154 PERIWINKLE ST #
, TN 38127	, TN 38127	, TN 38127
For Current Resident	For Current Resident	For Current Resident
2070 HEDMAN AVE #	2077 HEDMAN AVE #	3162 PERIWINKLE ST #
, TN 38127	, TN 38127	, TN 38127
For Current Resident	For Current Resident	For Current Resident
2064 HEDMAN AVE #	2083 HEDMAN AVE #	2049 WILLOW WOOD AVE #
, TN 38127	, TN 38127	, TN 38127
For Current Resident	For Current Resident	For Current Resident
2058 HEDMAN AVE #	3165 OVERTON CROSSING ST #	2057 WILLOW WOOD AVE #
, TN 38127	, TN 38127	, TN 38127
For Current Resident	For Current Resident	For Current Resident
2052 HEDMAN AVE #	3159 OVERTON CROSSING ST #	2063 WILLOW WOOD AVE #
, TN 38127	, TN 38127	, TN 38127

For Current Resident For Current Resident For Current Resident 2069 WILLOW WOOD AVE # 3221 OVERTON CROSSING ST # DENVER RD# . TN 38127 . TN 38127 . TN 38127 For Current Resident For Current Resident For Current Resident 2077 WILLOW WOOD AVE # 3270 DENVER ST # 3070 OVERTON CROSSING ST # , TN 38127 . TN 38127 . TN 38127 For Current Resident For Current Resident For Current Resident 2083 WILLOW WOOD AVE # DENVER RD# 3062 OVERTON CROSSING ST # . TN 38127 . TN 38127 . TN 38127 For Current Resident For Current Resident For Current Resident 3127 OVERTON CROSSING ST # 3276 DENVER ST # 2104 ALTA VISTA AVE # . TN 38127 . TN 38127 . TN 38127 For Current Resident For Current Resident For Current Resident 2064 COLLIER RD# 2112 ALTA VISTA AVE # DENVER RD# . TN 38127 . TN 38127 . TN 38127 For Current Resident For Current Resident For Current Resident 2055 FRAYSER BLVD # 2054 COLLIER RD# 2118 ALTA VISTA AVE # . TN 38127 . TN 38127 . TN 38127 For Current Resident For Current Resident For Current Resident 2042 COLLIER RD# 2067 FRAYSER BLVD # 2126 ALTA VISTA AVE # . TN 38127 . TN 38127 . TN 38127 For Current Resident For Current Resident For Current Resident 3346 OVERTON CROSSING ST # 3256 DENVER ST # 3211 OVERTON CROSSING ST # . TN 38127 . TN 38127 . TN 38127 For Current Resident For Current Resident For Current Resident DENVER RD# 3204 PERIWINKLE ST # 2117 FRAYSER BLVD # . TN 38127 . TN 38127 . TN 38127

For Current Resident
3264 DENVER ST #
, TN 38127

For Current Resident
OVERTON CROSSING ST #
, TN 38127

For Current Resident 2125 FRAYSER BLVD # , TN 38127 For Current Resident For Current Resident For Current Resident 2131 FRAYSER BLVD # 3101 WOODROW ST # 3224 OVERTON CROSSING ST # . TN 38127 . TN 38127 . TN 38127 For Current Resident For Current Resident For Current Resident 3238 OVERTON CROSSING ST # 3241 WOODROW ST # 3087 WOODROW ST # . TN 38127 . TN 38127 , TN 38127 For Current Resident For Current Resident For Current Resident 3233 WOODROW ST # 2108 DRIFTWOOD AVE # 3246 OVERTON CROSSING ST # . TN 38127 . TN 38127 . TN 38127 For Current Resident For Current Resident For Current Resident 3225 WOODROW ST # 2100 DRIFTWOOD AVE # 3332 OVERTON CROSSING ST # . TN 38127 . TN 38127 . TN 38127 For Current Resident For Current Resident For Current Resident WOODROW ST # 3082 OVERTON CROSSING ST # WOODROW ST # . TN 38127 . TN 38127 . TN 38127 For Current Resident For Current Resident For Current Resident WOODROW ST# 3110 OVERTON CROSSING ST # WOODROW ST # . TN 38127 . TN 38127 . TN 38127 For Current Resident For Current Resident For Current Resident OVERTON CROSSING ST # 3122 OVERTON CROSSING ST # 3171 WOODROW ST # . TN 38127 . TN 38127 . TN 38127 For Current Resident For Current Resident For Current Resident 3125 WOODROW ST # OVERTON CROSSING ST # 3143 WOODROW ST # . TN 38127 . TN 38127 . TN 38127 For Current Resident For Current Resident For Current Resident 3117 WOODROW ST # 3166 OVERTON CROSSING ST # 3139 WOODROW ST # . TN 38127 . TN 38127 . TN 38127 For Current Resident For Current Resident For Current Resident

OVERTON CROSSING ST #

. TN 38127

3109 WOODROW ST#

. TN 38127

3135 WOODROW ST #

. TN 38127

For Current Resident	For Current Resident	For Current Resident
OVERTON CROSSING ST #	3289 UNIVERSITY ST #	3215 UNIVERSITY ST #
, TN 38127	, TN 38127	, TN 38127
For Current Resident	For Current Resident	For Current Resident
OVERTON CROSSING ST #	3283 UNIVERSITY ST #	3207 UNIVERSITY ST #
, TN 38127	, TN 38127	, TN 38127
For Current Resident	For Current Resident	For Current Resident
OVERTON CROSSING ST #	3275 UNIVERSITY ST #	3201 UNIVERSITY ST #
, TN 38127	, TN 38127	, TN 38127
For Current Resident	For Current Resident	For Current Resident
3178 OVERTON CROSSING ST #	3267 UNIVERSITY ST #	3193 UNIVERSITY ST #
, TN 38127	, TN 38127	, TN 38127
For Current Resident	For Current Resident	For Current Resident
3202 OVERTON CROSSING ST #	3261 UNIVERSITY ST #	UNIVERSITY ST #
, TN 38127	, TN 38127	, TN 38127
For Current Resident	For Current Resident	For Current Resident
OVERTON CROSSING ST #	3253 UNIVERSITY ST #	3070 WOODROW ST #
, TN 38127	, TN 38127	, TN 38127
For Current Resident	For Current Resident	For Current Resident
OVERTON CROSSING ST #	3245 UNIVERSITY ST #	3038 OVERTON CROSSING ST #
, TN 38127	, TN 38127	, TN 38127
For Current Resident	For Current Resident	For Current Resident
WOODROW ST #	3237 UNIVERSITY ST #	3048 OVERTON CROSSING ST #
, TN 38127	, TN 38127	, TN 38127
For Current Resident	For Current Resident	For Current Resident
2153 FRAYSER BLVD #	3231 UNIVERSITY ST #	2105 ALTA VISTA AVE #
, TN 38127	, TN 38127	, TN 38127
For Current Resident	For Current Resident	For Current Resident
2177 FRAYSER BLVD #	3223 UNIVERSITY ST #	2113 ALTA VISTA AVE #
, TN 38127	, TN 38127	, TN 38127

For Current Resident	For Current Resident	For Current Resident
2119 ALTA VISTA DR #	3150 WOODROW ST #	3280 WOODROW ST #
, TN 38127	, TN 38127	, TN 38127
For Current Resident	For Current Resident	For Current Resident
2127 ALTA VISTA AVE #	3172 WOODROW ST #	3288 WOODROW ST #
, TN 38127	, TN 38127	, TN 38127
For Current Resident	For Current Resident	For Current Resident
3084 WOODROW ST #	3206 WOODROW ST #	3312 WOODROW ST #
, TN 38127	, TN 38127	, TN 38127
For Current Resident	For Current Resident	For Current Resident
3118 WOODROW ST #	3220 WOODROW ST #	2191 FRAYSER BLVD #
, TN 38127	, TN 38127	, TN 38127
For Current Resident	For Current Resident	For Current Resident
3128 WOODROW ST #	WOODROW ST #	FRAYSER BLVD #
, TN 38127	, TN 38127	, TN 38127
For Current Resident	For Current Resident	For Current Resident
2141 WILLOW WOOD AVE #	WOODROW ST #	3185 UNIVERSITY ST #
, TN 38127	, TN 38127	, TN 38127
For Current Resident	For Current Resident	For Current Resident
2151 WILLOW WOOD AVE #	3242 WOODROW ST #	3092 WOODROW ST #
, TN 38127	, TN 38127	, TN 38127
For Current Resident	For Current Resident	For Current Resident
2159 WILLOW WOOD AVE #	3250 WOODROW ST #	WOODROW ST #
, TN 38127	, TN 38127	, TN 38127
For Current Resident	For Current Resident	For Current Resident
2152 WILLOW WOOD AVE #	3258 WOODROW ST #	3137 CHANDLER ST #
, TN 38127	, TN 38127	, TN 38127
For Current Resident	For Current Resident	For Current Resident
2146 WILLOW WOOD AVE #	3270 WOODROW ST #	3133 CHANDLER ST #
, TN 38127	, TN 38127	, TN 38127

For Current Resident	For Current Resident	For Current Resident
3129 CHANDLER ST #	2164 WILLOW WOOD AVE #	WHITNEY AVE #
, TN 38127	, TN 38127	, TN 38127
For Current Resident	For Current Resident	For Current Resident
3127 CHANDLER ST #	3196 WOODROW ST #	2100 WHITNEY AVE #
, TN 38127	, TN 38127	, TN 38127
For Current Resident	For Current Resident	For Current Resident
3125 CHANDLER ST #	3296 WOODROW ST #	2200 FRAYSER BLVD #
, TN 38127	, TN 38127	, TN 38127
For Current Resident	For Current Resident	For Current Resident
3119 CHANDLER ST #	3304 WOODROW ST #	2120 FRAYSER BLVD #
, TN 38127	, TN 38127	, TN 38127
For Current Resident	For Current Resident	For Current Resident
3134 CHANDLER ST #	3164 WOODROW ST #	2035 DRIFTWOOD AVE #
, TN 38127	, TN 38127	, TN 38127
For Current Resident	For Current Resident	For Current Resident
3140 CHANDLER ST #	CHANDLER ST #	2045 DRIFTWOOD AVE #
, TN 38127	, TN 38127	, TN 38127
For Current Resident	For Current Resident	For Current Resident
3150 CHANDLER ST #	3188 WOODROW ST #	2057 DRIFTWOOD AVE #
, TN 38127	, TN 38127	, TN 38127
For Current Resident	For Current Resident	For Current Resident
3156 CHANDLER ST #	WOODROW ST #	2067 DRIFTWOOD AVE #
, TN 38127	, TN 38127	, TN 38127
For Current Resident	For Current Resident	For Current Resident
3157 CHANDLER ST #	2150 WHITNEY AVE #	3083 OVERTON CROSSING ST #
, TN 38127	, TN 38127	, TN 38127
For Current Resident	For Current Resident	For Current Resident

2150 WHITNEY AVE #

, TN 38127

3070 COLLIER ST#

, TN 38127

2168 WILLOW WOOD AVE #

, TN 38127

For Current Resident	For Current Resident	For Current Resident
OVERTON CROSSING ST #	3058 ST DENNIS PL #	3049 ST KITTS PL #
, TN 38127	, TN 38127	, TN 38127
For Current Resident	For Current Resident	For Current Resident
3063 ST DENNIS PL #	3052 ST DENNIS PL #	3051 ST KITTS PL #
, TN 38127	, TN 38127	, TN 38127
For Current Resident	For Current Resident	For Current Resident
3065 ST DENNIS PL #	3048 ST DENNIS PL #	3059 ST KITTS PL #
, TN 38127	, TN 38127	, TN 38127
For Current Resident	For Current Resident	For Current Resident
3067 ST DENNIS PL #	3046 ST DENNIS PL #	3063 ST KITTS PL #
, TN 38127	, TN 38127	, TN 38127
For Current Resident	For Current Resident	For Current Resident
3073 ST DENNIS PL #	3044 ST DENNIS PL #	3065 ST KITTS PL #
, TN 38127	, TN 38127	, TN 38127
For Current Resident	For Current Resident	For Current Resident
3072 ST DENNIS PL #	3042 ST DENNIS PL #	3067 ST KITTS PL #
, TN 38127	, TN 38127	, TN 38127
For Current Resident	For Current Resident	For Current Resident
3068 ST DENNIS PL #	3037 ST KITTS PL #	3069 ST KITTS PL #
, TN 38127	, TN 38127	, TN 38127
For Current Resident	For Current Resident	For Current Resident
3066 ST DENNIS PL #	3043 ST KITTS PL #	3073 ST KITTS PL #
, TN 38127	, TN 38127	, TN 38127
For Current Resident	For Current Resident	For Current Resident
3064 ST DENNIS PL #	3045 ST KITTS PL #	3074 ST KITTS PL #
, TN 38127	, TN 38127	, TN 38127
For Current Resident	For Current Resident	For Current Resident
3062 ST DENNIS PL #	3047 ST KITTS PL #	3070 ST KITTS PL #
, TN 38127	, TN 38127	, TN 38127

For Current Resident 3068 ST KITTS PL # , TN 38127

For Current Resident 3066 ST KITTS PL # , TN 38127

For Current Resident 3064 ST KITTS PL # , TN 38127

For Current Resident 3060 ST KITTS PL # , TN 38127

For Current Resident 3050 ST KITTS PL # , TN 38127

For Current Resident 3048 ST KITTS PL # , TN 38127

For Current Resident 3046 ST KITTS PL # , TN 38127

For Current Resident 3044 ST KITTS PL # , TN 38127

For Current Resident 3042 ST KITTS PL # , TN 38127


For Current Resident 3036 ST KITTS PL # , TN 38127 Tom Leatherwood, Shelby County Register of Deeds: Instr. # 09089671



Tom Leatherwood

Shelby County Register

As evidenced by the instrument number shown below, this document has been recorded as a permanent record in the archives of the Office of the Shelby County Register.



WARRANTY DEED

FOR AND IN CONSIDERATION OF THE SUM OF TEN DOLLARS, CASH IN AND PAID BY THE HEREINAFTER GRANTEE, AND OTHER GOODS AND VALUABLE CONSIDERATION, THE RECEIPT AND SUFFICIENCY OF WHICH IS HEREBY ACKNOWLEDGED Hanaro, LLC, a limited liability company BY THESE PRESENTS DOES TRANSFER AND CONVEY UNTO, Memphis Business Academy, a Tennessee non-profit corporation, ITS HEIRS AND/OR ASSIGNS, A CERTAIN TRACT OR PARCEL OF LAND IN SHELBY COUNTY, STATE OF TENNESSEE HEREINAFTER CALLED THE GRANTEE, DESCRIBED AS FOLLOWS, TO-WIT:

Being part of Lots 21, 22, 23, 24, 25, 26, 27, 28, 29, 30, 31 and 32 of the Woodrow Heights Subdivision as shown in plat book 7, page 45, of record as recorded in the Register's Office of Shelby County, Tennessee, being more particularly described as follows:

BEGINNING at a point, said point being 222 feet south of the south line of Frasyer Boulevard (80 feet wide) and 25 feet west of the center line of Woodrow Street (30 feet wide right of way) and running thence South 00 degrees 13'8" West with a line parallel with the center line of Woodrow Street and 25 feet therefrom a distance of 810.18 feet to a point in the south line of lot 21; thence West with the south line of Lot 21 a distance of 417.00 feet to a point, said point being 13 feet east of the present east line of Overton Crossing (80 feet wide); thence North 00 degrees 13' 18" East with a line parallel with the east line of Overton Crossing, and 13 feet east of said east right-of-way line 768.18 feet to a point; thence East 191.30 feet to a point; thence North 68 degrees 34'50" East 115.01 feet to a point, thence East 118.80 feet to the point of beginning and containing 357,563 square feet more or less or 7.52 acres more or less.

Having the address of 3306 Overton Crossing, Memphis, Tennessee.

Being the same property conveyed to the Grantor by Warranty Deed 06076367, in said Register's Office of Shelby County, Tennessee and the legal description being the same as such in prior deed

TAX PARCEL ID NO 072054 00041

Tom Leatherwood, Shelby County Register of Deeds: Instr. # 09089671

TO HAVE AND TO HOLD the said tract or parcel of land, with the appurtenances, estate, title, and interest thereto belonging to the GRANTEE, its heirs and assigns, forever; and we covenant with the said GRANTEE that we are lawfully seized and possessed of said land in fee simple, have a good right to convey it and the same is unencumbered, unless herein otherwise set out; and further covenant and bind ourselves, heirs and representatives to warrant and forever defend title to the said land to the said GRANTEE, its heirs and assigns, against the lawful claims of all persons whatsoever.

WITNESS hand this 24day of July, 2009.

HANARO, LLC

Hyung Tae Park, Managing Partner

STATE OF A2

COUNTY OF Santacriz

On this day, before me personally appeared, Hyung Tae Park who proved to me on the basis of satisfactory evidence, and who being by me duly affirmed did say that such person is the acting managing partner on behalf of the majority of all of partners of Hanaro, LLC a limited liability company and that this deed was signed on behalf of the limited liability company and that he acknowledged that the signing of this instrument to be a free act and deed of himself and Hanaro, LLC. Hanaro, LLC a limited liability company no corporate seal.

WITNESS my hand and notarial seal at office this 24th ay of July, 2009

MARIA INZUNZA

NOTARY PUBLIC - ARIZONA

SANTA CRUZ COUNTY

My Commission Expires

April 23, 2012

My Commission Expires

April 23,2012

Notary Public

Tom Leatherwood, Shelby County Register of Deeds: Instr. # 09089671

STATE OF AZ
COUNTY OF SUNTER COV

I hereby swear or affirm that, to the best of Affiant's knowledge, information and belief, the actual consideration or the fair market value for transfer, whichever is greater is \$986,314.66 which amount is equal to or greater than the amount the property transferred would command at a fair and voluntary sale.

60

MARIA INZUNZA
NOTARY PUBLIC - ARIZONA
SANTA CRUZ COUNTY
My Commission Expires
April 23, 2012

Notary Public

PROPERTY ADDRESS:

3306 Overton Commons Memphis, Tennessee 38127 NAME & ADDRESS OF OWNERS

Memphis Business Academy 2450 Frayser Blvd. Memphis, TN 38127 MAIL TAX BILLS TO:

Memphis Business Academy 2450 Frayser Blvd. Memphis, TN 38127



City Hall – 125 N. Main Street, Suite 468 – Memphis, Tennessee 38103 – (901) 636-6619

May 10, 2024

Self+ Tucker Architects 480 Dr. M. L. King, Jr. Ave Suite 201 Memphis, TN 38126

Sent via electronic mail to: msccce@selftucker.com

Case Number: SUP 2024-016

LUCB Recommendation: Approval with conditions

Dear applicant,

On Thursday, May 9, 2024, the Memphis and Shelby County Land Use Control Board recommended *approval* of your special use permit application to allow a lighted athletic field located at 3306 Overton Crossing Street subject to the following conditions:

- 1. The site lighting shall be turned off no later than 10:00pm.
- 2. Music should not be played, nor any public address system announced later than 9:30pm.
- 3. No athletic field lighting poles shall exceed 80 feet in height.
- 4. A detailed photometric lighting plan and landscaping plan shall be provided to the Division of Planning and Development as a part of the Administrative Site Plan Review Process prior to permit issuance.

This application will be forwarded, for final action, to the Council of the City of Memphis. The Council will review your application in a committee meeting prior to voting on it in a public hearing. The applicant or the applicant's representative(s) shall be in attendance at all meetings and hearings.

It is the applicant's responsibility to contact the City Council Records Office to determine when the application is scheduled to be heard at committee and in public session. The City Council Records Office may be reached at (901) 636-6792.

If for some reason you choose to withdraw your application, a letter should be mailed to the Land Use and Development Services Department of the Division of Planning and Development at the address provided above or emailed to the address provided below.

If you have questions regarding this matter, please feel free to contact me at (901) 636-6619 or via email at chloe.christion@memphistn.gov.

Letter to Applicant SUP 2024-016

Respectfully,

Chloe Christion

Planner I

Land Use and Development Services Division of Planning and Development

Chloe Christian

Cc: Steve Hallock, Self + Tucker Architects File

CITY OF MEMPHIS COUNCIL AGENDA CHECK OFF SHEET

Planning & Development ONE ORIGINAL DIVISION ONLY STAPLED | Planning & Zoning COMMITTEE: 08/20/2024 TO DOCUMENTS DATE **PUBLIC SESSION:** 09/10/2024 DATE ITEM (CHECK ONE) _ REQUEST FOR PUBLIC HEARING X RESOLUTION _ORDINANCE Resolution pursuant to Chapter 9.6 of the Memphis and Shelby County Unified Development Code approving ITEM DESCRIPTION: a special use permit at the subject property located 3230 Commercial Parkway, known as case number SUP 2024 - 019SUP 2024 - 019 **CASE NUMBER:** 3230 Commercial Parkway LOCATION: District 3 and Super District 8 - Positions 1, 2, and 3 **COUNCIL DISTRICTS:** OWNER/APPLICANT: Yaaqob Al Shugaa REPRESENTATIVE: David Bray, The Bray Firm Special Use Permit to allow a convenience store with gas pumps REQUEST: +/- 3.78 acres AREA: The Division of Planning and Development recommended rejection RECOMMENDATION: The Land Use Control Board recommended rejection RECOMMENDED COUNCIL ACTION: Public Hearing Not Required Hearing - September 10, 2024 PRIOR ACTION ON ITEM: APPROVAL - (1) APPROVED (2) DENIED DATE 07/11/2024 ORGANIZATION - (1) BOARD / COMMISSION (1) Land Use Control Board (2) GOV'T. ENTITY (3) COUNCIL COMMITTEE FUNDING: REOUIRES CITY EXPENDITURE - (1) YES (2) NO AMOUNT OF EXPENDITURE REVENUE TO BE RECEIVED SOURCE AND AMOUNT OF FUNDS **OPERATING BUDGET** CIP PROJECT # FEDERAL/STATE/OTHER ADMINISTRATIVE APPROVAL: DATE **POSITION** PLANNER I **DEPUTY ADMINISTRATOR** Breth Regadole **ADMINISTRATOR** DIRECTOR (JOINT APPROVAL) **COMPTROLLER** FINANCE DIRECTOR CITY ATTORNEY CHIEF ADMINISTRATIVE OFFICER

COMMITTEE CHAIRMAN



Memphis City Council Summary Sheet

SUP 2024 - 019

RESOLUTION PURSUANT TO CHAPTER 9.6 OF THE MEMPHIS AND SHELBY COUNTY UNIFIED DEVELOPMENT CODE APPROVING A SPECIAL USE PERMIT AT THE SUBJECT PROPERTY LOCATED AT 3230 COMMERCIAL PARKWAY, KNOWN AS CASE NUMBER SUP 2024 – 019

- This item is a resolution with conditions for a special use permit to allow a convenience store with gas pumps; and
- The item may require future public improvement contracts.

LAND USE CONTROL BOARD RECOMMENDATION

At its regular meeting on *Thursday, July 11, 2024*, the Memphis and Shelby County Land Use Control Board held a public hearing on the following application:

CASE NUMBER: SUP 2024 – 019

LOCATION: 3230 Commercial Parkway

COUNCIL DISTRICT(S): District 3 and Super District 8 – Positions 1, 2, and 3

OWNER/APPLICANT: Yaaqob Al Shugaa

REPRESENTATIVE: David Bray, The Bray Firm

REQUEST: Special use permit to allow a convenience store with gas pumps

EXISTING ZONING: Commercial Mixed Use – 1, Residential Single – Family – 15

AREA: +/- 3.78 acres

The following spoke in support of the application: David Bray and Aaron Robinson

The following spoke in opposition the application: None

The Land Use Control Board reviewed the application and the staff report. A motion was made and seconded to recommend approval.

The motion failed by a vote of 8-1 on the regular agenda.

Respectfully,

Alexis Longstreet

Planner I

Land Use and Development Services
Division of Planning and Development

Cc: Committee Members

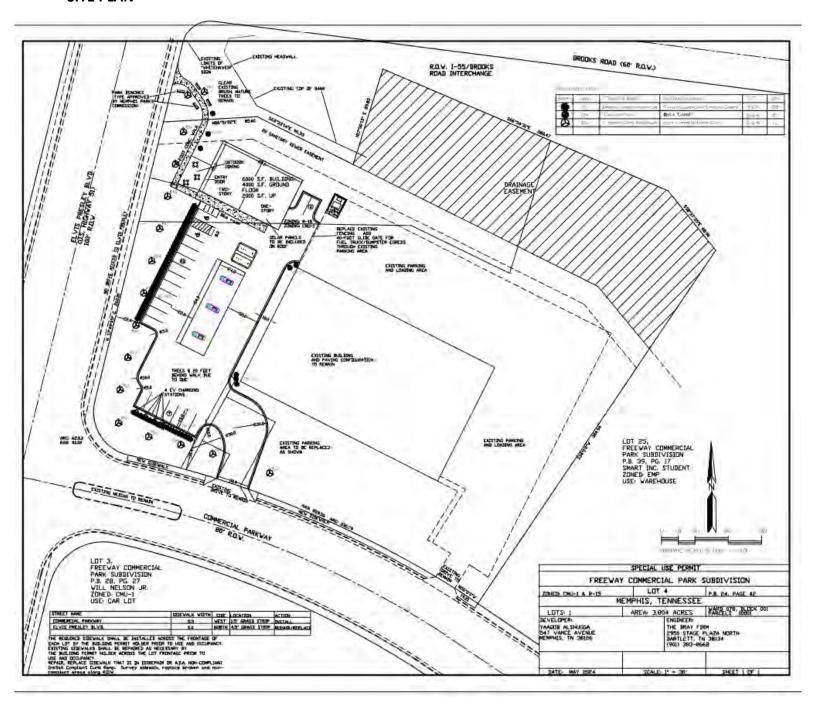
Alexis Longstreet

File

SUP 2024 – 019 CONDITIONS

- 1. Canopy lighting shall not extend beyond the area beneath the canopy and all fixtures shall be recessed, including any fixture or lens.
- 2. Canopy support columns shall be sheathed in the same masonry used on the principal building.
- 3. No gasoline pumps shall be located no closer than 20 feet to any side or rear property line or right-of-way.
- 4. A minimum of 60% transparency shall be provided for both the Commercial Parkway and Elvis Presley building elevations.
- 5. The landscape plan as included in the application and staff report should be executed based on approval by the governing body.
- 6. A detailed rendering with elevations for the canopy and convenience store will need to be submitted for review during the Final Plat Review process.
- 7. A minimum of three (3) level 3 fast charging station shall be installed.
- 8. The fuel canopy shall be architecturally compatible with the convenience store building and be more than 20 feet in height.
- 9. Future modifications to the site plan will not require re-recording of the site plan unless additional uses/activities are being added that beyond the scope of all prior approvals for the site or this approval.

SITE PLAN



RESOLUTION PURSUANT TO CHAPTER 9.6 OF THE MEMPHIS AND SHELBY COUNTY UNIFIED DEVELOPMENT CODE APPROVING A SPECIAL USE PERMIT AT THE SUBJECT PROPERTY LOCATED AT 3230 COMMERCIAL PARKWAY, KNOWN AS CASE NUMBER SUP 2024 – 019

WHEREAS, Chapter 9.6 of the Memphis and Shelby County Unified Development Code, being a section of the Joint Ordinance Resolution No. 5367, dated August 10, 2010, authorizes the Council of the City of Memphis to grant a special use permit for certain stated purposes in the various zoning districts; and

WHEREAS, Yaaqob Al Shugaa filed an application with the Memphis and Shelby County Division of Planning and Development to allow a convenience store with gas pumps; and

WHEREAS, the Division of Planning and Development has received and reviewed the application in accordance with procedures, objectives, and standards for special use permits as set forth in Chapter 9.6 with regard to the proposed development's impacts upon surrounding properties, availability of public facilities, both external and internal circulation, land use compatibility, and that the design and amenities are consistent with the public interest; and has submitted its findings and recommendation concerning the above considerations to the Land Use Control Board; and

WHEREAS, a public hearing in relation thereto was held before the Memphis and Shelby County Land Use Control Board on July 11, 2024, and said Board has submitted its findings and recommendation concerning the above considerations to the Council of the City of Memphis; and

WHEREAS, the Council of the City of Memphis has reviewed the aforementioned application pursuant to Tennessee Code Annotated Section 13-4-202(B)(2)(B)(iii) and has determined that said development is consistent with the Memphis 3.0 General Plan; and

WHEREAS, the Council of the City of Memphis has reviewed the recommendation of the Land Use Control Board and the report and recommendation of the Division of Planning and Development and has determined that said development meets the objectives, standards and criteria for a special use permit, and said development is consistent with the public interests.

NOW, THEREFORE, BE IT RESOLVED, BY THE COUNCIL OF THE CITY OF MEMPHIS, that, pursuant to Chapter 9.6 of the Memphis and Shelby County Unified Development Code, a special use permit is hereby granted for the request use in accordance with the attached conditions.

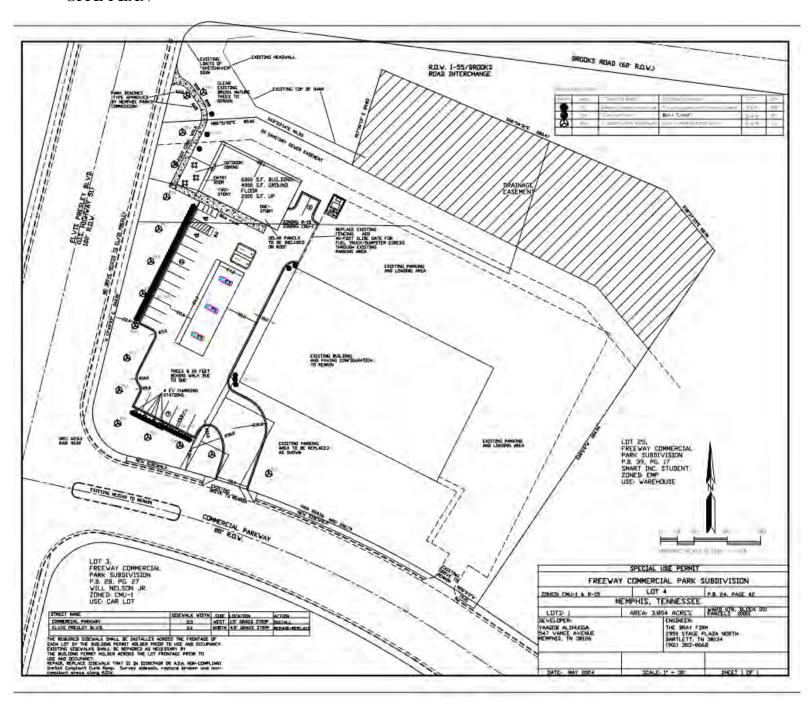
BE IT FURTHER RESOLVED, that this permit merely authorizes the filing of applications to acquire a Certificate of Use and Occupancy, or a Building Permit, and other required permits and approvals, provided that no such Certificate of Use and Occupancy shall be granted until all conditions imposed by the Council of the City of Memphis have been met.

BE IT FURTHER RESOLVED, that this Resolution take effect from and after the date it shall have been passed by this Council of the City of Memphis, and become effective as otherwise provided by law, and thereafter shall be treated as in full force and effect by virtue of passage thereof by the Council of the City of Memphis, the public welfare requiring same.

CONDITIONS

- 1. Canopy lighting shall not extend beyond the area beneath the canopy and all fixtures shall be recessed, including any fixture or lens.
- 2. Canopy support columns shall be sheathed in the same masonry used on the principal building.
- 3. No gasoline pumps shall be located no closer than 20 feet to any side or rear property line or right-of-way.
- 4. A minimum of 60% transparency shall be provided for both the Commercial Parkway and Elvis Presley building elevations.
- 5. The landscape plan as included in the application and staff report should be executed based on approval by the governing body.
- 6. A detailed rendering with elevations for the canopy and convenience store will need to be submitted for review during the Final Plat Review process.
- 7. A minimum of three (3) level 3 fast charging station shall be installed.
- 8. The fuel canopy shall be architecturally compatible with the convenience store building and be more than 20 feet in height.
- 9. Future modifications to the site plan will not require re-recording of the site plan unless additional uses/activities are being added that beyond the scope of all prior approvals for the site or this approval.

SITE PLAN



ATTEST:

CC: Division of Planning and Development
- Land Use and Development Services
- Office of Construction Enforcement

dpd STAFF REPORT

AGENDA ITEM: 12 L.U.C.B. MEETING: July 11, 2024

CASE NUMBER: SUP 2024 – 019

LOCATION: 3230 Commercial Parkway

COUNCIL DISTRICT: District 3

OWNER/APPLICANT: Yaaqob Al Shugaa

REPRESENTATIVE: David Bray, The Bray Firm

REQUEST: Special use permit to allow a convenience store with gas pumps.

EXISTING ZONING: Commercial Mixed Use – 1, Residential Single – Family – 15

CONCLUSIONS

- 1. The applicant is requesting a stand-alone convenience store with gas sales and a two-story structure with an outdoor dining area.
- 2. The subject property is split zoned Commercial Mixed Use -1 (CMU-1) and the northwest portion of the parcel is zoned Residential Single Family -15 (R-15).
- 3. The applicant is requesting a zoning change of the portion zoned R-15 to CMU-1 (see case # Z 2024 -006).
- 4. In May 2019, a variance (BOA 19-32) was granted by the Board of Adjustment to allow an established warehouse to continue operations at the same location as the proposed convenience store.
- 5. In May 2019, a special use permit (SUP 2019 06) was recommended for rejection by the Land Use Control Board to allow a convenience store with gasoline sales at the intersection of an arterial street and a local street. This application was subsequently withdrawn by the applicant.
- 6. The granting of this special use permit will cause substantial detriment to the public good, it will substantially impair the intent and purpose of an adopted plan or the Unified Development Code (UDC), it will be injurious to the neighborhood and the general welfare, and it will not be in harmony with the purpose and intent of the UDC.

CONSISTENCY WITH MEMPHIS 3.0

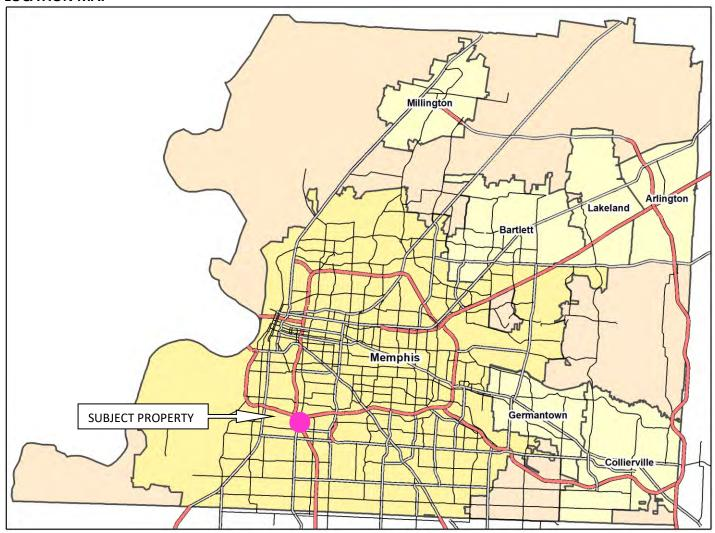
This proposal is inconsistent with the Memphis 3.0 General Plan per the land use decision criteria. See further analysis on page 22 - 24 of this report.

RECOMMENDATION:

Rejection

Staff Writer: Alexis Longstreet E-mail: Alexis.longstreet@memphistn.gov

LOCATION MAP



Subject property located within the pink circle.

PUBLIC NOTICE VICINITY MAP



Subject property highlighted in yellow.

PUBLIC NOTICE DETAILS

In accordance with Sub-Section 9.3.4A of the Unified Development Code, a notice of public hearing is required to be mailed and signage posted. A total of 28 notices were mailed on May 13, 2024, see pages 25 - 26 of this report for a copy of said notice. Additionally, xx sign was posted at the subject property, see page xx of this report for a copy of the sign affidavit (awaiting copy of sign affidavit from property owner).

NEIGHBORHOOD MEETING

The meeting was held at 5:00 PM on Thursday, July 1, 2024, at Southbrook Mall, 1254 East Shelby Drive.

AERIAL



Subject property outlined in yellow

ZONING MAP



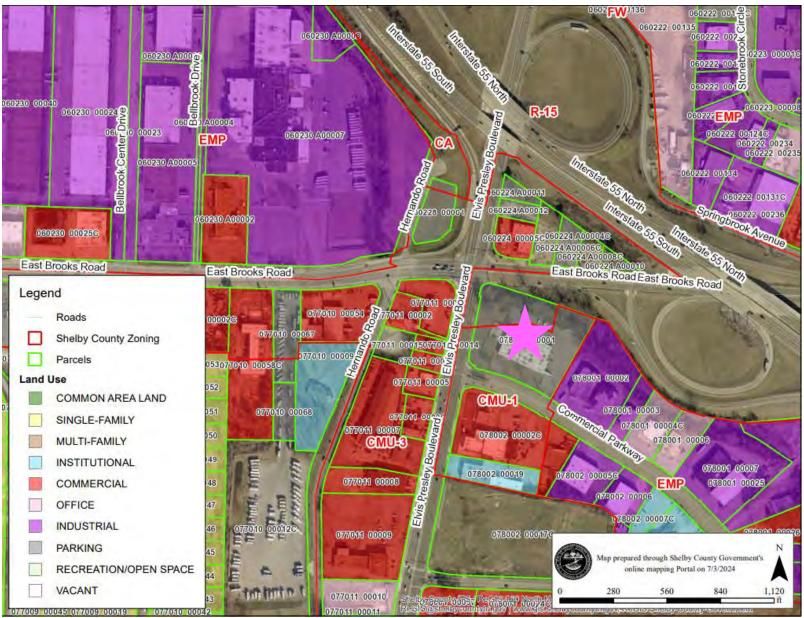
Subject property highlighted in yellow.

FEMA MAP



Subject property outlined in yellow.

LAND USE MAP



Subject property indicated by a pink star

SITE PHOTOS

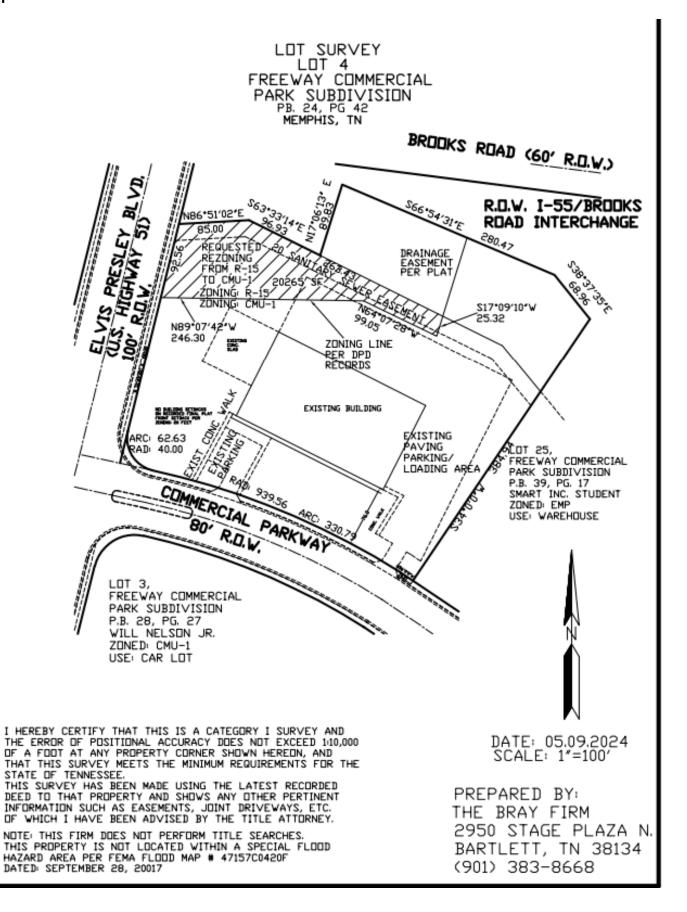


View of subject property from Elvis Presley.

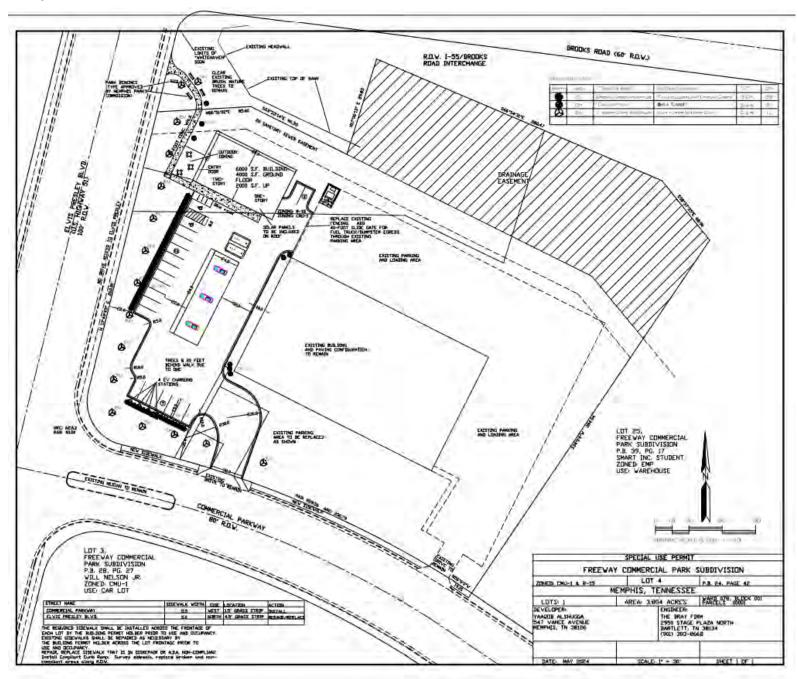


View of subject property from Commercial Parkway looking North.

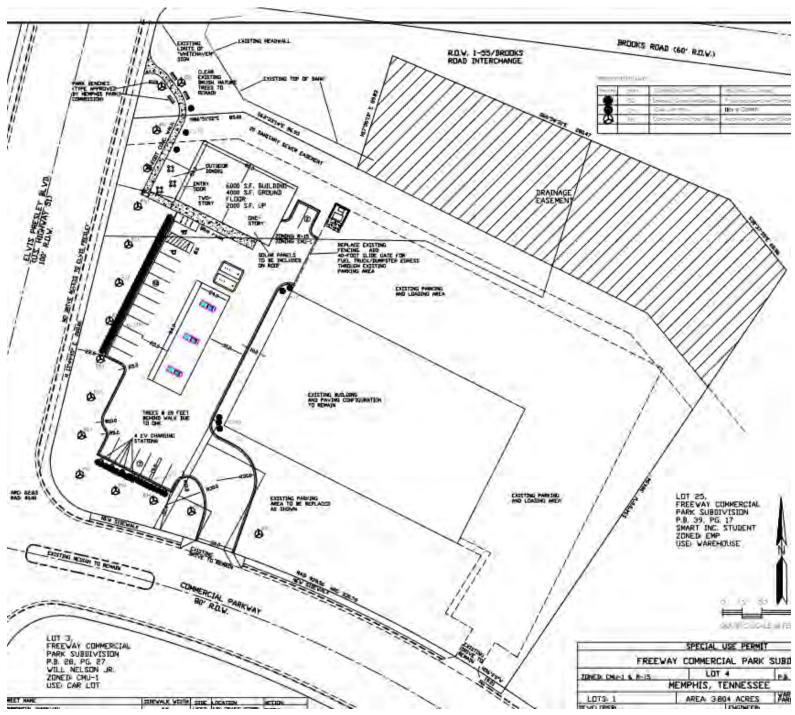
SURVEY



SITE PLAN



SITE PLAN - MAGNIFIED



CASE REVIEW

Request

The request is a special use permit to allow a convenience store with gas pumps.

Approval Criteria

Staff agrees the approval criteria in regard special use permits as set out in Section 9.6.9 of the Unified Development Code are met.

9.6.9 Approval Criteria

No special use permit or planned development shall be approved unless the following findings are made concerning the application:

- 9.6.9A The project will not have a substantial or undue adverse effect upon adjacent property, the character of the neighborhood, traffic conditions, parking, utility facilities and other matters affecting the public health, safety, and general welfare.
- 9.6.9B The project will be constructed, arranged and operated so as to be compatible with the immediate vicinity and not interfere with the development and use of adjacent property in accordance with the applicable district regulations.
- 9.6.9C The project will be served adequately by essential public facilities and services such as streets, parking, drainage, refuse disposal, fire protection and emergency services, water and sewers; or that the applicant will provide adequately for such services.
- 9.6.9D The project will not result in the destruction, loss or damage of any feature determined by the governing bodies to be of significant natural, scenic or historic importance.
- 9.6.9E The project complies with all additional standards imposed on it by any particular provisions authorizing such use.
- 9.6.9F The request will not adversely affect any plans to be considered (see Chapter 1.9), or violate the character of existing standards for development of the adjacent properties.
- 9.6.9G The governing bodies may impose conditions to minimize adverse effects on the neighborhood or on public facilities, and to ensure compatibility of the proposed development with surrounding properties, uses, and the purpose and intent of this development code.
- 9.6.9H Any decision to deny a special use permit request to place, construct, or modify personal wireless service facilities shall be in writing and supported by substantial evidence contained in a written record, per the Telecommunications Act of 1996, 47 USC 332(c)(7)(B)(iii). The review body may not take into account any environmental or health concerns.

 Staff Report
 July 11, 2024

 SUP 2024 – 019
 Page 14

Site Details

Address:

3230 Commercial Parkway

Parcel ID: 078001 00001

Area:

+/- 3.78 acres

Description:

The subject property is located along Elvis Presley and located within the Whitehaven neighborhood. The property is split zoned CMU-1 and R-15. There is currently a warehouse located on the property that would remain. Per the Assessor's website, the principal structure on the site was built circa 1961 with a building area of +/- 8,000 square feet. The surrounding land uses are a mixture of commercial, industrial, institutional, and single-family and vacant lots. Additionally, this lot has two street frontages: one along Elvis Presley Boulevard and one along Commercial Parkway.

Relevant Unified Development Code Clauses

Sub-Section 2.6.3J

- J. Convenience Store with Gas Pumps, Gas Station, Commercial Electric Vehicle Charge Station
- 1. General Standards
- a. The primary building shall conform to all building envelope standards. It shall be sheathed with some form of masonry material on all facades of the building.
- b. Gasoline pumps, tanks, vents, EV chargers and pump islands shall be located no closer than 20 feet to any side or rear property line or right-of-way.
- c. No sign of any type or any gasoline pump, tank, or EV charger shall be located within 20 feet of any residential district. Furthermore, no gasoline pump, tank or tank vent pipe located at gasoline stations constructed on or after August 21, 2012, or at those gasoline stations that have been vacant for more than 365 days, shall be located within 125 feet of any single-family residential district. This Item shall not apply to any portion of a residential district that lies within a state, city or county right-of-way.
- d. A Class III buffer (see Section 4.6.5) shall be established along any side of the property adjacent to a residential use, provided such barrier or screen shall not restrict clear sight at any intersection or driveway.
- e. Freestanding vents shall not be permitted.
- f. CMU-3 district. Any convenience store with gas pumps or gas stations constructed in the CMU-3 district after January 28, 2013, or reactivated after one year of discontinuance, not located at the intersection of two arterials, an arterial and a collector or two collectors, according to the Functional Classification Map of the Long Range Transportation Plan, shall require the issuance of a Special Use Permit. Convenience stores with gas pumps and gas stations constructed in the CMU-3 district prior to January 28, 2013, may be otherwise expanded and modified under the provisions of this Code, but any reconstruction or relocation of a canopy shall be in compliance with Sub-Item 2.6.3J(2)(d)(i). In addition to the approval criteria articulated in Section 9.6.9, the Land Use Control Board and governing body shall also consider the proximity of the convenience store with gas pumps or gas station to both 1) other convenience stores with gas pumps and gas stations and 2) single-family residential zoning districts when reviewing an application for a Special Use Permit pursuant to this Item.
- g. CMU-1 district. Any convenience store with gas pumps or gas stations constructed in the CMU-1 district after January 1, 2021, reactivated after one year of discontinuance or whose convenience store is reconstructed or

Staff Report SUP 2024 – 019 July 11, 2024 Page 15

relocated shall require the issuance of a Special Use Permit, except in situations where the requirements of Sub-Item 2.6.3J(2)(d)(ii) are met, in which case a Special Use Permit may be waived. Convenience stores with gas pumps and gas stations constructed in the CMU-1 district prior to January 1, 2021, may be otherwise expanded and modified under the provisions of this Code, but any reconstruction or relocation of a canopy shall be in compliance with Sub-Item 2.6.3J(2)(d)(i). In addition to the approval criteria articulated in Section 9.6.9, the Land Use Control Board and governing body shall also consider the proximity of the proposed convenience store with gas pumps or gas station to both 1) other convenience stores with gas pumps and gas stations and 2) singlefamily residential zoning districts when reviewing an application for a Special Use Permit pursuant to this Item. h. CMU-2 and CBD districts. Any convenience store with gas pumps or gas stations constructed in the CMU-2 and CBD districts after the effective date of this ordinance (ZTA 21-2) or reactivated after one year of discontinuance or whose convenience store is reconstructed or relocated shall require the issuance of a Special Use Permit, except in situations where the requirements of Sub-Item 2.6.3J(2)(d)(ii) are met, in which case a Special Use Permit may be waived. Convenience stores with gas pumps and gas stations constructed in the CMU-2 and CBD districts prior to the effective date of this ordinance (ZTA 21-2), may be otherwise expanded and modified under the provisions of this Code, but any reconstruction or relocation of a canopy shall be in compliance with Sub-Item 2.6.3J(2)(d)(i). In addition to the approval criteria articulated in Section 9.6.9, the Land Use Control Board and governing body shall also consider the proximity of the convenience store with gas pumps or gas station to both 1) other convenience stores with gas pumps and gas stations and 2) single-family residential zoning districts when reviewing an application for a Special Use Permit pursuant to this Item.

i. Rope lighting subject to Paragraph 4.9.4A(10) is prohibited.

2. Fuel Canopies

- a. Fuel canopies may be located within the required front yard of a lot. With the exception of those canopies built pursuant to Sub-Item 2.6.3J(2)(d)(ii), the canopy shall be located no closer than 10 feet to any side or rear property line or right-of-way. This Item shall not be construed to supersede the landscaping and streetscape provisions of Article 4.
- b. The canopy shall not exceed a height of 20 feet.
- c. Canopy lighting shall not extend beyond the area beneath the canopy and all fixtures shall be recessed, including any fixture or lens.
- d. Architectural compatibility of fuel canopies
- i. Establishments permitted by right

The canopy shall be either 1) architecturally and structurally integrated and architecturally compatible or 2) architecturally compatible with the design of the principal building by exhibiting one or more of the following features, which shall be complementary to the principal building: roof pitch, architectural detailing, materials, and color scheme. Support columns for a fuel canopy shall be sheathed in the same masonry used on the principal building. Canopies built under this Sub-Item shall contain no signage. Examples of architecturally integrated and compatible fuel canopies are provided in Sub-Item (iv) below.

ii. Establishments that require a Special Use Permit

In addition to the requirements set forth above in Sub-Item (i), a fuel canopy associated with an establishment that requires a Special Use Permit or is eligible for a waiver from a Special Use Permit under Items 2.6.3J(1)(f), (g) or (h), shall also either:

- a. Be rear-loaded and located behind or beside a principal building located no further than 20 feet from the right-of-way that adheres to the provisions of Paragraph 3.10.2B(1) of this Code. See Sub-Item (v) below for a photographic representation of a rear-loaded fuel canopy; or
- b. Be structurally integrated with and located in front of the principal building. The fuel canopy shall be located no further than 20 feet from the right-of-way. See Sub-Item (vi) below for photographic

representations of structurally integrated fuel canopies.

- iii. Canopies built pursuant to Sub-Item 2.6.3J(2)(d)(ii) may contain signage.
- iv. Examples of architecturally integrated and compatible fuel canopies.







vi. Examples of structural integrated fuel canopies





vii. Example of architecturally incompatible fuel canopy.



Site Plan Review

- The proposed development will utilize the existing access point along Commercial Parkway and there is no access point being proposed along Elvis Presley.
- The proposed canopy will be located with a 30-foot setback from the existing building.
- Three fuel pumps are being proposed.
- Three EV charging stations are being proposed along the southwest portion of the lot along Commercial Parkway.
- There is proper landscaping being proposed along Elvis Presley and Commercial Parkway providing proper screening to parking spaces.
- Any mature trees located near the existing 'Whitehaven' sign located on the corner of Elvis Presley and Brooks shall remain.
- The applicant is proposing to replace the existing fence on the property and add a 40-foot sliding gate for fuel truck and dumpster egress.
- The two-story structure housing the convenience store will have solar panels included on the roof.

Analysis

The proposal has been deemed inconsistent in accordance with the Memphis 3.0 Plan based on the land use intent of Low Intensity Commercial (CSL). The proposed use is also not in keeping with the land use designation noted as parking based on the Land Use Map. There is an existing warehouse facility that encompasses a

Page 18

substantial portion of the parcel. The Office of Sustainability and Resilience (OSR) has deemed the proposal inconsistent with the Mid-South Regional Resilience Master Plan best practices as it discourages development within sensitive areas such as floodplains.

The granting of this special use permit will cause substantial detriment to the public good, it will substantially impair the intent and purpose of an adopted plan or the Unified Development Code (UDC), it will be injurious to the neighborhood and the general welfare, and it will not be in harmony with the purpose and intent of the UDC.

RECOMMENDATION

Staff recommends rejection, however if approved, staff proposes the following conditions:

Conditions

- 1. Canopy lighting shall not extend beyond the area beneath the canopy and all fixtures shall be recessed, including any fixture or lens.
- 2. Canopy support columns shall be sheathed in the same masonry used on the principal building.
- 3. No gasoline pumps shall be located no closer than 20 feet to any side or rear property line or right-of-way.
- 4. A minimum of 60% transparency shall be provided for both the Commercial Parkway and Elvis Presley building elevations.
- 5. The landscape plan as included in the application and staff report should be executed based on approval by the governing body.
- 6. A detailed rendering with elevations for the canopy and convenience store will need to be submitted for review during the Final Plat Review process.
- 7. A minimum of three (3) level 3 fast charging station shall be installed.
- 8. The fuel canopy shall be architecturally compatible with the convenience store building and be more than 20 feet in height.
- 9. Future modifications to the site plan will not require re-recording of the site plan unless additional uses/activities are being added that beyond the scope of all prior approvals for the site or this approval.

July 11, 2024 Page 19

DEPARTMENTAL COMMENTS

The following comments were provided by agencies to which this application was referred:

City Engineer:

1. Standard Public Improvement Contract or Right-Of-Way Permit as required in Section 5.5.5 of the Unified Development Code.

Sewers:

- 2. The sewer capacity will not be determined until the developer provide the proposed discharge to the Engineering Div/Sewer Design Dept. to check the capacity of the existing system. Drainage:
- 3. A grading and drainage plan for the site shall be submitted to the City Engineer for review and approval prior to recording of the final plat.
- 4. Drainage improvements, including possible on-site detention, shall be provided under a Standard Subdivision contract in accordance with Unified Development Code and the City of Memphis/Shelby County Storm Water Management Manual.
- 5. Drainage data for assessment of on-site detention requirements shall be submitted to the City Engineer.
- 6. The following note shall be placed on the final plat of any development requiring on-site storm water detention facilities: The areas denoted by "Reserved for Storm Water Detention" shall not be used as a building site or filled without first obtaining written permission from the City and/or County Engineer. The storm water detention systems located in these areas, except for those parts located in a public drainage easement, shall be owned and maintained by the property owner and/or property owners' association. Such maintenance shall be performed so as to ensure that the system operates in accordance with the approved plan on file in the City and/or County Engineer's Office. Such maintenance shall include, but not be limited to removal of sedimentation, fallen objects, debris and trash, mowing, outlet cleaning, and repair of drainage structures.
- 7. The developer should be aware of his obligation under 40 CFR 122.26(b)(14) and TCA 69-3-101 et. seq. to submit a Notice of Intent (NOI) to the Tennessee Division of Water Pollution Control to address the discharge of storm water associated with the clearing and grading activity on this site.
- 8. Development is greater than 1 acre and is located within a sensitive drainage basin.
- 9. No other utilities or services may occupy sanitary sewer easements in private drives and yards except for crossings.
- 10. All connections to the sewer shall be at manholes only.
- 11. All commons, open areas, lakes, drainage detention facilities, private streets, private sewers and private drainage systems shall be owned and maintained by a Property Owner's Association. A statement to this effect shall appear on the final plat.
- 12. Required landscaping shall not be placed on sewer or drainage easements.

City Fire Division:

- 1. All design and construction shall comply with the 2021 edition of the International Fire Code (as locally amended) and referenced standards.
- 2. Fire apparatus access shall comply with section 503.
- 3. Where security gates are installed that affect required fire apparatus access roads, they shall comply with section 503.6 (as amended).
- 4. Fire protection water supplies (including fire hydrants) shall comply with section 507.
- 5. Where fire apparatus access roads or a water supply for fire protection are required to be installed, such protection shall be installed and made serviceable prior to and during the time of construction except when approved alternate methods of protection are provided.

 Staff Report
 July 11, 2024

 SUP 2024 – 019
 Page 20

6. IFC 510 In-building two-way emergency responder communication coverage shall be provided in all new and existing buildings. Buildings and structures that cannot support the required level of coverage shall be equipped with systems and components to enhance signals and achieve the required level of communication coverage.

7. A detailed plans review will be conducted by the Memphis Fire Prevention Bureau upon receipt of complete construction documents. Plans shall be submitted to the Shelby County Office of Code Enforcement.

City Real Estate:No comments received.County Health Department:No comments received.Shelby County Schools:No comments received.Construction Code Enforcement:No comments received.Memphis Light, Gas and Water:No comments received.

Office of Sustainability and Resilience: MEMORANDUM

To: Alexis Longstreet, Planner I From: Logan Landry, Planner I

Date: June 3, 2024

Subject: OSR Comments on SUP 24-019: WHITEHAVEN

General Comments & Analysis:

Located in Zones 1 and 4 of the Resilience Zone Framework:

Zone 1 areas have the lowest level of development risk and conflict. These areas avoid high risk disaster zones, such as floodplains, and they also do not conflict with sensitive ecological areas. These areas are the most straightforward for development, and development would have the lowest impact on regional resilience. Consider incorporating the protection of ecological assets while balancing the promotion of low-impact site design and compact development typologies in appropriate areas.


Zone 4 areas are high risk locations, namely riparian corridors, floodplains, and especially high vulnerability to earthquakes. Development in these locations is often directly at risk for flooding. Although these risks could be mitigated through the construction of major flood control infrastructure and higher seismic construction standards, it is generally advisable to avoid these areas for future development whenever possible. Efforts should be made to protect and further prevent development within Zone 4 for the purposes of mitigating the risk exposure to health and safety.

The site's designation in Zone 4 is due to its location within the 500-year floodplain for a wetland located in the northeast portion of the parcel.

The applicant is requesting a special use permit to allow a convenience store with gasoline sales in a parcel currently zoned as Commercial Mixed Use – 1 (CMU-1). Additionally, the applicant is planning on constructing a two-story restaurant space which will include a patio, a new sidewalk, park benches, landscaping, and solar panels on the roof.

According to the submitted site plan, the applicant plans to increase the amount of impervious surface by expanding existing parking areas. The expanded parking area will host three new EV charging stations.

The applicant plans to clear the existing brush in the northwest corner of the parcel and leave the existing mature trees. The landscaping plans include the addition of eighty-three new plants, according to the submitted site plan.



Consistent with the Mid-South Regional Resilience Master Plan best practices: No

Section 4.1 – Resilient Sites of the Mid-South Regional Resilience Master Plan discourages development within sensitive areas such as floodplains, so this request for a special use permit is generally inconsistent with the Plan.

The proposed installation of solar panels is encouraged in Section 3.5 – Green Building Retrofits as it increases the building's energy performance and promotes sustainable energy use.

Consistent with the Memphis Area Climate Action Plan best practices: Yes

The proposed site plan is generally consistent with the Memphis Area Climate Action Plan. The proposed addition of three new electric vehicle charging stations aligns with Action T.5: Encourage Electric Vehicle Adoption and the Development of Charing Infrastructure.

Recommendations: None

Office of Comprehensive Planning:

Comprehensive Planning Review of Memphis 3.0 Consistency

This summary is being produced in response to the following application to support the Land Use and Development Services department in their recommendation: <u>SUP 2024 - 019 Whitehaven</u>

Site Address/Location: 3230 Commercial Pkwy

Overlay District/Historic District/Flood Zone: Not in an Overlay District or Historic District

Future Land Use Designation: Low Intensity Commercial and Services (CSL)

Street Type: Parkway

The applicant is requesting a special use permit to build a convenience store with gas pumps. The following information about the land use designation can be found on pages 76 - 122:

1. Future Land Use Planning Map



Red polygon indicates the application site on the Future Land Use Map.

2. Land Use Description/Intent

Low Intensity Commercial and Service (CSL) areas are typically not associated with anchors. These areas may include neighborhood supporting commercial uses such as retail sales and services, offices, restaurants, funeral services, small-scale recreation, social service institutions, and occasional upper-story residential. Graphic portrayal of CSL is to the right.



"CSL" Form & Location Characteristics

Commercial and services uses, 1-4 stories height.

"CSL" Zoning Notes

Generally compatible with the following zone districts: CMU-1 without frontage requirements, OG, SDBP in accordance with Form and characteristics listed above.

Existing, Adjacent Land Use and Zoning

Existing Land Use and Zoning: Parking, CMU-1

Adjacent Land Use and Zoning: Commercial, Office, Industrial, and Institution; CMU-1

Overall Compatibility: This requested use is incompatible with the land use description/intent, form & location characteristics, zoning notes, and existing, adjacent land use and zoning as a proposed gas station is too intense for low-intensity commercial and incompatible with the Whitehaven district priorities. As this node is the gateway to enter the Whitehaven neighborhood with Memphis Visitor Center located across the street from the requested property, the proposal would be detrimental to increasing multi-modal accessibility and safety along this node.

3. Degree of Change Map



Red polygon denotes the proposed site on the Degree of Change Map. There is no Degree of Change.

4. Degree of Change Description

N/A

5. Objectives/Actions Consistent with Goal 1, Complete, Cohesive, Communities N/A

6. Pertinent Sections of Memphis 3.0 that Address Land Use Recommendations

The parcel is located in the Whitehaven Planning District and the requested use is inconsistent with Whitehaven priorities – "Improve pedestrian and cyclist infrastructure to increase accessibility and safety along major corridors" and "Repurpose vacant lots and parking for public recreation and park development initiatives."

Consistency Analysis Summary

The applicant is requesting a special use permit to build a convenience store with gas pumps.

Staff Report SUP 2024 – 019 July 11, 2024 Page 24

This requested use is incompatible with the land use description/intent, form & location characteristics, zoning notes, and existing, adjacent land use and zoning as a proposed gas station is too intense for low-intensity commercial and incompatible with the Whitehaven district priorities. As this node is the gateway to enter the Whitehaven neighborhood with Memphis Visitor Center located across the street from the requested property, the proposal would be detrimental to increasing multi-modal accessibility and safety along this node.

The parcel is located in the Whitehaven Planning District and the requested use is inconsistent with Whitehaven priorities – "Improve pedestrian and cyclist infrastructure to increase accessibility and safety along major corridors" and "Repurpose vacant lots and parking for public recreation and park development initiatives."

Based on the information provided, the proposal is <u>NOT CONSISTENT</u> with the Memphis 3.0 Comprehensive Plan.

Summary Compiled by: Faria Urmy, Comprehensive Planning.

MAILED PUBLIC NOTICE

26 Natices Mailed on 05/13/2024



City Hall - 125 N. Main Street, Suite 468 - Memphis, Tennessee 38103

NOTICE OF PUBLIC HEARING

You have received this notice because you own or reside on a property that is near the site of a land use application filed with the Division of Planning and Development. The **MEMPHIS & SHELBY COUNTY LAND USE CONTROL BOARD** will hold a Public Hearing on the following application, pursuant to Sub-Section 9.3.4A of the Memphis & Shelby County Unified Development Code:

CASE NUMBER: SUP 2024 - 019 and Z 2024 - 006

LOCATION: 3230 Commercial Parkway

(SEE SITE PLAN ON REVERSE SIDE)

APPLICANT: Shugga Yaaqob

REQUEST: Special use permit to allow a convenience store with gas pumps

THE LAND USE CONTROL BOARD PUBLIC MEETING WILL BE HELD:

DATE: Thursday, July 11, 2024

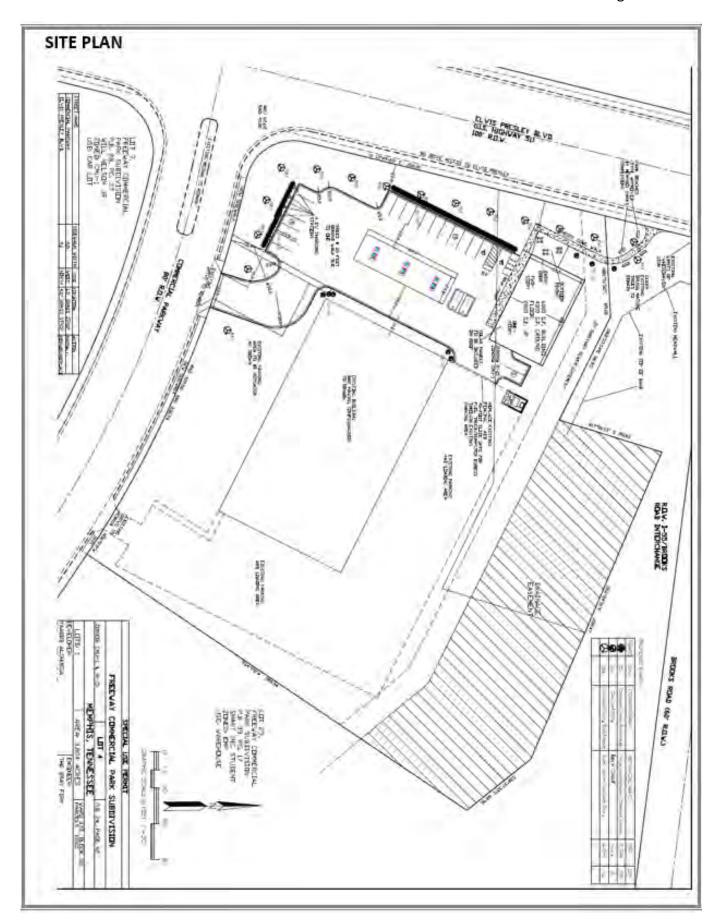
TIME: 9:00 AM

LOCATION: Council Chambers on the First Floor of City Hall, 125 N. Main Street

During the public hearing, the Board may recommend the approval or rejection of this item or hold the item for a public hearing at a subsequent Board meeting. For this case, the Board will make a recommendation to the legislative body; the legislative body will take final action at a later date.

Please note the Board may place this item on the <u>Consent Agenda</u>, which is considered at the beginning of the Board meeting. No individual public hearing will be held, nor will the Board debate items on the Consent Agenda unless a member of the audience, <u>staff</u> or Board requests that the item be removed from the Consent Agenda.

You are not required to attend this hearing, although you are welcome to do so if you wish to speak for or against this application. You may also contact Alexis Longstreet at Alexis Longstreet@memphistn.gov or (901) 636-7120 to learn more about the proposal and/or to submit a letter of support or opposition no later than Wednesday, June 19, 2024, at 8 AM



APPLICATION



Memphis and Shelby County Division of Planning and Development

East Service Center: 6465 Mullins Station Rd; Memphis,

Tennessee 38134

Downtown Service Center: 125 N. Main Street;

Memphis, Tennessee 38103

website: www.develop901.com

Record Summary for Special Use Permit

Record Detail Information

Record Type: Special Use Permit Record Status: Processing

Opened Date: May 10, 2024

Record Number: SUP 2024-019 **Expiration Date:**

Record Name: Freeway Commercial Park Subdivision, Lot 4

Description of Work: SUP request for convenience store with gasoline sales.

Parent Record Number:

Address:

3230 COMMERCIAL PKWY, MEMPHIS 38116

Owner Information

Primary Owner Name

SHUGAA YAAQOB A

Owner Phone

547 VANCE AVE, MEMPHIS, TN 38126

Parcel Information

078001 00001

Data Fields

PREAPPLICATION MEETING

Name of DPD Planner Chip Saliba 02/27/2024 Date of Meeting Pre-application Meeting Type Email GENERAL PROJECT INFORMATION

Application Type

List any relevant former Docket / Case Number(s) related to previous applications on

Is this application in response to a citation, stop

work order, or zoning letter

New Special Use Permit (SUP)

n/a

No

SUP 2024-019 Page 1 of 3

GENERAL PROJECT INFORMATION

If yes, please provide a copy of the citation, stop work order, and/or zoning letter along with any other relevant information APPROVAL CRITERIA

n/a

A) The project will not have a substantial or undue adverse effect upon adjacent property, the character of the neighborhood, traffic conditions, parking, utility facilities and other matters affecting the public health, safety, and general welfare

This project will be compatible with surrounding developments in the CMU-1 zoning district.

B) The project will be constructed, arranged and operated so as to be compatible with the immediate vicinity and not interfere with the development and use of adjacent property in accordance with the applicable district regulations

This project will not impact surrounding properties in a negative fashion.

All existing facilities and utilities are currently in

UDC Sub-Section 9.6.9C

UDC Sub-Section 9.6.9D UDC Sub-Section 9.6.9E UDC Sub-Section 9.6.9F

GIS INFORMATION

Case Layer

Central Business Improvement District Downtown Fire District Historic District Land Use

Municipality

Overlay/Special Purpose District Zoning

State Route Lot Subdivision

Planned Development District Wellhead Protection Overlay District

SUP19-006

No No

place.

Agreed

Agreed.

Agreed.

MEMPHIS

CMU-1

No

Contact Information

SUP 2024-019 Page 2 of 3

Name SHUGAA YAAQOB A

Contact Type APPLICANT

Address 547 VANCE AVE, MEMPHIS, TN, MEMPHIS, TN, 38126

Phone

Name THE BRAY FIRM

Contact Type

ARCHITECT / ENGINEER / SURVEYOR

Address 2950 STAGE PLAZA NORTH,

Phone (901)487-2425

Enn	Inform	ntion
ree	mnorm	auon

1 66 1111011	Haudii						
Invoice #	Fee Item	Quantity	Fees	Status	Balance	Date Assessed	
1563617	Special Use Permit Fee - 5 acres or less (Base Fee)	1	500.00	INVOICED	0.00	05/10/2024	
1563617	Credit Card Use Fee (.026 x fee)	1	13.00	INVOICED	0.00	05/10/2024	

Total Fee Invoiced: \$513.00

Total Balance: \$0.00

Payment Information

Payment Amount

Method of Payment

\$513.00 Credit Card

SUP 2024-019 Page 3 of 3

OWNER AFFIDAVIT



City Hall - 125 N. Main Street, Suite 468 - Memphis, Tennessee 38103 - (901) 636-6619

Property Owner's Affidavit

Memphis and Shelby County Unified Development Code Section 12.3.1

OWNER: includes the holder of legal title as well as hold	lers of any equita	ble interest, suc	ch as trust beneficiaries,
contract purchasers, option holders, lessees under lease	s having an unex	pired term of at	least ten years, and the like.
Whenever a statement of ownership is required by the M	lemphis and Shel	by County Unifi	ed Development Code, full
disclosure of all legal and equitable interest in the proper	rty is required. Me	emphis and She	lby County Unified
Development Code Section 12.3.1. I, Vague Shugae (Signification Name)	in Name)	, state If	nat I have read the definition of
"Owner" as outlined in the Memphis and Shelby County	Unified Developi	Henr Code Seci	John 12.5.1 and hereby state
that (select applicable box):			
I am the owner of record as shown on the current holder of record as shown in the mortgage record contract; a mortgagee or vandee in possession; of I have charge, care or control of the premises as guardian or lessee (and have included document)	is of the county R or I have a freeho trustee, agent, ex	Register of Deed ald or lesser esta executor, adminis	s; purchaser under a land ate in the premises
of the property located at 3240 Clvis	ENCA		
and further identified by Assessor's Parcel Number	078061000	é l	
for which an application is being made to the Division of	of Planning and D	levelopment.	
Subscribed and swom to (or affirmed) before me this	7		in the year of
Signature of Notary Public		My Commission	on Expires

LETTER OF INTENT



Telephone 901-383-8668

2950 Stage Plaza North Bartlett, Tennessee 38134

May 9, 2024

Brett Ragsdale, Director Memphis and Shelby County Office of Planning and Development 125 North Main Street Memphis, Tennessee 38103

RE: Lot 4, Freeway Commercial Park Subdivision 3230 Elvis Presley Blvd. Memphis, Tennessee

Mr. Ragsdale:

Please find attached a Special Use Permit application for the above captioned property. The subject property is located at the intersection of Elvis Presley and Commercial Avenue. This site was the subject of a previous application with a similar request in 2019 but the proposed configuration has changed significantly. After meeting with elected representatives from the area, the owners are proposing a two story structure located closer to Elvis Presley that will include a restaurant space. Additionally, a patio for outdoor dining will be added and a new sidewalk, park benches, and landscaping will be provided to provide pedestrian connectivity to Elvis Presley and the proposed business location. Finally, no drive access to Elvis Presley Boulevard is proposed.

Thank you for considering this request. If you have any questions or need any additional information, please contact me.

Sincerely,

David Gean Bray, P.E.

Staff Report SUP 2024 – 019 July 11, 2024 Page 32

LETTERS RECEIVED

No letters received at the time of completion of this report.



Memphis and Shelby County Division of Planning and Development

East Service Center: 6465 Mullins Station Rd; Memphis,

Tennessee 38134

Downtown Service Center: 125 N. Main Street;

Memphis, Tennessee 38103

website: www.develop901.com

Record Summary for Special Use Permit

Record Detail Information

Record Type: Special Use Permit Record Status: Processing

Opened Date: May 10, 2024

Record Number: SUP 2024-019 Expiration Date:

Record Name: Freeway Commercial Park Subdivision, Lot 4

Description of Work: SUP request for convenience store with gasoline sales.

Parent Record Number:

Address:

3230 COMMERCIAL PKWY, MEMPHIS 38116

Owner Information

Primary Owner Name

Y SHUGAA YAAQOB A

Owner Address Owner Phone

547 VANCE AVE, MEMPHIS, TN 38126

Parcel Information

078001 00001

Data Fields

PREAPPLICATION MEETING

Name of DPD Planner

Date of Meeting

Pre-application Meeting Type

Chip Saliba
02/27/2024

Email

GENERAL PROJECT INFORMATION

Application Type New Special Use Permit (SUP)

List any relevant former Docket / Case

Number(s) related to previous applications on

this site

Is this application in response to a citation, stop

work order, or zoning letter

No

n/a

Page 1 of 3 SUP 2024-019

GENERAL PROJECT INFORMATION

If yes, please provide a copy of the citation, stop work order, and/or zoning letter along with any other relevant information n/a

APPROVAL CRITERIA

A) The project will not have a substantial or undue adverse effect upon adjacent property, the character of the neighborhood, traffic conditions, parking, utility facilities and other matters affecting the public health, safety, and general welfare

This project will be compatible with surrounding developments in the CMU-1 zoning district.

B) The project will be constructed, arranged and operated so as to be compatible with the immediate vicinity and not interfere with the development and use of adjacent property in accordance with the applicable district regulations

This project will not impact surrounding properties in a negative fashion.

UDC Sub-Section 9.6.9C

UDC Sub-Section 9.6.9D UDC Sub-Section 9.6.9E

UDC Sub-Section 9.6.9F

GIS INFORMATION

Case Layer

Central Business Improvement District

Class

Downtown Fire District

Historic District Land Use

Municipality

Overlay/Special Purpose District

Zoning

State Route

Lot

Subdivision

Planned Development District

Wellhead Protection Overlay District

Contact Information

All existing facilities and utilities are currently in

place. Agreed

Agreed.

Agreed.

SUP19-006

No

No

_

MEMPHIS

-

CMU-1

-

-

No

Page 2 of 3 SUP 2024-019

Name SHUGAA YAAQOB A

. . .

Contact Type

APPLICANT

Address

547 VANCE AVE, MEMPHIS, TN, MEMPHIS, TN, 38126

Phone

Name <u>Contact Type</u>

THE BRAY FIRM

ARCHITECT / ENGINEER /

Address

2950 STAGE PLAZA NORTH,

Phone (901)487-2425

Fee Information Invoice # Fee Item Quantity Fees **Status** Balance Date Assessed Special Use Permit Fee -1 500.00 **INVOICED** 05/10/2024 1563617 0.00 5 acres or less (Base Fee) 1563617 Credit Card Use Fee (.026 1 13.00 **INVOICED** 0.00 05/10/2024 x fee)

Total Fee Invoiced: \$513.00 Total Balance: \$0.00

Payment Information

Payment Amount Method of Payment \$513.00 Credit Card

Page 3 of 3 SUP 2024-019

City Hall - 125 N. Main Street, Suite 468 - Memphis, Tennessee 38103 - (901) 636-6619

Property Owner's Affidavit

Memphis and Shelby County Unified Development Code Section 12.3.1

Signature of Notary Public

Memphis and Shelby County Officed Bevelopment County		
OWNER: Includes the holder of legal title as well as holders of contract purchasers, option holders, lessees under leases having Whenever a statement of ownership is required by the Memphi disclosure of all legal and equitable interest in the property is reduced by the Memphi disclosure of all legal and equitable interest in the property is reduced by the Memphi state of the property is reduced by the Memphi state of the Memphi state of the Memphi state of the property is reduced by the Memphi state of the Memphi state o	ng an unexpired term of is and Shelby County Urequired. Memphis and Sequired, state	at least ten years, and the like. Inified Development Code, full thelby County Unified that I have read the definition of
that (select applicable box):		
I am the owner of record as shown on the current tax round holder of record as shown in the mortgage records of the contract; a mortgagee or vendee in possession; or I have I have charge, care or control of the premises as trusted guardian or lessee (and have included documentation)	e county Register of De ve a freehold or lesser e e, agent, executor, admi	eds; purchaser under a land state in the premises
of the property located at 3230 Clvis) resten	
and further identified by Assessor's Parcel Number _ a 7 %	1 00001 00	
for which an application is being made to the Division of Plan		
Subscribed and sworn to (or affirmed) before me this		in the year of
Signature of Notary Public	My Commis	sion Expires



Telephone 901-383-8668

2950 Stage Plaza North Bartlett, Tennessee 38134

May 9, 2024

Brett Ragsdale, Director Memphis and Shelby County Office of Planning and Development 125 North Main Street Memphis, Tennessee 38103

RE: Lot 4, Freeway Commercial Park Subdivision 3230 Elvis Presley Blvd. Memphis, Tennessee

Mr. Ragsdale:

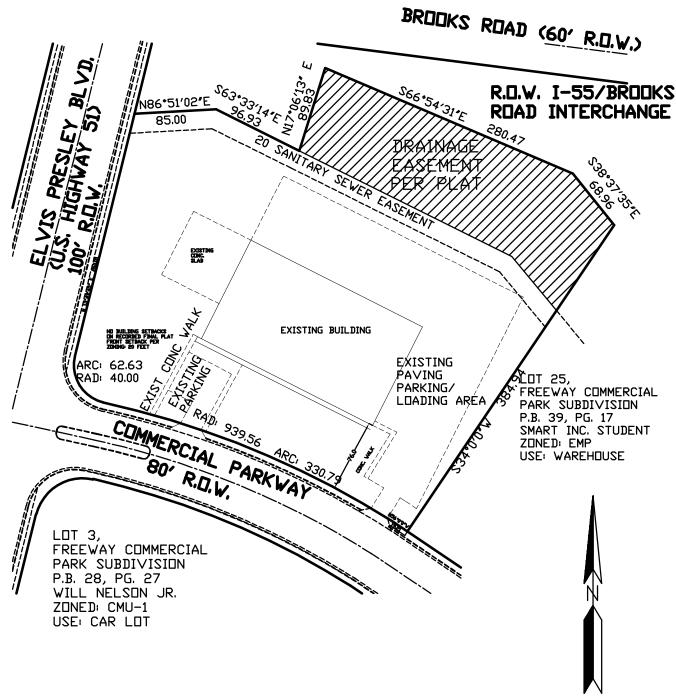
Please find attached a Special Use Permit application for the above captioned property. The subject property is located at the intersection of Elvis Presley and Commercial Avenue. This site was the subject of a previous application with a similar request in 2019 but the proposed configuration has changed significantly. After meeting with elected representatives from the area, the owners are proposing a two story structure located closer to Elvis Presley that will include a restaurant space. Additionally, a patio for outdoor dining will be added and a new sidewalk, park benches, and landscaping will be provided to provide pedestrian connectivity to Elvis Presley and the proposed business location. Finally, no drive access to Elvis Presley Boulevard is proposed.

Thank you for considering this request. If you have any questions or need any additional information, please contact me.

Sincerely,

David Gean Bray, P.E.

LOT SURVEY LOT 4 FREEWAY COMMERCIAL PARK SUBDIVISION
PB. 24, PG 42
MEMPHIS, TN



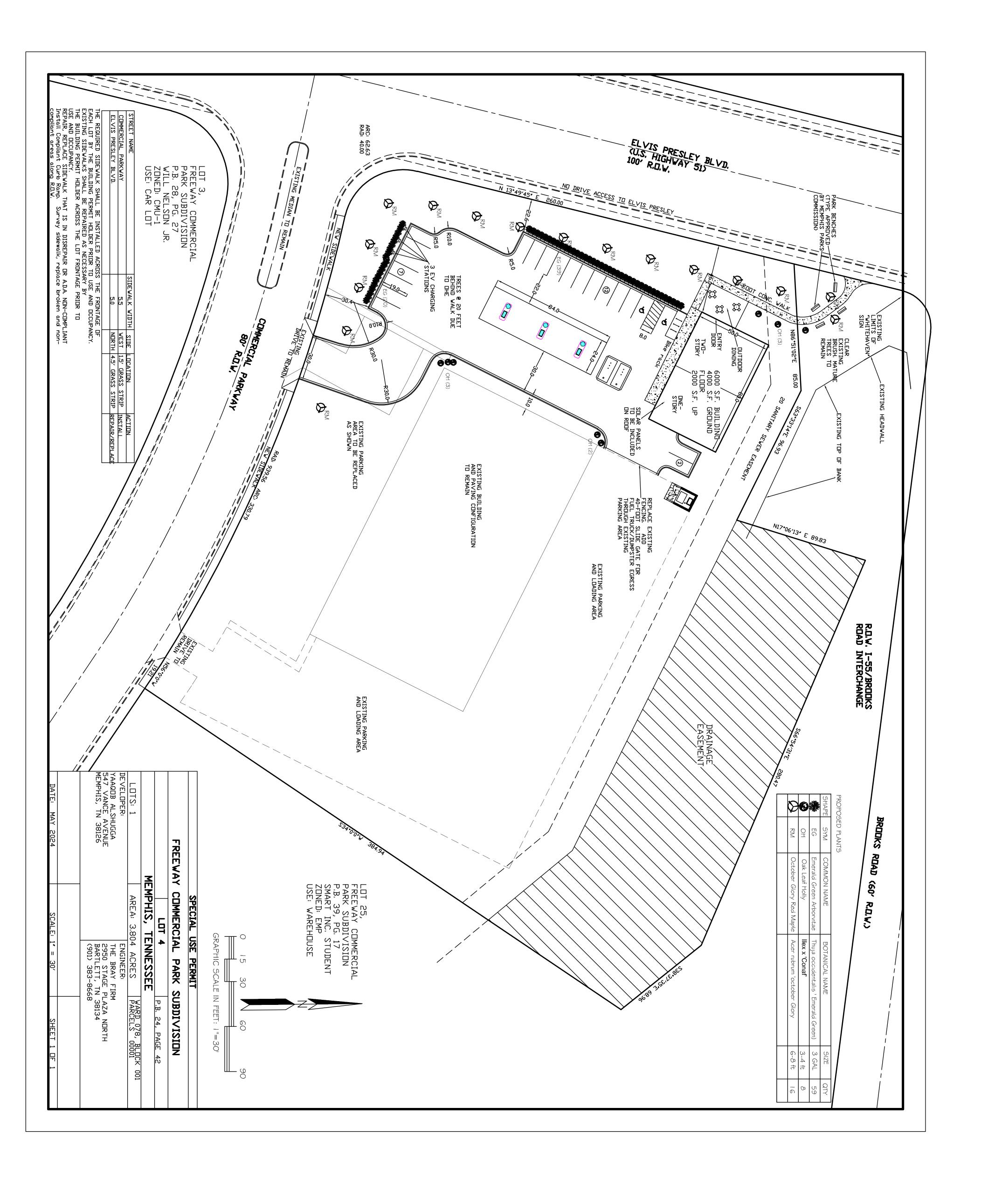
I HEREBY CERTIFY THAT THIS IS A CATEGORY I SURVEY AND THE ERROR OF POSITIONAL ACCURACY DOES NOT EXCEED 1:10,000 OF A FOOT AT ANY PROPERTY CORNER SHOWN HEREON, AND THAT THIS SURVEY MEETS THE MINIMUM REQUIREMENTS FOR THE STATE OF TENNESSEE.

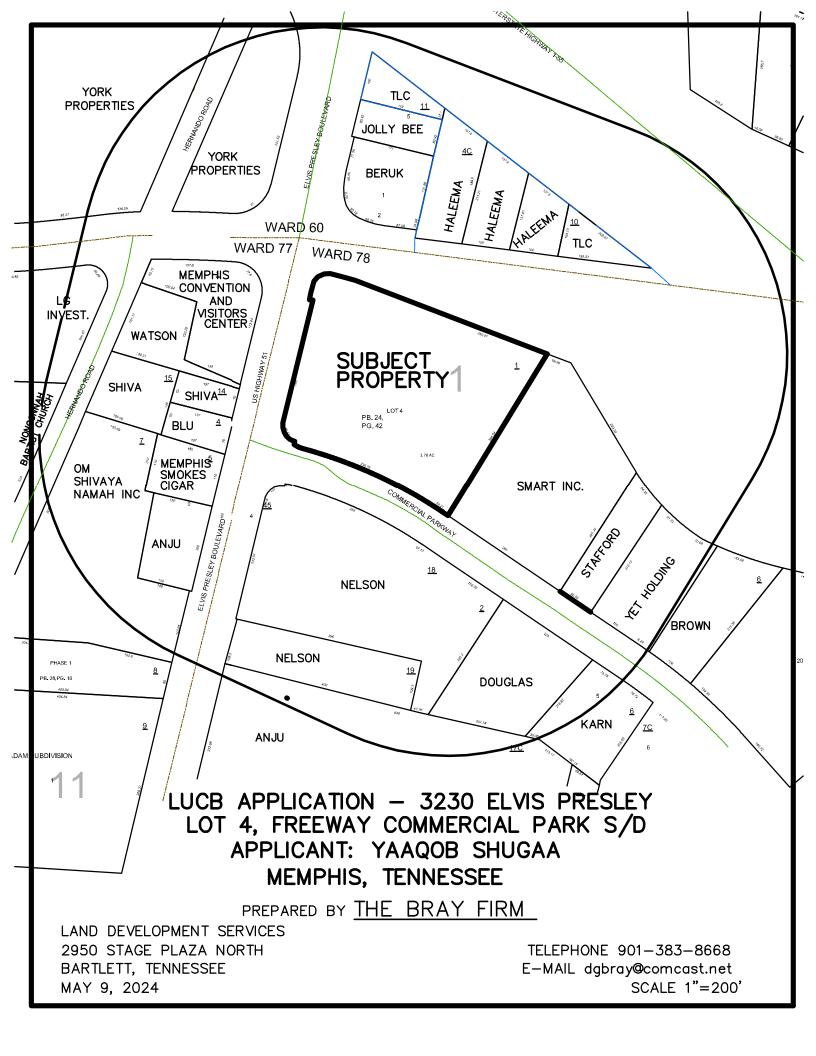
THIS SURVEY HAS BEEN MADE USING THE LATEST RECORDED DEED TO THAT PROPERTY AND SHOWS ANY OTHER PERTINENT INFORMATION SUCH AS EASEMENTS, JOINT DRIVEWAYS, ETC. OF WHICH I HAVE BEEN ADVISED BY THE TITLE ATTORNEY.

NOTE: THIS FIRM DOES NOT PERFORM TITLE SEARCHES. THIS PROPERTY IS NOT LOCATED WITHIN A SPECIAL FLOOD HAZARD AREA PER FEMA FLOOD MAP # 47157C0420F DATED: SEPTEMBER 28, 20017

DATE: 05.09.2024 SCALE: 1"=100'

PREPARED BY: THE BRAY FIRM 2950 STAGE PLAZA N. BARTLETT, TN 38134 (901) 383-8668





Lot 4, Freeway Commercial Park Subdivision Page 1 of 2

Applicant/Owner

Engineer/Surveyor

Yasqob El Shubba 547 Vance Ave. Memphis, TN 38116 The Bray Firm 2950 Stage Plaza North Bartlett, TN 38134

Smart Inc. Student Making A Rewarded 3242 Commerical Pkwy. Memphis, TN 38116 Dell Stafford & Edwin Stafford 3262 Commercial Pkwy. Memphis, TN 38116 Yet Holding LLC 4920 Raleigh LaGrange Ste. 9 Memphis, TN 38128

James Karn Jr. 3271 Commercial Parkway Memphis, TN 38116 Paul Douglas & George Douglas 3261 Commercial Pkwy. Memphis, TN 38116

Will Nelson, Sr. 465 Tennesseeed Memphis, TN 38103

Willie & Hattie Nelson 3360 Fontaine Rd. Memphis, TN 38116 Anju Hotels LLC 8720 Somerset Ln. Germantown, TN 38138 Om Shvaya Namah Inc. 3265 Elvis Presley Memphis, TN 38116

Memphis Smokes Cigar Lounge LLC 5341 Bradley Ridge Ln Memphis, TN 38125-4141 BLU River LLC 119 So. Main Ste. 500 Memphis, TN 38103

Kenneth Watson 8909 Georgia Dr. Austin, TX 79753

Memphis Convention & Visitors Bureau 47 Union Ave. Memphis, TN 38103

LG Investmetns LLC 407 Saintt Tammany St. Madisonville, LA 70447-9713 Nonconnah Baptist Church Trust 3257 Hernando Memphis, TN 38116

York Properties LLC 3100 Bellbrook Dr. Memphis, TN 38116-1702 Artie Brown Revocable Living Trust 8585 Edenfield Cv. Germantown, TN 38138 TLC Properties Inc. 1600 Century Center Bartlett, TN 38134 Set No. 1 El Shugga Page 2 of 2

Jolly Bee LLC P.O. Box 400 Wheatley, AR 72392-0400 Beruk Properties 3264 W Sarazens CL Memphis, TN 38125-0808

Cheryl Forbes Whitehaven Development Corp. P.O. Box 16005 Memphis, TN 38186

Shiva Properties 8720 Somerset Ln. Germantown, TN 38138



As evidenced by the instrument number shown below, this document has been recorded as a permanent record in the archives of the Office of the Shelby County Register.

10/06/2017 1710358	39 03:21 PN
2 PGS	
CHRISTINAM 1857071-17103589	
VALUE	
MORTGAGE TAX	10.00
TRANSFER TAX	0.0
RECORDING FEE	0.00
OP FEE	10.00
REGISTER'S FEE	2.00
WALK THRU FEE	
TOTAL AMOUNT	0,00
TOM LEATHERY REGISTER OF DEEDS SHELBY COU	VOOD NTY TENNESSEE

.>

This Instrument prepared by: Ronny Porter Quick Refund	mphis Ten, 38116
	Daud K. Keng
this the 5 day of_OCTOBER, 2017, for and in consider hereby bargain, sell, release, remise, quit claim and convey unto (Student ParkWay_Memphis TN. 38116 (County Of ShelbyFor the amount of Making A's Rewarded Today	eration of the sum of One and no/100 Dollars, do(es) t Making (A) ReWarded Today) _3242 Commercial \$10.00 dollars and service perform by ICA/ Student
real estate, to wit: 3230 HWY. 51. SOUTH. Memphis TN. 38116 (Count	at, title and interest in and to the following described y Of Shelby TN.) Property Details as following RE:
1.Office Building, Subdivision: Freeway Comm. Park SEC B (home size 1961: Parcel number 07800100001: County Shelby: Census: 3, Tract: 22023	: 0.65 Acres, lot size: 3.78 Acres, built in 3,Lot:4,Zoning:C-L
Being the same property to grantor by 06106569	Conveyed
to grantor by 06106565	Ď
IN TESTIMONY WHEREOF I/we have hereunto set my/our hands	(s) this _5_ day of _October
STATE OF TENNESSEE COUNTY OF Shelby	
Before me, the undersigned Notary Public in and for the County and State with who the basis of satisfactory evidence), and who acknowledged to be person(s	m I am personally acquainted (or proved to me on
instrument for the purpose therein contained day of October, 20	STATE Wile Lang Wile
My commission expires:	Notary Public
for we hereby swear or affirm that to the best of affiant's knowled for this transfer is \$-425,000.00 four hundred twenty five thousands dollar (by ICA/ Student Making A S Reward Today)	ge information and belief, the actual consideration res Creditator service. Per David K. Kemp perform. A Level X Xemp
STATE OF TENNESSEE 7	Affiant
COUNTY OF SHELBY M	STATE
Subscribed and sworn before me this the day of,	2011 Marker Fuelic Fig. 17- 02

Owner's Name and Address Memphis Tern 38 116 Student Making A's Reward Today 3242 Commercial Parkway Nemphis Tenn 38116	The following information is not	a part of this Deed:	
Parcel Number Mail Tax Bills to: Record Today Nemphis Tenn 38116 Record Today Memphis Tenn 38116 Student Makeing A's Record Today Memphis Tenn 38116 Student Makeing A's Record Today I, or we, hereby swear or affirm that to the best of affiants knowledge, information, and belief, the actual consideration for this transfer is \$ Affiant Subscribed and sworn to before.	Property Address:		
Parcel Number Mail Tax Bills to: 78-1-1 3242 Commercal Parkway Memphis Fean 38116 Student Makeing A's Reward Today I, or we, hereby swear or effirm that to the best of affiants knowledge, information, and belief, the actual consideration for this transfer is \$ 10.00 Affiant Subscribed and sworn to before,	Owner's Name and Address	Memph's Te	
Parcel Number Mail Tax Bills to: 78-1-1 3242 Commercal Parkway Memphis Fean 38116 Student Makeing A's Reward Today I, or we, hereby swear or effirm that to the best of affiants knowledge, information, and belief, the actual consideration for this transfer is \$ 10.00 Affiant Subscribed and sworn to before,	•		A's Reword Today
Mail Tax Bills to: 78-1-1 3242 Commercal parkway Memphis Fern 38 116 Student Makeing A's Reward Today 1, or we, hereby swear or effirm that to the best of affiants knowledge, information, and belief, the actual consideration for this transfer is \$ 10.00 Affiant Subscribed and sworn to before,		Mendis Ten	
Jemphis Fen 38116 Student Makeing A's Reward Today I, or we, hereby swear or effirm that to the best of affiants knowledge, information, and belief, the actual consideration for this transfer is \$ 10.00 Affiant Subscribed and sworn to before,	Parcel Number		- 30116
Judent Makeing A's Reward Today I, or we, hereby swear or affirm that to the best of affiants knowledge, information, and belief, the actual consideration for this transfer is \$ 10.00 Affiant Subscribed and sworn to before.	Mail Tax Bills to:	 	<u> </u>
Judent Makeing A's Reward Today I, or we, hereby swear or affirm that to the best of affiants knowledge, information, and belief, the actual consideration for this transfer is \$ 10.00 Affiant Subscribed and sworn to before.		3242 Comm	rencal parkeway
I, or we, hereby swear or affirm that to the best of affiants knowledge, information, and belief, the actual consideration for this transfer is \$ 10.00 Affiant Subscribed and sworn to before.		Memphis !	enn 38116
I, or we, hereby swear or affirm that to the best of affiants knowledge, information, and belief, the actual consideration for this transfer is \$ 10.00 Affiant Subscribed and sworn to before.		Student Ma	iteina A's Reward Today
that to the best of affiants knowledge, information, and belief, the actual consideration for this transfer is \$ 10.00 Affiant Subscribed and sworn to before.			7.13 1133
that to the best of affiants knowledge, information, and belief, the actual consideration for this transfer is \$ 10.00 Affiant Subscribed and sworn to before.			
that to the best of affiants knowledge, information, and belief, the actual consideration for this transfer is \$ 10.00 Affiant Subscribed and sworn to before.			
that to the best of affiants knowledge, information, and belief, the actual consideration for this transfer is \$ 10.00 Affiant Subscribed and sworn to before.		·	
that to the best of affiants knowledge, information, and belief, the actual consideration for this transfer is \$ 10.00 Affiant Subscribed and sworn to before.			,
that to the best of affiants knowledge, information, and belief, the actual consideration for this transfer is \$ 10.00 Affiant Subscribed and sworn to before.			
that to the best of affiants knowledge, information, and belief, the actual consideration for this transfer is \$ 10.00 Affiant Subscribed and sworn to before.			
that to the best of affiants knowledge, information, and belief, the actual consideration for this transfer is \$ 10.00 Affiant Subscribed and sworn to before.			
knowledge, information, and belief, the actual consideration for this transfer is \$ 10.00 Affiant Subscribed and sworn to before.			
Affiant Subscribed and sworn to before.			knowledge, information, and belief,
Affiant Subscribed and sworn to before.	•		the actual consideration for
Subscribed and sworn to before,			This transfer is 5
Subscribed and sworn to before.			Afficial
me this the bt day of Whobe			
		•	me this the be day of October
20 1		_	
TOM/CENTHERWOOD, REGISTER	1		TOMORNINGRIMOOD, REGISTER
			by Wordow D.A.



City Hall - 125 N. Main Street, Suite 468 - Memphis, Tennessee 38103 - (901) 636-6619

July 24, 2024

Yaaqob Shugaa 547 Vance Avenue Memphis, TN 38126

Sent via electronic mail to: dgbray@comcast.net, Mustafashujaa2003@yahoo.com

Case Number: SUP 2024 – 019 LUCB Recommendation: Rejection

Dear applicant,

On Thursday, July 11, 2024, the Memphis and Shelby County Land Use Control Board recommended *rejection* of your special use permit application to allow a convenience store with gas pumps, however, if approved, the Board recommends the following conditions:

- 1. Canopy lighting shall not extend beyond the area beneath the canopy and all fixtures shall be recessed, including any fixture or lens.
- 2. Canopy support columns shall be sheathed in the same masonry used on the principal building.
- 3. No gasoline pumps shall be located no closer than 20 feet to any side or rear property line or right-of-way.
- 4. A minimum of 60% transparency shall be provided for both the Commercial Parkway and Elvis Presley building elevations.
- 5. The landscape plan as included in the application and staff report should be executed based on approval by the governing body.
- 6. A detailed rendering with elevations for the canopy and convenience store will need to be submitted for review during the Final Plat Review process.
- 7. A minimum of three (3) level 3 fast charging station shall be installed.
- 8. The fuel canopy shall be architecturally compatible with the convenience store building and be more than 20 feet in height.
- 9. Future modifications to the site plan will not require re-recording of the site plan unless additional uses/activities are being added that beyond the scope of all prior approvals for the site or this approval.

This application will be forwarded, for final action, to the Council of the City of Memphis. The Council will review your application in a committee meeting prior to voting on it in a public hearing. The applicant or the applicant's representative(s) shall be in attendance at all meetings and hearings.

Letter to Applicant SUP 2024 – 019

It is the applicant's responsibility to contact the City Council Records Office to determine when the application is scheduled to be heard at committee and in public session. The City Council Records Office may be reached at (901) 636-6792.

If for some reason you choose to withdraw your application, a letter should be mailed to the Land Use and Development Services Department of the Division of Planning and Development at the address provided above or emailed to the address provided below.

If you have questions regarding this matter, please feel free to contact me at (901) 636-6619 or via email at alexis.longstreet@memphistn.gov.

Respectfully,

Alexis Longstreet

Planner I

Land Use and Development Services Division of Planning and Development

Cc: David Bray, The Bray Firm

File

CITY OF MEMPHIS COUNCIL AGENDA CHECK OFF SHEET

ONE ORIGINAL Planning & Development ONLY STAPLED DIVISION TO DOCUMENTS Planning & Zoning COMMITTEE: 08/20/2024 DATE PUBLIC SESSION: 09/10/2024 DATE ITEM (CHECK ONE) **ORDINANCE** REQUEST FOR PUBLIC HEARING X RESOLUTION ITEM DESCRIPTION: Resolution pursuant to Chapter 9.6 of the Memphis and Shelby County Unified Development Code approving a special use permit at the subject property located 1656 Arkansas St., known as case number SUP 2024-024 CASE NUMBER: SUP 2024-024 LOCATION: 1656 Arkansas St. COUNCIL DISTRICTS: District 6 and Super District 8 - Positions 1, 2, and 3 OWNER/APPLICANT: Bertha Shipp REPRESENTATIVE: N/A REQUEST: To allow a group daycare home in the Residential Single-Family – 6 (R-6) zoning district. +/-9,450 sq. ft. AREA: The Division of Planning and Development recommended Approval with conditions RECOMMENDATION: The Land Use Control Board recommended Approval with conditions RECOMMENDED COUNCIL ACTION: Public Hearing Not Required Hearing - September 10, 2024 PRIOR ACTION ON ITEM: APPROVAL - (1) APPROVED (2) DENIED 08/08/2024 DATE (1) Land Use Control Board ORGANIZATION - (1) BOARD / COMMISSION (2) GOV'T. ENTITY (3) COUNCIL COMMITTEE FUNDING: (2)REQUIRES CITY EXPENDITURE - (1) YES (2) NO AMOUNT OF EXPENDITURE REVENUE TO BE RECEIVED SOURCE AND AMOUNT OF FUNDS OPERATING BUDGET CIP PROJECT # FEDERAL/STATE/OTHER **POSITION** - 8-24 PLANNER II DEPUTY ADMINISTRATOR ZONING ADMINISTRATOR DIRECTOR (JOINT APPROVAL) COMPTROLLER FINANCE DIRECTOR CITY ATTORNEY CHIEF ADMINISTRATIVE OFFICER

COMMITTEE CHAIRMAN



Memphis City Council Summary Sheet

SUP 2024-024

RESOLUTION PURSUANT TO CHAPTER 9.6 OF THE MEMPHIS AND SHELBY COUNTY UNIFIED DEVELOPMENT CODE APPROVING A SPECIAL USE PERMIT AT THE SUBJECT PROPERTY LOCATED AT 1656 ARKANSAS STREET KNOWN AS CASE NUMBER SUP 2024-024

- This item is a resolution with conditions for a special use permit to allow group daycare home in the R-6 zoning district; and
- The item may require future public improvement contracts.

LAND USE CONTROL BOARD RECOMMENDATION

At its regular meeting on *Thursday, August 8, 2024*, the Memphis and Shelby County Land Use Control Board held a public hearing on the following application:

CASE NUMBER: SUP 2024-024

LOCATION: 1656 Arkansas St.

COUNCIL DISTRICT(S): District 6 and Super District 8 – Positions 1, 2, and 3

OWNER/APPLICANT: Bertha Shipp

REPRESENTATIVE: N/A

REQUEST: To allow a group day care home.

EXISTING ZONING: Residential Single-Family – 6 (R-6)

AREA: +/- 9,450 sq. ft.

The following spoke in support of the application: None

The following spoke in opposition the application: None

The Land Use Control Board reviewed the application and the staff report. A motion was made and seconded to recommend approval with conditions.

The motion passed by a vote of 9-0 on the consent agenda.

Respectfully,

Nicholas Wardroup

Planner II

Land Use and Development Services
Division of Planning and Development

Cc: Committee Members

File

SUP 2024-024 CONDITIONS

- 1. At no time shall more than seven (7) children younger than nine (9) years of age be located on the premises, regardless of their familial relation to the operator.
- 2. No parking shall be permitted in the front yard. All parking shall occur on the street or on the existing driveway. No improvements shall be made to the property for the purposes of adding parking.
- 3. No signage related to the daycare shall be permitted.
- 4. No more than three individuals not residing on the property may be employed by the daycare.
- 5. Any future improvements to the property (including but not limited to the installation of playground equipment) shall be submitted to the Division of Planning and Development for administrative review and approval. The Zoning Administrator may, at their discretion, impose additional landscaping requirements necessary to appropriately screen such improvements.
- 6. Nothing in these conditions shall be construed as to prevent the future simultaneous use of the subject property as a group daycare home and a single-family residence.

RESOLUTION PURSUANT TO CHAPTER 9.6 OF THE MEMPHIS AND SHELBY COUNTY UNIFIED DEVELOPMENT CODE APPROVING A SPECIAL USE PERMIT AT THE SUBJECT PROPERTY LOCATED 1656 ARKANSAS STREET, KNOWN AS CASE NUMBER SUP 2024-024

WHEREAS, Chapter 9.6 of the Memphis and Shelby County Unified Development Code, being a section of the Joint Ordinance Resolution No. 5367, dated August 10, 2010, authorizes the Council of the City of Memphis to grant a special use permit for certain stated purposes in the various zoning districts; and

WHEREAS, Bertha Shipp filed an application with the Memphis and Shelby County Division of Planning and Development to allow a group daycare home; and

WHEREAS, the Division of Planning and Development has received and reviewed the application in accordance with procedures, objectives, and standards for special use permits as set forth in Chapter 9.6 with regard to the proposed development's impacts upon surrounding properties, availability of public facilities, both external and internal circulation, land use compatibility, and that the design and amenities are consistent with the public interest; and has submitted its findings and recommendation concerning the above considerations to the Land Use Control Board; and

WHEREAS, a public hearing in relation thereto was held before the Memphis and Shelby County Land Use Control Board on August 8, 2024, and said Board has submitted its findings and recommendation concerning the above considerations to the Council of the City of Memphis; and

WHEREAS, the Council of the City of Memphis has reviewed the aforementioned application pursuant to Tennessee Code Annotated Section 13-4-202(B)(2)(B)(iii) and has determined that said development is consistent with the Memphis 3.0 General Plan; and

WHEREAS, the Council of the City of Memphis has reviewed the recommendation of the Land Use Control Board and the report and recommendation of the Division of Planning and Development and has determined that said development meets the objectives, standards and criteria for a special use permit, and said development is consistent with the public interests.

NOW, THEREFORE, BE IT RESOLVED, BY THE COUNCIL OF THE CITY OF MEMPHIS, that, pursuant to Chapter 9.6 of the Memphis and Shelby County Unified Development Code, a special use permit is hereby granted for the request use in accordance with the attached conditions.

BE IT FURTHER RESOLVED, that this permit merely authorizes the filing of applications to acquire a Certificate of Use and Occupancy, or a Building Permit, and other required permits and approvals, provided that no such Certificate of Use and Occupancy shall be granted until all conditions imposed by the Council of the City of Memphis have been met.

BE IT FURTHER RESOLVED, that this Resolution take effect from and after the date it shall have been passed by this Council of the City of Memphis, and become effective as otherwise provided by law, and thereafter shall be treated as in full force and effect by virtue of passage thereof by the Council of the City of Memphis, the public welfare requiring same.

CONDITIONS

- 1. At no time shall more than seven (7) children younger than nine (9) years of age be located on the premises, regardless of their familial relation to the operator.
- 2. No parking shall be permitted in the front yard. All parking shall occur on the street or on the existing driveway. No improvements shall be made to the property for the purposes of adding parking.
- 3. No signage related to the daycare shall be permitted.
- 4. No more than three individuals not residing on the property may be employed by the daycare.
- 5. Any future improvements to the property (including but not limited to the installation of playground equipment) shall be submitted to the Division of Planning and Development for administrative review and approval. The Zoning Administrator may, at their discretion, impose additional landscaping requirements necessary to appropriately screen such improvements.
- 6. Nothing in these conditions shall be construed as to prevent the future simultaneous use of the subject property as a group daycare home and a single-family residence.

ATTEST:

Division of Planning and Development

– Land Use and Development Services

– Office of Construction Enforcement CC:



AGENDA ITEM: 17 L.U.C.B. MEETING: August 8, 2024

CASE NUMBER: SUP 2024-024

LOCATION: 1656 Arkansas St.

COUNCIL DISTRICT: District 6 and Super District 8

OWNER/APPLICANT: Bertha Shipp

REPRESENTATIVE: N/A

REQUEST: Special Use Permit to allow a group daycare home

EXISTING ZONING: Residential Single-Family – 6 (R-6)

CONCLUSIONS

- 1. The applicant is requesting a new special use permit to establish a group daycare home in the Residential Single-Family 6 (R-6) district.
- 2. The Board of Adjustment granted a companion variance for this request at its July 24, 2024, meeting (BOA 2024-0066).
- 3. This request is consistent with the Memphis 3.0 comprehensive plan.
- 4. The granting of this special use permit will not cause substantial detriment to the public good, nor will it substantially impair the intent and purpose of an adopted plan or the Unified Development Code (UDC), nor will it be injurious to the neighborhood or general welfare, and it will be in harmony with the purpose and intent of the UDC.

CONSISTENCY WITH MEMPHIS 3.0

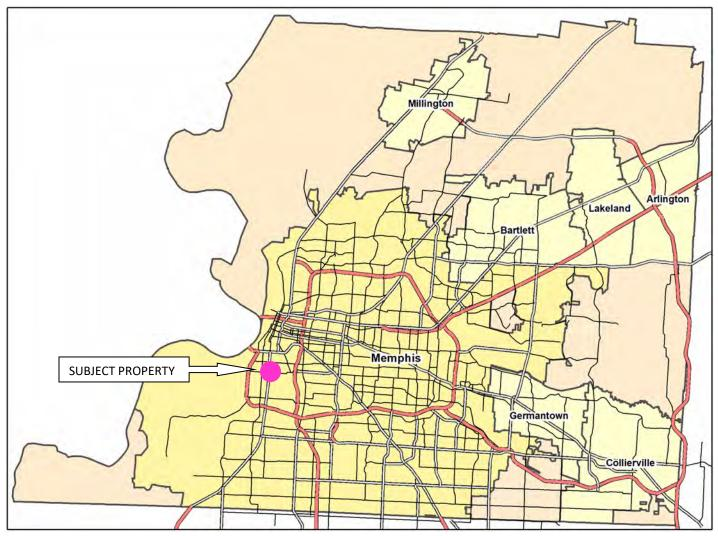
This proposal is *consistent* with the Memphis 3.0 General Plan per the land use decision criteria. See further analysis on pages 13-15.

RECOMMENDATION:

Approval with conditions

Staff Writer: Nicholas Wardroup E-mail: nicholas.wardroup@memphistn.gov

LOCATION MAP



Subject property located within the pink circle, South Memphis

PUBLIC NOTICE VICINITY MAP



Subject property highlighted in yellow, notice mailed to owners of properties outlined in blue.

PUBLIC NOTICE DETAILS

In accordance with Sub-Section 9.3.4A of the Unified Development Code, a notice of public hearing is required to be mailed. A total of 137 notices were mailed on July 12, 2024, see pages 14-15 of this report for a copy of said notice.

Additionally, the applicant hosted the required neighborhood meeting on July 23, 2024. See pages 21-22 for a copy of the mailed invitation and sign-in sheet. One sign was also posted on the property, see pages 23-24 for a copy of the sign affidavit and photos of the posted sign.

AERIAL



Subject property outlined in yellow

ZONING MAP



Subject property indicated by pink star

LAND USE MAP



Subject property indicated by a pink star

SITE PHOTOS



View of subject property from Arkansas St. looking east



View of subject property from Arkansas St. looking northeast



View of subject property from Hanauer St. looking west



View of subject property from Hanauer St. looking southwest

STAFF ANALYSIS

Request

New Special Use Permit to establish a Group Day Care Home in the Residential Single-Family – 6 zoning district.

Approval Criteria

Staff agrees the approval criteria in regard special use permits as set out in Section 9.6.9 of the Unified Development Code are met.

9.6.9 Approval Criteria

No special use permit or planned development shall be approved unless the following findings are made concerning the application:

- 9.6.9A The project will not have a substantial or undue adverse effect upon adjacent property, the character of the neighborhood, traffic conditions, parking, utility facilities and other matters affecting the public health, safety, and general welfare.
- 9.6.9B The project will be constructed, arranged and operated so as to be compatible with the immediate vicinity and not interfere with the development and use of adjacent property in accordance with the applicable district regulations.
- 9.6.9C The project will be served adequately by essential public facilities and services such as streets, parking, drainage, refuse disposal, fire protection and emergency services, water and sewers; or that the applicant will provide adequately for such services.
- 9.6.9D The project will not result in the destruction, loss or damage of any feature determined by the governing bodies to be of significant natural, scenic or historic importance.
- 9.6.9E The project complies with all additional standards imposed on it by any particular provisions authorizing such use.
- 9.6.9F The request will not adversely affect any plans to be considered (see Chapter 1.9), or violate the character of existing standards for development of the adjacent properties.
- 9.6.9G The governing bodies may impose conditions to minimize adverse effects on the neighborhood or on public facilities, and to ensure compatibility of the proposed development with surrounding properties, uses, and the purpose and intent of this development code.
- 9.6.9H Any decision to deny a special use permit request to place, construct, or modify personal wireless service facilities shall be in writing and supported by substantial evidence contained in a written record, per the Telecommunications Act of 1996, 47 USC 332(c)(7)(B)(iii). The review body may not take into account any environmental or health concerns.

Site Description and Staff Analysis

The subject property occupies the entire width of the block between Arkansas St. and Hanauer St. approximately 120' north of those streets' intersections with West Person Ave. It is 50' in width and 189' in length (+/- 9,450 sq. ft. in area). The property assessor's records further identify it as lot 39 of the unrecorded Hanauer Subdivision, but staff's attempts to find a map of this subdivision were unsuccessful.

State licensure rules permit home-based daycares to care for up to seven children simultaneously. However, the Unified Development Code treats any day care caring for 5-12 children as a "group day care home," a principal use. To establish a group day care home at the subject property, two zoning entitlements are required:

1) variance to waive the requirement that such uses be located within 150' of an intersecting arterial, granted by the Board of Adjustment at its July 2024 hearing (see BOA 2024-0066) and 2) the subject Special Use Permit,

as group day care homes are a SUP use in the R-6 district.

RECOMMENDATION

Staff recommends approval with six (6) conditions.

Note that the property is also subject to the conditions associated with BOA 2024-0066, see page 16.

Conditions

- 1. At no time shall more than seven (7) children younger than nine (9) years of age be located on the premises, regardless of their familial relation to the operator.
- 2. No parking shall be permitted in the front yard. All parking shall occur on the street or on the existing driveway. No improvements shall be made to the property for the purposes of adding parking.
- 3. No signage related to the daycare shall be permitted.
- 4. No more than three individuals not residing on the property may be employed by the daycare.
- 5. Any future improvements to the property (including but not limited to the installation of playground equipment) shall be submitted to the Division of Planning and Development for administrative review and approval. The Zoning Administrator may, at their discretion, impose additional landscaping requirements necessary to appropriately screen such improvements.
- 6. Nothing in these conditions shall be construed as to prevent the future simultaneous use of the subject property as a group daycare home and a single-family residence.

Staff Report August 8, 2024 SUP 2024-024 Page 11

DEPARTMENTAL COMMENTS

The following comments were provided by agencies to which this application was referred:

City/County Engineer: No comments received.

City/County Fire Division: See next page for comments submitted for BOA 2024-0066.

City Real Estate: No comments received.

County Health Department: No comments received.

Shelby County Schools: No comments received.

Construction Code Enforcement: No comments received.

Memphis Light, Gas and Water: No comments received.

Office of Sustainability and Resilience: No comments received.

Office of Comprehensive Planning: See pages 13-15.

CITY FIRE PREVENTION COMMENTS



DIVISION OF FIRE SERVICES ❖ FIRE PREVENTION BUREAU

2668 Avery Avenue · Memphis · Tennessee · 38112 (901) 636-5401 Fax (901) 320-5425

Case Number: BOA 2024-066

Date Reviewed: 8/2/24 Reviewed by: J. Stinson

Address or Site Reference: 1656 Arkansas

- All design and construction shall comply with the 2021 edition of the International Fire Code (as locally amended) and referenced standards.
- Fire apparatus access shall comply with section 503.
- Where security gates are installed that affect required fire apparatus access roads, they shall comply with section 503.6 (as amended).
- Fire protection water supplies (including fire hydrants) shall comply with section 507.
- Where fire apparatus access roads or a water supply for fire protection are required to be installed, such
 protection shall be installed and made serviceable prior to and during the time of construction except when
 approved alternate methods of protection are provided.
- IFC 510 In-building two-way emergency responder communication coverage shall be provided in all new and
 existing buildings. Buildings and structures that cannot support the required level of coverage shall be
 equipped with systems and components to enhance signals and achieve the required level of
 communication coverage.
- A detailed plans review will be conducted by the Memphis Fire Prevention Bureau upon receipt of complete construction documents. Plans shall be submitted to the Shelby County Office of Code Enforcement.

Comprehensive Planning Review of Memphis 3.0 Consistency

This summary is being produced in response to the following application to support the Land Use and Development Services department in their recommendation: SUP 24-22: East

Site Address/Location: 5091 Quince Road

Overlay District/Historic District/Flood Zone: Not in a Historic District or in a Flood Zone

Future Land Use Designation: Anchor Neighborhood-Primarily Single-Unit (AN-S)

Street Type: Avenue

The applicant is seeking approval for a special use permit to allow a group day care.

The following information about the land use designation can be found on pages 76 - 122:

1. Future Land Use Planning Map



Red polygon indicates the application site on the Future Land Use Map.

2. Land Use Description/Intent

Anchor Neighborhood-Primarily Single-Unit (AN-S) are walkable neighborhoods within a 5-10-minute walk of a Community Anchor. These neighborhoods are made up of single-unit and duplex housing. Graphic portrayal of AN-S is to the right.



"AN-S" Form & Location Characteristics

SUSTAIN

Primarily detached, single-family residences. Attached single-family residences permitted on parcels within 100 feet of an anchor and along avenues, boulevards and parkways as identified in the Street Types Map. Height: 1-3 stories. Scale: house-scale.

"AN-S" Zoning Notes

Generally compatible with the following zone districts: R-15, R-10, R-8, R-6, R-3, RU-1, MDR in accordance with Form and characteristics listed above.

Existing, Adjacent Land Use and Zoning

Existing Land Use and Zoning: Single-Family, R-6

Adjacent Land Use and Zoning: Single-Family, Institutional, Commercial, R-6 and CMU-1

Overall Compatibility: This requested use is not compatible with the land use description/intent, form & location characteristics of the future land use category. However, the request is compatible with the adjacent land uses as other institutional and commercial uses are present near the proposed day care. Additionally, the request will not have a negative impact on the surrounding residential neighborhood.

3. Degree of Change Map



Red polygon denotes the proposed site in Degree of Change area. The Degree of Change is Sustain.

4. Degree of Change Description

Sustain areas rely on limited public support and private resources to maintain the existing pattern of a place. The proposal is a private investment and infill development contextually compatible with the anchor neighborhood.

5. Objectives/Actions Consistent with Goal 1, Complete, Cohesive, Communities

NA

6. Pertinent Sections of Memphis 3.0 that Address Land Use Recommendations

NA

Consistency Analysis Summary

The applicant is seeking approval for a special use permit to allow a group day care.

This requested use is not compatible with the land use description/intent, form & location characteristics of the future land use category. However, the request is compatible with the adjacent land uses as other institutional and commercial uses are present near the proposed day care. Additionally, the request will not have a negative impact on the surrounding residential neighborhood.

Staff Report SUP 2024-024 August 8, 2024 Page 15

Sustain areas rely on limited public support and private resources to maintain the existing pattern of a place. The proposal is a private investment and infill development contextually compatible with the anchor neighborhood.

Based on the information provided, the proposal is **CONSISTENT** with the Memphis 3.0 Comprehensive Plan.

Summary Compiled by: Faria Urmy, Comprehensive Planning.

NOTICE OF DISPOSITION: BOA 2024-0066



City Hall - 125 N. Main Street, Suite 468 - Memphis, Tennessee 38103 - (901) 636-6619

BOARD OF ADJUSTMENT NOTICE OF DISPOSITION

TO: Bertha Shipp

DATE: July 24, 2024 DOCKET: BOA 2024-0066 1656 Arkansas St.

Sent via electronic mail to: berthabshipp@att.net

On July 24, 2024, the Memphis and Shelby County Board of Adjustment <u>approved</u> your application requesting a variance from Paragraph 2.6.2B(2) (locational requirements for group daycare homes) subject to the eight (8) conditions listed below. The granting of this variance will allow you to move forward with your Special Use Permit application known as SUP 2024-024.

- Any change or deviation from the site plan upon the determination of the Zoning Administrator shall be submitted to the Board of Adjustment for review and approval or administrative review and approval by the Division of Planning and Development.
- Nothing in these conditions shall be construed as to prohibit the future simultaneous use of the property as both a single-family residence and a group daycare home, so long as these conditions and any relevant provisions of the Unified Development Code continue to be met.
- Variance is granted only from Paragraph 2.6.2B(2) (locational requirements for group daycare homes). All
 other relevant provisions of the UDC remain applicable to the subject property.
- The granting of this variance does not authorize any particular site plan. Site design requirements, including landscaping requirements, shall be determined as part of the necessary special use review.
- Should no Special Use Permit permitting a group day care home at the subject property be issued by July 24, 2025, this variance shall be rendered null and void. Should no Certificate of Occupancy for such a group day care home be issued by July 24, 2027, this variance shall likewise be rendered null and void.
- At no time shall more than seven (7) children younger than nine (9) years of age be located on the premises, regardless of their familial relationship with the operator.
- No parking shall be permitted in the front yard. All parking shall occur on the street or on the existing driveway.
- 8. No signage related to the daycare shall be permitted, any existing shall be removed.

All appeals and applications granted are expressly conditioned upon the applicant obtaining the permit requested or other order within two years from the date of the decision of the Board of Adjustment, unless the Board explicitly provided a different time frame in its approval.

Respectfully,

Nicholas Wardroup

Land Use and Development Services Division of Planning and Development CC: C

Chris Simmons – Zoning Enforcement Antwone Smith – Zoning Enforcement

MAILED PUBLIC NOTICE



NOTICE OF PUBLIC HEARING

You have received this notice because you own or reside on a property that is near the site of a land use application filed with the Division of Planning and Development. The MEMPHIS & SHELBY COUNTY LAND USE CONTROL BOARD will hold a Public Hearing on the following application, pursuant to Sub-Section 9.3.4A of the Memphis & Shelby County Unified Development Code:

CASE NUMBER: SUP 2024-024

(SEE SITE PLAN ON REVERSE SIDE)

APPLICANT: Bertha Shipp

LOCATION:

REQUEST: Special use Permit for a group daycare

1656 Arkansas St.

THE PUBLIC MEETING WILL BE HELD:

DATE: Thursday, August 8

TIME: 9:00 AM

LOCATION: Council Chambers on the First Floor of City Hall, 125 N. Main Street

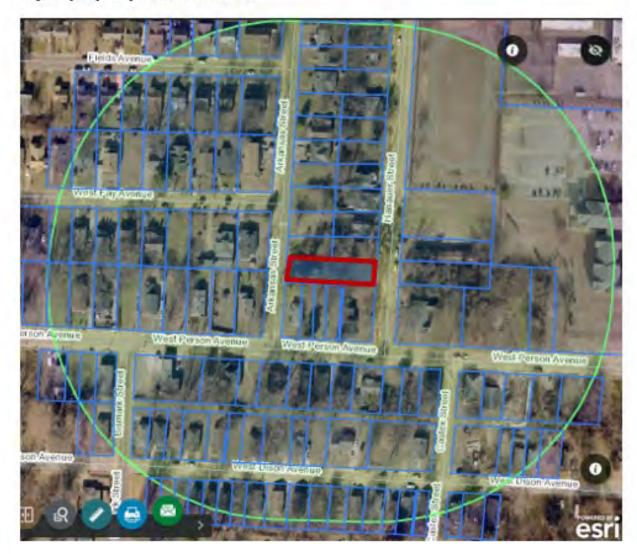
During the public hearing, the Board may recommend the approval or rejection of this item or hold the item for a public hearing at a subsequent Board meeting. For this case, the Board will make a recommendation to the legislative body; the legislative body will take final action at a later date.

Please note the Board may place this item on the <u>Consent Agenda</u>, which is considered at the beginning of the Board meeting. No individual public hearing will be held, nor will the Board debate items on the Consent Agenda unless a member of the audience, staff or Board requests that the item be removed from the Consent Agenda.

You are not required to attend this hearing, although you are welcome to do so if you wish to speak for or against this application. You may also contact Nicholas Wardroup at nicholas wardroup@memphistn.gov or (901) 636-7398 to learn more about the proposal and/or to submit a letter of support or opposition no later than Wednesday, July 31, 2024, at 8 AM. Note, comments sent to onyone other than the stoff planner will not be recognized or included in the stoff report.

VICINITY MAP

Subject property outlined in red



OWNER AFFIDAVIT



City Half - 125 N. Main Street, Suite 468 - Memphis, Tennessee 38103 - (901) 636-6619

Property Owner's Affidavit

Memphis and Shelby County Unified Development Code Section 12.3.1

OWNER: Includes the holder of legal title as well as holders of any equitable interest, such as trust beneficiaries, contract purchasers, option holders, lessees under leases having an unexpired term of at least ten years, and the like. Whenever a statement of ownership is required by the Memphis and Shelby County Unified Development Code, full disclosure of all legal and equitable interest in the property is required. Memphis and Shelby County Unified Development Code Section 12.3.1.

I. B	er tho Shipp Bottle Stiff, state that I have read the definition of
"Own	er" as outlined in the Memphis and Shelby County Unified Development Code Section 12.3.1 and hereby state
	select applicable box):
	I am the owner of record as shown on the current tax rolls of the county Assessor of Property; the mortgage holder of record as shown in the mortgage records of the county Register of Deeds; purchaser under a land contract; a mortgagee or vendee in possession; or I have a freehold or lesser estate in the premises
	I have charge, care or control of the premises as trustee, agent, executor, administrator, assignee, receiver, guardian or lessee (and have included documentation with this affidavit)
	e property located at 1656 Arkonsqs St Memiohis, TN 38/89 urther identified by Assessor's Parcel Number 05.506.5 20024.
for w	hich an application is being made to the Division of Planning and Development.
Subs	cribed and swom to (or affirmed) before the the STATE OF In the year of 10.24
Signa	Type By Malone NOTARY PUBLIC My Commission Expires My Commission Expires

LETTER OF INTENT

Letter of Intent

235 Vaal Avenue Memphis TN 38109

Bertha B. Shipp Director/Owner Beyond Edge Academy Day Care 1656 Arkansas Street Memphis, TN 38109

To Whom It May Concern:

My intent is to open a Family Day Home for 2-4 year olds. This day home is located at 1656 Arkansas St. in South Memphis. The day care is up and ready to open from 7 am 5 pm M-F. The day care is equipped with all the tools necessary for children to start.

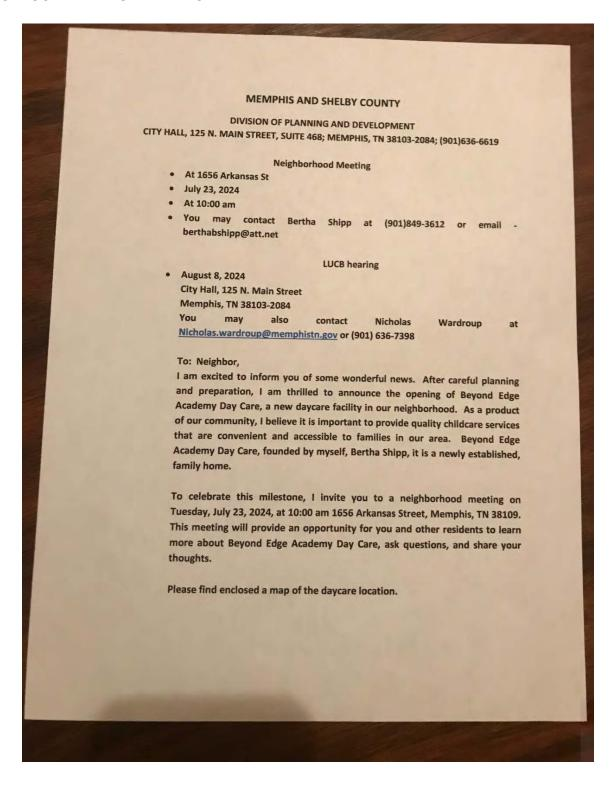
Want to serve children and parents in the community. I hope to obtain licensure from DHS for affordable child care service for the community.

I am a product of the community. I am passionate about making available child care for the area.

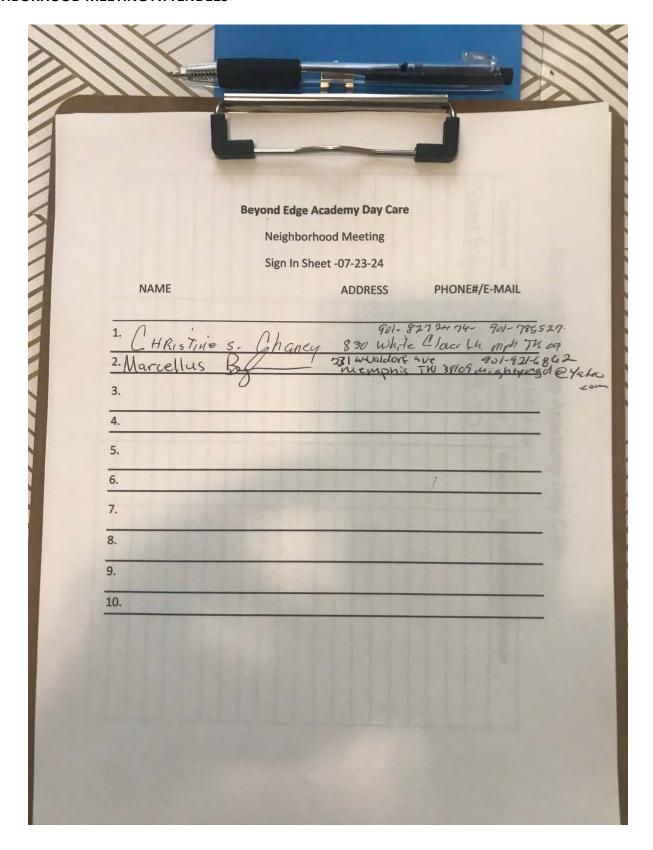
Truly,

Bertha Shipp, Owner/Director

NEIGHBORHOOD MEETING: INVITATION



NEIGHBORHOOD MEETING ATTENDEES



SIGN AFFIDAVIT

Shelby County State of Tennessee I. Bertha B. Shiff being duly sworn, depose and say that at 2.30 amform on the 12- day of 1114 20.24 I posted Public Notice Sign(s) pertaining to Case Not 1124 20.24 I posted Public Notice Sign(s) providing notice of a Public Hearing before the (check one): Land Use Control Board Board of Adjustment Memphis City County Shelby County Board of Commissioners for consideration of a proposed land use action, a photograph of said sign(s) be attached hereon and a copy of the sign purchase receipt or rental contract atta hereto. Botha B. Japan Owner, Applicant or Representative Subscribed and sworn to before me this D. day of Subscribed and sworn to before me this D. day of Subscribed and sworn to before me this D. Again State Chemisser Notary Public My commission expires: November 18, 1252 Tennesser Notary Public Supplied to the sign purchase receipt or rental contract atta hereto.					
Shelby County State of Tennessee I. Der Ha B. Shiff being duly sworn, depose and say that at 23D amtom on the 12 day of 11 (u 2024) 1 posted 1 Public Notice Sign(s) pertaining to Case No 23 + 03 + 4 to 5 to Ar Konsas Street providing notice of a Public Hearing before the (check one): Land Use Control Board Board of Adjustment Memphis City Council Shelby County Board of Commissioners for consideration of a proposed land use action, a photograph of said sign(s) be attached hereon and a copy of the sign purchase receipt or rental contract attacher to. Board B Representative Owner, Applicant or Representative Subscribed and sworn to before me this 2 day of 2 day of 3 day of		AFFIDAVI			
State of Tennessee I. Bertha B. Shiff being duly sworn, depose and say that at 23D amtom on the 12 day of 2024 posted Public Notice Sign(s) pertaining to Case No 224 034 at 1656 Ar Konsas Street providing notice of a Public Hearing before the (check one): Land Use Control Board Board of Adjustment Memphis City Council Shelby County Board of Commissioners for consideration of a proposed land use action, a photograph of said sign(s) be attached hereon and a copy of the sign purchase receipt or rental contract attachereto. Board B. Ar Konsas Street Public Notice Sign(s) Aday of Subscribed and sworn to before me this D. day of Subscribed and sworn to before me this D. day of Subscribed Subscribed and sworn to before me this D. day of Subscribed Subscribed and sworn to before me this D. day of Subscribed Subscri		AI FIDAVI			
State of Tennessee I. Bertha B. Shiff being duly sworn, depose and say that at 23D amtom on the 12 day of 2024 posted Public Notice Sign(s) pertaining to Case No 224 034 at 1656 Ar Konsas Street providing notice of a Public Hearing before the (check one): Land Use Control Board Board of Adjustment Memphis City Council Shelby County Board of Commissioners for consideration of a proposed land use action, a photograph of said sign(s) be attached hereon and a copy of the sign purchase receipt or rental contract attachereto. Board B. Ar Konsas Street Public Notice Sign(s) Aday of Subscribed and sworn to before me this D. day of Subscribed and sworn to before me this D. day of Subscribed Subscribed and sworn to before me this D. day of Subscribed Subscribed and sworn to before me this D. day of Subscribed Subscri	Shelby County				
Land Use Control Board Board of Adjustment Memphis City Council Shelby County Board of Commissioners for consideration of a proposed land use action, a photograph of said sign(s) be attached hereon and a copy of the sign purchase receipt or rental contract attacher hereto. Bottla Board of Commissioners for consideration of a proposed land use action, a photograph of said sign(s) be attached hereon and a copy of the sign purchase receipt or rental contract attacher hereto. Bottla Board of Commissioners for consideration of a proposed land use action, a photograph of said sign(s) be attached hereon and a copy of the sign purchase receipt or rental contract attacher hereto. Bottla Board of Commissioners Owner, Applicant or Representative Subscribed and sworn to before me this Doday of Subscribed and sworn to before me this Doday of Subscribed said sign(s) be attached hereon and a copy of the sign purchase receipt or rental contract attached hereto. My commission expires: November 18, 2002 bush at the said sign(s) be attached hereon and a copy of the sign purchase receipt or rental contract attached hereto. Notary Public	State of Tennessee				
Land Use Control Board Board of Adjustment Memphis City Council Shelby County Board of Commissioners for consideration of a proposed land use action, a photograph of said sign(s) be attached hereon and a copy of the sign purchase receipt or rental contract attacher hereto. Botton Board of Commissioners for consideration of a proposed land use action, a photograph of said sign(s) be attached hereon and a copy of the sign purchase receipt or rental contract attacher hereto. Botton Board of Commissioners for consideration of a proposed land use action, a photograph of said sign(s) be attached hereon and a copy of the sign purchase receipt or rental contract attacher hereto. Botton Board of Commissioners Total Commissioners Aday of Sully Notary Public My commission expires: November 18, 2020 Tennessee Notary	, B- 11 B SI	140			
Land Use Control Board Board of Adjustment Memphis City Council Shelby County Board of Commissioners for consideration of a proposed land use action, a photograph of said sign(s) be attached hereon and a copy of the sign purchase receipt or rental contract attachereto. Bottle Bartha B	on the 10 m	ff, being duly swor	n, depose and sa	y that at 2.30 a	m(pm)
Land Use Control Board	pertaining to Case No.	251 -0511 11	24, I posted _	_ Public Notice S	ign(s)
Land Use Control Board Board of Adjustment Memphis City Council Shelby County Board of Commissioners for consideration of a proposed land use action, a photograph of said sign(s) be attached hereon and a copy of the sign purchase receipt or rental contract attachereto. Botton Botton Botton Botton Owner, Applicant or Representative Subscribed and sworn to before me this Date Notary Public My commission expires: November 18, 2020, use a state of the sign purchase receipt or rental contract attached hereto. Subscribed and sworn to before me this Date Tenfessee to state of the sign purchase receipt or rental contract attached hereto.	providing notice of a Public	07)-024at 16	16 Hr Kon	sas Street	
Board of Adjustment Memphis City Council Shelby County Board of Commissioners for consideration of a proposed land use action, a photograph of said sign(s) be attached hereon and a copy of the sign purchase receipt or rental contract attachereto. Betty Owner, Applicant or Representative Subscribed and sworn to before me this Day day of Subscribed and sworn to before me this Day of Subscribed and sworn to before me this Day of Subscribed and sworn to before me this Day of Subscribed and sworn to before me this Day of Subscribed and sworn to before me this Day of Subscribed and sworn to before me this Day of Subscribed and sworn to before me this Day of Subscribed and sworn to before me this Day of Subscribed and sworn to before me this Day of Subscribed and sworn to before me this Day of Subscribed and sworn to before me this Day of Subscribed and sworn to before me this Day of Subscribed and sworn to before me this Day of Subscribed and sworn to before me this Day of Subscribed and sworn to before me this Day of Subscribed and sworn to before me this Day of Subscribed and sworn to before me this Day of Subscribed and sworn to before me this Day of Subscribed and sworn to before me this Day of Subscribed and Subsc			e (check one):		
Memphis City Council Shelby County Board of Commissioners for consideration of a proposed land use action, a photograph of said sign(s) be attached hereon and a copy of the sign purchase receipt or rental contract attachereto. Best Barry Owner, Applicant or Representative Subscribed and sworn to before me this Day of Date Notary Public My commission expires: November 18, 252 state TENNESSEE NOTARY					
Shelby County Board of Commissioners for consideration of a proposed land use action, a photograph of said sign(s) be attached hereon and a copy of the sign purchase receipt or rental contract attachereto. South B	the same of the sa				
for consideration of a proposed land use action, a photograph of said sign(s) be attached hereon and a copy of the sign purchase receipt or rental contract attacher to. Betth B	Shelby County Bo	ard of Commission	ners		
Attached hereon and a copy of the sign purchase receipt or rental contract attached hereto. Betth B T T T T T T T T T	for consideration of a pr	roposed land use	action, a photo	graph of said sig	n(s) be
Subscribed and sworn to before me this 12 day of Suly Notary Public My commission expires: November 18, 2026 Tennessee Notary Public	attached hereon and a	copy of the sign p	ourchase receipt	or rental contra	ct attac
Subscribed and sworn to before me this 12 day of Suly Notary Public My commission expires: November 18, 252 to 18, 252					
Subscribed and sworn to before me this day of Notary Public My commission expires: November 18, 2020 TENNESSEE NOTARY	0 (2.		7/12/2	120
Subscribed and sworn to before me this day of Notary Public My commission expires: November 18, 2020 TENNESSEE NOTARY	Bestha B. A	nos		-117	00/
Subscribed and sworn to before me this 12 day of Notary Public My commission expires: November 18, 202 state of Tennessee Notary	Owner Applicant or Rep	presentative		Date	
Notary Public My commission expires: November 18, 202 state of tennessee Notary			10	1.1.1	. 21
Notary Public My commission expires: November 18, 2026 TENNESSEE NOTARY	Cubacribed and sworn t	o before me this_	day of _	oung	
My commission expires: November 18, 202 state of tennessee	Subscribed and 4	7/2/			
My commission expires: November 18, 202 state of tennessee	VIII 168	.1			
My commission expires: November 18, 202 state of tennessee	Totalle 11	1)			
My commission expires: November 18 STATE OF TENNESSEE NOTARY	Notary Public		-26		
NOTARY		Moreubed	18, 202	USR BA	
NOTARY	My commission expires	s: TVOUCTOCO	8	STATE STATE	
PUBLIC GENERAL EXP. NO.	111)		Σ 1	ENNESSEE	
O F ST. NO.			5.0	PUBLIC O N	
SO, NOV.			6.9	7005	
			And And	EXP. NOV	

POSTED NOTICE PHOTO



LETTERS RECEIVED

No letters received at the time of completion of this report.



Memphis and Shelby County Division of Planning and Development

East Service Center: 6465 Mullins Station Rd; Memphis,

Tennessee 38134

Downtown Service Center: 125 N. Main Street;

Memphis, Tennessee 38103

website: www.develop901.com

Record Summary for Special Use Permit

Record Detail Information

Record Type: Special Use Permit Record Status: Staff Report in Progress

Opened Date: June 21, 2024

Record Number: SUP 2024-024 Expiration Date:

Record Name: Beyond Edge Academy Day Care

Description of Work: Day Care in South Memphis on Arkansas Street

Parent Record Number:

Address:

1656 S ARKANSAS ST, MEMPHIS, TENNESSEE 38109

Owner Information

Primary Owner Name

Y SHIPP BERTHA B

Owner Address Owner Phone

, MEMPHIS, TN 38109

Parcel Information

035065 00020C

Data Fields

PREAPPLICATION MEETING

Name of DPD Planner

Nicholas Wardroup

Date of Meeting 06/21/2024
Pre-application Meeting Type Phone

GENERAL PROJECT INFORMATION

Application Type New Special Use Permit (SUP)

List any relevant former Docket / Case 2.6.2B(2)

Number(s) related to previous applications on

Is this application in response to a citation, stop

work order, or zoning letter

Page 1 of 3 SUP 2024-024

No

GENERAL PROJECT INFORMATION

If yes, please provide a copy of the citation, stop work order, and/or zoning letter along with any other relevant information

APPROVAL CRITERIA

A) The project will not have a substantial or undue adverse effect upon adjacent property, the character of the neighborhood, traffic conditions, parking, utility facilities and other matters affecting the public health, safety, and general welfare

This project by no means would cause any negative effect of any kind, ALL services currently being done would continue without any interruption.

B) The project will be constructed, arranged and operated so as to be compatible with the immediate vicinity and not interfere with the development and use of adjacent property in accordance with the applicable district regulations

This project poses no threats of any kind and any and all constructions if needed will be conducted according to city policy and procedures.

UDC Sub-Section 9.6.9C

UDC Sub-Section 9.6.9D

UDC Sub-Section 9.6.9E

UDC Sub-Section 9.6.9F

ALL services that is required to operate this facility will be adhere too.

This project poses NO threats of any kind to any designated specific area.

This project complies with all agencies in order to operate fully under its terms and conditions. This project DOES NOT affect any standards in accordance to Chapter 1.9

GIS INFORMATION

Case Layer

Central Business Improvement District

Class

Downtown Fire District

Historic District Land Use Municipality

Overlay/Special Purpose District

Zoning State Route Lot

Subdivision

Planned Development District

Wellhead Protection Overlay District

No R No

> SINGLE-FAMILY **MEMPHIS**

R-6 0.39 **HANAUER**

No

Contact Information

Contact Type Name **BERTHA SHIPP APPLICANT**

Address

Phone

(901)849-3612

SUP 2024-024 Page 2 of 3

Fee Information						
Invoice #	Fee Item	Quantity	Fees	Status	Balance	Date Assessed
1574576	Credit Card Use Fee (.026 x fee)	1	0.00	INVOICED	0.00	06/27/2024
1574597	Child Care Center (8-12 Children)	1	100.00	INVOICED	0.00	06/28/2024
1574597	Credit Card Use Fee (.026 x fee)	1	2.60	INVOICED	0.00	06/28/2024

Total Fee Invoiced: \$102.60 Total Balance: \$0.00

Payment Information

Payment Amount Method of Payment \$102.60 Credit Card

Page 3 of 3 SUP 2024-024

City Hall – 125 N. Main Street, Suite 468 – Memphis, Tennessee 38103 – (901) 636-6619

BOARD OF ADJUSTMENT NOTICE OF DISPOSITION

TO: Bertha Shipp DATE: July 24, 2024
DOCKET: BOA 2024-0066

1656 Arkansas St.

Sent via electronic mail to: berthabshipp@att.net

On July 24, 2024, the Memphis and Shelby County Board of Adjustment <u>approved</u> your application requesting a variance from Paragraph 2.6.2B(2) (locational requirements for group daycare homes) subject to the eight (8) conditions listed below. The granting of this variance will allow you to move forward with your Special Use Permit application known as SUP 2024-024.

- 1. Any change or deviation from the site plan upon the determination of the Zoning Administrator shall be submitted to the Board of Adjustment for review and approval or administrative review and approval by the Division of Planning and Development.
- 2. Nothing in these conditions shall be construed as to prohibit the future simultaneous use of the property as both a single-family residence and a group daycare home, so long as these conditions and any relevant provisions of the Unified Development Code continue to be met.
- 3. Variance is granted only from Paragraph 2.6.2B(2) (locational requirements for group daycare homes). All other relevant provisions of the UDC remain applicable to the subject property.
- 4. The granting of this variance does not authorize any particular site plan. Site design requirements, including landscaping requirements, shall be determined as part of the necessary special use review.
- 5. Should no Special Use Permit permitting a group day care home at the subject property be issued by July 24, 2025, this variance shall be rendered null and void. Should no Certificate of Occupancy for such a group day care home be issued by July 24, 2027, this variance shall likewise be rendered null and void.
- 6. At no time shall more than seven (7) children younger than nine (9) years of age be located on the premises, regardless of their familial relationship with the operator.
- 7. No parking shall be permitted in the front yard. All parking shall occur on the street or on the existing driveway.
- 8. No signage related to the daycare shall be permitted, any existing shall be removed.

All appeals and applications granted are expressly conditioned upon the applicant obtaining the permit requested or other order within two years from the date of the decision of the Board of Adjustment, unless the Board explicitly provided a different time frame in its approval.

Respectfully,

Nicholas Wardroup

Land Use and Development Services
Division of Planning and Development

CC: Chris Simmons – Zoning Enforcement Antwone Smith – Zoning Enforcement

CITY OF MEMPHIS

COUNCIL AGENDA CHECK OFF SHEET ONE ORIGINAL **Planning & Development** ONLY STAPLED | **DIVISION TO DOCUMENTS** Planning & Zoning COMMITTEE: 08/20/2024 DATE **PUBLIC SESSION:** 09/10/2024 DATE ITEM (CHECK ONE) X REQUEST FOR PUBLIC HEARING **ORDINANCE** RESOLUTION **ITEM CAPTION:** Zoning ordinance amending Ordinance No. 5367 of Code of Ordinance, City of Memphis, Tennessee, adopted on August 10, 2010, as amended, known as the Memphis and Shelby County Unified Development code, to authorize a zoning use district reclassification for land located at 1351 Williams Avenue. By taking the land out of the Employment (EMP) Use District and including it in the Heavy Industrial (IH) Use District, known as case number Z 2024-004. **CASE NUMBER:** Z 2024-004 LOCATION: 1352 Williams Avenue **COUNCIL DISTRICTS:** District 6 and Super District 9 – Positions 1, 2, and 3 **OWNER/APPLICANT:** Richardson Oilseed Products **REPRESENTATIVES:** Cindy Reaves, SRC Consulting **REQUEST:** Rezoning of +/-6.2 acres from Employment (EMP) to Heavy Industrial (IH) The Division of Planning and Development recommended Approval **RECOMMENDATION:** The Land Use Control Board recommended Approval RECOMMENDED COUNCIL ACTION: Public Hearing Required Set date for first reading – August 6, 2024 Second reading – August 20, 2024 Third reading – September 10, 2024

PRIOR ACTION ON ITEM: (1) 5/9/2024 (1) Land Use Control Board	APPROVAL - (1) APPROVED (2) DENIED DATE ORGANIZATION - (1) BOARD / COMMISSION (2) GOV'T. ENTITY (3) COUNCIL COMMITTEE			
FUNDING: (2) \$ \$ SOURCE AND AMOUNT OF FUNDS \$ \$ \$ \$	REQUIRES CITY EXPENDITURE - (1) YES (2) NO AMOUNT OF EXPENDITURE REVENUE TO BE RECEIVED OPERATING BUDGET CIP PROJECT # FEDERAL/STATE/OTHER			
ADMINISTRATIVE APPROVAL:	<u>DATE</u>	POSITION PRINCIPAL PLANNER DEPUTY ADMINISTRATOR ADMINISTRATOR DIRECTOR (JOINT APPROVAL) COMPTROLLER FINANCE DIRECTOR CITY ATTORNEY		
		CHIEF ADMINISTRATIVE OFFICER COMMITTEE CHAIRMAN		



Memphis City Council Summary Sheet

Z 2024-004

ZONING ORDINANCE AMENDING ORDINANCE NO. 5367 OF CODE OF ORDINANCE, CITY OF MEMPHIS, TENNESSEE, ADOPTED ON AUGUST 10, 2010, AS AMENDED, KNOWN AS THE MEMPHIS AND SHELBY COUNTY UNIFIED DEVELOPMENT CODE, TO AUTHORIZE A ZONING USE DISTRICT RECLASSIFICATION FOR LAND LOCATED AT 1351 WILLIAMS AVENUE. BY TAKING THE LAND OUT OF THE EMPLOYMENT (EMP) USE DISTRICT AND INCLUDING IT IN THE HEAVY INDUSTRIAL (IH) USE DISTRICT, KNOWN AS CASE NUMBER Z 2024-004.

- Approval of this zoning district reclassification will be reflected on the Memphis and Shelby County Zoning Atlas; and
- No contracts are affected by this item; and
- No expenditure of funds/budget amendments are required by this item.

LAND USE CONTROL BOARD RECOMMENDATION

At its regular meeting on *Thursday, May 9, 2024*, the Memphis and Shelby County Land Use Control Board held a public hearing on the following application:

CASE NUMBER: Z 2024-004

LOCATION: 1351 Williams Avenue

COUNCIL DISTRICT(S): District 6 and Super District 9 – Positions 1, 2, and 3

OWNER/APPLICANT: Richardson Oilseed Products US Limited

REPRESENTATIVE: Cindy Reaves, SRC Consulting

REQUEST: Rezoning of +/-6.2 acres from Employment (EMP) to Heavy Industrial

(IH)

The following spoke in support of the application: None

The following spoke in opposition of the application: None

The Land Use Control Board reviewed the application and the staff report. A motion was made and seconded to recommend approval of the application.

The motion passed by a unanimous vote of 8-0 on the consent agenda.

Respectfully,

Chloe Christion

Planner I

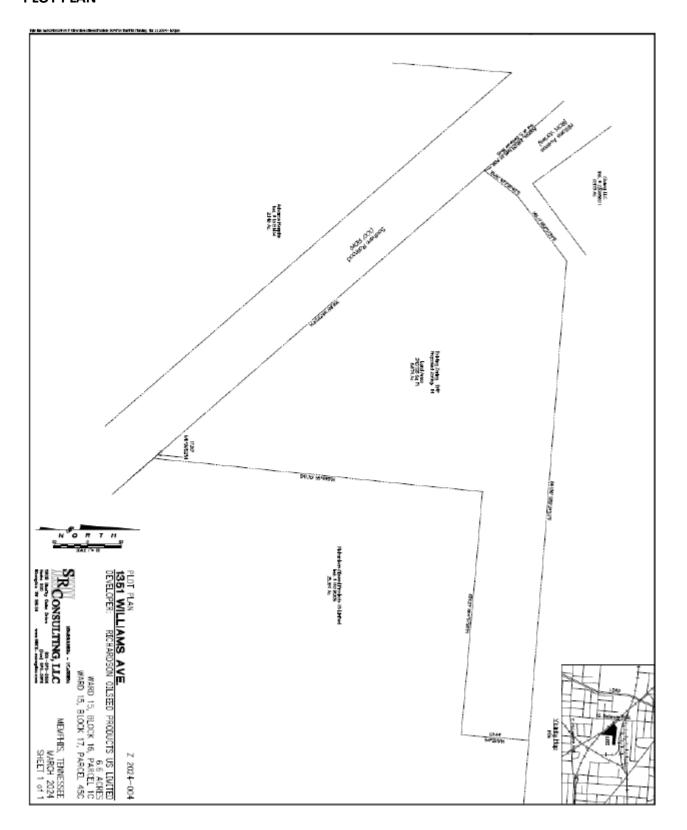
Land Use and Development Services
Division of Planning and Development

Chlor Christian

Cc: Committee Members

File

PLOT PLAN



ZONING ORDINANCE AMENDING ORDINANCE NO. 5367 OF CODE OF ORDINANCE, CITY OF MEMPHIS, TENNESSEE, ADOPTED ON AUGUST 10, 2010, AS AMENDED, KNOWN AS THE MEMPHIS AND SHELBY COUNTY UNIFIED DEVELOPMENT CODE, TO AUTHORIZE A ZONING USE DISTRICT RECLASSIFICATION FOR LAND LOCATED AT 1351 WILLIAMS AVENUE BY TAKING THE LAND OUT OF THE EMPLOYMENT (EMP) USE DISTRICT AND INCLUDING IT IN THE HEAVY INDUSTRIAL (IH) USE DISTRICT, KNOWN AS CASE NUMBER Z 2024-004.

WHEREAS, a proposed amendment to the Memphis and Shelby County Unified Development Code, being Ordinance No. 5367 of the Code of Ordinances, City of Memphis, Tennessee, as amended, has been submitted to the Memphis and Shelby County Land Use Control Board for its recommendation, designated as Case Number: Z 2024-004; and

WHEREAS, the Memphis and Shelby County Land Use Control Board has filed its recommendation and the Division of Planning and Development has filed its report and recommendation with the Council of the City of Memphis; and

WHEREAS, the Council of the City of Memphis has reviewed the aforementioned amendment pursuant to Tennessee Code Annotated Section 13-4-202(B)(2)(B)(iii) and has determined that said amendment is consistent with the Memphis 3.0 General Plan; and

WHEREAS, the provisions of the Code of Ordinances, City of Memphis, Tennessee, as amended, relating to the proposed amendment, have been complied with.

NOW THEREFORE, BE IT ORDAINED, BY THE COUNCIL OF THE CITY OF MEMPHIS:

SECTION 1:

THAT, the Memphis and Shelby County Unified Development Code, Ordinance No. 5367 of the Code of Ordinances, City of Memphis, as amended, be and the same hereby is amended with respect to Use Districts, as follows:

BY TAKING THE FOLLOWING PROPERTY OUT OF THE EMPLOYMENT (EMP) USE DISTRICT AND INCLUDING IT IN THE HEAVY INDSUTRIAL (IH) USE DISTRICT.

The following property located in the City of Memphis, Tennessee being more particularly described as follows:

Beginning at a point on the south line of Williams Avenue, approximately 248.09 feet southeast of the east line of S. Bellevue Boulevard; thence N37°35'42"E a distance of 75.46 feet to a point; thence N52°51'34"E a distance of 145.11 feet to a point; thence S85°29'52"E a distance of 861.36 feet to a point; thence S4°25'5"W a distance of 121.44 feet to a point; thence N84°57'55"W a distance of 437.27 feet to a point; thence S5°49'5"W a distance of 591.70 feet to a point; thence N41°36'52"W a

distance of 17.80 feet to a point; thence N41°3′24″W a distance of 766.86 feet to the point of beginning and containing 290,725 square feet or 6.674 acres of land more or less.

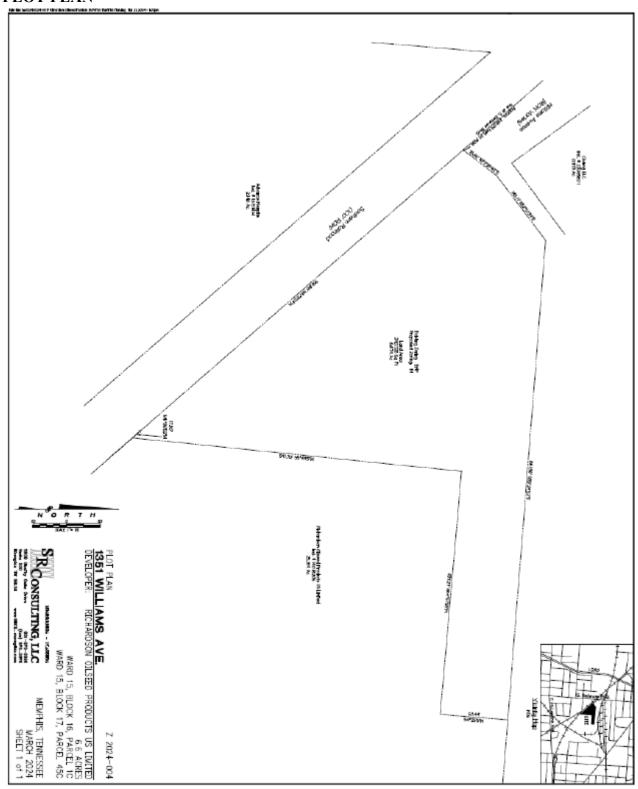
SECTION 2:

THAT, the Zoning Administrator of the Division of Planning and Development be, and is hereby directed to make the necessary changes in the Official Use District Maps to conform to the changes herein made; that all official maps and records of the Memphis and Shelby County Land Use Control Board and the City of Memphis be, and they hereby are, amended and changed so as to show the aforementioned amendment of the said Zoning Ordinance.

SECTION 3:

THAT, this ordinance take effect from and after the date it shall have been passed by the Council, signed by the Chairman of the Council, certified and delivered to the Office of the Mayor in writing by the comptroller, and become effective as otherwise provided by law.

PLOT PLAN



ATTEST:

Division of Planning and Development

– Land Use and Development Services CC:

- Office of Construction Enforcement

Shelby County Assessor

AGENDA ITEM: 8 L.U.C.B. MEETING: May 9, 2024

CASE NUMBER: Z 2024-004

LOCATION: 1351 Williams

COUNCIL DISTRICT: District 6 and Super District 9 – Positions 1, 2, and 3

OWNER/APPLICANT: Richardson Oilseed Products US Limited

REPRESENTATIVE: Cindy Reaves, SRC Consulting

REQUEST: Rezoning of +/- 6.2 acres from Employment (EMP) to Heavy Industrial (IH)

CONCLUSIONS

- 1. The rezoning of the +/- 6.2-acre subject property to Heavy Industrial (IH) is consistent with the existing IH zoning that exists on the majority of the Richardson Oilseed Products +/- 30.8-acre campus.
- 2. The subject property is used as an accessory parking lot for Richardson Oilseed Products manufacturing mill in the northeastern adjacent property and has two street frontages on Williams Avenue and Mansfield Drive.
- 3. This rezoning will allow for the entirety of the Richardson Oilseed campus to have a consistent zoning of IH.
- 4. The proposed rezoning is compatible with the surrounding industrial land uses.

CONSISTENCY WITH MEMPHIS 3.0

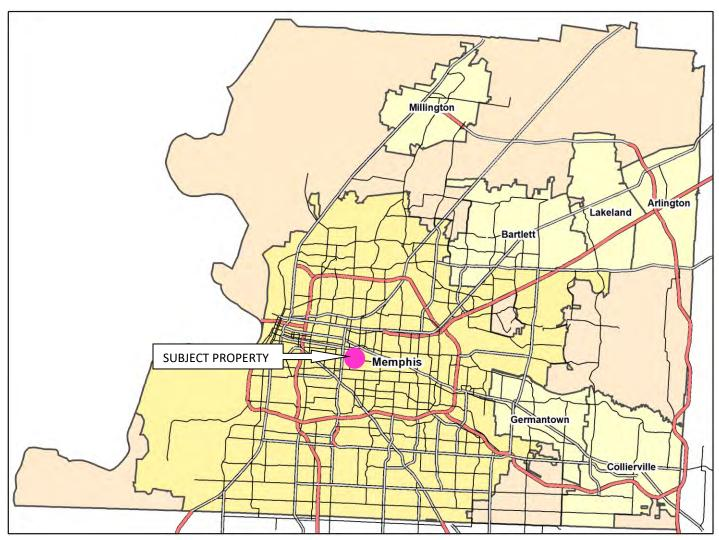
This proposal CONSISTENT with the Memphis 3.0 General Plan per the land use decision criteria. See further analysis on page 14-16 of this report.

RECOMMENDATION:

Approval

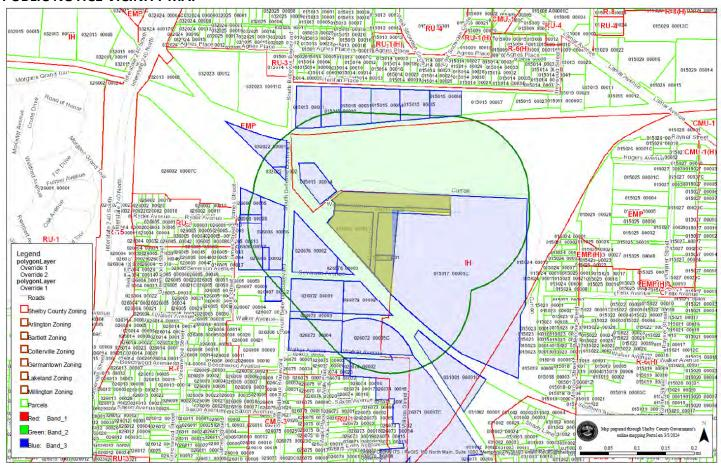
Staff Writer: Chloe Christion E-mail: chloe.christion@memphistn.gov

LOCATION MAP



Subject property located within the pink circle

PUBLIC NOTICE VICINITY MAP



Subject property highlighted in yellow

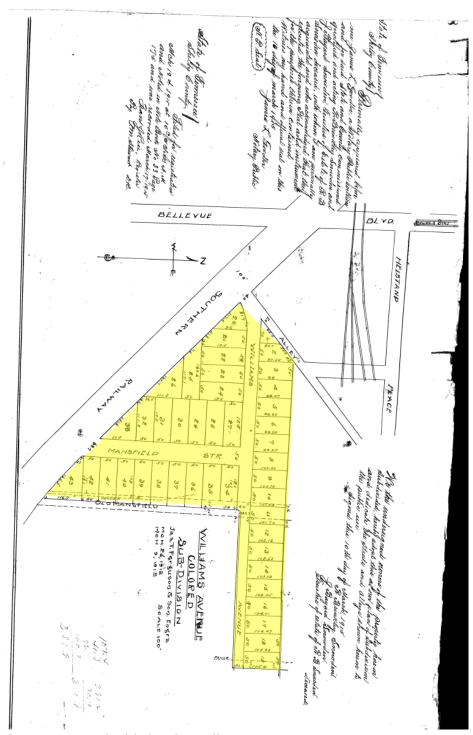
PUBLIC NOTICE DETAILS

In accordance with Sub-Section 9.3.4A of the Unified Development Code, a notice of public hearing is required to be mailed and signage posted. A total of 33 notices were mailed on April 10, 2024, see pages 17-18 of this report for a copy of said notice. Additionally, one sign was posted at the subject property, see page 19 of this report for a copy of the sign affidavit.

NEIGHBORHOOD MEETING

The meeting was held at 5:30 PM on Wednesday, April 17, 2024, at 1351 Williams Avenue.

WILLIAMS AVENUE SUBDIVISION (1919) (PLAT BOOK 7 PAGE 38)



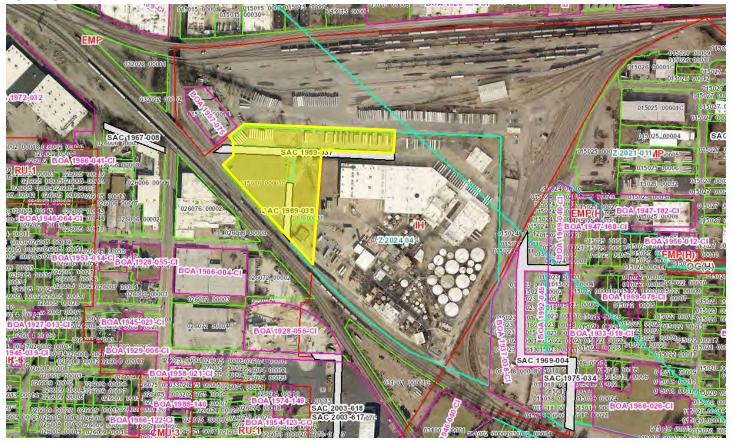
Subject property highlighted in yellow, Lots 1-43

AERIAL



Subject property outlined in yellow, imagery from 2023


ZONING MAP



Subject property highlighted in yellow

LAND USE MAP





Subject property outlined in blue and indicated by a pink star

SITE PHOTOS

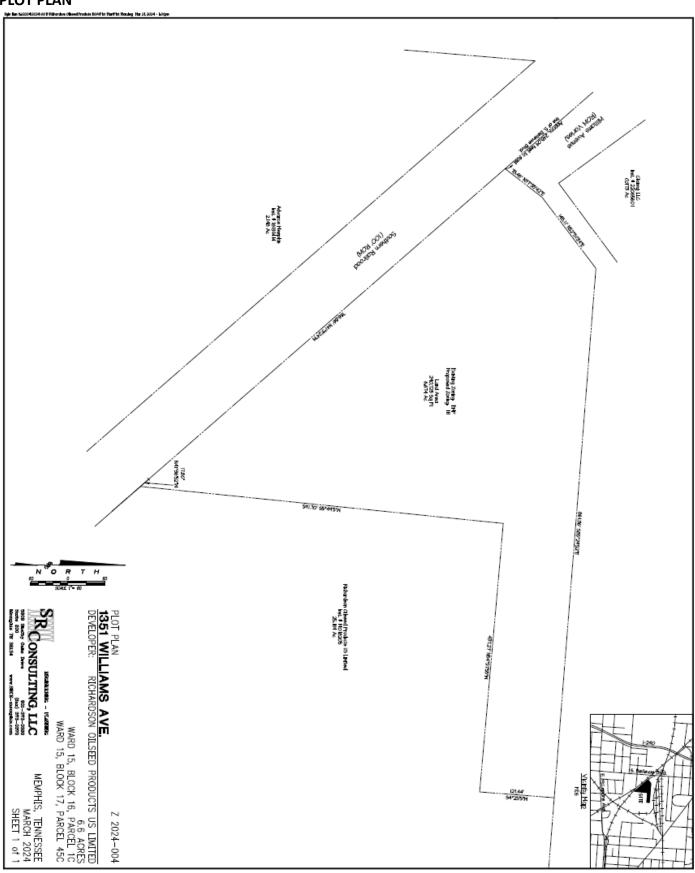


View of subject property from Williams Avenue looking southeast.



View of subject property from Williams Avenue looking east.

PLOT PLAN



LEGAL DESCRIPTION

Beginning at a point on the south line of Williams Avenue, approximately 248.09 feet southeast of the east line of S. Bellevue Boulevard; thence N37°35′42″E a distance of 75.46 feet to a point; thence N52°51′34″E a distance of 145.11 feet to a point; thence S85°29′52″E a distance of 861.36 feet to a point; thence S4°25′5″W a distance of 121.44 feet to a point; thence N84°57′55″W a distance of 437.27 feet to a point; thence S5°49′5″W a distance of 591.70 feet to a point; thence N41°36′52″W a distance of 17.80 feet to a point; thence N41°3′24″W a distance of 766.86 feet to the point of beginning and containing 290,725 square feet or 6.674 acres of land more or less.

CASE REVIEW

Request

The request is a Rezoning of +/-6.2 acres from Employment (EMP) to Heavy Industrial (IH).

The application and letter of intent have been added to this report.

Review Criteria

Staff agrees the review criteria as set out in Sub-Section 9.5.7B of the Unified Development Code are met.

9.5.7B Review Criteria

In making recommendations, the Land Use Control Board shall consider the following matters:

9.5.7B(1)	Consistency with any plans to be considered (see Chapter 1.9);
9.5.7B(2)	Compatibility with the present zoning (including any residential corridor overlay district) and
	conforming uses of nearby property and with the character of the neighborhood;
9.5.7B(3)	Suitability of the subject property for uses permitted by the current versus the proposed district;

9.5.7B(4) Whether the proposed change tends to improve the balance of uses, or meets a specific demand in the City or County; and

9.5.7B(5) The availability of adequate police services, fire services, school, road, park, wastewater treatment, water supply and stormwater drainage facilities for the proposed zoning.

Site Details

Address:

1351 Williams Avenue

Parcel ID:

015016 00001C, 015017 00045C, 015017 00031, and 015017 00001C

Area:

+/- 6.2 acres

Description:

The subject property is +/- 6.2 acres and is located at the corner of Williams Avenue and Mansfield Drive. The property is currently zoned Employment (EMP). The lots are designated as parking and industrial on the land use map and are used as accessory parking for Richardson Oilseed Products to the east of the parking lot. The site has one public street frontage on Williams Avenue and private drive access through Mansfield Drive.

Analysis

The rezoning of the +/- 6.2-acre subject property to Heavy Industrial (IH) is consistent with the existing IH zoning that exists on the majority of the Richardson Oilseed Products +/- 30.8-acre campus.

The subject property is used as an accessory parking lot for Richardson Oilseed Products manufacturing mill in the northeastern adjacent property and has two street frontages on Williams Avenue and Mansfield Drive.

This rezoning will allow for the entirety of the Richardson Oilseed campus to have a consistent zoning of IH.

Staff Report Z 2024-004 May 9, 2024 Page 12

The proposed rezoning is compatible with the surrounding industrial land uses.

RECOMMENDATION

Staff recommends approval.

 Staff Report
 May 9, 2024

 Z 2024-004
 Page 13

DEPARTMENTAL COMMENTS

The following comments were provided by agencies to which this application was referred:

City Engineer:

1. Standard Public Improvement Contract or Right-Of-Way Permit as required in Section 5.5.5 of the Unified Development Code.

Sewers:

- 2. The availability of City sanitary sewer will not be determined until the developer has submitted proposed sewer discharge rates to the City's Sewer Design Dept then, a determination can be made as to available sewer capacity.
- 3. A sanitary sewer service connection plan is required to be submitted (via 901 portal) to the City Land Development Office for review and approval.
- 4. All required design plans and potential traffic control plan must be prepared in accordance with the City's Standard Requirements and must be stamped by a Professional Engineer registered in the State of Tennessee.

5. A Sewer Development fee may be required per the City of Memphis Sewer Use Ordinance.

City Fire Division: No comments received.

City Real Estate: No comments received.

County Health Department: No comments received.

Shelby County Schools: No comments received.

Construction Code Enforcement: No comments received.

Memphis Light, Gas and Water: No comments received.

Office of Sustainability and Resilience: No comments received.

Office of Comprehensive Planning:

Comprehensive Planning Review of Memphis 3.0 Consistency

This summary is being produced in response to the following application to support the Land Use and Development Services department in their recommendation: <u>Z 24-004</u>: Core City

Site Address/Location: 1351 Williams St & 0 Williams St.

Overlay District/Historic District/Flood Zone: Not in the Overlay District, or Historic District, or Flood Zone

Future Land Use Designation: Industrial (I) and Industrial Flex (IF)

Street Type: NA

The applicant is seeking approval to rezone +/-6.2 acres from the Employment (EMP/light industrial) District to the Heavy Industrial (IH) District.

The following information about the land use designation can be found on pages 76 - 122:

Future Land Use Planning Map



Yellow polygon indicates the application site on the Future Land Use Map.

2. Land Use Description/Intent

Industrial (I): Higher intensity industrial areas. Graphic portrayal of I is to the right.



"I" Form & Location Characteristics

Industrial, 1-10 stories.

"I" Zoning Notes

Generally compatible with the following zone districts: IH in accordance with Form and characteristics listed

below. Consult zoning map and applicable overlays for current and effective regulations. May consider rezonings, as appropriate, at the time of a small area plan to limit the use of this district specifically to noxious and/or incompatible high-intensity industrial uses.

Industrial Flex (IF): Lower intensity industrial areas with a mix of uses and building scales that are generally compatible with nearby neighborhoods. Graphic portrayal of IF is to the right.

"IF" Form & Location Characteristics

Industrial with some commercial and service uses 1-6 stories.



"IF" Zoning Notes

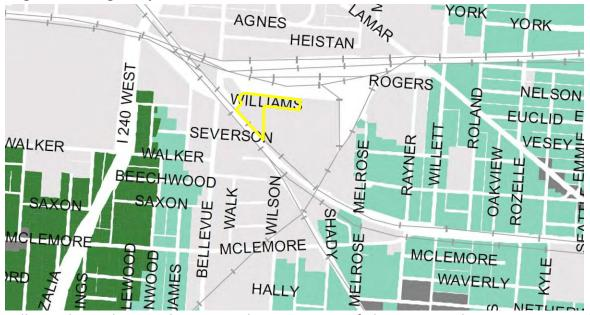
Generally compatible with the following zone districts: EMP, IH in accordance with Form and characteristics listed above.

Existing, Adjacent Land Use and Zoning

Existing Land Use and Zoning: Industrial and Parking, EMP Adjacent Land Use and Zoning: Industrial, EMP and IH

Overall Compatibility: This request to rezone +/-6.2 acres from the Employment (EMP/light industrial) District to the Heavy Industrial (IH) District is compatible with the land uses description/intent, form & location characteristics, zoning notes, and existing, adjacent land use and zoning as to make the campus of Richardson Oilseed a consistent zoning.

3. Degree of Change Map



Yellow polygon denotes the proposed site in Degree of Change area. There is no Degree of Change.

4. Degree of Change Description

NA

5. Objectives/Actions Consistent with Goal 1, Complete, Cohesive, Communities

NA

6. Pertinent Sections of Memphis 3.0 that Address Land Use Recommendations

Staff Report Z 2024-004 May 9, 2024 Page 16

NA

Consistency Analysis Summary

The applicant is seeking approval to rezone +/-6.2 acres from the Employment (EMP/light industrial) District to the Heavy Industrial (IH) District

This request to rezone +/-6.2 acres from the Employment (EMP/light industrial) District to the Heavy Industrial (IH) District is compatible with the land uses description/intent, form & location characteristics, zoning notes, and existing, adjacent land use and zoning as to make the campus of Richardson Oilseed a consistent zoning.

Based on the information provided, the proposal is **CONSISTENT** with the Memphis 3.0 Comprehensive Plan.

Summary Compiled by: Faria Urmy, Comprehensive Planning.

MAILED PUBLIC NOTICE

33 Notices Mailed on 3/12/2024



City Hall – 125 N. Main Street, Suite 468 – Memphis, Tennessee 38103

NOTICE OF PUBLIC HEARING

You have received this notice because you own or reside on a property that is near the site of a land use application filed with the Division of Planning and Development. The MEMPHIS & SHELBY COUNTY LAND USE CONTROL BOARD will hold a Public Hearing on the following application, pursuant to Sub-Section 9.3.4A of the Memphis & Shelby County Unified Development Code:

CASE NUMBER: Z 2024-004 LOCATION: 1351 Williams

(SEE PROPOSED ZONING MAP ON REVERSE SIDE)

APPLICANT: Richardson Oilseed Products U.S. Limited

REQUEST: Rezoning of +/- 6.2 acres from the Employment (EMP) District to the Heavy Industrial (IH) District

THE LAND USE CONTROL BOARD PUBLIC MEETING WILL BE HELD:

DATE: Thursday, April 11, 2024

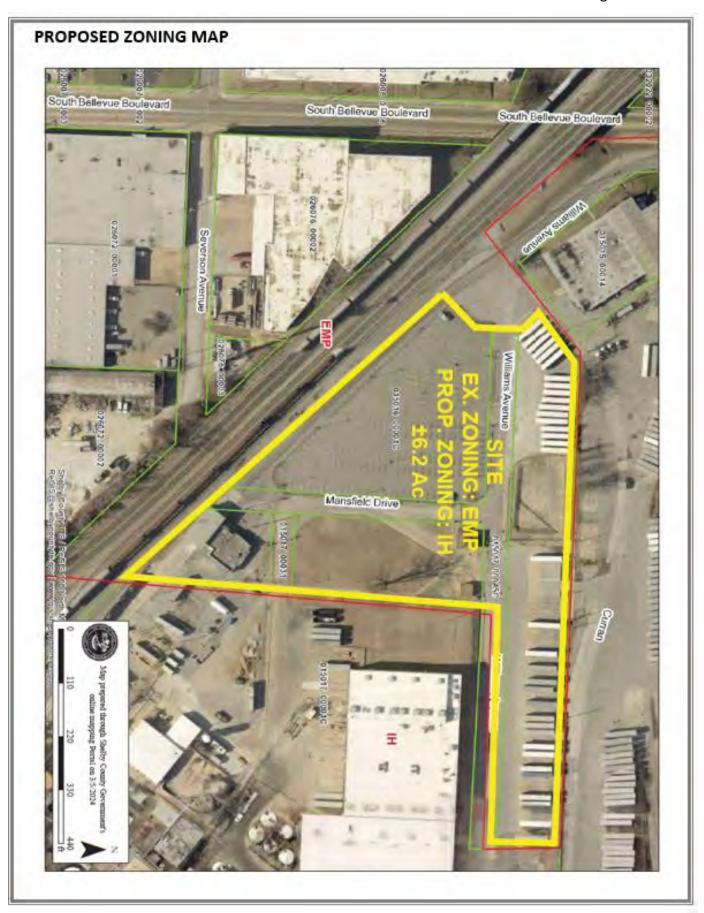
TIME: 9:00 AM

LOCATION: Council Chambers on the First Floor of City Hall, 125 N. Main Street

During the public hearing, the Board may recommend the approval or rejection of this item or hold the item for a public hearing at a subsequent Board meeting. For this case, the Board will make a *recommendation* to the legislative body; the legislative body will take final action at a later date.

Please note the Board may place this item on the <u>Consent Agenda</u>, which is considered at the beginning of the Board meeting. No individual public hearing will be held, nor will the Board debate items on the Consent Agenda unless a member of the audience, staff or Board requests that the item be removed from the Consent Agenda.

You are not required to attend this hearing, although you are welcome to do so if you wish to speak for or against this application. You may also contact Chloe Christion at chloe.christion@memphistn.gov or (901) 636-7494 to learn more about the proposal and/or to submit a letter of support or opposition no later than Wednesday, April 3, 2024, at 8 AM. Note, comments sent to anyone other than the staff planner will not be recognized or included in the staff report.



SIGN AFFIDAVIT

AFFIDAVIT

Shelby County State of Tennessee

I, <u>Kristin Reaves</u>, being duly sworn, depose and say that at <u>5:27</u> pm on the 17th day of April, 2024 I posted one Public Notice Sign pertaining to Case No. Z 2024-004 at the end of Williams Cove providing notice of a Public Hearing before the <u>May 9, 2024</u> Land Use Control Board for consideration of a proposed Land Use Action (Rezoning), a photograph of said sign(s) being attached hereon and a copy of the sign purchase receipt or rental contract attached hereto.

Owner, Applicant or Representative Date

STATE
OF

SUbscribed and sworn to before me this NOTAR day of

Notary Public
My commission expires:

04/22/2024

Date

Date

APPLICATION



Record Summary for Rezoning

Record Detail Information

Record Type: Rezoning Record Status: Processing

Opened Date: March 8, 2024

Record Number: Z 2024-004 Expiration Date:

Record Name: 1351 Williams

Description of Work: Rezoning from EMP to IH

Parent Record Number:

Address:

1351 WILLIAMS AVE, MEMPHIS 38104

Owner Information

Primary Owner Name

Y RICHARDSON OILSEED PRODUCTS US LIMITED

Owner Address

2800 ONE LOMBARD PL, WINNIPEG, MB

Parcel Information

015017 00001C

Data Fields

PREAPPLICATION MEETING

Name of DPD Planner Jeffrey Penzes

Date of Meeting

Pre-application Meeting Type

GENERAL INFORMATION

Have you held a neighborhood meeting? No

Page 1 of 2 Z 2024-004

	INFORM	

Is this application in response to a citation from Construction Code Enforcement or Zoning Letter?	No
If yes, please provide additional information GIS INFORMATION	-
Central Business Improvement District	No
Case Layer	-
Class	-
Downtown Fire District	No
Historic District	-
Land Use	-
Municipality	-
Overlay/Special Purpose District	-
Zoning	-
State Route	-
Lot	-
Subdivision	-
Planned Development District	-
Wellhead Protection Overlay District	No

_		
-66	Informatio	n

Invoice #	Fee Item	Quantity	Fee8	Status	Balance	Date Assessed
1544402	Non-Residential Rezoning - 5 acres or less	1	1,000.00	INVOICED	0.00	03/08/2024
1544402	Non-Residential Rezoning - each additional acre or fraction above 5	2	200.00	INVOICED	0.00	03/08/2024
1544402	Credit Card Use Fee (.026 x fee)	1	31.20	INVOICED	0.00	03/08/2024

Total Fee Invoiced: \$1,231.20 Total Balance: \$0.00

Payment Information

Payment Amount Method of Payment \$1,231.20 Credit Card

Page 2 of 2 Z 2024-004

OWNER AFFIDAVIT



City Hall - 125 N. Main Street, Suite 468 - Memphis, Tennessee 38103 - (901) 636-6619

Property Owner's Affidavit

Memphis and Shelby County Unified Development Code Section 12.3.1

OWNER: Includes the holder of legal title as well as holders of any equitable interest, such as trust beneficiaries, contract purchasers, option holders, lessees under leases having an unexpired term of at least ten years, and the like. Whenever a statement of ownership is required by the Memphis and Shelby County Unified Development Code, full disclosure of all legal and equitable interest in the property is required. Memphis and Shelby County Unified Development Code Section 12.3.1. Darwin Sobkow state that I have read the definition of "Owner" as outlined in the Memphis and Shelby County Unified Development Code Section 12.3.1 and hereby state that (select applicable box): am the Chief Operating Officer of the owner of record as shown on the current tax rolls of the county Assessor of Property; the mortgage holder of record as shown in the mortgage records of the county Register of Deeds; purchaser under a land contract; a mortgagee or vendee in possession; or I have a freehold or lesser estate in the premises I have charge, care or control of the premises as trustee, agent, executor, administrator, assignee, receiver, guardian or lessee (and have included documentation with this affidavit) of the property located at 1351 Williams Ave, Memphis TN 38104 and further identified by Assessor's Parcel Number 015017 00001C for which an application is being made to the Division of Planning and Development.

Subscribed and sworn to (or affirmed) before me this 23 day of January in the year of 2024

R. Cory Shangreaux

Notary Public in and for the Province of Manitoba

My commission does not expire

LETTER OF INTENT

SRCONSULTING, LLC

5909 Shelby Oaks Drive Tel: 901-373-0380
Suite 200 Fax: 901 373-0370
Memphis TN 38134 www.SRCE-memphis.com

Date: March 5, 2024

To: Division of Planning & Development

From: Cindy Reaves

Re: Williams Ave. Rezoning

LETTER OF INTENT

We are submitting a Rezoning application for property at 1351 Williams Avenue for Richardson Oilseed Products. We are requesting a rezoning from EMP to IH due to the split zoning on the property owned by Richadson Oilseed Products. They currently own over 25 acres and the IH zoning over the entire property will make the campus of Richardson Oilseed a consistent zoning for their uses.

We appreciate your support with this request. Please contact me if you have any questions.

LETTERS RECEIVED

No letters received at the time of completion of this report.



Record Summary for Rezoning

Record Detail Information

Record Type: Rezoning Record Status: Processing

Opened Date: March 8, 2024

Record Number: Z 2024-004 Expiration Date:

Record Name: 1351 Williams

Description of Work: Rezoning from EMP to IH

Parent Record Number:

Address:

1351 WILLIAMS AVE, MEMPHIS 38104

Owner Information

Primary Owner Name

Y RICHARDSON OILSEED PRODUCTS US LIMITED

Owner Address Owner Phone

2800 ONE LOMBARD PL, WINNIPEG, MB

Parcel Information

015017 00001C

Data Fields

PREAPPLICATION MEETING

Name of DPD Planner Jeffrey Penzes

Date of Meeting

Pre-application Meeting Type -

GENERAL INFORMATION

Have you held a neighborhood meeting? No

Page 1 of 2 Z 2024-004

GENERAL INFORMATION

Is this application in response to a citation from Construction Code Enforcement or Zoning Letter?	No
If yes, please provide additional information GIS INFORMATION	-
Central Business Improvement District	No
Case Layer	-
Class	-
Downtown Fire District	No
Historic District	-
Land Use	-
Municipality	-
Overlay/Special Purpose District	-
Zoning	-
State Route	-
Lot	-
Subdivision	-
Planned Development District	-
Wellhead Protection Overlay District	No

Fee Information

Invoice #	Fee Item	Quantity	Fees	Status	Balance	Date Assessed
1544402	Non-Residential Rezoning - 5 acres or less	1	1,000.00	INVOICED	0.00	03/08/2024
1544402	Non-Residential Rezoning - each additional acre or fraction above 5	2	200.00	INVOICED	0.00	03/08/2024
1544402	Credit Card Use Fee (.026 x fee)	1	31.20	INVOICED	0.00	03/08/2024

Total Fee Invoiced: \$1,231.20 Total Balance: \$0.00

Payment Information

Payment Amount Method of Payment \$1,231.20 Credit Card

Page 2 of 2 Z 2024-004

City Hall - 125 N. Main Street, Suite 468 - Memphis, Tennessee 38103 - (901) 636-6619

Property Owner's Affidavit

Memphis and Shelby County Unified Development Code Section 12.3.1

OWNER: Includes the holder of legal title as well as holders of any equitable interest, such as trust beneficiaries, contract purchasers, option holders, lessees under leases having an unexpired term of at least ten years, and the like. Whenever a statement of ownership is required by the Memphis and Shelby County Unified Development Code, full disclosure of all legal and equitable interest in the property is required. Memphis and Shelby County Unified Development Code Section 12.3.1. Darwin Sobkow , state that I have read the definition of "Owner" as outlined in the Memphis and Shelby County Unified Development Code Section 12.3.1 and hereby state that (select applicable box): Chief Operating Officer of the owner of record as shown on the current tax rolls of the county Assessor of Property; the mortgage holder of record as shown in the mortgage records of the county Register of Deeds; purchaser under a land contract; a mortgagee or vendee in possession; or I have a freehold or lesser estate in the premises I have charge, care or control of the premises as trustee, agent, executor, administrator, assignee, receiver, guardian or lessee (and have included documentation with this affidavit) 1351 Williams Ave, Memphis TN 38104 and further identified by Assessor's of the property located at Parcel Number 015017 00001C , for which an application is being made to the Division of Planning and Development.

Subscribed and sworn to (or affirmed) before me this 23 day of January in the year of 2024.

R. Cory Shangreaux

Notary Public in and for the Province of Manitoba

My commission does not expire

ENGINEERING • PLANNING

SR CONSULTING, LLC

5909 Shelby Oaks Drive Suite 200 Memphis TN 38134 Tel: 901-373-0380 Fax: 901-373-0370 www.SRCE-memphis.com

Date: March 5, 2024

To: Division of Planning & Development

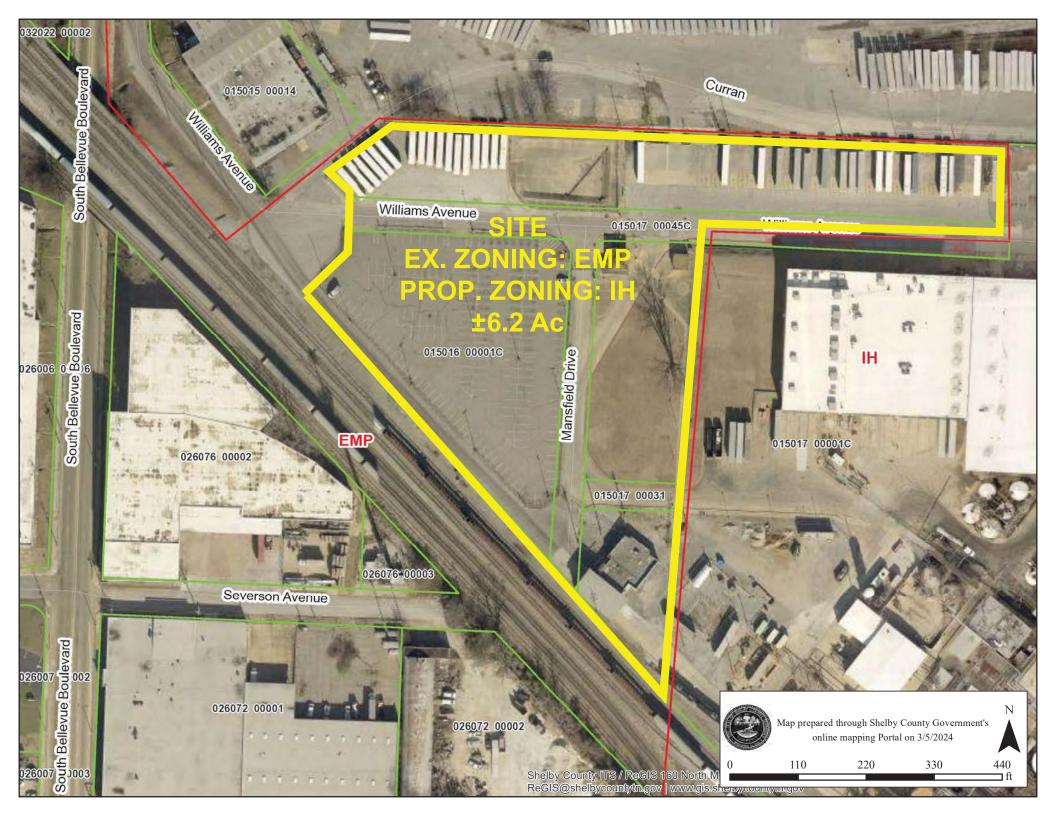
From: Cindy Reaves

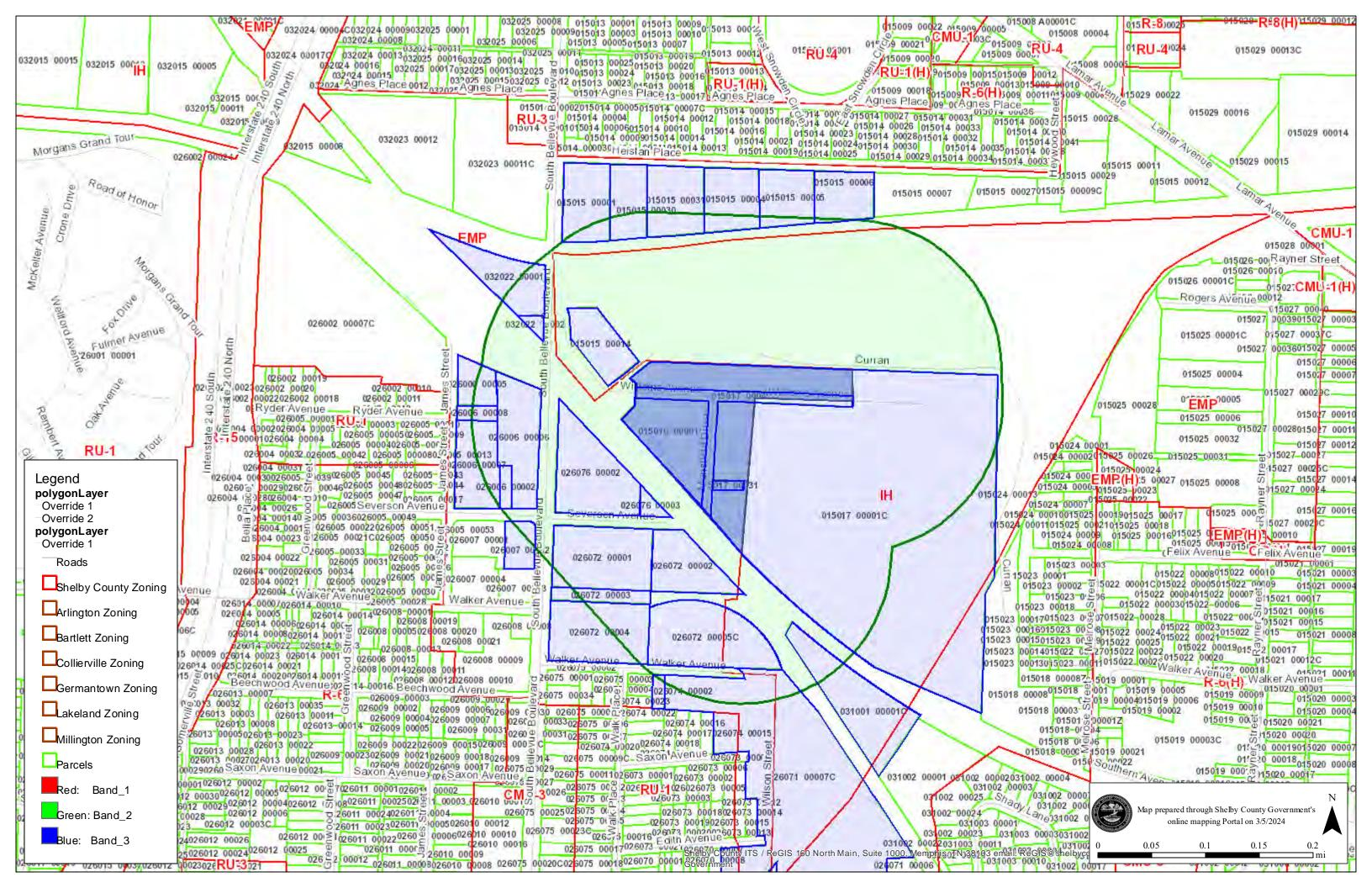
Re: Williams Ave. Rezoning

LETTER OF INTENT

We are submitting a Rezoning application for property at 1351 Williams Avenue for Richardson Oilseed Products. We are requesting a rezoning from EMP to IH due to the split zoning on the property owned by Richardson Oilseed Products. They currently own over 25 acres and the IH zoning over the entire property will make the campus of Richardson Oilseed a consistent zoning for their uses.

We appreciate your support with this request. Please contact me if you have any questions.





```
026071 00007C - ROBERTS FAMILY COMPANIES INC
026072 00001 - SHELBY COUNTY TENNESSEE
026072 00002 - SOUTHERN MAINTENANCE LLC
026072 00003 - BNSF RAILWAY COMPANY
026072 00004 - SOUTH MEMPHIS ALLIANCE INC
026072 00005C - BUZZI READY MIX LLC
026074 00002 - PLEASANT CHAPEL MB (TR)
026076 00002 - ADVANCE MEMPHIS
026076 00003 - PINNACLE TOWER ACQUISITION LLC
032022 00001 - UNION RAILWAY COMPANY
032022 00002 - CITY OF MEMPHIS
015015 00001 - HECHINGER RICHARD A
015015 00004 - SHERRILL EARL
015015 00005 - NEW WAY AQUAPONIC FARMS LLC
015015 00006 - NEW WAY AQUAPONIC FARMS LLC
015015 00014 - CHARNG LLC
015015 00030 - HECHINGER RICHARD A
015015 00031 - TERRY CLYDE
015016 00001C - RICHARDSON OILSEED PRODUCTS US LIMITED
015017 00001C - RICHARDSON OILSEED PRODUCTS US LIMITED
015017 00031 - RICHARDSON OILSEED PRODUCTS US LIMITED
015017 00045C - RICHARDSON OILSEED PRODUCTS US LIMITED
031001 00001C - WASTE CONNECTIONS OF TENNESSEE INC
```

026006 00002 - KNIGHT JACK G AND GENE E WILSON

026006 00005 - SHIBEROU ERMYIAS

026006 00006 - KNIGHT JACK G AND GENE E WILSON

026006 00007 - KNIGHT JACK AND GENE WILSON

026006 00008 - KNIGHT JACK AND GENE WILSON

026007 00002 - MEMPHIS BLACK ARTS ALLIANCE INC

UNION RAILWAY COMPANY	RICHARDSON OILSEED PRODUCTS US LIMITED	SHELBY COUNTY TENNESSEE
1400 DOUGLAS ST #	2800 ONE LOMBARD PL #	584 ADAMS AVE #
OMAHA NE 68179	WINNIPEG MB	MEMPHIS TN 38103
CITY OF MEMPHIS	RICHARDSON OILSEED PRODUCTS US LIMITED	SOUTHERN MAINTENANCE LLC
GENERAL DELIVERY #	2800 ONE LOMBARD PL #	1267 SEVERSON AVE #
MEMPHIS TN 38101	WINNIPEG MB	MEMPHIS TN 38106
HECHINGER RICHARD A	RICHARDSON OILSEED PRODUCTS US LIMITED	BNSF RAILWAY COMPANY
830 S BELLEVUE BLVD #	2800 ONE LOMBARD PL #	P O BOX 961089 #
MEMPHIS TN 38104	WINNIPEG MB	FORT WORTH TX 76161
SHERRILL EARL	KNIGHT JACK G AND GENE E WILSON	SOUTH MEMPHIS ALLIANCE INC
1301 HEISTAN PL #	PO BOX 40406 #	1048 S BELLEVUE BLVD #
MEMPHIS TN 38104	MEMPHIS TN 38174	MEMPHIS TN 38103
NEW WAY AQUAPONIC FARMS LLC	SHIBEROU ERMYIAS	BUZZI READY MIX LLC
461 TENNESSEE ST #	1788 MADISON AVE #	1029 JOHN A DENIE DR #
MEMPHIS TN 38103	MEMPHIS TN 38104	MEMPHIS TN 38134
NEW WAY AQUAPONIC FARMS LLC	KNIGHT JACK G AND GENE E WILSON	PLEASANT CHAPEL MB (TR)
461 TENNESSEE ST #	PO BOX 40406 #	4813 BENJESTOWN RD #
MEMPHIS TN 38103	MEMPHIS TN 38174	MEMPHIS TN 38127
CHARNG LLC	KNIGHT JACK AND GENE WILSON	ADVANCE MEMPHIS
1979 FELIX AVE #	P O BOX 40406 #	PO BOX 2201 #
MEMPHIS TN 38104	MEMPHIS TN 38174	MEMPHIS TN 38101
HECHINGER RICHARD A	KNIGHT JACK AND GENE WILSON	PINNACLE TOWER ACQUISITION LLC
830 S BELLEVUE BLVD #	PO BOX 40406 #	4017 WASHINGTON RD #
MEMPHIS TN 38104	MEMPHIS TN 38174	MCMURRAY PA 15317
TERRY CLYDE	MEMPHIS BLACK ARTS ALLIANCE INC	WASTE CONNECTIONS OF TENNESSEE INC
8443 FREIDEN TRL #	PO BOX 40854 #	3 WATERWAY SQUARE WAY #
MEMPHIS TN 38125	MEMPHIS TN 38174	THE WOODLANDS TX 77380
RICHARDSON OILSEED PRODUCTS US LIMITED 2800 ONE LOMBARD PL #	ROBERTS FAMILY COMPANIES INC 670 S COOPER ST #	

MEMPHIS TN 38104

WINNIPEG MB

SR Consulting Engineering 5909 Shelby Oaks Drive, Suite 200 Memphis TN 38134 SR Consulting Engineering 5909 Shelby Oaks Drive, Suite 200 Memphis TN 38134 SR Consulting Engineering 5909 Shelby Oaks Drive, Suite 200 Memphis TN 38134

David Nuessler 1351 Williams Ave. Memphis, TN 38104 David Nuessler 1351 Williams Ave. Memphis, TN 38104 David Nuessler 1351 Williams Ave. Memphis, TN 38104

Richardson Oilseed Products (US) Limited 2800 One Lombard Place Winnipeg/MB R3B0X8

Richardson Oilseed Products (US) Limited 2800 One Lombard Place Winnipeg/MB R3B0X8 Richardson Oilseed Products (US) Limited 2800 One Lombard Place Winnipeg/MB R3B0X8

Shoemaker Haaland/ John Ostola 329 10th Ave. SE Suite 215 Cedar Rapids, IA 52401 Shoemaker Haaland/ John Ostola 329 10th Ave. SE Suite 215 Cedar Rapids, IA 52401 Shoemaker Haaland/ John Ostola 329 10th Ave. SE Suite 215 Cedar Rapids, IA 52401



Shelby County Tennessee Shelandra Y. Ford

Shelby County Register

As evidenced by the instrument number shown below, this document has been recorded as a permanent record in the archives of the Office of the Shelby County Register.

19018205

02/26/2019 - 08:17 AM

	02/20/2015	VO. II IMI	
23 PGS			
BRANDON	1839806-1901	8205	
VALUE			0.00
MORTGAGE '	TAX		0.00
TRANSFER '	TAX		0.00
RECORDING	FEE		115.00
DP FEE			2.00
REGISTER	S FEE		0.00
WALK THRU	FEE		0.00
TOTAL AMOU	UNT		117.00

SHELANDRA Y FORD

REGISTER OF DEEDS SHELBY COUNTY TENNESSEE

Quitclaim Deed

Instrument Prepared by: Andrew M. Hodgson, Esquire Husch Blackwell LLP 736 Georgia Avenue, Suite 300 Chattanooga, Tennessee 37402

Grantor: Conagra Foods Packaged Foods, LLC, a Delaware limited liability company, One ConAgra Drive, Omaha, Nebraska 68102-5003

Grantee: Richardson Oilseed Products (US)Limited, a Delaware corporation, 2800 One Lombard Place, Winnipeg, MB, Canada R3B 0X8, Attn: Property Tax Department

Send Tax Bills To: Richardson Oilseed Products (US)Limited, a Delaware corporation, 2800 One Lombard Place, Winnipeg, MB, Canada R3B 0X8, Attn: Property Tax Department

Property Address: 1351 Williams Avenue, Memphis, Tennessee 38104

Legal Description: See Exhibit A

Tax Parcel No.: 015-017-00001C, 015-016-00001C, 015-017-00031, 015-017-00045C

THIS INSTRUMENT PREPARED BY:

Andrew M. Hodgson, Esquire HUSCH BLACKWELL LLP 736 Georgia Avenue, Suite 300 Chattanooga, Tennessee 37402

New Owner's Address:	Send Tax Bills To:	Tax Parcel No.
2800 One Lombard Place Winnipeg, MB, Canada R3B 0X8	2800 One Lombard Place	015-017-00001C
	Winnipeg, MB, Canada R3B 0X8 ATTN: Property Tax Department	015-016-00001C
		015-017-00031
		015-017-00045C

QUITCLAIM DEED

IN CONSIDERATION of One Dollar (\$1.00) cash in hand paid and other valuable consideration, the receipt and sufficiency of which is hereby acknowledged, CONAGRA FOODS PACKAGED FOODS, LLC a Delaware limited liability company ("Grantor"), does hereby transfer, convey, remise, release and forever quitclaim unto RICHARDSON OILSEED PRODUCTS (US) LIMITED, a Delaware corporation ("Grantee"), all of the Grantor's right, title and interest in and to that certain real property located in Shelby County, Tennessee, more particularly described on Exhibit "A" attached hereto and made a part hereof.

[Remainder of page intentionally left blank]

IN WITNESS WHEREOF, Grantor has exe February, 2019.	cuted this Quitclaim Deed this day of
	GRANTOR:
	CONAGRA FOODS PACKAGED FOODS, LLC, a Delaware limited liability company,
	By: Mr Vrel
	Name: Rick Vosik
	Title: Authorized Representative
STATE OF Nebradca)	
COUNTY OF Douglas)	
Before me, Rick Vosik , of the state and county aforesaid, personally appeared Rick Vosik , with whom I am personally acquainted (or proved to me on the basis of satisfactory evidence), and who, upon oath, acknowledged himself to be the Authorized Representative of CONAGRA FOODS PACKAGED FOODS, LLC, the within named bargainor, a limited liability company, and that he as such officer, being authorized so to do, executed the foregoing instrument for the purpose therein contained by personally signing the name of said limited liability company.	
WITNESS my hand and seal at office in, 2019.	Omaha Nobraska, this
My commission expires:	Notary Public
February 15, 2021	GENERAL NOTARY - State of Nebraska PAM LUETKENHAUS My Comm. Exp. February 15, 2021

IN WITNESS WHEREOF, I hereby swear or affirm that the actual consideration for this transfer is \$-0-.

transfer is ψ -o	
	CDANITEE:
	<u>GRANTEE</u> :
	Richardson Oilseed Products (US) Limited, a Delaware corporation,
	By:
	Name: Jean - Marc Rugt
	Title: Secretary
	By: Malw. John
	Name: Dorwing Sobkow
	Title: Vice Previolent
CITY OF WINNIPEG)	
PROVINCE OF MANITOBA)	
personally appeared <u>Jew Marc Rest</u> and whom I am personally acquainted (or proved to m who, upon oath, acknowledged himself of Richardson Oilseed bargainor, a corporation, and that as such officer, foregoing instrument for the purpose therein contacorporation.	to be the Sevelow or Products (US) Limited, the within named being authorized so to do, each executed the
WITNESS my hand and seal at office i February, 2019.	n Winnipeg, Manitoba, this 11 day of
, oblidary, 2010.	Mariland
	Notant Public
My Commission Expires:	
does not expire	7/21 W 11/1/20

Quitclaim Deed Signature Page

do a not expire

EXHIBIT "A"

LEGAL DESCRIPTION

Real property located in Shelby County, Tennessee, more particularly described as follows:

PARCEL I

TRACT 1

BEGINNING AT A POINT IN THE SOUTH LINE OF WILLIAMS AVENUE (32 FEET WIDE) 534 FEET EASTWARDLY FROM THE EAST LINE OF MANSFIELD STREET SAID BEGINNING POINT BEING IN THE WEST LINE OF THAT PART OF THE FORMER SOUTHERN COTTON OIL COMPANY PROPERTY KNOWN AS LOT 10 OF THE A. B. CARR SUBDIVISION; AND RUNNING THENCE NORTHWARDLY ALONG SAID WEST LINE A DISTANCE OF 137.17 FEET TO A POINT IN THE SOUTH LINE OF THE TRACT CONVEYED TO THE UNION RAILWAY COMPANY BY DEED OF RECORD IN BOOK 1108, PAGE 152; THENCE EASTWARDLY ALONG SAID SOUTH LINE BY AN INTERIOR ANGLE OF 89 DEGREES 39 MINUTES A DISTANCE OF 568.45 FEET TO AN OLD RAILROAD IRON AT THE NORTHWEST CORNER OF THE TRACT CONVEYED TO THE UNION RAILWAY COMPANY BY DEED OF RECORD IN BOOK 364, PAGE 9; THENCE SOUTHWARDLY ALONG THE WEST LINE OF SAID UNION RAILWAY COMPANY TRACT BY AN INTERIOR ANGLE OF 90 DEGREES 15 MINUTES A DISTANCE OF 672.10 FEET TO AN INTERSECTION WITH THE NORTHWEST LINE OF THE 66 FT. WIDE STRIP OF LAND CONVEYED TO THE UNION RAILWAY COMPANY BY DEED OF RECORD IN BOOK 318, PAGE 463; THENCE SOUTHWESTWARDLY ALONG THE NORTHWEST LINE OF SAID 66 FT. WIDE STRIP BY AN INTERIOR ANGLE OF 155 DEGREES 04 MINUTES A DISTANCE OF 642 FEET TO AN INTERSECTION WITH THE NORTHERLY LINE OF THE SOUTHERN RAILWAY RIGHT OF WAY (100 FEET WIDE); THENCE NORTHWESTWARDLY (BY AN INTERIOR ANGLE OF 80 DEGREES 43 MINUTES AS MEASURED TO THE CHORD) ALONG THE NORTHERLY RIGHT OF WAY LINE OF THE SOUTHERN RAILWAY BY A CURVE TO THE RIGHT HAVING A RADIUS OF 3769.83 FEET A DISTANCE OF 524.61 FEET AS MEASURED ALONG THE ARC OF SAID CURVE TO A POINT; THENCE IN A NORTHEASTWARDLY DIRECTION (BY AN INTERIOR ANGLE OF 87 DEGREES 15 MINUTES AS MEASURED FROM THE CHORD) 171.90 FEET TO A POINT; THENCE NORTHWESTWARDLY BY A RIGHT ANGLE 73.08 FEET TO A POINT; THENCE NORTHWESTWARDLY BY AN EXTERIOR ANGLE OF 181 DEGREES 00 MINUTES A DISTANCE OF 70.38 FEET TO A POINT; THENCE NORTHWESTWARDLY BY AN EXTERIOR ANGLE OF 179 DEGREES 00 MINUTES A DISTANCE OF 62.25 FEET TO A POINT; THENCE NORTHEASTWARDLY BY AN EXTERIOR ANGLE OF 269 DEGREES 31 MINUTES A DISTANCE OF 102.18 FEET TO A POINT; THENCE NORTHWESTWARDLY BY AN EXTERIOR ANGLE OF 90 DEGREES 29 MINUTES A DISTANCE OF 41.97 FEET TO A POINT; THENCE NORTHEASTWARDLY BY A RIGHT ANGLE A DISTANCE OF 136.67 FEET TO A POINT; THENCE SOUTHEASTWARDLY BY A RIGHT ANGLE 95.72 FEET TO A POINT; THENCE NORTHEASTWARDLY BY AN EXTERIOR ANGLE OF 91 DEGREES 49 MINUTES A DISTANCE OF 136.13 FEET TO A POINT; THENCE NORTHWESTWARDLY BY A RIGHT ANGLE 98.90 FEET TO A POINT; THENCE NORTHWARDLY BY AN EXTERIOR ANGLE OF 231 DEGREES 44 MINUTES A DISTANCE OF 235.73 FEET TO THE POINT OF BEGINNING.

SUBJECT TO THE RIGHTS OF WAY TRANSFERRED BY THE SOUTHERN COTTON OIL COMPANY TO SOUTHERN RAILWAY COMPANY BY INDENTURE DATED JULY 8, 1902 AND RECORDED IN RECORD BOOK 208, PAGE 187, SHELBY COUNTY REGISTER'S OFFICE, CONTAINING THEREIN AN EXPRESS REVERSIONARY CLAUSE WHEREBY SAID RIGHTS OF WAY WILL REVERT TO OWNERS OF THE LAND AT SUCH TIME AS SAID RIGHTS OF WAY ARE NO LONGER USED OR OCCUPIED BY RAILROAD INDUSTRIAL TRACKS, SAID RIGHTS OF WAY DESCRIBED AS FOLLOWS:

ALL THOSE THREE (3) CERTAIN STRIPS, PIECES OF PARCELS OF LAND OF THE SOUTHERN COTTON OIL COMPANY, SITUATED, LYING AND BEING AT KANSAS CITY JUNCTION, NEAR MEMPHIS, IN THE COUNTY OF SHELBY, AND STATE OF TENNESSEE, PARTICULARLY DESCRIBED AS FOLLOWS, TO WIT:

PARCEL 1: A STRIP OF LAND SIX (6) FEET IN WIDTH ON EITHER SIDE OF THE CENTER LINE OF A CERTAIN INDUSTRIAL TRACK, DESIGNATED FOR CONVENIENCE AS TRACK NO. 1, WHICH SPRINGS FROM THE MAIN TRACK OF THE RAILWAY COMPANY RUNNING BETWEEN MEMPHIS AND CHATTANOOGA, AT A POINT 1474 FEET WEST OF MILE POST NO. 594-A, AND EXTENDS THENCE IN A GENERAL NORTHWESTERLY DIRECTION, THROUGH THE LAND OF THE PARTY OF THE FIRST PART: BEGINNING AT THE NORTHERLY LIMIT OF THE RIGHT OF WAY OF THE RAILWAY COMPANY, 50 FEET DISTANT FROM THE CENTER LINE OF SAID MAIN TRACK, AND RUNNING THENCE NORTHWESTWARDLY, FOLLOWING THE ALIGNMENT OF SAID INDUSTRIAL TRACK, AS THE SAME IS LOCATED UPON THE SAID LANDS OF THE PARTY OF THE FIRST PART, AND HAVING A UNIFORM WIDTH OF TWELVE (12) FEET, FOR A DISTANCE OF 1076 FEET, BE THE SAME MORE OR LESS;

PARCEL 2: A STRIP OF LAND SIX (6) FEET IN WIDTH ON EITHER SIDE OF THE CENTER LINE OF A SIDE-TRACK, DESIGNATED HEREIN FOR CONVENIENCE AS NO. 2, WHICH, SPRINGS FROM SAID TRACK NO. 1, AT A POINT 800 FEET NORTHWESTERLY OF THE POINT OF CONNECTION OF SAID TRACT NO. 1 WITH THE SAID MAIN TRACK OF THE RAILWAY COMPANY, AND EXTENDS THENCE NORTHWESTWARDLY, THROUGH THE LANDS OF THE PARTY OF THE FIRST PART, THAT IS TO SAY: BEGINNING AT A POINT OF CONNECTION OF SAID TRACK NO. 2 WITH SAID TRACK NO. 1, AND RUNNING THENCE NORTHWESTWARDLY, FOLLOWING THE ALIGNMENT OF SAID TRACT NO. 2, AS THE SAME IS LOCATED UPON THE SAID LANDS OF THE PARTY OF THE FIRST PART, AND HAVING A UNIFORM WIDTH OF TWELVE (12) FEET, FOR A DISTANCE OF 493 FEET, BE THE SAME MORE OR LESS;

PARCEL 3: A STRIP OF LAND ABUTTING UPON THE NORTH SIDE OF SAID RIGHT OF WAY OF THE RAILWAY COMPANY, AND BEING ALL THE LAND INCLUDED WITHIN A LINE (THE NORTHERLY BOUNDARY LINE OF SAID STRIP) RUNNING PARALLEL WITH AND AT ALL POINTS SIX (6) FEET NORTHEAST OF THE CENTER LINE OF A SIDE-TRACK, DESIGNATED HEREIN FOR CONVENIENCE AS NO. 3, WHICH SPRINGS FROM SAID TRACK NO. 1 AT A POINT THEREON 305 FEET WEST OF THE POINT OF CONNECTION OF SAID TRACK NO. 1 WITH THE SAID MAIN TRACK, AND EXTENDS THENCE NORTHWESTWARDLY, THROUGH THE SOUTHERLY PORTION OF THE LANDS OF THE PARTY OF THE FIRST PART, AND 1888 FEET, TO A SECOND POINT OF CONNECTION WITH SAID MAIN TRACK, AND A LINE (BEING THE SOUTHERLY BOUNDARY LINE OF SAID STRIP) RUNNING PARALLEL WITH AND AT ALL POINTS 50 FEET NORTH OF THE CENTER LINE OF SAID MAIN TRACK; THE SAID STRIP OF LAND BEING TWENTY-EIGHT (28) FEET, MORE OR LESS, IN WIDTH, AT THE WIDEST POINT; BEING OCCUPIED BY SAID TRACT NO. 3 AND A SIDE TRACK LYING SOUTH OF AND PARALLEL THEREWITH DESIGNATED HEREIN FOR CONVENIENCE AS NO. 4; THE NORTHERLY AND SOUTHERLY BOUNDARY LINES OF SAID STRIP CONVERGING TOGETHER AT EITHER END THEREOF.

SUBJECT TO EASEMENT OR RIGHT OF WAY FOR A WATER MAIN, GRANTED TO THE CITY OF MEMPHIS ACTING THROUGH MEMPHIS LIGHT, GAS & WATER DIVISION BY INDENTURE ACKNOWLEDGE ON JUNE 2, 1941.

SUBJECT TO EASEMENTS FOR UTILITIES GRANTED TO THE CITY OF MEMPHIS ACTING THROUGH MEMPHIS LIGHT, GAS & WATER DIVISION AS RECORDED IN BOOK 4150, PAGE 571 AND BOOK 5423, PAGE 437, SHELBY COUNTY REGISTER'S OFFICE.

TRACT 2:

THE EAST 17 FEET OF LOT 3 AND WEST 23 FEET OF LOT 4, WILLIAMS AVENUE COLORED SUBDIVISION AS SHOWN ON PLAT OF RECORD IN PLAT BOOK 7, PAGE 38, IN THE REGISTER'S OFFICE OF SHELBY COUNTY, TENNESSEE, TO WHICH PLAT REFERENCE IS HEREBY MADE FOR A MORE PARTICULAR DESCRIPTION OF SAID PROPERTY.

TRACT 3:

THE EAST 10 FEET OF LOT 6 AND THE WEST 30 FEET OF LOT 7, WILLIAMS AVENUE COLORED SUBDIVISION AS SHOWN ON PLAT OF RECORD IN PLAT BOOK 7, PAGE 38, IN THE REGISTER'S OFFICE OF SHELBY COUNTY, TENNESSEE, BEING MORE PARTICULARLY DESCRIBED AS FOLLOWS:

BEGINNING AT A POINT IN THE NORTH LINE OF WILLIAMS AVENUE 310 FEET EAST OF THE INTERSECTION OF SAID NORTH LINE WITH THE SOUTHEAST LINE OF A 20 FOOT ALLEY BOUNDING THIS SUBDIVISION ON THE WEST; THENCE EAST WITH SAID NORTH LINE OF WILLIAMS AVENUE 40 FEET TO A POINT 20 FEET WEST OF THE EAST LINE OF LOT 7; THENCE NORTH PARALLEL WITH SAID EAST LINE 99.53 FEET TO THE NORTH LINE OF SAID SUBDIVISION; THENCE WESTWARDLY WITH SAID NORTH LINE 40 FEET TO A POINT; THENCE SOUTH 99.35 FEET TO THE POINT OF BEGINNING.

TRACT 4:

THE EAST 25 FEET OF THE WEST 30 FEET OF LOT 8, WILLIAMS AVENUE COLORED SUBDIVISION AS PER PLAT OF RECORD IN PLAT BOOK 7, PAGE 38, DESCRIBED AS:

BEGINNING IN THE NORTH LINE OF WILLIAMS AVENUE 5 FEET EAST FROM THE SOUTHEAST CORNER OF LOT 7 OF SAID SUBDIVISION; THENCE EAST WITH THE NORTH LINE OF WILLIAMS AVENUE 25 FEET; THENCE NORTHWARDLY AND PARALLEL WITH THE DIVISION LINE BETWEEN LOTS 7 AND 8, 99 FEET, MORE OR LESS, TO THE NORTH LINE OF SAID LOT 8; THENCE WEST PARALLEL WITH WILLIAMS AVENUE 25 FEET; THENCE SOUTH PARALLEL WITH THE DIVISION LINE BETWEEN LOTS 7 AND 8, 99 FEET MORE OR LESS, TO THE NORTH LINE OF WILLIAMS AVENUE, THE BEGINNING.

TRACT 5:

PART OF LOT 9 OF THE WILLIAMS AVENUE COLORED SUBDIVISION AS RECORDED IN PLAT BOOK 7, PAGE 38, OF THE REGISTER'S OFFICE OF SHELBY COUNTY, TENNESSEE, AND BEING MORE PARTICULARLY DESCRIBED AS FOLLOWS:

BEGINNING AT A POINT IN THE NORTH LINE OF WILLIAMS AVENUE 5 FEET EAST OF THE EAST LINE OF LOT #6 (SHOULD BE LOT #8) OF SAID SUBDIVISION; THENCE NORTH 100.32 FEET, MORE OR LESS; THENCE EAST 40 FEET; THENCE SOUTH 100.78 FEET, MORE OR LESS, TO SAID NORTH LINE OF WILLIAMS AVENUE; THENCE WEST ALONG SAID NORTH LINE OF WILLIAMS AVENUE 40 FEET TO THE POINT OF BEGINNING.

TRACT 6:

THE EAST FIVE FEET OF LOT 9 AND WEST 25 FEET OF LOT 10, WILLIAMS AVENUE COLORED SUBDIVISION AS RECORDED IN PLAT BOOK 7, PAGE 38, IN THE REGISTER'S OFFICE OF SHELBY COUNTY, TENNESSEE.

TRACT 7:

THE EAST 25 FEET OF LOT 10, OF THE WILLIAMS AVENUE COLORED SUBDIVISION AS SHOWN ON PLAT RECORDED IN PLAT BOOK 7, PAGE 38, IN THE REGISTER'S OFFICE OF SHELBY COUNTY, TENNESSEE, TO WHICH PLAT REFERENCE IS HEREBY MADE FOR A MORE PARTICULAR DESCRIPTION.

TRACT 8:

THE WEST 25 FEET OF LOT 12, OF THE WILLIAMS AVENUE COLORED SUBDIVISION AS RECORDED IN PLAT BOOK 7, PAGE 38, IN THE REGISTER'S OFFICE OF SHELBY COUNTY, TENNESSEE.

TRACT 9:

THE EAST ONE HALF (1/2) OF LOT 12 OF WILLIAMS AVENUE COLORED SUBDIVISION AS PER PLAT OF RECORD IN PLAT BOOK 7, PAGE 38, REGISTER'S OFFICE OF SHELBY COUNTY, TENNESSEE, AND BEING 25 X 102 FEET, MORE OR LESS, ON THE NORTH SIDE OF WILLIAMS STREET.

TRACT 10:

THE WEST 25 FEET OF LOT 13, WILLIAMS AVENUE COLORED SUBDIVISION AS SHOWN ON PLAT OF RECORD IN PLAT BOOK 7, PAGE 38, IN THE REGISTER'S OFFICE OF SHELBY COUNTY, TENNESSEE, TO WHICH PLAT REFERENCE IS HEREBY MADE FOR A MORE PARTICULAR DESCRIPTION.

TRACT 11:

THE EAST 35 FEET OF LOT 17 IN WILLIAMS AVENUE COLORED SUBDIVISION AS SHOWN ON PLAT OF RECORD IN PLAT BOOK 7, PAGE 38, IN THE REGISTER'S OFFICE, SHELBY COUNTY, TENNESSEE, REFERENCE BEING HEREBY MADE TO SAID PLAT FOR A MORE PARTICULAR DESCRIPTION.

TRACT 12:

THE EAST 10 FEET OF LOT NO. 18 AND WEST 25 FEET OF LOT NO. 19 OF THE WILLIAMS AVENUE SUBDIVISION AS SHOWN BY PLAT OF RECORD IN PLAT BOOK 7, PAGE 38, OF THE REGISTER'S OFFICE OF SHELBY COUNTY, TENNESSEE.

BEING THE SAME PROPERTY CONVEYED IN QUIT CLAIM DEED OF RECORD IN INSTRUMENT E7 8190, IN THE REGISTER'S OFFICE OF SHELBY COUNTY, TENNESSEE.

PARCEL II

THE EAST 25 FEET OF LOT 5 AND THE WEST 40 FEET OF LOT 6 OF WILLIAMS AVENUE COLORED SUBDIVISION, A PLAT OF SAID SUBDIVISION BEING OF RECORD IN PLAT BOOK 7, PAGE 38, IN THE REGISTER'S OFFICE, SHELBY COUNTY, TENNESSEE, MORE PARTICULARLY DESCRIBED AS FOLLOWS:

BEGINNING AT A POINT IN THE NORTH LINE OF WILLIAM AVENUE 245 FEET EAST OF THE EAST LINE OF THE 20 FOOT WIDE ALLEY RUNNING ALONG THE WEST LINE OF THE SUBDIVISION; THENCE EAST WITH SAID NORTH LINE OF WILLIAM AVENUE 65 FEET TO A POINT, THE SOUTHWEST CORNER OF THE PROPERTY CONVEYED TO HUNT FOOD & INDUSTRIES, INC., AND DESCRIBED IN DEED OF RECORD IN BOOK 5868, PAGE 152, IN THE REGISTER'S OFFICE OF SHELBY COUNTY, TENNESSEE; THENCE NORTH WITH THE WEST LINE OF THE HUNT FOODS & INDUSTRIES, INC. TRACT 98.35 TO A PONT IN THE NORTH LINE OF SAID SUBDIVISION; THENCE WESTWARDLY WITH SAID NORTH LINE 65 FEET TO A POINT; THENCE SOUTH 98.7 FEET TO THE POINT OF BEGINNING.

BEING THE SAME PROPERTY CONVEYED IN WARRANTY DEED OF RECORD IN INSTRUMENT G9 9727, IN THE REGISTER'S OFFICE OF SHELBY COUNTY, TENNESSEE.

PARCEL III

THE EAST ONE HALF (25 FEET) OF LOT 13 OF THE WILLIAMS AVENUE COLORED SUBDIVISION, AS SHOWN ON PLAT OF RECORD IN PLAT BOOK 7, PAGE 38, IN THE REGISTER'S OFFICE OF SHELBY COUNTY, TENNESSEE, TO WHICH PLAT REFERENCE IS HEREBY MADE FOR A MORE PARTICULAR DESCRIPTION OF SAID PROPERTY.

BEING THE SAME PROPERTY CONVEYED IN WARRANTY DEED OF RECORD IN INSTRUMENT H1 1529, IN

THE REGISTER'S OFFICE OF SHELBY COUNTY, TENNESSEE.

PARCEL IV

PART OF LOT 7 AND 8 OF WILLIAMS AVENUE SUBDIVISION AS SHOWN AND DESCRIBED IN PLAT OF SUBDIVISION OF RECORD IN PLAT BOOK 7, PAGE 38, IN THE REGISTER'S OFFICE OF SHELBY COUNTY, TENNESSEE, BEING MORE PARTICULARLY DESCRIBED AS FOLLOWS:

EAST 20 FEET OF SAID LOT 7 AND WEST 5 FEET OF SAID LOT 8 OF WILLIAMS AVENUE SUBDIVISION; SAID PROPERTY FRONTS 25 FEET ON THE NORTH SIDE OF WILLIAMS AVENUE AND EXTENDS NORTHWARDLY BETWEEN PARALLEL LINES 100 FEET.

BEING THE SAME PROPERTY CONVEYED IN WARRANTY DEED OF RECORD IN INSTRUMENT H1 6631, IN THE REGISTER'S OFFICE OF SHELBY COUNTY, TENNESSEE.

PARCEL V

THE EAST 8 FEET OF LOT 2 AND THE WEST 33 FEET OF LOT 3, WILLIAMS AVENUE COLORED SUBDIVISION, AS SHOWN ON PLAT OF RECORD IN PLAT BOOK 7, PAGE 38 IN THE REGISTER'S OFFICE OF SHELBY COUNTY, TENNESSEE, TO WHICH PLAT REFERENCE IS HEREBY MADE FOR A MORE PARTICULAR DESCRIPTION OF SAID PROPERTY.

BEING THE SAME PROPERTY CONVEYED IN WARRANTY DEED OF RECORD IN INSTRUMENT H2 8305, IN THE REGISTER'S OFFICE OF SHELBY COUNTY, TENNESSEE.

PARCEL VI

THE EAST 20 FEET OF LOT 8 AND THE WEST 5 FEET OF LOT 9, OF THE WILLIAMS AVENUE COLORED SUBDIVISION, A MAP OR PLAT OF WHICH IS OF RECORD IN PLAT BOOK 7, PAGE 38, IN THE REGISTER'S OFFICE OF SHELBY COUNTY, TENNESSEE, BEING MORE PARTICULARLY DESCRIBED AS FOLLOWS: BEGINNING AT A POINT IN THE NORTH LINE OF WILLIAMS AVENUE 30 FEET EAST OF THE EAST LINE OF LOT 7 OF SAID SUBDIVISION; RUNNING THENCE EAST ALONG THE NORTH LINE OF WILLIAMS AVENUE 25 FEET; THENCE NORTH AND PARALLEL WITH THE WEST LINE OF SAID LOT 8, 100.38 FEET; THENCE WEST ALONG THE NORTH LINE OF SAID LOTS 9 AND 8, 25 FEET; THENCE SOUTH 100 FEET TO THE POINT OF BEGINNING.

BEING THE SAME PROPERTY CONVEYED IN WARRANTY DEED OF RECORD IN INSTRUMENT H3 5002, IN THE REGISTER'S OFFICE OF SHELBY COUNTY, TENNESSEE.

PARCEL VII

THE EAST 25 FEET OF LOT 15, WILLIAMS AVENUE COLORED SUBDIVISION, AS SHOWN ON PLAT OF RECORD IN PLAT BOOK 7, PAGE 38 IN THE REGISTER'S OFFICE OF SHELBY COUNTY, TENNESSEE, TO WHICH PLAT REFERENCE IS HEREBY MADE FOR A MORE PARTICULAR DESCRIPTION OF SAID LOT. BEING THE SAME PROPERTY CONVEYED IN WARRANTY DEED OF RECORD IN INSTRUMENT H4 2401, IN THE REGISTER'S OFFICE OF SHELBY COUNTY, TENNESSEE.

PARCEL VIII

EAST PART OF LOT 20 AND WEST PART OF LOT 21 OF THE WILLIAMS AVENUE COLORED SUBDIVISION AS SHOWN ON PLAT OF RECORD IN PLAT BOOK 7, PAGE 38, IN THE REGISTER'S OFFICE OF SHELBY COUNTY, TENNESSEE, DESCRIBED AS FOLLOWS:

BEGINNING AT A POINT IN THE SOUTH LINE OF WILLIAMS AVENUE 380 FEET WEST OF THE WEST LINE OF SOUTH MANSFIELD STREET; THENCE SOUTH 96 FEET, MORE OR LESS, TO A POINT IN THE NORTHEASTWARDLY LINE OF SOUTHERN R.R. RIGHT OF WAY; THENCE SOUTHEASTWARDLY WITH SAID LINE OF SOUTHERN R. R. RIGHT OF WAY 45.2 FEET; THENCE NORTH 125 FEET, MORE OR LESS, TO THE SOUTH LINE OF WILLIAMS AVENUE; THENCE WEST ALONG SAID SOUTH LINE OF WILLIAMS AVENUE 35 FEET TO THE POINT OF BEGINNING.

BEING THE SAME PROPERTY CONVEYED IN WARRANTY DEED OF RECORD IN INSTRUMENT H8 6693, IN THE REGISTER'S OFFICE OF SHELBY COUNTY, TENNESSEE.

PARCEL IX

THE EAST 40 FEET OF LOT 24 OF WILLIAMS AVENUE COLORED SUBDIVISION AS SHOWN ON PLAT OF RECORD IN PLAT BOOK 7, PAGE 38 IN THE REGISTER'S OFFICE OF SHELBY COUNTY, TENNESSEE, TO WHICH PLAT REFERENCE IS HEREBY MADE FOR A MORE PARTICULAR DESCRIPTION OF SAID LOT. BEING THE SAME PROPERTY CONVEYED IN WARRANTY DEED OF RECORD IN INSTRUMENT H8 9476, IN THE REGISTER'S OFFICE OF SHELBY COUNTY, TENNESSEE.

PARCEL X

THE WEST 25 FEET OF LOT 23 OF WILLIAMS AVENUE COLORED SUBDIVISION, AS SHOWN BY PLAT OF RECORD IN PLAT BOOK 7, PAGE 38 IN THE REGISTER'S OFFICE OF SHELBY COUNTY, TENNESSEE, TO WHICH PLAT REFERENCE IS HEREBY MADE FOR A MORE PARTICULAR DESCRIPTION OF SAID LOT. BEING THE SAME PROPERTY CONVEYED IN WARRANTY DEED OF RECORD IN INSTRUMENT H8 9477, IN THE REGISTER'S OFFICE OF SHELBY COUNTY, TENNESSEE.

PARCEL XI

THE NORTH 25 FEET OF LOT 27, WILLIAMS AVENUE COLORED SUBDIVISION, AS SHOWN ON PLAT OF RECORD IN PLAT BOOK 7, PAGE 38, OF THE REGISTER'S OFFICE OF SHELBY COUNTY, TENNESSEE, TO WHICH PLAT REFERENCE IS HEREBY MADE FOR A MORE PARTICULAR DESCRIPTION OF SAID PROPERTY.

BEING THE SAME PROPERTY CONVEYED IN WARRANTY DEED OF RECORD IN INSTRUMENT J2 0504, IN THE REGISTER'S OFFICE OF SHELBY COUNTY, TENNESSEE.

PARCEL XII

THE SOUTH 15 FEET OF LOT 29 AND THE NORTH 10 FEET OF LOT 30, WILLIAMS AVENUE COLORED SUBDIVISION, AS SHOWN ON PLAT OF RECORD IN PLAT BOOK 7, PAGE 38, IN THE REGISTER'S OFFICE OF SHELBY COUNTY, TENNESSEE, TO WHICH PLAT REFERENCE IS HEREBY MADE FOR A MORE PARTICULAR DESCRIPTION OF SAID PROPERTY.

BEING THE SAME PROPERTY CONVEYED IN WARRANTY DEED OF RECORD IN INSTRUMENT J3 0081, IN THE REGISTER'S OFFICE OF SHELBY COUNTY, TENNESSEE.

PARCEL XIII

PART OF LOT 30 OF THE WILLIAMS AVENUE COLORED SUBDIVISION, AS SHOWN ON PLAT OF RECORD IN PLAT BOOK 7, PAGE 38, IN THE REGISTER'S OFFICE OF SHELBY COUNTY, TENNESSEE, BEING MORE PARTICULARLY DESCRIBED AS FOLLOWS:

BEGINNING AT A POINT IN THE WEST LINE OF MANSFIELD STREET, 160 FEET SOUTH OF THE SOUTH

LINE OF WILLIAMS AVENUE; RUNNING THENCE NORTHWESTWARDLY 125 FEET, MORE OR LESS, TO A POINT 10 FEET SOUTH OF THE NORTHWEST CORNER OF SAID LOT 30; THENCE SOUTHWARDLY 25 FEET; THENCE SOUTHEASTWARDLY 125 FEET, MORE OR LESS, TO A POINT 15 FEET NORTH OF THE SOUTHEAST CORNER OF SAID LOT 30; THENCE NORTHWARDLY WITH THE WEST LINE OF MANSFIELD STREET 25 FEET, MORE OR LESS, TO THE POINT OF BEGINNING.

BEING THE SAME PROPERTY CONVEYED IN WARRANTY DEED OF RECORD IN INSTRUMENT J8 0192 AND CORRECTED BY FINAL ORDER QUIETING TITLE AND REFORMING DEED OF RECORD IN INSTRUMENT 18090795, IN THE REGISTER'S OFFICE OF SHELBY COUNTY, TENNESSEE.

PARCEL XIV

THE SOUTH 15 FEET OF LOT 30 AND THE NORTH 25 FEET OF LOT 31, WILLIAMS AVENUE COLORED SUBDIVISION, AS SHOWN ON PLAT OF RECORD IN PLAT BOOK 7, PAGE 38, IN THE REGISTER'S OFFICE OF SHELBY COUNTY, TENNESSEE, TO WHICH PLAT REFERENCE IS HEREBY MADE FOR A MORE PARTICULAR DESCRIPTION OF SAID PROPERTY.

BEING THE SAME PROPERTY CONVEYED IN WARRANTY DEED OF RECORD IN INSTRUMENT J8 8901, IN THE REGISTER'S OFFICE OF SHELBY COUNTY, TENNESSEE.

PARCEL XV

THE SOUTH 35 FEET OF LOT 28, WILLIAMS AVENUE COLORED SUBDIVISION, AS SHOWN ON PLAT OF RECORD IN PLAT BOOK 7, PAGE 38 IN THE REGISTER'S OFFICE OF SHELBY COUNTY, TENNESSEE, TO WHICH PLAT REFERENCE IS HEREBY MADE FOR A MORE PARTICULAR DESCRIPTION OF SAID PROPERTY.

BEING THE SAME PROPERTY CONVEYED IN WARRANTY DEED OF RECORD IN INSTRUMENT K5 8939, IN THE REGISTER'S OFFICE OF SHELBY COUNTY, TENNESSEE.

PARCEL XVI

THE WEST 35 FEET OF LOT 14, WILLIAMS AVENUE COLORED SUBDIVISION, AS SHOWN ON PLAT OF RECORD IN PLAT BOOK 7, PAGE 38 IN THE REGISTER'S OFFICE OF SHELBY COUNTY, TENNESSEE, TO WHICH PLAT REFERENCE IS HEREBY MADE FOR A MORE PARTICULAR DESCRIPTION OF SAID PROPERTY.

BEING THE SAME PROPERTY CONVEYED IN WARRANTY DEED OF RECORD IN INSTRUMENT K7 9792, IN THE REGISTER'S OFFICE OF SHELBY COUNTY, TENNESSEE.

PARCEL XVII

THE EAST 15 FEET OF LOT 14 AND THE WEST 25 FEET OF LOT 15, WILLIAMS AVENUE COLORED SUBDIVISION, AS SHOWN ON PLAT OF RECORD IN PLAT BOOK 7, PAGE 38 IN THE REGISTER'S OFFICE OF SHELBY COUNTY, TENNESSEE, TO WHICH PLAT REFERENCE IS HEREBY MADE FOR A MORE PARTICULAR DESCRIPTION OF SAID PROPERTY.

BEING THE SAME PROPERTY CONVEYED IN WARRANTY DEED OF RECORD IN INSTRUMENT K7 9794, IN THE REGISTER'S OFFICE OF SHELBY COUNTY, TENNESSEE.

PARCEL XVIII

THE WEST 35 FEET OF LOT 16, WILLIAMS AVENUE COLORED SUBDIVISION, AS SHOWN ON PLAT OF RECORD IN PLAT BOOK 7, PAGE 38, IN THE REGISTER'S OFFICE OF SHELBY COUNTY, TO WHICH PLAT REFERENCE IS HEREBY MADE FOR A MORE PARTICULAR DESCRIPTION OF SAID PROPERTY. BEING THE SAME PROPERTY CONVEYED IN WARRANTY DEED OF RECORD IN INSTRUMENT M1 8017, IN THE REGISTER'S OFFICE OF SHELBY COUNTY, TENNESSEE.

PARCEL XIX

COMMENCING AT A POINT IN THE SOUTH LINE OF WILLIAMS AVENUE AT THE NORTHEAST CORNER OF SAID THE SOUTHERN COTTON OIL CO., INC. TRACT, SAID POINT BEING 534 FEET EASTWARDLY FROM THE EAST LINE OF MANSFIELD STREET, THENCE SOUTHWARDLY ALONG THE EAST LINE OF SAID THE SOUTHERN COTTON OIL CO., INC. TRACT 235.73 FEET TO A CORNER OF THE SOUTHERN COTTON OIL CO., INC. TRACT; THENCE SOUTHEASTWARDLY BY AN INTERIOR ANGLE OF 231 DEGREES 44 MINUTES A DISTANCE OF 85.85 FEET TO THE BEGINNING POINT OF THE PARCEL HEREINAFTER DESCRIBED:

THENCE CONTINUING SOUTHEASTWARDLY ON THE LAST DESCRIBED BEARING 13.05 FEET TO A CORNER OF THE SOUTHERN COTTON OIL CO., INC. TRACT; THENCE SOUTHWESTWARDLY BY A RIGHT ANGLE AND CONTINUING ALONG THE LINE OF THE SOUTHERN COTTON OIL CO., INC. TRACT 136.13 FEET TO A CORNER OF SAID TRACT; THENCE NORTHWESTWARDLY BY AN INTERIOR ANGLE OF 91 DEGREES 49 MINUTES AND CONTINUING ALONG THE LINE OF SAID TRACT 95.72 FEET TO A CORNER OF SAID TRACT; THENCE LEAVING THE LINE OF SAID TRACT AND RUNNING NORTHEASTWARDLY BY A RIGHT ANGLE 92.14 FEET TO A POINT; THENCE SOUTHEASTWARDLY BY AN INTERIOR ANGLE OF 117 DEGREES 00 MINUTES A DISTANCE OF 97.64 FEET TO THE POINT OF BEGINNING.

BEING THE SAME PROPERTY CONVEYED IN QUIT CLAIM DEED OF RECORD IN INSTRUMENT M3 5405, IN THE REGISTER'S OFFICE OF SHELBY COUNTY, TENNESSEE.

PARCEL XX

THE EAST 15 FEET OF LOT 16 AND THE WEST 15 FEET OF LOT 17, WILLIAMS AVENUE COLORED SUBDIVISION, AS SHOWN ON PLAT OF RECORD IN PLAT BOOK 7, PAGE 38, IN THE REGISTER'S OFFICE OF SHELBY COUNTY, TENNESSEE, TO WHICH PLAT REFERENCE IS HEREBY MADE FOR A MORE PARTICULAR DESCRIPTION OF SAID PROPERTY.

BEING THE SAME PROPERTY CONVEYED IN WARRANTY DEED OF RECORD IN INSTRUMENT M3 8693, IN THE REGISTER'S OFFICE OF SHELBY COUNTY, TENNESSEE.

PARCEL XXI

THE WEST 40 FEET OF LOT 18, WILLIAMS AVENUE COLORED SUBDIVISION, AS SHOWN ON PLAT OF RECORD IN PLAT BOOK 7, PAGE 38, IN THE REGISTER'S OFFICE OF SHELBY COUNTY, TENNESSEE, TO WHICH PLAT REFERENCE IS HEREBY MADE FOR A MORE PARTICULAR DESCRIPTION OF SAID PROPERTY.

BEING THE SAME PROPERTY CONVEYED IN WARRANTY DEED OF RECORD IN INSTRUMENT M8 5377, IN THE REGISTER'S OFFICE OF SHELBY COUNTY, TENNESSEE.

PARCEL XXII

THE NORTH 35 FEET OF LOT 29, WILLIAMS AVENUE COLORED SUBDIVISION, AS SHOWN ON PLAT OF RECORD IN PLAT BOOK 7, PAGE 38, IN THE REGISTER'S OFFICE OF SHELBY COUNTY, TENNESSEE, TO

WHICH PLAT REFERENCE IS HEREBY MADE FOR A MORE PARTICULAR DESCRIPTION OF SAID PROPERTY.

BEING THE SAME PROPERTY CONVEYED IN WARRANTY DEED OF RECORD IN INSTRUMENT N3 7934, IN THE REGISTER'S OFFICE OF SHELBY COUNTY, TENNESSEE.

PARCEL XXIII

THE EAST 25 FEET OF LOT 23 AND THE WEST 10 FEET OF LOT 24 OF THE WILLIAMS AVENUE COLORED SUBDIVISION, AS SHOWN ON PLAT OF RECORD IN PLAT BOOK 7, PAGE 38, IN THE REGISTER'S OFFICE OF SHELBY COUNTY, TENNESSEE, TO WHICH PLAT REFERENCE IS HEREBY MADE FOR A MORE PARTICULAR DESCRIPTION OF SAID PROPERTY.

BEING THE SAME PROPERTY CONVEYED IN WARRANTY DEED OF RECORD IN INSTRUMENT N9 7581, IN THE REGISTER'S OFFICE OF SHELBY COUNTY, TENNESSEE.

PARCEL XXIV

THE SOUTH 25 FEET OF LOT 27 AND THE NORTH 15 FEET OF LOT 28, WILLIAMS AVENUE COLORED SUBDIVISION, AS SHOWN ON PLAT OF RECORD IN PLAT BOOK 7, PAGE 38, IN THE REGISTER'S OFFICE OF SHELBY COUNTY, TENNESSEE, TO WHICH PLAT REFERENCE IS HEREBY MADE FOR A MORE PARTICULAR DESCRIPTION OF SAID PROPERTY.

BEING THE SAME PROPERTY CONVEYED IN WARRANTY DEED OF RECORD IN INSTRUMENT R3 0858, IN THE REGISTER'S OFFICE OF SHELBY COUNTY, TENNESSEE.

PARCEL XXV

THE EAST 27 FEET OF LOT 4 AND THE WEST 25 FEET OF LOT 5, WILLIAMS AVENUE COLORED SUBDIVISION, AS SHOWN ON PLAT OF RECORD IN PLAT BOOK 7, PAGE 38, IN THE REGISTER'S OFFICE OF SHELBY COUNTY, TENNESSEE, TO WHICH PLAT REFERENCE IS HEREBY MADE FOR A MORE PARTICULAR DESCRIPTION OF SAID PROPERTY.

BEING THE SAME PROPERTY CONVEYED IN WARRANTY DEED OF RECORD IN INSTRUMENT R9 1262, IN THE REGISTER'S OFFICE OF SHELBY COUNTY, TENNESSEE.

PARCEL XXVI

TRACT 1

THE SOUTH 10 FEET OF LOT 34 AND THE NORTH 25 FEET OF LOT 35, WILLIAMS AVENUE COLORED SUBDIVISION AS SHOWN ON PLAT OF RECORD IN PLAT BOOK 7, PAGE 38, IN THE REGISTER'S OFFICE OF SHELBY COUNTY, TENNESSEE, TO WHICH PLAT REFERENCE IS HEREBY MADE FOR A MORE PARTICULAR DESCRIPTION.

TRACT 2

THE SOUTH 40 FEET OF LOT 39, WILLIAMS AVENUE COLORED SUBDIVISION AS SHOWN ON PLAT OF RECORD IN PLAT BOOK 7, PAGE 38, IN THE REGISTER'S OFFICE OF SHELBY COUNTY, TENNESSEE, TO WHICH PLAT REFERENCE IS HEREBY MADE FOR A MORE PARTICULAR DESCRIPTION OF SAID PROPERTY.

TRACT 3

THAT PROPERTY IDENTIFIED AS LOT NO. 2 AND THAT PART OF LOT NO. 3 OF THE WETHERED SUBDIVISION OF LOT ELEVEN (11), A. B. CARR TRACT, AND STRIP TWENTY (20) FEET WIDE LYING WEST THEREOF, MORE PARTICULARLY DESCRIBED AS FOLLOWS:

BEGINNING AT A STAKE IN THE SOUTH LINE OF WILLIAMS AVENUE (32 FEET WIDE), EIGHT (8) FEET NORTH OF THE NORTHEAST CORNER OF LOT THIRTY-FOUR (34), WILLIAMS AVENUE COLORED SUBDIVISION; THENCE EAST ALONG THE SOUTH LINE OF WILLIAMS AVENUE, FOUR HUNDRED THIRTEEN FEET (413) TO A STAKE IN THE WEST LINE OF THE SOUTHERN COTTON OIL COMPANY'S PROPERTY; THENCE SOUTH WITH SAID WEST LINE 255.2 FEET TO A STAKE; THENCE WEST ALONG THE NORTH LINE OF PROPERTY OF SOUTHERN COTTON OIL COMPANY 417.9 FEET TO A STAKE; THENCE NORTH 252.3 FEET TO THE POINT OF BEGINNING.

TRACT 4

PART OF LOTS 25 AND 26 OF WILLIAMS AVENUE COLORED SUBDIVISION: BEGINNING AT A STAKE AT THE NORTHWEST CORNER OF LOT 25, SAID POINT BEING IN THE NORTH RIGHT OF WAY LINE OF SOUTHERN RAILWAY 149.2 FEET IN A SOUTHEASTERLY DIRECTION FROM THE EAST OR SOUTH LINE OF WILLIAMS AVENUE, AS MEASURED ALONG SAID RIGHT OF WAY LINE; THENCE IN A SOUTHEASTERLY DIRECTION WITH SAID RIGHT OF WAY LINE 92 FEET TO A STAKE; THENCE IN A NORTHEASTWARDLY DIRECTION 86 FEET MORE OR LESS TO A POINT IN THE NORTH LINE OF LOT 25, 124.6 FEET EAST OF THE NORTHWEST CORNER OF SAME, AS MEASURED ALONG SAID LOT LINE, SAID POINT ALSO BEING 125 FEET SOUTH OF THE SOUTH LINE OF WILLIAMS AVENUE; THENCE WEST AND PARALLEL TO WILLIAMS AVENUE 124.6 FEET TO THE POINT OF BEGINNING.

TRACT 5

THE NORTH 31 FEET OF LOT 33, WILLIAMS AVENUE COLORED SUBDIVISION, AS SHOWN ON PLAT OF RECORD IN PLAT BOOK 7, PAGE 38, IN THE REGISTER'S OFFICE OF SHELBY COUNTY, TENNESSEE. BEGINNING AT A POINT IN THE WEST LINE OF SOUTH MANSFIELD STREET, 300 FEET SOUTH OF THE SOUTH LINE OF WILLIAMS AVENUE; THENCE SOUTHWARDLY WITH THE WEST LINE OF SOUTH MANSFIELD STREET 31 FEET TO A POINT; THENCE WESTWARDLY PARALLEL WITH WILLIAMS AVENUE 78.37 FEET TO THE EAST LINE OF SOUTHERN RAILWAY RIGHT OF WAY; THENCE NORTHWARDLY WITH SAID EAST LINE 45.15 FEET TO A POINT; THENCE EASTWARDLY 111.2 FEET TO THE POINT OF BEGINNING.

TRACT 6

THE SOUTH PART OF LOT 33 OF WILLIAMS AVENUE COLORED SUBDIVISION, AS RECORDED IN PLAT BOOK 7, PAGE 38, OF THE REGISTER'S OFFICE, SHELBY COUNTY, TENNESSEE, AND DESCRIBED AS:

BEGINNING AT A POINT IN THE WEST LINE OF SOUTH MANSFIELD STREET, 74 FEET NORTH OF THE INTERSECTION OF THE WEST LINE OF SOUTH MANSFIELD STREET WITH THE NORTHEAST LINE OF SOUTHERN AVENUE; THENCE WEST 82 FEET MORE OR LESS TO A POINT IN THE NORTHEAST LINE OF SOUTHERN AVENUE; THENCE SOUTHEASTWARDLY ALONG SAID NORTHEAST LINE OF SOUTHERN AVENUE 113 FEET MORE OR LESS, TO THE POINT OF INTERSECTION OF THE NORTHEAST LINE OF SOUTHERN AVENUE WITH THE WEST LINE OF SOUTH MANSFIELD STREET, THENCE NORTH ALONG SAID WEST LINE OF SOUTH MANSFIELD STREET, 74 FEET TO THE POINT OF BEGINNING.

TRACT 7

THE NORTH 34 FEET OF LOT 36, WILLIAMS AVENUE COLORED SUBDIVISION AS PER PLAT OF RECORD IN PLAT BOOK 7, PAGE 38, IN THE REGISTER'S OFFICE OF SHELBY COUNTY, TENNESSEE.

TRACT 8

THE SOUTH SIXTEEN (16) FEET OF LOT 36 AND THE NORTH TEN (10) FEET OF LOT 37 OF WILLIAMS AVENUE COLORED SUBDIVISION AS RECORDED IN PLAT BOOK 7, PAGE 38 OF SHELBY COUNTY REGISTER'S OFFICE.

BEGINNING AT A POINT IN THE EASTERLY LINE OF MANSFIELD STREET 134.0 FEET SOUTHERLY FROM THE SOUTHERLY LINE OF WILLIAMS AVENUE AS MEASURED ALONG THE SAID EASTERLY LINE OF MANSFIELD STREET; THENCE EASTERLY PARALLEL WITH THE SOUTHERLY LINE OF WILLIAMS AVENUE 121.0 FEET TO A POINT; THENCE SOUTHERLY PARALLEL WITH THE EASTERLY LINE OF MANSFIELD STREET 26.0 FEET TO A POINT; THENCE WESTERLY PARALLEL WITH THE SOUTHERLY LINE OF WILLIAMS AVENUE 121.0 FEET TO A POINT IN THE EASTERLY LINE OF MANSFIELD STREET; THENCE NORTHERLY ALONG THE EASTERLY LINE OF MANSFIELD STREET 26.0 FEET TO POINT OF BEGINNING.

TRACT 9

THE SOUTH 40 FEET OF LOT 37 WILLIAMS AVENUE COLORED SUBDIVISION AS SHOWN ON PLAT OF RECORD IN PLAT BOOK 7, PAGE 38, IN SHELBY COUNTY, TENNESSEE REGISTER'S OFFICE.

TRACT 10

THE SOUTH 31 1/2 FEET OF LOT 41 AND THE NORTH 2.5 FEET OF LOT 42 OF WILLIAMS AVENUE COLORED SUBDIVISION AS PER PLAT OF RECORD IN PLAT BOOK 7, PAGE 38 OF SHELBY COUNTY, TENNESSEE REGISTER'S OFFICE.

TRACT 11

PART OF LOT 42 OF WILLIAMS AVENUE COLORED SUBDIVISION, AS RECORDED IN PLAT BOOK 7, PAGE 38, OF SHELBY COUNTY REGISTER'S OFFICE. BEGINNING AT A POINT IN THE EAST LINE OF SOUTH MANSFIELD STREET 16.2 FEET NORTH OF THE INTERSECTION OF THE NORTHEASTERLY LINE OF THE SOUTHERN RAILWAY RIGHT OF WAY, WITH SAID EAST LINE OF SOUTH MANSFIELD STREET; THENCE EAST 108 FEET, MORE OR LESS; THENCE NORTH, PARALLEL WITH THE EAST LINE OF SOUTH MANSFIELD STREET 34 FEET; THENCE WEST 108 FEET MORE OR LESS; THENCE SOUTH 33.5 FEET ALONG SAID EAST LINE OF SOUTH MANSFIELD STREET TO POINT OF BEGINNING.

TRACT 12

THE SOUTH PART OF LOT 43 OF WILLIAMS AVENUE COLORED SUBDIVISION AS RECORDED IN PLAT BOOK 7, PAGE 38 OF SHELBY COUNTY, TENNESSEE REGISTER'S OFFICE. BEGINNING AT A POINT IN THE NORTHEAST LINE OF SOUTHERN RAILWAY RIGHT OF WAY, 27 FEET SOUTHEAST OF THE INTERSECTION OF THE EAST LINE OF SOUTH MANSFIELD STREET WITH THE NORTHEAST LINE OF THE SOUTHERN RAILWAY RIGHT OF WAY; THENCE SOUTHEASTWARDLY 121.5 FEET, MORE OR LESS, WITH SAID NORTHEAST LINE OF SOUTHERN RAILWAY RIGHT OF WAY; THENCE NORTH 82 FEET, MORE OR LESS: THENCE WEST 89 FEET, MORE OR LESS, TO POINT OF BEGINNING.

TRACT 13

COMMENCING AT THE INTERSECTION OF THE EAST LINE OF MANSFIELD STREET AND THE NORTH LINE OF SOUTHERN RAILWAY RIGHT OF WAY; THENCE IN A SOUTHEAST DIRECTION WITH THE SAID SOUTHERN RAILWAY RIGHT OF WAY 27 FEET; THENCE EAST PARALLEL WITH WILLIAMS AVENUE 89 FEET MORE OR LESS; THENCE NORTH PARALLEL WITH MANSFIELD STREET 35 FEET; THENCE WEST

108 FEET, MORE OR LESS, TO THE EAST LINE OF MANSFIELD STREET; THENCE SOUTH 16.2 FEET TO THE POINT OF BEGINNING, BEING PART OF LOTS 42 AND 43 OF WILLIAMS AVENUE COLORED SUBDIVISION RECORDED IN PLAT BOOK 7, PAGE 38, OF SHELBY COUNTY, TENNESSEE REGISTER'S OFFICE.

TRACT 14

LOT 38 AND THE NORTH 10 FEET OF LOT 39, WILLIAMS COLORED SUBDIVISION, AS SHOWN ON PLAT OF RECORD IN PLAT BOOK 7, PAGE 38, IN THE REGISTER'S OFFICE OF SHELBY COUNTY, TENNESSEE TO WHICH PLAT REFERENCE IS HEREBY MADE FOR A MORE PARTICULAR DESCRIPTION OF SAID PROPERTY.

TRACT 15

THE SOUTH 15 FEET OF LOT 40 AND THE NORTH 18.5 FEET OF LOT 41, WILLIAMS AVENUE COLORED SUBDIVISION, AS SHOWN ON PLAT BOOK 7, PAGE 38, IN THE REGISTER'S OFFICE OF SHELBY COUNTY, TENNESSEE, TO WHICH PLAT REFERENCE IS HEREBY MADE FOR A MORE PARTICULAR DESCRIPTION OF SAID PROPERTY.

BEING THE SAME PROPERTY CONVEYED IN QUIT CLAIM DEED OF RECORD IN INSTRUMENT S5 1873, IN THE REGISTER'S OFFICE, SHELBY COUNTY, TENNESSEE.

PARCEL XXVII

TRACT 1

BEGINNING AT A POINT IN THE SOUTH LINE OF WILLIAMS AVENUE (32 FEET WIDE) 8 FEET NORTH OF THE NORTHEAST CORNER OF LOT 34 OF THE WILLIAMS AVENUE COLORED SUBDIVISION, SAID BEGINNING POINT BEING 121 FEET EASTWARDLY FROM THE EAST LINE OF MANSFIELD STREET, AND RUNNING THENCE EASTWARDLY ALONG THE SOUTH LINE OF WILLIAMS AVENUE 413 FEET TO A POINT IN THE WEST LINE OF THAT PART OF THE FORMER SOUTHERN COTTON OIL COMPANY PROPERTY KNOWN AS LOT 10 OF THE A. B. CARR SUBDIVISION; THENCE SOUTHWARDLY BY A RIGHT ANGLE 235.73 FEET TO A POINT; THENCE SOUTHEASTWARDLY BY AN INTERIOR ANGLE OF 231 DEGREES 44 MINUTES A DISTANCE OF 98.90 FEET TO A POINT; THENCE SOUTHWESTWARDLY BY A RIGHT ANGLE 136.13 FEET TO A POINT; THENCE NORTHWESTWARDLY BY AN INTERIOR ANGLE OF 91 DEGREES 49 MINUTES A DISTANCE OF 95.72 FEET TO A POINT; THENCE SOUTHWESTWARDLY BY A RIGHT ANGLE 136.67 FEET TO A POINT; THENCE SOUTHEASTWARDLY BY A RIGHT ANGLE 41.97 FEET TO A POINT; THENCE SOUTHWESTWARDLY BY AN INTERIOR ANGLE OF 90 DEGREES 29 MINUTES A DISTANCE OF 102.18 FEET TO A POINT; THENCE SOUTHEASTWARDLY BY AN INTERIOR ANGLE OF 269 DEGREES 31 MINUTES A DISTANCE OF 62.25 FEET TO A POINT; THENCE SOUTHEASTWARDLY BY AN INTERIOR ANGLE OF 179 DEGREES 00 MINUTES A DISTANCE OF 70.38 FEET TO A POINT; THENCE SOUTHEASTWARDLY BY AN INTERIOR ANGLE OF 181 DEGREES 00 MINUTES A DISTANCE OF 73.08 FEET TO A POINT; THENCE SOUTHWESTWARDLY BY A RIGHT ANGLE OF 171.90 FEET TO A POINT IN THE NORTHERLY LINE OF THE SOUTHERN RAILWAY RIGHT OF WAY (100 FEET WIDE); THENCE NORTHWESTWARDLY (BY AN INTERIOR ANGLE OF 85 DEGREES 28 MINUTES AS MEASURED TO THE CHORD) ALONG THE NORTHERLY RIGHT OF WAY LINE OF THE SOUTHERN RAILWAY BY A CURVE TO THE RIGHT HAVING A RADIUS OF 3769.83 FEET A DISTANCE OF 434.80 FEET AS MEASURED ALONG THE ARC OF SAID CURVE TO A POINT OF TANGENCY; THENCE CONTINUING NORTHWESTWARDLY (BY AN INTERIOR ANGLE OF 177 DEGREES 07 MINUTES AS MEASURED FROM THE CHORD) ALONG THE NORTHERLY RIGHT OF WAY LINE OF THE SOUTHERN RAILWAY 116 FEET TO AN INTERSECTION WITH THE EAST LINE OF MANSFIELD STREET; THENCE NORTHWARDLY ALONG THE EAST LINE OF MANSFIELD STREET BY AN INTERIOR ANGLE OF 133 DEGREES 06 MINUTES A DISTANCE OF 50.23 FEET TO A POINT THAT IS 2.5 FEET SOUTH OF THE NORTHWEST CORNER OF LOT 42 OF THE

WILLIAMS AVENUE COLORED SUBDIVISION; THENCE EASTWARDLY ON A LINE 2.5 FEET SOUTHWARDLY FROM AND PARALLEL WITH THE NORTH LINE OF LOT 42 BY AN INTERIOR ANGLE OF 90 DEGREES 46 MINUTES A DISTANCE OF 121 FEET TO A POINT IN THE EAST LINE OF THE WILLIAMS AVENUE COLORED SUBDIVISION; THENCE NORTHWARDLY ALONG THE EAST LINE OF SAID SUBDIVISION BY AN INTERIOR ANGLE OF 269 DEGREES 14 MINUTES AND RUNNING PARALLEL WITH MANSFIELD STREET 410.5 FEET TO THE POINT OF BEGINNING.

EXCEPTED FROM THE CONVEYANCE OF THE ABOVE IDENTIFIED PROPERTY IS THE FOLLOWING PROPERTY MORE PARTICULARLY DESCRIBED AS FOLLOWS:

COMMENCING AT A POINT IN THE SOUTH LINE OF WILLIAMS AVENUE AT THE NORTHEAST CORNER OF SAID THE SOUTHERN COTTON OIL CO., INC. TRACT, SAID POINT BEING 534 FEET EASTWARDLY FROM THE EAST LINE OF MANSFIELD STREET, THENCE SOUTHWARDLY ALONG THE EAST LINE OF SAID THE SOUTHERN COTTON OIL CO., INC. TRACT 235.73 FEET TO A CORNER OF THE SOUTHERN COTTON OIL CO., INC. TRACT; THENCE SOUTHEASTWARDLY BY AN INTERIOR ANGLE OF 231 DEGREES 44 MINUTES A DISTANCE OF 85.85 FEET TO THE BEGINNING POINT OF THE PARCEL HEREINAFTER DESCRIBED:

THENCE CONTINUING SOUTHEASTWARDLY ON THE LAST DESCRIBED BEARING 13.05 FEET TO A CORNER OF THE SOUTHERN COTTON OIL CO., INC. TRACT; THENCE SOUTHWESTWARDLY BY A RIGHT ANGLE AND CONTINUING ALONG THE LINE OF THE SOUTHERN COTTON OIL CO., INC. TRACT 136.13 FEET TO A CORNER OF SAID TRACT; THENCE NORTHWESTWARDLY BY AN INTERIOR ANGLE OF 91 DEGREES 49 MINUTES AND CONTINUING ALONG THE LINE OF SAID TRACT 95.72 FEET TO A CORNER OF SAID TRACT; THENCE LEAVING THE LINE OF SAID TRACT AND RUNNING NORTHEASTWARDLY BY A RIGHT ANGLE 92.14 FEET TO A POINT; THENCE SOUTHEASTWARDLY BY AN INTERIOR ANGLE OF 117 DEGREES 00 MINUTES A DISTANCE OF 97.64 FEET TO THE POINT OF BEGINNING.

ALSO LESS AND EXCEPT THAT PROPERTY ALREADY CONVEYED IN QUIT CLAIM DEED OF RECORD IN INSTRUMENT S5 1873 LABELED AS PARCELS 3, 11, 12 AND 13, IN THE REGISTER'S OFFICE, SHELBY COUNTY, TENNESSEE.

TRACT 2

COMMENCING AT A POINT IN THE SOUTH LINE OF WILLIAMS AVENUE AT THE NORTHEAST CORNER OF THE 6.36 ACRE TRACT CONVEYED TO THE SOUTHERN COTTON OIL CO., INC., PER DEED OF RECORD IN INSTRUMENT E7 8189, SAID POINT BEING 534 FEET EASTWARDLY FROM THE EAST LINE OF MANSFIELD STREET, THENCE SOUTHWARDLY ALONG THE EAST LINE OF SAID THE SOUTHERN COTTON OIL CO., INC., A TRACT 21.90 FEET TO THE BEGINNING POINT OF THE PARCEL HEREINAFTER DESCRIBED:

THENCE SOUTHWARDLY ALONG THE EAST LINE OF THE SOUTHERN COTTON OIL CO., INC., 213.83 FEET TO A CORNER OF SAID TRACT; THENCE SOUTHEASTWARDLY BY AN INTERIOR ANGLE OF 128 DEGREES 16 MINUTES CONTINUING ALONG THE EASTERLY LINE OF SAID TRACT, 85.85 FEET TO A POINT; THENCE LEAVING SAID EASTERLY LINE AND RUNNING EASTWARDLY BY AN INTERIOR ANGLE OF 151 DEGREES 11 MINUTES A DISTANCE OF 44.52 FEET TO A POINT; THENCE NORTHEASTWARDLY BY AN INTERIOR ANGLE OF 116 DEGREES 35 MINUTES A DISTANCE OF 144.16 FEET TO A POINT; THENCE NORTHWARDLY BY AN INTERIOR ANGLE OF 153 DEGREES 29 MINUTES A DISTANCE OF 144 FEET TO A POINT; THENCE WESTWARDLY BY AN INTERIOR ANGLE OF 84 DEGREES 37 MINUTES A DISTANCE OF 220.20 FEET TO THE POINT OF BEGINNING.

BEING THE SAME PROPERTY CONVEYED IN QUIT CLAIM DEED OF RECORD IN INSTRUMENT S5 1874, IN THE REGISTER'S OFFICE OF SHELBY COUNTY, TENNESSEE.

PARCEL XXVIII

LOT 1 AND THE WEST 42 FEET OF LOT 2, WILLIAMS AVENUE COLORED SUBDIVISION, AS SHOWN ON PLAT OF RECORD IN PLAT BOOK 7, PAGE 38, IN THE REGISTER'S OFFICE OF SHELBY COUNTY, TENNESSEE, AND BEING MORE PARTICULARLY DESCRIBED AS FOLLOWS: BEGINNING AT THE POINT OF INTERSECTION OF THE NORTH LINE OF WILLIAMS AVENUE WITH THE EAST LINE OF A CERTAIN ALLEY SHOWN ON SAID PLAT, AND RUNNING THENCE EAST WITH THE NORTH LINE OF WILLIAMS AVENUE 112 FEET TO A POINT; THENCE NORTH PARALLEL WITH THE EAST LINE OF SAID LOT 2, 97 ½ FEET TO THE SOUTH LINE OF AFORESAID ALLEY; THENCE SOUTHWESTWARDLY WITH SAID SOUTH LINE 146.9 FEET, MORE OR LESS, TO THE POINT OF BEGINNING.

BEING THE SAME PROPERTY CONVEYED IN WARRANTY DEED OF RECORD IN INSTRUMENT T1 3660, IN THE REGISTER'S OFFICE OF SHELBY COUNTY, TENNESSEE.

PARCEL XXIX

THE NORTH 40 FEET OT LOT 34, WILLIAMS AVENUE COLORED SUBDIVISION, AS SHOWN ON PLAT OF RECORD IN PLAT BOOK 7, PAGE 38, IN THE REGISTER'S OFFICE OF SHELBY COUNTY, TENNESSEE, BEING MORE PARTICULARLY DESCRIBED AS FOLLOWS: BEGINNING AT A POINT OF THE INTERSECTION OF EAST LINE OF SOUTH MANSFIELD STREET, WITH THE SOUTH LINE OF WILLIAMS AVENUE; THENCE SOUTH WITH THE EAST LINE OF SAID S. MANSFIELD STREET 40 FEET TO A POINT; THENCE EAST PARALLEL WITH WILLIAMS AVENUE 121 FEET; THENCE NORTH PARALLEL WITH S. MANSFIELD STREET 40 FEET; THENCE WEST WITH THE SAID SOUTH LINE OF WILLIAMS AVENUE 121 FEET TO THE POINT OF BEGINNING.

BEING THE SAME PROPERTY CONVEYED IN WARRANTY DEED OF RECORD IN INSTRUMENT U1 5850, IN THE REGISTER'S OFFICE OF SHELBY COUNTY, TENNESSEE.

PARCEL XXX

LOT 11, WILLIAMS AVENUE COLORED SUBDIVISION, AS SHOWN ON PLAT OF RECORD IN PLAT BOOK 7, PAGE 38 IN THE REGISTER'S OFFICE OF SHELBY COUNTY, TENNESSEE, TO WHICH PLAT REFERENCE IS HEREBY MADE FOR A MORE PARTICULAR DESCRIPTION OF SAID PROPERTY.

BEING THE SAME PROPERTY CONVEYED IN WARRANTY DEED OF RECORD IN INSTRUMENT U3 1310, IN THE REGISTER'S OFFICE OF SHELBY COUNTY, TENNESSEE.

PARCEL XXXI

PARTS OF LOTS 31 AND 32, WILLIAMS AVENUE COLORED SUBDIVISION, IN THE CITY OF MEMPHIS AS PER PLAT RECORDED IN PLAT BOOK 7, PAGE 38 IN THE REGISTER'S OFFICE SHELBY COUNTY, TENNESSEE: BEGINNING AT A POINT IN THE WEST LINE OF SOUTH MANSFIELD STREET 153 FEET NORTHWARDLY FROM THE NORTH LINE OF THE SOUTHERN RAILWAY 100 FOOT RIGHT OF WAY; THENCE NORTHWARDLY ALONG THE WEST LINE OF SOUTH MANSFIELD STREET 27 FEET TO A POINT IN THE SOUTH LINE OF THE BARTHOLOMEW LOT AS PER BOOK 1255 PAGE 613, IN THE REGISTER'S OFFICE SHELBY COUNTY, TENNESSEE, SAID POINT BEING 225 FEET SOUTHWARDLY FROM THE SOUTH LINE OF WILLIAMS AVENUE; THENCE WESTWARDLY ALONG SAID SOUTH LINE OF THE BARTHOLOMEW LOT AND PARALLEL TO WILLIAMS AVENUE 125 FEET TO A POINT IN THE EAST LINE OF LOT 26; THENCE SOUTHWARDLY ALONG SAID EAST LINE OF LOT 26 AND PARALLEL TO SOUTH MANSFIELD STREET 22.2 FEET TO A POINT IN THE NORTH LINE OF THE BUTLER LOT AS PER BOOK 1275, PAGE 609, IN THE SAID REGISTER'S OFFICE; THENCE EASTWARDLY ALONG SAID NORTH LINE OF THE BUTLER LOT 125.09 FEET TO THE POINT OF BEGINNING.

BEING THE SAME PROPERTY CONVEYED IN WARRANTY DEED OF RECORD IN INSTRUMENT US 4655, IN

THE REGISTER'S OFFICE OF SHELBY COUNTY, TENNESSEE.

PARCEL XXXII

PART OF LOTS 31 AND 32 OF THE WILLIAMS AVENUE COLORED SUBDIVISION, AS SHOWN ON PLAT OF RECORD IN PLAT BOOK 7, PAGE 38, IN THE REGISTER'S OFFICE OF SHELBY COUNTY, TENNESSEE, BEING MORE PARTICULARLY DESCRIBED AS FOLLOWS:

BEGINNING AT A POINT IN THE WEST LINE OF MANSFIELD STREET 153 FEET NORTH OF THE INTERSECTION OF THE WEST LINE OF MANSFIELD STREET AND THE NORTHERLY LINE OF SOUTHERN RAILWAY 100 FOOT RIGHT OF WAY; THENCE WESTWARDLY 125 FEET, MORE OR LESS, TO A POINT 2.8 FEET NORTH OF THE INTERSECTION OF THE NORTH LINE OF LOT 32 WITH THE EAST LINE OF LOT 26 OF SAID SUBDIVISION; THENCE SOUTH 39.3 FEET TO THE SOUTHERN RAILWAY RIGHT OF WAY; THENCE SOUTHEASTWARDLY ALONG SAID RIGHT OF WAY 18.5 FEET; THENCE EASTWARDLY 111.2 FEET; THENCE ALONG SAID WEST LINE OF MANSFIELD STREET 48 FEET TO THE POINT OF BEGINNING.

BEING THE SAME PROPERTY CONVEYED IN WARRANTY DEED OF RECORD IN INSTRUMENT U9 2854, IN THE REGISTER'S OFFICE OF SHELBY COUNTY, TENNESSEE.

PARCEL XXXIII

THE WEST 76.7 FEET OF LOT 20, WILLIAMS AVENUE COLORED SUBDIVISION, AS SHOWN ON PLAT OF RECORD IN PLAT BOOK 7, PAGE 38 IN THE REGISTER'S OFFICE OF SHELBY COUNTY, TENNESSEE, TO WHICH PLAT REFERENCE IS HEREBY MADE FOR A MORE PARTICULAR DESCRIPTION OF SAID PROPERTY.

BEING THE SAME PROPERTY CONVEYED IN WARRANTY DEED OF RECORD IN INSTRUMENT V3 8818, IN THE REGISTER'S OFFICE OF SHELBY COUNTY, TENNESSEE.

PARCEL XXXIV

PART OF LOTS 25 AND 26 OF THE WILLIAMS AVENUE COLORED SUBDIVISION, AS SHOWN ON PLAT OF RECORD IN PLAT BOOK 7, PAGE 38, IN THE REGISTER'S OFFICE OF SHELBY COUNTY, TENNESSEE, AND BEING MORE PARTICULARLY DESCRIBED AS FOLLOWS:

BEGINNING AT A STAKE IN THE NORTH LINE OF THE RIGHT OF WAY OF THE SOUTHERN RAILWAY COMPANY, 241.2 FEET EASTWARDLY FROM THE INTERSECTION OF THE SOUTH LINE OF WILLIAMS AVENUE WITH THE NORTH RIGHT OF WAY LINE OF THE SOUTHERN RAILWAY COMPANY; THENCE NORTHEASTWARDLY WITH THE FENCE AT RIGHT ANGLES TO THE SOUTHERN RAILWAY COMPANY RIGHT OF WAY, 86 FEET TO A POINT IN THE SOUTH LINE OF LOT 24, SAID SUBDIVISION; THENCE EASTWARDLY WITH SAID SOUTH LINE 45 FEET TO A POINT WHICH IS THE NORTHEAST CORNER OF LOT 25, SAID SUBDIVISION; THENCE SOUTHWESTWARDLY WITH A FENCE 118 FEET TO A POINT IN THE NORTH LINE OF THE SOUTHERN RAILWAY COMPANY RIGHT OF WAY; THENCE WESTWARDLY ALONG SAID NORTH RIGHT OF WAY LINE A DISTANCE OF 50 FEET TO THE POINT OF BEGINNING. BEING THE SAME PROPERTY CONVEYED IN WARRANTY DEED OF RECORD IN INSTRUMENT V9 2307, IN THE REGISTER'S OFFICE OF SHELBY COUNTY, TENNESSEE

PARCEL XXXV

THE SOUTH 25 FEET OF LOT 35, WILLIAMS AVENUE COLORED SUBDIVISION, AS SHOWN ON PLAT OF

RECORD IN PLAT BOOK 7, PAGE 38 IN THE REGISTER'S OFFICE OF SHELBY COUNTY, TENNESSEE, TO WHICH PLAT REFERENCE IS HEREBY MADE FOR A MORE PARTICULAR OF SAID PROPERTY. BEING THE SAME PROPERTY CONVEYED IN WARRANTY DEED OF RECORD IN INSTRUMENT V9 9808, IN THE REGISTER'S OFFICE OF SHELBY COUNTY, TENNESSEE.

PARCEL XXXVI

PART OF LOTS 25 AND 26 OF THE WILLIAMS AVENUE COLORED SUBDIVISION, AS SHOWN ON PLAT OF RECORD IN PLAT BOOK 7, PAGE 38, IN THE REGISTER'S OFFICE OF SHELBY COUNTY, TENNESSEE, AND BEING MORE PARTICULARLY DESCRIBED AS FOLLOWS:

BEGINNING AT A POINT IN THE NORTH LINE OF THE RIGHT OF WAY OF THE SOUTHERN RAILROAD, SAID POINT BEING 291.2 FEET SOUTHEASTWARDLY FROM THE POINT OF INTERSECTION OF THE NORTH LINE OF THE SOUTHERN RAILROAD RIGHT OF WAY AND THE SOUTH LINE OF WILLIAMS AVENUE, AND BEING THE SOUTHEAST CORNER OF THE PROPERTY CONVEYED TO ROBINSON BY WARRANTY DEED OF RECORD IN BOOK 810, PAGE 373, SAID REGISTER'S OFFICE; THENCE SOUTHEASTWARDLY ALONG THE NORTH LINE OF THE SOUTHERN RAILROAD RIGHT OF WAY 90.7 FEET TO THE SOUTHEAST CORNER OF LOT 26 OF SAID SUBDIVISION; THENCE NORTHWARDLY ALONG THE EAST LINE OF LOTS 26 AND 25 A DISTANCE OF 165 FEET TO THE NORTHEAST CORNER OF LOT 25; THENCE SOUTHWESTWARDLY 118 FEET, MORE OR LESS, TO THE POINT OF BEGINNING.

BEING THE SAME PROPERTY CONVEYED IN WARRANTY DEED OF RECORD IN INSTRUMENT W4 4935, IN THE REGISTER'S OFFICE OF SHELBY COUNTY, TENNESSEE.

PARCEL XXXVII

THE NORTH 35 FEET OF LOT 40 OF THE WILLIAMS AVENUE COLORED SUBDIVISION, AS SHOWN BY PLAT OF RECORD IN PLAT BOOK 7, PAGE 38, IN THE REGISTER'S OFFICE OF SHELBY COUNTY, TENNESSEE, MORE PARTICULARLY DESCRIBED AS FOLLOWS:

BEGINNING IN THE EAST LINE OF MANSFIELD STREET 300 FEET SOUTH OF THE SOUTH LINE OF WILLIAMS AVENUE; THENCE SOUTHWARDLY WITH THE EAST LINE OF MANSFIELD STREET 35 FEET; THENCE EASTWARDLY PARALLEL WITH THE SOUTH LINE OF WILLIAMS AVENUE 108 FEET, MORE OR LESS; THENCE NORTHWARDLY PARALLEL WITH MANSFIELD STREET 35 FEET; THENCE WESTWARDLY 108 FEET MORE OR LESS TO THE POINT OF BEGINNING.

BEING THE SAME PROPERTY CONVEYED IN WARRANTY DEED OF RECORD IN INSTRUMENT Z3 4557, IN THE REGISTER'S OFFICE OF SHELBY COUNTY, TENNESSEE.

PARCEL XXXVIII

THE EAST 20 FEET OF LOT 21 AND THE WEST 15 FEET OF LOT 22 OF THE WILLIAMS AVENUE SUBDIVISION AS RECORDED IN PLAT BOOK 7, PAGE 38, IN THE OFFICE OF THE REGISTER OF SHELBY COUNTY, TENNESSEE. FRONTING 35 FEET ON THE SOUTH SIDE OF WILLIAMS AVENUE BY A DEPTH BETWEEN PARALLEL LINES OF 125 FEET MORE OR LESS.

BEING THE SAME PROPERTY CONVEYED IN WARRANTY DEED OF RECORD IN INSTRUMENT Z4 3183, IN THE REGISTER'S OFFICE OF SHELBY COUNTY, TENNESSEE.

PARCEL XXXIX

BEGINNING AT THE INTERSECTION OF THE WEST RIGHT OF WAY LINE OF MANSFIELD STREET (50' WIDE) AND THE SOUTH RIGHT OF WAY LINE OF WILLIAMS AVENUE (40' WIDE); THENCE ALONG THE SOUTH RIGHT OF WAY LINE OF WILLIAMS AVENUE N 89 DEG. 59 MIN. 19 SEC. E A DISTANCE OF 50

FEET TO THE EAST RIGHT OF WAY LINE OF MANSFIELD STREET; THENCE ALONG SAID EAST RIGHT OF WAY LINE S 00 DEG. 46 MIN. 19 SEC. W A DISTANCE OF 452.73 FEET TO THE INTERSECTIONS OF SAID EAST RIGHT OF WAY LINE AND THE NORTHEAST RIGHT OF WAY LINE OF THE SOUTHERN RAILROAD (100' WIDE); THENCE ALONG SAID NORTHEAST RIGHT OF WAY LINE N 46 DEG. 07 MIN. 07 SEC. W A DISTANCE OF 68.49 FEET TO THE INTERSECTION OF THE SAID NORTHEAST RIGHT OF WAY LINE AND THE WEST RIGHT OF WAY LINE OF MANSFIELD STREET; THENCE ALONG SAID WEST RIGHT OF WAY LINE N 00 DEG. 46 MIN. 19 SEC. E A DISTANCE OF 405.24 FEET TO THE POINT OF BEGINNING.

BEING THE SAME PROPERTY CONVEYED IN QUIT CLAIM DEED OF RECORD IN INSTRUMENT BV 7234, IN THE REGISTER'S OFFICE OF SHELBY COUNTY, TENNESSEE.

PARCEL XL

BEGINNING AT THE INTERSECTION OF THE SOUTH LINE OF WILLIAMS AVENUE (40' WIDE) AND THE NORTHEAST RIGHT OF WAY LINE OF THE SOUTHERN RAILROAD (100' WIDE); THENCE N 32 DEG. 33 MIN. 14 SEC. E A DISTANCE OF 75.46 FEET TO THE INTERSECTION OF THE NORTH RIGHT OF WAY LINE OF WILLIAMS AVENUE AND THE EAST RIGHT OF WAY LINE OF AN ALLEY (CURRAN STREET) (20' WIDE); THENCE ALONG SAID NORTH RIGHT OF WAY LINE N 89 DEG. 59 MIN. 19 SEC. E A DISTANCE OF 970 FEET TO THE EAST LINE OF THE WILLIAMS AVENUE SUBDIVISION AS RECORDED IN PLAT BOOK 7, PAGE 38 (SCRO); THENCE S 00 DEG. 37 MIN. 41 SEC. E A DISTANCE OF 32 FEET TO A POINT IN THE SOUTH RIGHT OF WAY LINE OF WILLIAMS AVENUE (32' WIDE); THENCE ALONG SAID SOUTH RIGHT OF WAY LINE OF WILLIAMS AVENUE S 89 DEG. 59 MIN. 19 SEC. W A DISTANCE OF 437.66 FEET; THENCE S 00 DEG. 46 MIN. 19 SEC. W A DISTANCE OF 8 FEET TO THE SOUTH RIGHT OF WAY LINE OF WILLIAMS AVENUE (40' WIDE); THENCE ALONG SAID SOUTH RIGHT OF WAY LINE OF WILLIAMS AVENUE S 89 DEG. 59 MIN. 19 SEC. W A DISTANCE OF 529.73 FEET TO A POINT; THENCE CONTINUING ALONG SAID SOUTH RIGHT OF WAY LINE OF WILLIAMS AVENUE ALONG A CURVE TO THE LEFT HAVING A RADIUS OF 45 FEET AN ARC DISTANCE OF 33.04 FEET TO A POINT; THENCE CONTINUING S 47 DEG. 55 MIN. 21 SEC. W A DISTANCE OF 17.92 FEET TO THE POINT OF BEGINNING. BEING THE SAME PROPERTY CONVEYED IN WARRANTY DEED OF RECORD IN INSTRUMENT CD 4980, IN THE REGISTER'S OFFICE OF SHELBY COUNTY, TENNESSEE.

PARCEL XLI

THE EAST 35 FEET OF LOT 22 OF THE WILLIAMS AVENUE COLORED SUBDIVISION RECORDED IN PLAT BOOK 7, PAGE 38, OF THE REGISTER'S OFFICE, SHELBY COUNTY, TENNESSEE, AND FURTHER DESCRIBED AS FOLLOWS:

BEGINNING AT A POINT ON THE SOUTH SIDE OF WILLIAMS AVENUE 225 FEET WEST OF THE WEST LINE OF MANSFIELD STREET; THENCE RUNNING WEST WITH THE SAID SOUTH LINE OF WILLIAMS AVENUE 35 FEET; THENCE SOUTH AND PARALLEL WITH MANSFIELD STREET 125 FEET; THENCE EAST AND PARALLEL WITH WILLIAMS AVENUE 35 FEET; THENCE NORTH AND PARALLEL WITH MANSFIELD STREET 125 FEET TO THE POINT OF BEGINNING.

BEING THE SAME PROPERTY VESTED TO CONAGRA FOODS PACKAGED FOOD, LLC, BY FINAL ORDER QUIETING TITLE AND REFORMING DEED OF RECORD IN INSTRUMENT 18090795, IN THE REGISTER'S OFFICE OF SHELBY COUNTY, TENNESSEE.

Also described according to a survey prepared by Commercial Due Diligence Services dated February 16, 2017, last revised December 20, 2018, project No. 17-01-0222 as follows:

A PARCEL OF LAND SITUATED AT KANSAS CITY JUNCTION, NEAR THE CITY OF MEMPHIS, SHELBY COUNTY, TENNESSEE BEING MORE PARTICULARLY DESCRIBED AS FOLLOWS:

BEGINNING AT A 1/2" REBAR FOUND AT THE MOST NORTHERLY, NORTHWEST CORNER OF LOT 2, WILLIAMS AVENUE COLORED SUBDIVISION AS SHOWN ON PLAT OF RECORD IN PLAT BOOK 7, PAGE 38, IN THE REGISTER'S OFFICE OF SHELBY COUNTY, TENNESSEE, SAID CORNER BEING LOCATED ON THE SOUTHEASTERLY LINE OF A 20 FOOT WIDE ALLEY AS SHOWN ON SAID PLAT; THENCE S85°29'52"E WITH THE NORTH LINE OF SAID SUBDIVISION AND EXTENDING FOR A TOTAL DISTANCE OF 1404.50 FEET TO AN OLD RAILROAD IRON SET IN CONCRETE AT THE NORTHWEST CORNER OF THE TRACT CONVEYED TO THE UNION RAILWAY COMPANY BY DEED OF RECORD IN BOOK 364, PAGE 9; THENCE S04°15'08"W ALONG THE WEST LINE OF SAID UNION RAILWAY COMPANY TRACT FOR A DISTANCE OF 672.10 FEET TO AN INTERSECTION WITH THE NORTHWEST LINE OF THE 66 FT. WIDE STRIP OF LAND CONVEYED TO THE UNION RAILWAY COMPANY BY DEED OF RECORD IN BOOK 318, PAGE 463; THENCE S29°11'08"W ALONG THE NORTHWEST LINE OF SAID 66 FT. WIDE STRIP FOR A DISTANCE OF 642,00 FEET TO AN INTERSECTION WITH THE NORTHEASTERLY LINE OF THE SOUTHERN RAILWAY RIGHT OF WAY (100 FEET WIDE); THENCE NORTHWESTWARDLY WITH THE NORTHEASTERLY LINE OF SAID RAILWAY RIGHT OF WAY, 524.61 FEET WITH THE ARC OF A CURVE TO THE RIGHT HAVING A RADIUS OF 3769,83 FEET AND A CHORD BEARING AND DISTANCE OF N51°31'52"W, 524.19 FEET; THENCE CONTINUING NORTHWESTWARDLY WITH SAID RAILWAY RIGHT OF WAY, 406.18 FEET WITH THE ARC OF A CURVE TO THE RIGHT HAVING A RADIUS OF 3769.83 FEET AND A CHORD BEARING AND DISTANCE OF N44°33'57"W, 405.98 FEET; THENCE CONTINUING WITH SAID RAILWAY RIGHT OF WAY N41°04'43"W A DISTANCE OF 767.17 FEET TO THE INTERSECTION OF THE SOUTHERLY LINE OF WILLIAMS AVENUE (40 FEET WIDE) AND THE NORTHEASTERLY RIGHT OF WAY LINE OF SAID SOUTHERN RAILROAD (100 FEET WIDE); THENCE N37°36'05"E A DISTANCE OF 75.46 FEET TO THE INTERSECTION OF THE NORTH RIGHT OF WAY LINE OF WILLIAMS AVENUE AND THE SOUTHEASTERLY RIGHT OF WAY LINE OF AN ALLEY (CURRAN STREET-20 FEET WIDE); THENCE WITH THE SOUTHEASTERLY RIGHT OF WAY LINE OF SAID ALLEY, N52°58'11"E A DISTANCE OF 145.42 FEET TO THE POINT OF BEGINNING.

True Copy Certification

I, James R. Olome C, do hereby make oath that I am a	
licensed attorney and/or the custodian of the electronic version of the attached document	
tendered for registration herewith and that this is a true and correct copy of the original	
document executed and authenticated according to law.	
Ines Keldone Cr	
Signature	
State of Nebruska	
County of Daylos	
Personally appeared before me, [Name of Notary], a notary public for this county and state, [name of person making certification] who acknowledges that this certification of an electronic document is true and correct and whose signature I have witnessed.	
salme (roden	
GENERAL NOTARY - State of Nebraska DEBRA J. SAXTON Notary's Signature My Comm. Exp. January 30, 2020	
My Commission Expires: Notary' Seal (if on paper)	

City Hall - 125 N. Main Street, Suite 468 - Memphis, Tennessee 38103 - (901) 636-6619

May 10, 2024

SR Consulting, LLC 5909 Shelby Oaks Drive, Suite 200 Memphis, TN 38134

Sent via electronic mail to: cindy.reaves@srce-memphis.com

Case Number: Z 2024-004

LUCB Recommendation: Approval

Dear applicant,

On Thursday, May 9, 2024, the Memphis and Shelby County Land Use Control Board recommended *approval* of your rezoning application located at 1351 Williams Ave to be included in the Heavy Industrial (IH) Zoning District.

This application will be forwarded, for final action, to the Council of the City of Memphis. Ordinances appear on three consecutive Council Agendas with the third one being the Public Hearing. The Council will review your application in a committee meeting prior to voting on it in a public hearing. The applicant or the applicant's representative(s) shall be in attendance at all meetings and hearings.

It is the applicant's responsibility to contact the City Council Records Office to determine when the application is scheduled to be heard at committee and in public session. The City Council Records Office may be reached at (901) 636-6792.

If for some reason you choose to withdraw your application, a letter should be mailed to the Land Use and Development Services Department of the Division of Planning and Development at the address provided above or emailed to the address provided below.

If you have questions regarding this matter, please feel free to contact me at (901) 636-6619 or via email at chloe.christion@memphistn.gov.

Respectfully,

Chloe Christion

Chlor Christian

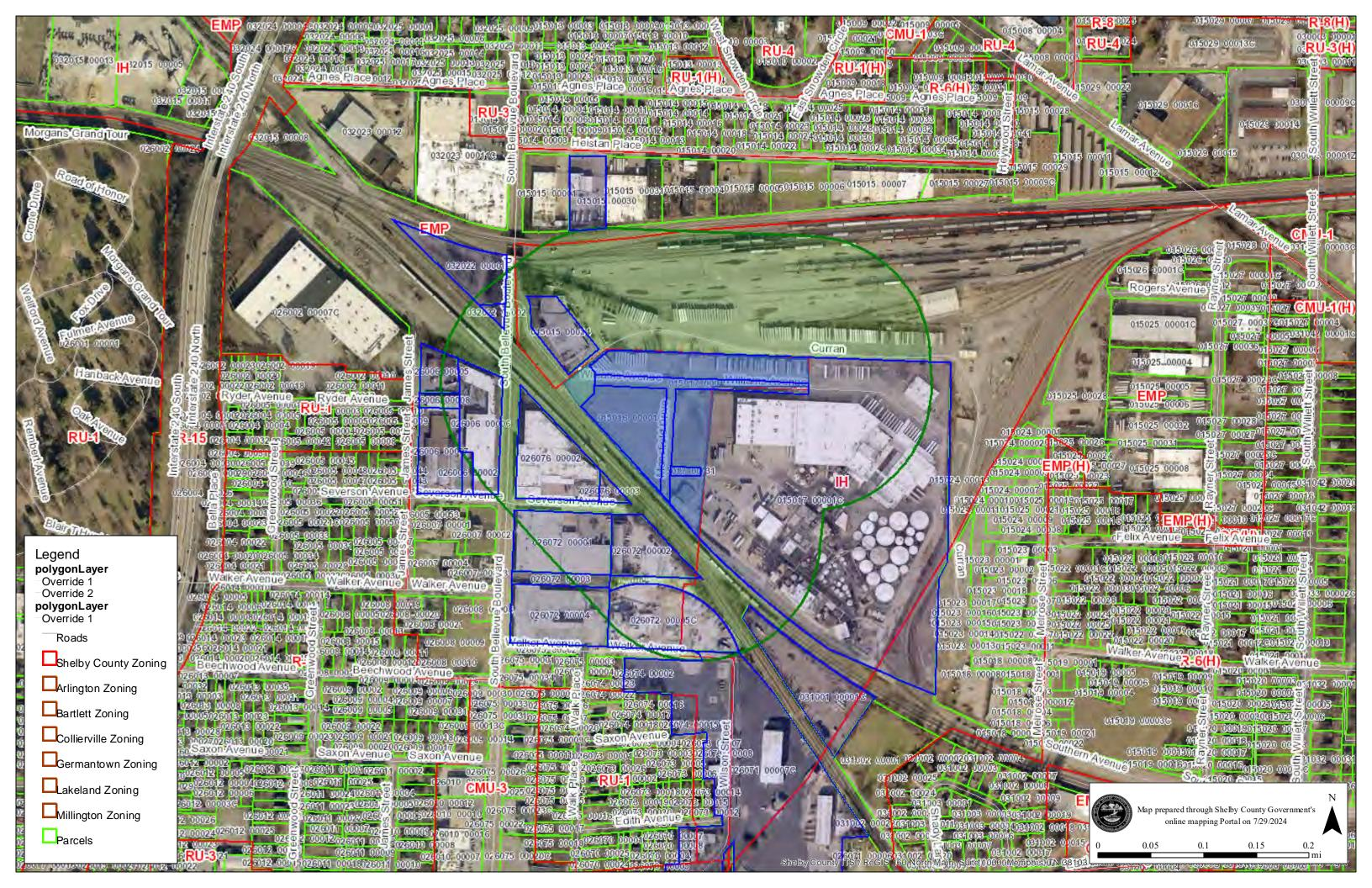
Letter to Applicant Z 2024-004

Planner I Land Use and Development Services Division of Planning and Development

Cc: Melanie Jones, SR Consulting LLC Erik Bute, FWS Industrial Projects USA File

NOTICE OF PUBLIC HEARING ON PROPOSED AMENDMENT TO THE ZONING MAP OF THE CITY OF MEMPHIS

Chambers, First Floor, C	Public Hearing will be held by the City Council of the City of Memphis in the Council ity Hall, 125 North Main Street, Memphis, Tennessee 38103 on Tuesday, 30 P.M., in the matter of amending the Zoning Map of the City of Memphis, being
Chapter 28, Article IV of the	Code of Ordinances, City of Memphis, Tennessee, as amended, as follows:
CASE NUMBER:	Z 2024-004
LOCATION:	1351 Williams Avenue
COUNCIL DISTRICTS:	District 6 and Super District 9 – Positions 1, 2, and 3
OWNER/APPLICANT:	Richardson Oilseed Products US Limited
REPRESENTATIVE:	Cindy Reaves, SRC Consulting
REQUEST:	Rezoning of +/-6.2 acres from Employment (EMP) to Heavy Industrial (IH)
RECOMMENDATIONS:	
Memphis and Shelby County	Division of Planning and Development: Approval
Memphis and Shelby County	Land Use Control Board: Approval
P.M. the City Council of the North Main Street, Memphi changes; such remonstrance' and there you will be present This case will also be heard	E, you will take notice that on Tuesday,
THIS THE	,
ATTEST:	JB SMILEY, JR. CHAIRMAN OF COUNCIL
CRYSTAL GIVENS CITY COMPTROLLER TO BE PUBLISHED:	



CHARNG LLC 1979 FELIX AVE # MEMPHIS TN 38104

RICHARDSON OILSEED PRODUCTS US LIMITED BUZZI READY MIX LLC 2800 ONE LOMBARD PL # WINNIPEG MB

1029 JOHN A DENIE DR # MEMPHIS TN 38134

PO BOX 40406 # MEMPHIS TN 38174

KNIGHT JACK G AND GENE E WILSON PINNACLE TOWER ACQUISITION LLC 4017 WASHINGTON RD #353 MCMURRAY PA 15317

HECHINGER RICHARD A 830 S BELLEVUE BLVD # MEMPHIS TN 38104

RICHARDSON OILSEED PRODUCTS US LIMITED 2800 ONE LOMBARD PL # WINNIPEG MB

RICHARDSON OILSEED PRODUCTS US LIMITED 2800 ONE LOMBARD PL # WINNIPEG MB

P O BOX 40406 # MEMPHIS TN 38174

KNIGHT JACK AND GENE WILSON KNIGHT JACK AND GENE WILSON PO BOX 40406 # MEMPHIS TN 38174

KNIGHT JACK G AND GENE E WILSON PO BOX 40406 # MEMPHIS TN 38174

RICHARDSON OILSEED PRODUCTS US LIMITED 2800 ONE LOMBARD PL # WINNIPEG MB

ROBERTS FAMILY COMPANIES INC P.O BOX 771385 # MEMPHIS TN 38177

SHELBY COUNTY TENNESSEE 584 ADAMS AVE # MEMPHIS TN 38103

ADVANCE MEMPHIS PO BOX 2201 # MEMPHIS TN 38101

SOUTHERN MAINTENANCE LLC 1267 SEVERSON AVE # MEMPHIS TN 38106

UNION RAILWAY COMPANY 1400 DOUGLAS ST # OMAHA NE 68179

BNSF RAILWAY COMPANY P O BOX 961089 # FORT WORTH TX 76161

CITY OF MEMPHIS GENERAL DELIVERY # MEMPHIS TN 38101

SOUTH MEMPHIS ALLIANCE INC 1048 S BELLEVUE BLVD # MEMPHIS TN 38103

SHIBEROU ERMYIAS 1788 MADISON AVE # MEMPHIS TN 38104

WASTE CONNECTIONS OF TENNESSEE INC 3 WATERWAY SQUARE WAY #110 THE WOODLANDS TX 77380

CITY OF MEMPHIS COUNCIL AGENDA CHECK OFF SHEET

Planning & Development ONE ORIGINAL ONLY STAPLED | **DIVISION |TO DOCUMENTS| Planning & Zoning COMMITTEE:** 08/06/2024 DATE **PUBLIC SESSION:** 08/20/2024 **DATE** ITEM (CHECK ONE) RESOLUTION X REQUEST FOR PUBLIC HEARING ORDINANCE **ITEM CAPTION:** Zoning ordinance amending Ordinance No. 5367 of Code of Ordinance, City of Memphis, Tennessee, adopted on August 10, 2010, as amended, known as the Memphis and Shelby County Unified Development code, to authorize a zoning use district reclassification for land located on the east side of Elvis Presley Boulevard, +/-208 feet north of Commercial Parkway. By taking the land out of the Residential Single-Family - 15 (R-15) Use District and including it in the Commercial Mixed Use - 1 (CMU-1) District, known as case number Z 2024 - 006Z 2024 - 006**CASE NUMBER:** LOCATION: 3230 Commercial Parkway **COUNCIL DISTRICTS:** District 3 **OWNER/APPLICANT:** Yaaqob Al Shugga **REPRESENTATIVES:** David Bray, The Bray Firm Rezoning of +/-20, 265 square feet from Residential Single-Family - 15 (R-15) to Commercial Mixed Use - 1 **REQUEST:** (CMU-1) located at 3230 Commercial Parkway The Division of Planning and Development recommended Approval **RECOMMENDATION:** The Land Use Control Board recommended Approval RECOMMENDED COUNCIL ACTION: Public Hearing Required Set date for first reading – August 06, 2024 Second reading – August 20, 2024 Third reading – September 10, 2024 **PRIOR ACTION ON ITEM:** APPROVAL - (1) APPROVED (2) DENIED 07/11/2024 DATE (1) Land Use Control Board ORGANIZATION - (1) BOARD / COMMISSION (2) GOV'T. ENTITY (3) COUNCIL COMMITTEE **FUNDING:** REQUIRES CITY EXPENDITURE - (1) YES (2) NO AMOUNT OF EXPENDITURE REVENUE TO BE RECEIVED SOURCE AND AMOUNT OF FUNDS **OPERATING BUDGET** CIP PROJECT # FEDERAL/STATE/OTHER ADMINISTRATIVE APPROVAL: **DATE POSITION** PLANNER I DEPUTY ADMINISTRATOR Broth Regadore July 29, 2024 ADMINISTRATOR DIRECTOR (JOINT APPROVAL) COMPTROLLER FINANCE DIRECTOR CITY ATTORNEY

CHIEF ADMINISTRATIVE OFFICER

COMMITTEE CHAIRMAN



Memphis City Council Summary Sheet

Z 2024 - 006

ZONING ORDINANCE AMENDING ORDINANCE NO. 5367 OF CODE OF ORDINANCE, CITY OF MEMPHIS, TENNESSEE, ADOPTED ON AUGUST 10, 2010, AS AMENDED, KNOWN AS THE MEMPHIS AND SHELBY COUNTY UNIFIED DEVELOPMENT CODE, TO AUTHORIZE A ZONING USE DISTRICT RECLASSIFICATION FOR LAND LOCATED AT 3230 COMMERCIAL PARKWAY ON THE EAST SIDE OF ELVIS PRESLEY BOULEVARD, +/- 208 FEET NORTH OF COMMERCIAL PARKWAY ROAD. BY TAKING THE LAND OUT OF THE RESIDENTIAL SINGLE-FAMILY – 15 (R-15) USE DISTRICT AND INCLUDING IT IN THE COMMERCIAL MIXED USE – 1 (CMU-1) DISTRICT, KNOWN AS CASE NUMBER Z 2024 – 006

- Approval of this zoning district reclassification will be reflected on the Memphis and Shelby County Zoning Atlas; and
- No contracts are affected by this item; and
- No expenditure of funds/budget amendments are required by this item.

LAND USE CONTROL BOARD RECOMMENDATION

At its regular meeting on *Thursday, July 11, 2024* the Memphis and Shelby County Land Use Control Board held a public hearing on the following application:

CASE NUMBER: Z 2024 – 006

LOCATION: 3230 Commercial Parkway

COUNCIL DISTRICT(S): District 3, Super District 8 – Position 1, 2, 3

OWNER/APPLICANT: Yaaqob Al Shugga

REPRESENTATIVE: David Bray, The Bray Firm

REQUEST: Rezoning of +/-20, 265 acres from Residential Single-Family – 15 (R-

15) to Commercial Mixed Use - 1 (CMU-1)

The following spoke in support of the application: None

The following spoke in opposition of the application: None

The Land Use Control Board reviewed the application and the staff report. A motion was made and seconded to recommend approval of the application.

The motion passed by a unanimous vote of 9-0 on the consent agenda.

Respectfully,

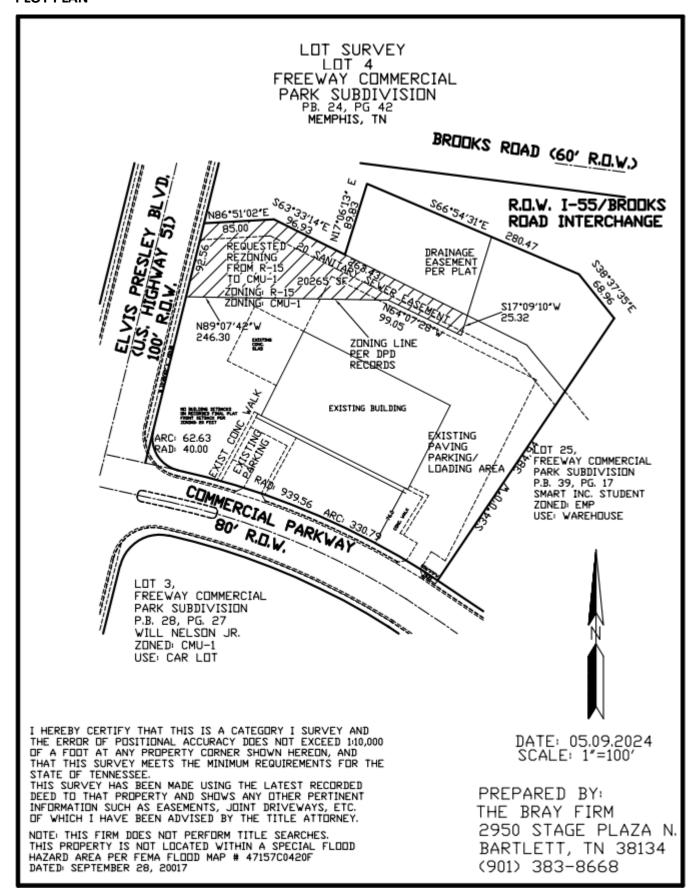
Alexis Longstreet

Planner I

Land Use and Development Services
Division of Planning and Development

Cc: Committee Members

File



ORDINANCE NO:	
---------------	--

ZONING ORDINANCE AMENDING ORDINANCE NO. 5367 OF CODE OF ORDINANCE, CITY OF MEMPHIS, TENNESSEE, ADOPTED ON AUGUST 10, 2010, AS AMENDED, KNOWN AS THE MEMPHIS AND SHELBY COUNTY UNIFIED DEVELOPMENT CODE, TO AUTHORIZE A ZONING USE DISTRICT RECLASSIFICATION FOR LAND LOCATED AT 3230 COMMERCIAL PARKWAY BY TAKING THE LAND OUT OF THE RESIDENTIAL SINGLE FAMILY – 15 (R-15) TO COMMERCIAL MIXED USE – 1 (CMU-1) USE DISTRICT, KNOWN AS CASE NUMBER Z 2024-006.

WHEREAS, a proposed amendment to the Memphis and Shelby County Unified Development Code, being Ordinance No. 5367 of the Code of Ordinances, City of Memphis, Tennessee, as amended, has been submitted to the Memphis and Shelby County Land Use Control Board for its recommendation, designated as **Case Number: Z 2024-006**; and

WHEREAS, the Memphis and Shelby County Land Use Control Board has filed its recommendation and the Division of Planning and Development has filed its report and recommendation with the Council of the City of Memphis; and

WHEREAS, the Council of the City of Memphis has reviewed the aforementioned amendment pursuant to Tennessee Code Annotated Section 13-4-202(B)(2)(B)(iii) and has determined that said amendment is consistent with the Memphis 3.0 General Plan; and

WHEREAS, the provisions of the Code of Ordinances, City of Memphis, Tennessee, as amended, relating to the proposed amendment, have been complied with.

NOW THEREFORE, BE IT ORDAINED, BY THE COUNCIL OF THE CITY OF MEMPHIS:

SECTION 1:

THAT, the Memphis and Shelby County Unified Development Code, Ordinance No. 5367 of the Code of Ordinances, City of Memphis, as amended, be and the same hereby is amended with respect to Use Districts, as follows:

BY TAKING THE FOLLOWING PROPERTY OUT OF THE RESIDENTIAL SINGLE FAMILY – 15 (R-15) TO COMMERCIAL MIXED USE – 1 (CMU-1) USE DISTRICT.

The following property located in the City of Memphis, Tennessee being more particularly described as follows:

Commencing at the intersection of the north line of Commercial Parkway (80-foot right of-way) and the east line of Elvis Presley Boulevard (U.S. Highway 51) (100-foot right of-way); then along the

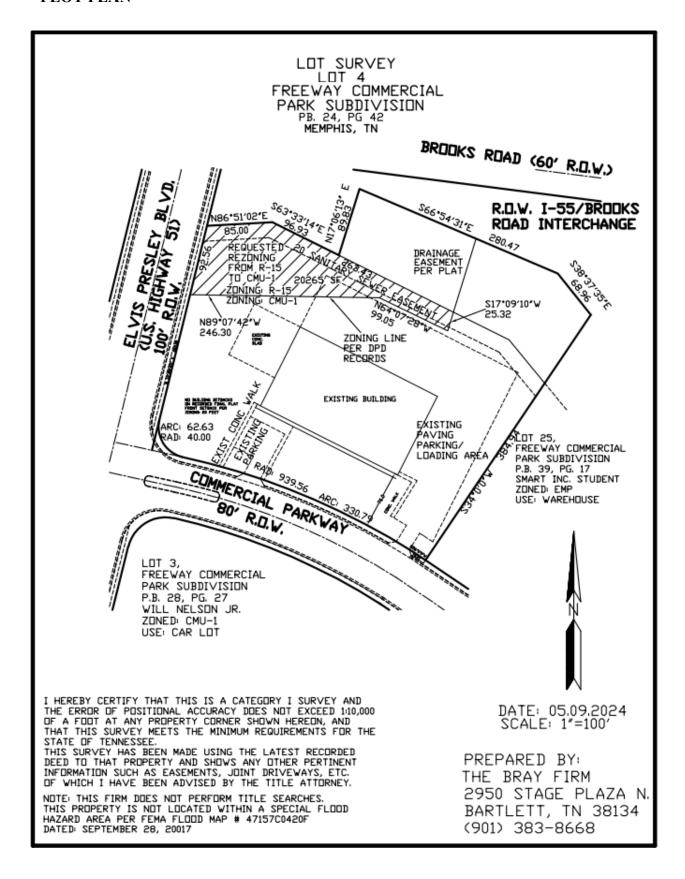
said east line of Elvis Presley North 13 degrees 49 minutes 45 seconds East a distance of 208.49 feet to the Point of Beginning; thence continuing along said east line North 13 degrees 49 minutes 45 seconds East a distance of 92.56 feet to a point; thence South 63 degrees 33 minutes 14 seconds East a distance of 263.43 feet to a point; thence south 17 degrees 9 minutes 10 seconds West a distance of 25.32 feet to a point; thence North 64 degrees 7 minutes 28 seconds West a distance of 99.05 feet to a point; thence North 89 degrees 7 minutes 42 seconds West a distance of 246.30 feet to the Point of Beginning and containing 20265 square feet of land, more or less.

SECTION 2:

THAT, the Zoning Administrator of the Division of Planning and Development be, and is hereby directed to make the necessary changes in the Official Use District Maps to conform to the changes herein made; that all official maps and records of the Memphis and Shelby County Land Use Control Board and the City of Memphis be, and they hereby are, amended and changed so as to show the aforementioned amendment of the said Zoning Ordinance.

SECTION 3:

THAT, this ordinance take effect from and after the date it shall have been passed by the Council, signed by the Chairman of the Council, certified and delivered to the Office of the Mayor in writing by the comptroller, and become effective as otherwise provided by law.



ATTEST:

- Division of Planning and Development

 Land Use and Development Services

 Office of Construction Enforcement **Shelby County Assessor**



AGENDA ITEM: 16 L.U.C.B. MEETING: July 11, 2024

CASE NUMBER: Z 2024 – 006

LOCATION: 3230 Commercial Parkway

COUNCIL DISTRICT: District 3

OWNER/APPLICANT: Yaaqob Al Shugaa

REPRESENTATIVE: David Bray, The Bray Firm

REQUEST: Rezoning from Residential Single Family -15 to Commercial Mixed Use -1.

EXISTING ZONING: Commercial Mixed Use – 1, Residential Single – Family – 15

CONCLUSIONS

- 1. The applicant is requesting rezoning of a +/- 20, 265 square feet portion of the +/- 3.78-acre lot.
- 2. The subject property is split zoned Commercial Mixed Use -1 (CMU-1) and the northwest portion of the parcel is zoned Residential Single Family -15 (R-15).
- 3. The applicant is requesting a zoning change of the portion zoned R-15 to CMU-1.

CONSISTENCY WITH MEMPHIS 3.0

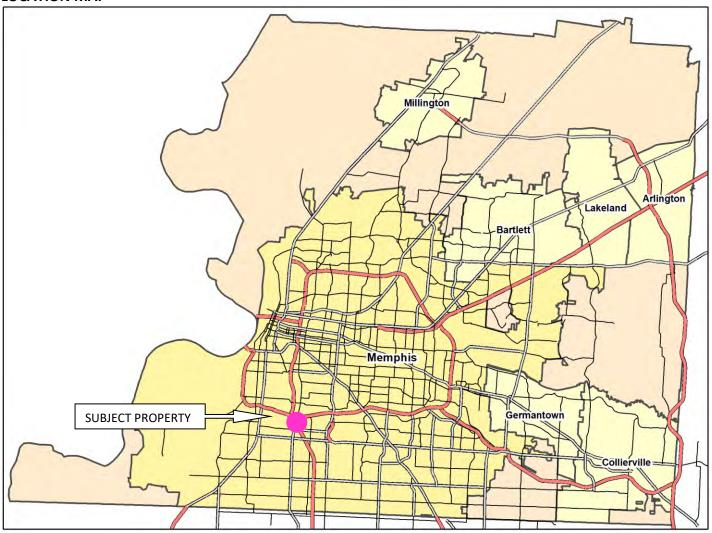
This proposal is consistent with the Memphis 3.0 General Plan per the land use decision criteria. See further analysis on page 15 - 16 of this report.

RECOMMENDATION:

Approval

Staff Writer: Alexis Longstreet E-mail: Alexis.longstreet@memphistn.gov

LOCATION MAP



Subject property located within the pink circle.

PUBLIC NOTICE VICINITY MAP



Subject property highlighted in yellow.

PUBLIC NOTICE DETAILS

In accordance with Sub-Section 9.3.4A of the Unified Development Code, a notice of public hearing is required to be mailed and signage posted. A total of 28 notices were mailed on May 13, 2024, see pages 25 - 26 of this report for a copy of said notice. Additionally, xx sign was posted at the subject property, see page xx of this report for a copy of the sign affidavit (awaiting copy of sign affidavit from property owner).

NEIGHBORHOOD MEETING

The meeting was held at 5:00 PM on Thursday, July 1, 2024, at Southbrook Mall, 1254 East Shelby Drive.

AERIAL



Subject property outlined in yellow. The northwest portion of this site is currently zoned R-15.

ZONING MAP




Subject area of proposed rezoning highlighted in yellow.

FEMA MAP



Subject area of proposed rezoning highlighted in yellow.

LAND USE MAP



Subject property indicated by a pink star

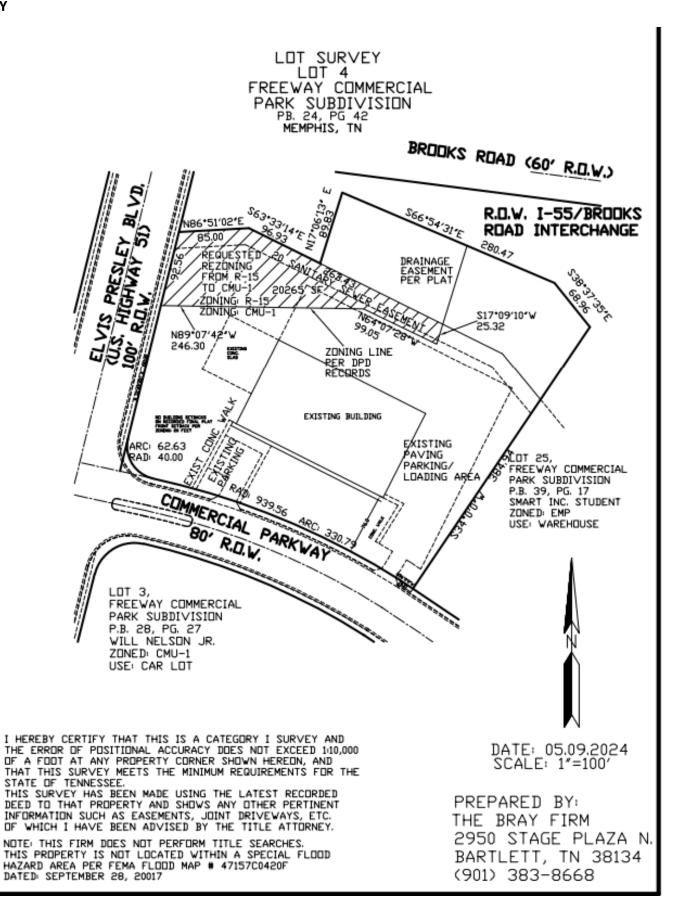
SITE PHOTOS





View of subject property from Commercial Parkway looking North.

SURVEY



LOT DESCRIPTION

Property Line Description
of
Part of Lot 4,
Freeway Commercial Park Subdivision
as recorded by
Plat Book 24, Page 42
in the
Shelby County Registers Office;
Property located in Memphis, Shelby County, Tennessee
and being more particularly described as follows:

Commencing at the intersection of the north line of Commercial Parkway (80-foot rightof-way) and the east line of Elvis Presley Boulevard (U.S. Highway 51) (100-foot rightof-way); then along the said east line of Elvis Presley North 13 degrees 49 minutes 45 seconds East a distance of 208.49 feet to the Point of Beginning; thence continuing along said east line North 13 degrees 49 minutes 45 seconds East a distance of 92.56 feet to a point; thence South 63 degrees 33 minutes 14 seconds East a distance of 263.43 feet to a a point; thence south 17 degrees 9 minutes 10 seconds West a distance of 25.32 feet to a point; thence North 64 degrees 7 minutes 28 seconds West a distance of 99.05 feet to a point; thence North 89 degrees 7 minutes 42 seconds West a distance of 246.30 feet to the Point of Beginning and containing 20265 square feet of land, more or less.

CASE REVIEW

Request

The request is a rezoning from Residential Single Family – 15 to Commercial Mixed Use – 1.

Approval Criteria

Staff agrees the approval criteria in regard special use permits as set out in Section 9.6.9 of the Unified Development Code are met.

9.5.7B Review Criteria

In making recommendations, the Land Use Control Board shall consider the following matters:

- 9.5.7B(2) Compatibility with the present zoning (including any residential corridor overlay district) and conforming uses of nearby property and with the character of the neighborhood;
- 9.5.7B(3) Suitability of the subject property for uses permitted by the current versus the proposed district;
- 9.5.7B(4) Whether the proposed change tends to improve the balance of uses, or meets a specific demand in the City or County; and
- 9.5.7B(5) The availability of adequate police services, fire services, school, road, park, wastewater treatment, water supply and stormwater drainage facilities for the proposed zoning.

Site Details

 Staff Report
 July 11, 2024

 Z 2024 – 006
 Page 13

Address:

3230 Commercial Parkway

Parcel ID: 078001 00001

Area:

+/- 3.78 acres

Description:

The subject property is located along Elvis Presley and located within the Whitehaven neighborhood. The property is split zoned CMU-1 and R-15. There is currently a warehouse located on the property that would remain. Per the Assessor's website, the principal structure on the site was built circa 1961 with a building area of +/- 8,000 square feet. The surrounding land uses are a mixture of commercial, industrial, institutional, and single-family and vacant lots. Additionally, this lot has two street frontages: one along Elvis Presley Boulevard and one along Commercial Parkway.

Analysis

The applicant is proposing a rezoning of \pm 20,265 square feet of the subject property that is included in the Residential Single – Family – 15 zoning district to Commercial Mixed Use – 1. The surrounding areas support the rezoning proposal as majority of the surrounding areas have land designations of similar intensities.

RECOMMENDATION

Staff recommends approval.

July 11, 2024 Page 14

DEPARTMENTAL COMMENTS

The following comments were provided by agencies to which this application was referred:

City Engineer:

1. Standard Public Improvement Contract or Right-Of-Way Permit as required in Section 5.5.5 of the Unified Development Code.

Sewers:

- 2. The sewer capacity will not be determined until the developer provide the proposed discharge to the Engineering Div/Sewer Design Dept. to check the capacity of the existing system. Drainage:
- 3. A grading and drainage plan for the site shall be submitted to the City Engineer for review and approval prior to recording of the final plat.
- 4. Drainage improvements, including possible on-site detention, shall be provided under a Standard Subdivision contract in accordance with Unified Development Code and the City of Memphis/Shelby County Storm Water Management Manual.
- 5. Drainage data for assessment of on-site detention requirements shall be submitted to the City Engineer.
- 6. The following note shall be placed on the final plat of any development requiring on-site storm water detention facilities: The areas denoted by "Reserved for Storm Water Detention" shall not be used as a building site or filled without first obtaining written permission from the City and/or County Engineer. The storm water detention systems located in these areas, except for those parts located in a public drainage easement, shall be owned and maintained by the property owner and/or property owners' association. Such maintenance shall be performed so as to ensure that the system operates in accordance with the approved plan on file in the City and/or County Engineer's Office. Such maintenance shall include, but not be limited to removal of sedimentation, fallen objects, debris and trash, mowing, outlet cleaning, and repair of drainage structures.
- 7. The developer should be aware of his obligation under 40 CFR 122.26(b)(14) and TCA 69-3-101 et. seq. to submit a Notice of Intent (NOI) to the Tennessee Division of Water Pollution Control to address the discharge of storm water associated with the clearing and grading activity on this site.
- 8. Development is greater than 1 acre and is located within a sensitive drainage basin.
- 9. No other utilities or services may occupy sanitary sewer easements in private drives and yards except for crossings.
- 10. All connections to the sewer shall be at manholes only.
- 11. All commons, open areas, lakes, drainage detention facilities, private streets, private sewers and private drainage systems shall be owned and maintained by a Property Owner's Association. A statement to this effect shall appear on the final plat.
- 12. Required landscaping shall not be placed on sewer or drainage easements.

City Fire Division: No comments received. **City Real Estate:** No comments received. **County Health Department:** No comments received. **Shelby County Schools:** No comments received. **Construction Code Enforcement:** No comments received. Memphis Light, Gas and Water: No comments received. Office of Sustainability and Resilience: No comments received. Office of Comprehensive Planning: See pages 15 - 16.

Comprehensive Planning Review of Memphis 3.0 Consistency

This summary is being produced in response to the following application to support the Land Use and Development Services department in their recommendation: <u>Z 2024-006 Whitehaven</u>

Site Address/Location: 3230 highway 51

Overlay District/Historic District/Flood Zone: Located in a 0.2% Annual Flood Hazard Zone, but not in an

Overlay District or Historic District

Future Land Use Designation: Low Intensity Commercial and Services (CSL)

Street Type: Parkway

The applicant is requesting rezoning of a portion of the lot from R-15 to CMU-1.

The following information about the land use designation can be found on pages 76 - 122:

1. Future Land Use Planning Map



Red polygon indicates the application site on the Future Land Use Map.

2. Land Use Description/Intent

Low Intensity Commercial and Service (CSL) areas are typically not associated with anchors. These areas may include neighborhood supporting commercial uses such as retail sales and services, offices, restaurants, funeral services, small-scale recreation, social service institutions, and occasional upper-story residential. Graphic portrayal of CSL is to the right.



"CSL" Form & Location Characteristics

Commercial and services uses, 1-4 stories height

"CSL" Zoning Notes

Generally compatible with the following zone districts: CMU-1 without frontage requirements, OG, SDBP in accordance with Form and characteristics listed above.

Existing, Adjacent Land Use and Zoning

Existing Land Use and Zoning: Commercial, CMU-1 and R-15

Adjacent Land Use and Zoning: Commercial, Industrial, Institutional, Office and Vacant; R-15, CMU-1 and EMP **Overall Compatibility:** This requested use is compatible with the future land use description/intent, form & location characteristics, zoning notes, and existing, adjacent land use and zoning.

3. Degree of Change Map



Red polygon denotes the proposed site on the Degree of Change Map. There is no Degree of Change.

- 4. Degree of Change Description: N/A
- 5. Objectives/Actions Consistent with Goal 1, Complete, Cohesive, Communities: N/A
- 6. Pertinent Sections of Memphis 3.0 that Address Land Use Recommendations: N/A

Consistency Analysis Summary

The applicant is requesting rezoning of a portion of the lot from R-15 to CMU-1.

This requested use is compatible with the future land use description/intent, form & location characteristics, zoning notes, and existing, adjacent land use and zoning.

Based on the information provided, the proposal is <u>CONSISTENT</u> with the Memphis 3.0 Comprehensive Plan.

Summary Compiled by: Romana Haque Suravi, Comprehensive Planning.

MAILED PUBLIC NOTICE

26 Natices Mailed on 05/13/2024



City Hall - 125 M. Main Street, Suite 468 - Memphis, Tennessee 38103

NOTICE OF PUBLIC HEARING

You have received this notice because you own or reside on a property that is near the site of a land use application filed with the Division of Planning and Development. The **MEMPHIS & SHELBY COUNTY LAND USE CONTROL BOARD** will hold a Public Hearing on the following application, pursuant to Sub-Section 9.3.4A of the Memphis & Shelby County Unified Development Code:

CASE NUMBER: SUP 2024 - 019 and Z 2024 - 006

LOCATION: 3230 Commercial Parkway

(SEE SITE PLAN ON REVERSE SIDE)

APPLICANT: Shugga Yaaqob

REQUEST: Special use permit to allow a convenience store with gas pumps

THE LAND USE CONTROL BOARD PUBLIC MEETING WILL BE HELD:

DATE: Thursday, July 11, 2024

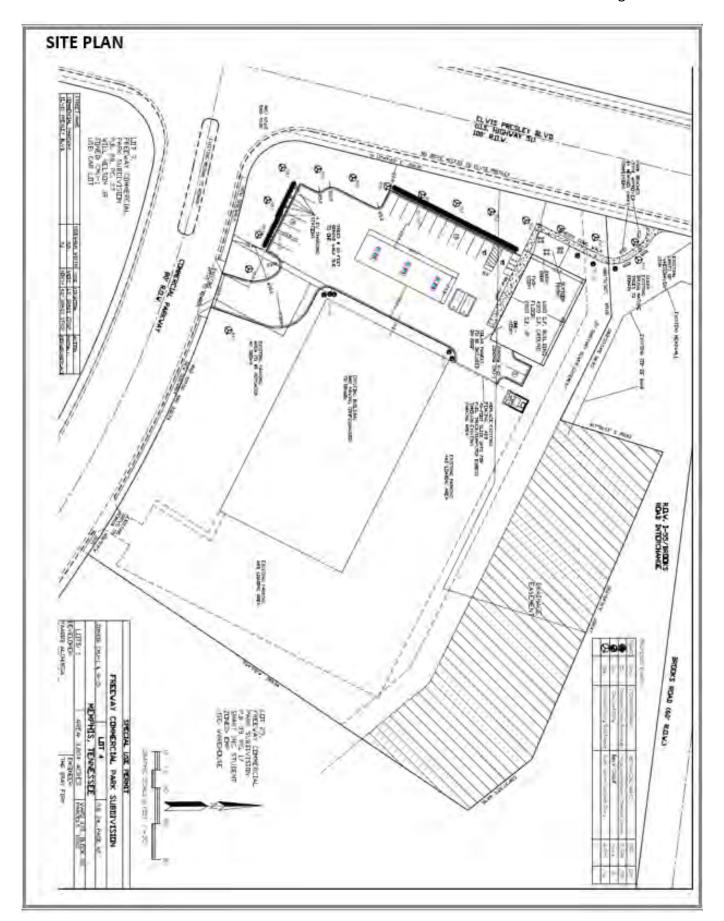
TIME: 9:00 AM

LOCATION: Council Chambers on the First Floor of City Hall, 125 N. Main Street

During the public hearing, the Board may recommend the approval or rejection of this item or hold the item for a public hearing at a subsequent Board meeting. For this case, the Board will make a recommendation to the legislative body; the legislative body will take final action at a later date.

Please note the Board may place this item on the <u>Consent Agenda</u>, which is considered at the beginning of the Board meeting. No individual public hearing will be held, nor will the Board debate items on the Consent Agenda unless a member of the audience, <u>staff</u> or Board requests that the item be removed from the Consent Agenda.

You are not required to attend this hearing, although you are welcome to do so if you wish to speak for or against this application. You may also contact Alexis Longstreet at Alexis Longstreet@memphistn.gov or (901) 636-7120 to learn more about the proposal and/or to submit a letter of support or opposition no later than Wednesday, June 19, 2024, at 8 AM



ZONING APPLICATION



Memphis and Shelby County Division of Planning and Development

East Service Center: 6465 Mullins Station Rd; Memphis, Tennessee 38134 Downtown Service Center: 125 N. Main Street; Memphis, Tennessee 38103

website: www.develop901.com

Record Summary for Rezoning

Record Detail Information

Record Type: Rezoning Record Status: Processing

Opened Date: June 7, 2024

Record Number: Z 2024-006 Expiration Date:

Record Name: Freeway Commercial Park Subdivision, Lot 4

Description of Work: Rezone request of a portion of the lot from R-15 to CMU-1

Parent Record Number:

Address:

3230 highway 51 38116

Owner Information

Primary Owner Name

Y SHUGAA YAAQOB A

Owner Address Owner Phone

, MEMPHIS, TN 38126

Parcel Information

078001 00001

Data Fields

PREAPPLICATION MEETING

Name of DPD Planner Alexis Longstreet
Date of Meeting 06/03/2024
Pre-application Meeting Type Email
GENERAL INFORMATION

Have you held a neighborhood meeting?
Is this application in response to a citation from

Construction Code Enforcement or Zoning

Letter

If yes, please provide additional information

GIS INFORMATION

Yes

No

n/a

Page 1 of 2 Z 2024-006

GIS INFORMATION

Central Business Improvement District No

Case Layer SUP19-006

Class Downtown Fire District No
Historic District Land Use Municipality Overlay/Special Purpose District -

Zoning CMU-1

State Route - United Subdivision - Planned Development District - Wellhead Protection Overlay District No

Contact Information

Name SHUGAA YAAQOB A

APPLICANT

Address MEMPHIS, TN, 38126

Phone

Name Contact Type

THE BRAY FIRM ARCHITECT / ENGINEER /

SURVEYOR

Address 2950 STAGE PLAZA NORTH,

Phone (901)487-2425

Fee Information invoice # Fee Item Quantity Status Balance Date Assessed Credit Card Use Fee (.026 INVOICED 06/07/2024 1569821 1 0.00 0.00 x fee) 1569925 Non-Residential Rezoning 1,000.00 INVOICED 0.00 06/07/2024 1 - 5 acres or less 1569925 Credit Card Use Fee (.026 0.00 06/07/2024 1 26.00 INVOICED x fee)

Total Fee Invoiced: \$1,026.00 Total Balance: \$0.00

Payment Information

Payment Amount Method of Payment \$1,026.00 Credit Card

Page 2 of 2

OWNER AFFIDAVIT



City Hall - 125 N. Main Street, Suite 468 - Memphis, Tennessee 38103 - (901) 636-6619

Property Owner's Affidavit

Memphis and Shelby County Unified Development Code Section 12.3.1

OWNER: Includes the holder of legal title as well as holders of	any equitable interest, such a	s trust beneficiaries,
contract purchasers, option holders, lessees under leases havi	ig an unexpired term of at lea	st ten years, and the like.
Whenever a statement of ownership is required by the Memph	s and Shelby County Unified	Development Code, full
disclosure of all legal and equitable interest in the property is re	quired. Memphis and Shelby	County Unified
Development Code Section 12.3.1.	, state that	have read the definition of
(Print Name) (Sign Nam		16.84
"Owner" as outlined in the Memphis and Shelby County Unifie	Development Code Section	12.3.1 and hereby state
that (select applicable box):		
holder of record as shown in the mortgage records of the contract; a mortgagee or vendee in possession; or I have linear that the control of the premises as trusted guardian or lessee (and have included documentation)	e a freehold or lesser estate e, agent, executor, administra	in the premises
of the property located at 3240 Clvis	rest =	
and further identified by Assessor's Parcel Number _ also	6 100001	
for which an application is being made to the Division of Plan	ning and Development.	
9,000,000		
Subscribed and sworn to (or affirmed) before me this	day of	in the year of
Control Control	My Commission E	xpires
Signature of Notary Public	my commonant	2425

LETTER OF INTENT



Telephone 901-383-8668

2950 Stage Plaza North Bartlett, Tennessee 38134

June 7, 2024

Brett Ragsdale, Director Memphis and Shelby County Office of Planning and Development 125 North Main Street Memphis, Tennessee 38103

RE: Lot 4, Freeway Commercial Park Subdivision 3230 Elvis Presley Blvd. Memphis, Tennessee

Mr. Ragsdale:

Please find attached an application to rezone a portion of the above captioned property from R-15 to CMU1. The subject property is located at the intersection of Elvis Presley and Commercial Avenue. A Special
Use Permit is currently under consideration for this property. It does not appear from the 1980
comprehensive rezoning that the intention was for a portion of this property (currently used as commercial)
to have an area designated R-15 but the zoning map as currently drawn reflect the split zoning.

Thank you for considering this request. If you have any questions or need any additional information, please contact me.

Sincerely,

David Gean Bray, P.E.

Staff Report Z 2024 – 006 July 11, 2024 Page 23

LETTERS RECEIVED

No letters received at the time of completion of this report.



City Hall - 125 N. Main Street, Suite 468 - Memphis, Tennessee 38103 - (901) 636-6619

July 24, 2024

Yaaqob Shugaa 547 Vance Avenue Memphis, TN 38126

Sent via electronic mail to: dgbray@comcast.net, Mustafashujaa2003@yahoo.com

Case Number: Z 24-006

LUCB Recommendation: Approval

Dear applicant,

On Thursday, July 11, 2024, the Memphis and Shelby County Land Use Control Board recommended *approval* of your rezoning application for a portion of property located on 3230 Commercial Parkway to be included in the Commercial Mixed Use -1 Zoning District.

This application will be forwarded, for final action, to the Council of the City of Memphis. Ordinances appear on three consecutive Council Agendas with the third one being the Public Hearing. The Council will review your application in a committee meeting prior to voting on it in a public hearing. The applicant or the applicant's representative(s) shall be in attendance at all meetings and hearings.

It is the applicant's responsibility to contact the City Council Records Office to determine when the application is scheduled to be heard at committee and in public session. The City Council Records Office may be reached at (901) 636-6792.

If for some reason you choose to withdraw your application, a letter should be mailed to the Land Use and Development Services Department of the Division of Planning and Development at the address provided above or emailed to the address provided below.

If you have questions regarding this matter, please feel free to contact me at (901) 636-7120 or via email at alexis.longstreet@memphistn.gov.

Respectfully,

Alexis Longstreet

Planner I

Land Use and Development Services
Division of Planning and Development

Cc: David Bray, The Bray Firm

File

NOTICE OF PUBLIC HEARING ON PROPOSED AMENDMENT TO THE ZONING MAP OF THE CITY OF MEMPHIS

Chambers, First Floor, C	Public Hearing will be held by the City Council of the City of Memphis in the Council City Hall, 125 North Main Street, Memphis, Tennessee 38103 on Tuesday, :30 P.M., in the matter of amending the Zoning Map of the City of Memphis, being
	e Code of Ordinances, City of Memphis, Tennessee, as amended, as follows:
CASE NUMBER:	Z 2024 – 006
LOCATION:	3230 Commercial Parkway
COUNCIL DISTRICTS:	District 3 and Super District 8 – Positions 1, 2, and 3
OWNER/APPLICANT:	Yaaqob Al Shugga
REPRESENTATIVE:	David Bray, The Bray Firm
REQUEST:	Rezoning of \pm -20, 265 acres from Residential Single-Family – 15 (R-15) to Commercial Mixed Use – 1 (CMU-1)
RECOMMENDATIONS:	
Memphis and Shelby County	y Division of Planning and Development: Approval
Memphis and Shelby County	y Land Use Control Board: Approval
P.M. the City Council of the North Main Street, Memph changes; such remonstrance	RE, you will take notice that on Tuesday,
THIS THE	
ATTEST:	JB SMILEY, JR. CHAIRMAN OF COUNCIL
CRYSTAL GIVENS CITY COMPTROLLER	

TO BE PUBLISHED:



TLC PROPERTIES INC 1600 CENTURY CENTER #104 BARTLETT TN 38134 OM SHIVAYA NAMAH INC 3265 ELVIS PRESLEY BLVD # MEMPHIS TN 38116 MEMPHIS SMOKES CIGAR LOUNGE LLC 5341 BRADLEY RIDGE LN # MEMPHIS TN 38125

JOLLY BEE LLC PO BOX 400 # WHEATLEY AR 72392 STAFFORD W DELL AND EDWIN W STAFFORD 3262 COMMERCIAL PKWY # MEMPHIS TN 38116

SHIVA PROPERTIES 8720 SOMERSET LN # GERMANTOWN TN 38138

JOLLY BEE LLC PO BOX 400 # WHEATLEY AR 72392 YET HOLDING LLC 4970 RALEIGH LAGRANGE RD #9 MEMPHIS TN 38128 SHUGAA YAAQOB A 547 VANCE AVE # MEMPHIS TN 38126

JOLLY BEE LLC PO BOX 400 # WHEATLEY AR 72392 NELSON WILL J SR 465 TENNESSEE ST # MEMPHIS TN 38103 BERUK PROPERTIES INC 3264 W SARAZENS CL # MEMPHIS TN 38125

ANJU HOTELS LLC 8720 SOMERSET LN # GERMANTOWN TN 38138

DOUGLAS PAUL M AND GEORGE R DOUGLAS V 3261 COMMERICAL PKWY # MEMPHIS TN 38116 NONCONNAH BAPTIST CHURCH TR 3257 HERNANDO RD # MEMPHIS TN 38116

JOLLY BEE LLC
PO BOX 400 #
WHEATLEY AR 72392

NELSON WILLIE J & HATTIE 3360 FONTAINE RD # MEMPHIS TN 38116 ANJU PROPERTIES LLC 8720 SOMERSET LN # GERMANTOWN TN 38138

TLC PROPERTIES INC 1600 CENTURY CENTER #104 BARTLETT TN 38134

KARN JAMES JR 3271 COMMERCIAL PKWY # MEMPHIS TN 38116 YORK PROPERTIES LLC 3100 BELLBROOK DR # MEMPHIS TN 38116

LG INVESTMENTS LLC 407 SAINTT TAMMANY ST # MADISONVILLE LA 70447 WATSON KENNETH D 8909 GEORGIAN DR # AUSTIN TX 78753 YORK PROPERTIES LLC 3100 BELLBROOK DR # MEMPHIS TN 38116

SMART INC STUDENT MAKING A REWARDED 3242 COMMERCIAL PKWY # MEMPHIS TN 38116 MEMPHIS CONVENTION AND VISTORS BUREAU 47 UNION AVE # MEMPHIS TN 38103

BLU RIVER LLC 119 S MAIN ST #500 MEMPHIS TN 38103 SHIVA PROPERTIES 8720 SOMERSET LN # GERMANTOWN TN 38138